

**CITY COUNCIL REGULAR MEETING** 

St. Francis Area Schools District Office, 4115 Ambassador Blvd. NW

Monday, November 06, 2023 at 6:00 PM

# AGENDA

- 1. CALL TO ORDER/PLEDGE OF ALLEGIANCE
- 2. ROLL CALL
- 3. APPROVAL OF AGENDA

### 4. CONSENT AGENDA

- A. City Council Minutes October 16, 2023
- B. 2022 Street Rehabilitation Project Final Payment
- C. 2023 Street Rehabilitation Project Pay Estimate No. 1
- D. Embedded Systems Contract Renewal
- E. Assessing Contract
- F. Potential Change Orders (PCO) City Hall / Fire Station Project
- <u>G.</u> Surplus Property Resolution 2023-62 Declaring Surplus Property and Authorizing the Disposal of
  - said Property
- H. Rink Management Agreement
- I. Tobacco License Saint Francis Tobacco Inc
- J. Arbitrage Monitoring-Ehlers
- K. Geotechnical Services RFP
- L. Payment of Claims
- 5. MEETING OPEN TO THE PUBLIC

### 6. SPECIAL BUSINESS

### 7. PUBLIC HEARING

<u>A.</u> Miscellaneous Special Assessments

Resolution 2023-63 Authorizing and directing certification of municipal utility services, maintenance of private property, administrative civil notice fees, and repair of leaks as a lien upon premises

### 8. OLD BUSINESS

### 9. NEW BUSINESS

A. Ordinance Update – Fee Schedule, First Reading

Ordinance 324 - Amending section 2-9-1 of the city code regarding the fee schedule

- <u>B.</u> 2023 COLA
- C. Administrative Captain Hybrid Position
- D. City Hall Public Business Hours Update
- **10. MEETING OPEN TO THE PUBLIC**
- **11. REPORTS**

### **12. COUNCIL MEMBER REPORTS**

**13. UPCOMING EVENTS** 

November 10 - City Offices Closed in observance of Veteran's Day

November 14 - URRWMO Meeting - 6:30 pm @ Oak Grove City Hall

November 15 - Planning Commission Meeting - 7:00 pm

November 18 - Recycling Event - 8:00 am - 12:00 pm

November 20 - City Council Meeting - 6:00 pm November 23 - City Offices Closed in observance of Thanksgiving

November 24 - City Offices Closed in observance of Thanksgiving

### 14. ADJOURNMENT

## CITY OF ST. FRANCIS CITY COUNCIL AGENDA St. Francis Area Schools District Office 4115 Ambassador Blvd. NW October 16, 2023 6:00 p.m.

### 1. CALL TO ORDER/PLEDGE OF ALLEGIANCE

The regular City Council meeting was called to order at 6:00 p.m. by Mayor Joe Muehlbauer.

### 2. ROLL CALL

Members Present: Mayor Joe Muehlbauer, Councilmembers Robert Bauer, Kevin Robinson, Crystal Kreklow, and Sarah Udvig.

Also present: City Administrator Kate Thunstrom, Deputy City Administrator/City Clerk Jenni Wida, Community Development Director Colette Baumgardner, Assistant City Attorney Dave Schaps (Barna, Guzy & Steffen), Public Works

Director Paul Carpenter, Fire Chief Dave Schmidt, Finance Director Darcy Mulvihill, City Engineer Craig Jochum (Hakanson Associates, Inc.), and Police Chief Todd Schwieger,

### 3. APPROVAL OF AGENDA

MOTION BY: ROBINSON SECOND: KREKLOW APPROVING THE REGULAR CITY COUNCIL AGENDA

Ayes: Bauer, Kreklow, Udvig, Robinson, and Mayor Muehlbauer. Nays: None

Motion carries: 5-0

### 4. CONSENT AGENDA

- A. City Council Minutes October 2, 2023
- B. Update Assistant Bottle Shop Manager Position Profile
- C. Contingent Offer for Bottle Shop Manager
- D. State of Minnesota Grant Agreement
- E. Conditional Offer of Employment
- F. Resignation-Firefighter Lucas Phelps
- G. Resignation- Liquor Store Clerk, Kim Sweet
- H. Well # 3 Rehabilitation
- I. Elections Tallying Write-In Votes Resolution 2023-49 for counting write-in votes for local elective office
- J. Stahl Construction Pay Application No. 1 Labor & Material
- K. Payment of Claims

MOTION BY: BAUER SECOND: UDVIG APPROVING THE REGULAR CITY COUNCIL AGENDA

Ayes: Bauer, Kreklow, Udvig, Robinson, and Mayor Muehlbauer. Nays: None Motion carries: 5-0

### 5. MEETING OPEN TO THE PUBLIC

Mayor Muehlbauer asked City Clerk Wida if they had anyone wanting to speak. She said they did not.

### 6. SPECIAL BUSINESS - NONE

### 7. <u>PUBLIC HEARINGS</u> – NONE

### 8. OLD BUSINESS

A. <u>Minnetonka Game & Fish Club Ordinance Amendment – 2nd Reading</u> <u>Ordinance 323 modifying section 10-65-02 Gun Club in the zoning code - Second</u> <u>Reading</u>

<u>Resolution 2023-61 Authorizing the summary publication of ordinance 323,</u> <u>amending section 10-65-02 Gun Club in the zoning code</u>

City Planner Richmond reviewed the Staff report in regard to the Minnetonka Game & Fish Club's requested ordinance amendments.

MOTION BY: BAUER SECOND: ROBINSON APPROVING ORDINANCE 323 MODIFYING SECTION 10-65-02 GUN CLUB IN THE ZONING CODE - SECOND READING.

A roll call vote was performed:

Mayor Muehlbauer	ay	e
Councilmember Robinsor	ay ay	e
Councilmember Udvig	ay	е
Councilmember Bauer	ay	e
Councilmember Kreklow	ay	е

Motion carried 5-0

MOTION BY: UDVIG SECOND: KREKLOW APPROVING RESOLUTION 2023-61 AUTHORIZING THE SUMMARY OF PUBLICATION OF ORDINANCE 323, AMENDING SECTION 10-65-02 GUN CLUB IN THE ZONING CODE.

Ayes: Bauer, Kreklow, Udvig, Robinson, and Mayor Muehlbauer. Nays: None Motion carries: 5-0

### 9. NEW BUSINESS

A. Nuisance Abatement - 23462 University Ave NW

Assistant City Attorney Schaps reviewed the Staff report concerning a potential nuisance abatement process at 23462 University Avenue. He discussed the

abatement process.

Robinson asked if this property is a rental property as the property owner's primary address is in Ramsey. Richmond stated that it is Staff's understanding that this is a rental property. She added that the homeowner is also being cited for renting this property without a rental license.

Robinson asked if the property owner and the tenant are both receiving notices. Richmond said yes.

Robinson shared that this is a very disappointing circumstance and he has driven by this property to see how truly terrible the state of the property is. He noted that he would like to move forward with this with the most impactful and least expensive process. He asked if they could bring in a prosecutor at this point. Schaps said yes; however, that could draw out the process.

Robinson asked if there has been any police action taken at this property. Police Chief Schwieger said yes.

Richmond explained the three options that are in front of the Council, which are to continue the citation process that Staff is currently doing, abating the property, or prosecution.

Kreklow asked about the size and scope of this and if it is acres of abandoned cars or just a massive amount of cars and junk on the property. Schaps stated that it is his understanding that it is just the amount of cars and junk.

Kreklow asked about violation #5 for business use of property. Richmond explained that this property is zoned rural residential so home occupations are allowed; however, the property owners would not be compliant with either a home occupation permit or a home extended business due to primary use of the home not seeming to be residential.

Kreklow asked what kind of business they are running. Richmond stated that it is Staff's understanding that they are running a scrap yard; however, this has not been proven.

Bauer noted that he is glad that this was sent certified mail so that Staff knows that the property owner signed for and accepted the letters. He noted that he would like there to be a face-to-face interaction before spending the time and money to abate this property.

Udvig asked about the RV on the property. Richmond explained that the RV is another item in the citation as they have not explicitly verified. She noted that in two of the police reports that have happened within the last year, the police have seen people coming and going from the RV as if they were living in it.

Udvig asked about the phone number that is on the sign and how the number calls. Richmond stated that the voicemail inbox is for a personal phone number line.

Udvig asked if voicemails have been left for this number. Richmond said yes.

Mayor Muehlbauer asked if the Code Compliance Officer found this or if it was a complaint from a neighbor. Richmond stated that it came to the Community Development Team from the Police Department. She noted that they have worked with some of the neighbors to allow Staff access to their properties for photos to be taken of the property, at which time the neighbors voiced a verbal complaint.

Mayor Muehlbauer shared that he is all for property rights; however, in this case it is different. He stated that he would like to address this sooner rather than later. He noted that he does have an issue with assuming this is a business with no proof from the occupants. He stated that he would like to see something done out here right away.

Schaps explained that they are currently asking the Council to approve providing a more formal notice and an abatement order to the property owner and the next step would then be for the Council to consider moving forward with the enforcement and abatement process. He noted that the property owner will still have time to respond and come into compliance.

Mayor Muehlbauer asked how long the property owner has to respond to appeal the abatement order. Schaps stated that if the Council approves the abatement order at the next Council meeting the property owner would have 20 days to appeal this.

Kreklow asked if they move forward with the potential abatement if there is a way to get the certified mail letter served by the Sheriff's Office. Schaps stated that they would have a third party courier deliver the letter and report back on who signed for the mail.

Robinson asked if law enforcement rather than a third party courier could deliver the letter. Schwieger stated that the Police Department can serve court subpoenas; however, it is typically done in their own jurisdiction.

Robinson asked if Code Enforcement could serve the letter. Schwieger stated that he would be open to a discussion around figuring out if that was possible.

The rest of the Council suggested sticking with the standard practice for delivering the letter.

Schaps stated that Staff is happy to work with this property owner.

MOTION BY: BAUER SECOND: KREKLOW TO DIRECT STAFF TO PROVIDE NOTICE TO THE PROPERTY OWNER AT 23462 UNIVERSITY AVENUE OF A NUISANCE FINDINGS OF FACT CONCLUSION AND ABATEMENT ORDER TO BE HEARD AND CONSIDERED BY THE CITY COUNCIL AT THEIR NOVEMBER 6, 2023 COUNCIL MEETING.

Ayes: Bauer, Kreklow, Udvig, Robinson, and Mayor Muehlbauer. Nays: None Motion carries: 5-0

B. Hwy 47 Proposals for Regional and HSIP Funding

City Administrator Thunstrom reviewed the Staff report concerning the proposals for regional and HSIP funding for Highway 47.

Mayor Muehlbauer asked about the funding for the Ambassador roundabout since it is a County project and asked if the City still needs to figure out this project's funding. Thunstrom explained that they would be applying for these grants for all four intersections in the corridor. She noted that the HSIP funding would only apply to two of the corridors.

Mayor Muehlbauer asked if the southernmost roundabout is also considered a County project. Thunstrom said yes.

Bauer expressed his concerns with numbers in the packet, including charges from WSB for the tasks. Thunstrom explained that the first three tasks were approved with the contract last fall. She noted that they are now moving on to the fourth and fifth tasks and that they will be discussing this more during the work session. She stated that these fees are for the grant applications.

Bauer asked if there is any buy in from WSB to give a discount price if no grants are received. Thunstrom explained that this is just the risk of grant applications. She noted that the fees are for paying WSB's staff to write the grant applications. She added that there would be no discounts for WSB if the State does not award the grant.

Udvig stated that this has to be fixed with or without the grants as this is what the residents want. She added that they need to apply for these grants and pay WSB to write them if they want a chance to get them.

Kreklow shared that she had come forward to the Council not long ago asking for there to be a roundabout at Ambassador and Highway 47 as she lives in this area and has seen many accidents occur. She noted that this corridor is a crisis for the community.

Robinson agreed with the other Councilmembers that this project needs to be done and that the money needs to be spent if they want to have a chance with any grants. He asked how much has already been spent with WSB. Thunstrom stated that MnDOT covered the first \$100,000 with all of the work that was done up to the corridors of commerce application. She noted that they have only spent \$2,900 out of pocket.

Robinson asked where the funding for the \$17,000 is coming from. Thunstrom shared that they can use street funds for this.

Robinson noted that the safety of the community is the priority.

Mayor Muehlbauer asked about the potential grant dollars that could be received. Thunstrom stated the maximum that could be received in HSIP funding is \$2,000,000 an intersection and the corridors of commerce was \$7,000,000. She added that there is still \$2,500,000 sitting in the pavement reconstruction fund and, due to delays, they have lost all excess funds at Pederson.

Mayor Muehlbauer agreed that something has to be done at these intersections and said that they need to trust the experts at MnDOT.

Bauer added that he would like WSB to include the support from this region in the legislature. He stated that he would like their representatives to get behind the City to get help to pay for this project.

Thunstrom explained that she has had extensive conversations with Anoka County who is currently discussing this with their transportation committee for cost sharing. She added that this will be discussed further at the next work session. She noted that they also need to look at how they will pay for the final design.

MOTION BY: UDVIG SECOND: ROBINSON APPROVING THE PROPOSED SCOPE OF WORK FOR THE REGIONAL AND HSIP FUNDING APPLICATIONS.

Ayes: Bauer, Kreklow, Udvig, Robinson, and Mayor Muehlbauer. Nays: None Motion carries: 5-0

### 10. MEETING OPEN TO THE PUBLIC - NONE

### 11. REPORTS

A. Fire Department Monthly Report - September

Fire Chief Schmidt reviewed the Fire Department report for September, highlighting response times of an 8 minutes and 19 seconds average and added that it has not been determined if the increase in response times has to do with the location of the new facility. He noted that there was an increase in calls for the month for a total of 62 calls for service. He shared that the number of firefighters responding to each call was stable for the month with an average of 5.2 responding to each call. He stated that there were 9 fire calls and 53 EMS calls for the month. He noted that there were 4 ambulance response times over 20 minutes. He explained that he met with the ambulance supervisor for the area and shared that

15 new employees were hired last quarter while they lost 22 employees. He shared that there were 6 total fire inspections for the month with 5 inspections and 1 re-inspection.

Robinson asked how many trips have been made in and out of the gate and how things were going with that. Schmidt stated that the gate has produced some minor delays but they are getting settled in with this. He noted that they are watching their response times to see if this becomes problematic.

Robinson asked if they have used the heat in the new facility yet. Schmidt said yes and shared that everything seems to be working well at this facility.

Robinson asked for some information on the partnerships with Bethel and Nowthen. Schmidt stated that they are continuing to work through a proposal for Bethel and will be meeting with them again in November. He added that Nowthen is working on a one year contract extension.

Robinson asked if Bethel has started to see the amicable value in this partnership. Schmidt stated that Bethel is aware that they need a partner in this; however, the tension comes from the cost.

Mayor Muehlbauer noted that there were no COVID reports on the variance usage. Schmidt explained that they are no longer required to report the COVID calls that they respond to.

The Council thanked Schmidt for his report and for the hard work and flexibility from him and his staff.

### B. Police Department - 3rd Quarter Report

Schwieger reviewed the Police Departments quarter three report. He noted that this quarter was busy with community events, including Cone with a Cop, National Night Out, the Stay Safe at Home program, and the Coffee with a Cop event. He thanked his staff for their involvement with these events. He highlighted that there was an increase in calls for service, both reportable and non-reportable. He noted that there was an increase in trespassing, disorderly offense, civil issues, and open vehicle and garage doors. He added that the number of offenses that were referred to investigations did decrease this quarter. He shared that the officers performed predatory offender compliance checks through the quarter. He explained that traffic enforcement continues to be a priority and 603 vehicles were stopped during the third quarter. He discussed the Towards Zero Deaths initiative, which included speed, DWI, Move Over Law, and seatbelt enforcement waves. He noted that State-wide fatalities are down as compared to last year at this time. He discussed the upcoming events for the Police Department. He shared that St. Francis was named the 19th safest city in Minnesota.

The Council thanked Schmidt and his staff for their work and community

involvement.

### 12. COUNCIL MEMBER REPORTS

Kreklow shared that she met with all of the department heads which was very helpful for her to understand what they all do. She stated that she is looking forward to continuing to learn more.

Mayor Muehlbauer shared that he attended the Bethel Fire Department meeting and that that did not make as much progress as he would have hoped to.

Public Works Director Carpenter shared that they will be having the Trick or Treat event on the 24th and that they hope to have a lot of children and families come out to the event. He noted that it should be a very fun event.

### 13. UPCOMING EVENTS

October 17 - City Council Work Session - 5:00 p.m. October 23-27 - Street Sweeping October 24 - Public Works Trick or Treat Event - 5:00 p.m.

### 14. ADJOURNMENT

MOTION BY: BAUER SECOND: ROBINSON TO ADJOURN THE MEETING.

Ayes: Bauer, Kreklow, Udvig, Robinson, and Mayor Muehlbauer. Nays: None Motion carries: 5-0

There being no further business, Mayor Muehlbauer adjourned the regular City Council at 7:18 p.m.

Jennifer Wida, City Clerk



# CITY COUNCIL AGENDA REPORT

то:	Kate Thunstrom, City Administrator
FROM:	Craig Jochum
SUBJECT:	2022 Street Rehabilitation Project – Final Payment
DATE:	November 6, 2023

### **OVERVIEW:**

Attached is the Final Payment Form for the 2022 Street Rehabilitation Project. The contractor has submitted the required IC-134 documentation and the Consent of Surety. This final payment includes payment for all the work items completed for this project and releases the retainage. The recommended final payment is \$6,414.18. The final contract amount is \$320,709.24. The original contract amount was \$356,206.65. The payment is summarized by funding source below.

### ACTION TO BE CONSIDERED:

Consider approval of the final payment for the 2022 Street Rehabilitation Project.

### **BUDGET IMPLICATION:**

Roanoke Street is on the City's Municipal State Aid system therefore the street improvements for this street can be paid for with Municipal State Aid funds. 239<sup>th</sup> Avenue and Xavis Street are being paid with local funding. The funds discussed above are available and appropriate for this project. The cost breakdown per funding source for this pay estimate is as follows:\

	Funding	g Source	
	St. Francis State Aid	Local Funding	
Description	Roanoke Street	239 <sup>th</sup> Avenue and Xavis Street	
Work Completed to Date	\$75,640.85	\$245,068.39	
Less Previous Payments	\$74,128.03	\$240,167.03	
Recommended Payment	\$1,512.82	\$4,901.36	

Attachments:

• Final Pay Application

			Contractor's Application for Payment No.	1 for Payment No.	FINAL
To (Owner)	To (Owner): City of St. Francis	Application Period:	Through August 2023	Application Date:	August 22, 2023
Project:	2022 Street Rehabilitation Project	From (Contractor): OMG Midwest Inc.	2022 Street Rehabilitation Project OMG Midwest Inc. dba Minnesota Paving & Materials	Via (Engincer):	Hakanson Anderson

r

# **Application For Payment**

L.
2
3
ŝ
e
2
9
36
an
F
9

Change of act building						
Approved Change Orders			1. ORIGINAL CONTRACT PRICE	\$	\$356,206.65	
Number	Additions	Deductions	2. Net change by Change Orders	\$	\$0.00	
			<b>3.</b> Current Contract Price (Line $1 \pm 2$ ).	69	\$356,206.65	
			4. TOTAL COMPLETED AND STORED TO DATE	\$	\$320,709.24	
			5. RETAINAGE:	\$		
			a. 0% X Work Completed	69	\$0.00	
			b. 0% X Stored Material	69	\$0.00	
			c. Total Retainage (Line 5.a + Line 5.b)	69	\$0.00	
			6. AMOUNT ELIGIBLE TO DATE (Line 4 - Line 5.c)	\$	\$320,709.24	
	-		7. LESS PREVIOUS PAYMENTS	<b>9</b>	\$314,295.06	
TOTALS	\$0.00	\$0.00	8. AMOUNT DUE THIS APPLICATION	\$	\$6,414.18	
NET CHANGE BY CHANGE ORDERS	\$0.00	0				

# **Contractor's Certification**


The undersigned Contractor certifies, to the best of its knowledge, the following: (1) All previous progress payments received from Owner on account of Work done under the Contract have been applied on account to discharge Contractor's legitimate obligations incurred in connection with the Work covered by prior Applications for Payment;

•

(2) Title to all Work, materials and equipment incorporated in said Work, or otherwise listed in or covered by this Application for Payment, will pass to Owner at time of payment free and clear of all Liens, security interests, and encumbrances (except such as are covered by a bond acceptable to Owner indemnifying Owner against any such

Liens, security interest, or encumbrances); and (3) All the Work covered by this Application for Payment is in accordance with the Contract Documents and is not defective.

 $\mathcal{O}$ Date: Contractor Signature By:



Date (Owner)

**OWNER: CITY OF ST. FRANCIS** 

FINAL PAYMENT City of St. Francis 2022 Street Rehabilitation Project

Bid Schedule 'A' Roanoke Street: S.A.P. 235-105-001

	DIA OVIEGUE A NOBIONE OLICELI O'A'L 200-100-0							
ITEM		ESTIMATED		CONTRACT	CONTRACT	USED TO	-	
NO.	ITEM DESCRIPTION	QUANTITY	UNIT	UNIT PRICE	AMOUNT	DATE	EX	EXTENSION
-	MOBILIZATION	0.24	LUMP SUM	\$ 19,791.50	\$ 4,749.96	0.24	ь	4,749.96
7	SAWING BITUMINOUS PAVEMENT - FULL DEPTH	50	LIN FT	\$ 4.50	\$ 225.00	50	в	225.00
ო	AGGREGATE BASE CLASS 2	110	TON	\$ 56.00	\$ 6,160.00	120	φ	6,720.00
4	AGGREGATE BASE CLASS 5	ъ	TON	\$ 37.50	\$ 187.50	0	в	5
£	MILL BITUMINOUS SURFACE	190	SQ YD	\$ 14.00	\$ 2,660.00	190	÷	2,660.00
9	BITUMINOUS MATERIAL FOR TACK COAT	530	GALLONS	\$ 1.80	\$ 954.00	622	φ	1,119.60
7	TYPE SP 9.5 WEARING COURSE MIXTURE (2;B) 3.0" THICK	90	SQ YD	\$ 30.00	\$ 2,700.00	43	в	1,290.00
8	TYPE SP 4.75 BITUMINOUS MIXTURE FOR TIGHT BLADE LEVELING	40	TON	\$ 171.50	\$ 6,860.00	37.83	ь	6,487.85
6	TYPE SP 9.5 WEARING COURSE MIXTURE (2;B)	750	TON	\$ 76.25	\$ 57,187.50	633.87	в	48,332.59
10	MAIL BOX	ω	EACH	\$ 200.50	\$ 1,604.00	0	ŝ	
7	TRAFFIC CONTROL SUPERVISOR	0.24	LUMP SUM	\$ 3,031.00	\$ 727.44	0.24	ь	727.44
12	TRAFFIC CONTROL	0.24	LUMP SUM	\$ 1,955.50	\$ 469.32	0.24	ь	469.32
13	SEDIMENT CONTROL LOG TYPE STRAW	100	LIN FT	\$ 3.80	\$ 380.00	50	ю	190.00
4	LOAM TOPSOIL BORROW	30	cu YD	\$ 57.00	\$ 1,710.00	32.8	φ	1,869.60
15	WATER	12	MGAL	\$ 50.00	\$ 600.00	12	ω	600.00
16	SITE RESTORATION	150	SQ YD	\$ 2.85	\$ 427.50	70	<del>6</del>	199.50
		Tota	Total Bid Schedule 'A'				ø	75,640.85

		Project
FINAL PAYMENT	City of St. Francis	Street Rehabilitation Project
<b>FINAL</b>	City of \$	Street Reh
		2022

 $\times$ 

3,408.50 382.50 675.00 ,395.00 700.00 1,486.18 570.00 15,041.54 6,382.50 490.00 4,920.00 71,310.53 2,303.56 4,509.00 8,785.84 12,654.00 3,334.50 5,900.07 1,335.60 92,196.07 **EXTENSION** ю ഗ Э θ Э θ ю Э Э Э θ Э Э θ θ θ ഗ Э ф Э ŝ **USED TO** 1,221.14 DATE 156.89 10,545 935.22 103.51 0.76 0.76 742 164 0.76 150 334 150 45 20 35 6 8 37 17 0 490.00 15,041.54 382.50 675.00 ,395.00 700.00 941.40 760.00 4,509.00 6,382.50 10,920.00 7,200.00 12,654.00 5,070.00 74,191.25 97,923.50 3,510.00 3,609.00 2,303.56 1,486.18 5,700.00 CONTRACT AMOUNT ŝ θ Э Э Э ю ю Э ശ ഗ Э မာ Э ю ക θ ഗ Э ŝ ŝ Э 15.50 35.00 13.50 172.50 56.00 37.50 1.20 14.00 1.80 76.25 75.50 175.50 200.50 3.80 57.00 8.50 4.50 30.00 19,791.50 3,031.00 1,955.50 UNIT PRICE CONTRACT Ś Э Э θ θ θ Э \$ θ ŝ θ θ Э ŝ θ Э θ ŝ θ θ θ ROAD STATION LUMP SUM LUMP SUM LUMP SUM GALLONS SQ YD SQ YD SQ YD CU YD sq yd LIN FT sq yd SQ YD LIN FT LIN FT LIN FT TON EACH TON TON TON UNIT ESTIMATED QUANTITY 10,545 1,297 0.76 192 523 973 0.76 0.76 200 50 334 195 169 100 45 35 18 8 2 37 20 TYPE SP 9.5 WEARING COURSE MIXTURE (2;B) 3.0" THICK Bid Schedule 'B' 239th Avenue and Xavis Street: Local Funding TYPE SP 12.5 NON WEARING COURSE MIXTURE (2:B) SAWING BITUMINOUS PAVEMENT - FULL DEPTH **ITEM DESCRIPTION** SAWING CONCRETE PAVEMENT - FULL DEPTH TYPE SP 9.5 WEARING COURSE MIXTURE (2;B) BITUMINOUS MATERIAL FOR TACK COAT SEDIMENT CONTROL LOG TYPE STRAW 6" CONCRETE DRIVEWAY PAVEMENT REMOVE BITUMINOUS PAVEMENT TRAFFIC CONTROL SUPERVISOR REMOVE CONCRETE PAVEMENT CONSTRUCT DRAINAGE DITCH AGGREGATE BASE CLASS 5 MILL BITUMINOUS SURFACE AGGREGATE BASE CLASS 2 FULL DEPTH RECLAMATION SUBGRADE PREPARATION LOAM TOPSOIL BORROW TRAFFIC CONTROI MOBILIZATION MAIL BOX ITEM 17 40 20 23 24 25 26 28 35 0 N 19 29 8 33 34 38 3 22 27 3 32 37

TOTAL

\$245,068.39 \$320,709.24

\$75,640.85

4,788.00

1,680

245,068.39

2,500.00

မာ **မာ** 

50

2,500.00 10,260.00

69 69

50.00 2.85

69 69

MGAL

Total Bid Schedule 'B'

SQ YD

3,600

SITE RESTORATION

39

WATER

38

50

Bid Schedule 'A' Roanoke Street: S.A.P. 235-105-001

Bid Schedule 'B' 239th Avenue and Xavis Street: Local Funding

Agen

Agenda Item # 4B.

PE - 2

S:\Municipal\Astfrancis\321\C-CONSTRUCTION PHASE\4-PAY ESTIMATES\SF321 - Pay Estimate



# CITY COUNCIL AGENDA REPORT

то:	Kate Thunstrom, City Administrator
FROM:	Craig Jochum, City Engineer
SUBJECT:	2023 Street Rehabilitation Project – Pay Estimate No. 1
DATE:	November 6, 2023

### **OVERVIEW:**

Attached is Pay Estimate No. 1 for the 2023 Street Rehabilitation Project. This project included overlays on Fox Street, 232<sup>nd</sup> Avenue, and 233<sup>rd</sup> Avenue from Highway 47 to Pederson Drive and Cree Street in front of City Hall. This pay estimate includes payment for all of the work items completed to date less a 5 percent retainage. The original contract amount of this project was \$266,415.91. This estimate recommends payment of \$249,391.49. The payment is summarized by funding source below.

### ACTION TO BE CONSIDERED:

Consider approval of Pay Estimate No. 1 for the 2023 Street Rehabilitation Project.

### **BUDGET IMPLICATION:**

Fox Street, 232<sup>nd</sup> Avenue, and 233<sup>rd</sup> Avenue are on the City's Municipal State Aid System therefore costs for these streets are eligible for reimbursement from the City's Municipal State Aid account. All costs associated with Cree Street will be financed with local city funds.

The funds discussed above are available and appropriate for this project. The cost breakdown per funding source for this pay estimate is as follows:

	Funding So	urce
	St. Francis State Aid	Local Funding
Description	Fox Street, 232 <sup>nd</sup> Avenue, and 233 <sup>rd</sup> Avenue	Cree Street
Work Completed to Date	\$236,819.37	\$25,697.99
Less 5% Retainage	\$11,840.97	\$1,284.90
Recommended Payment	\$224,978.40	\$24,413.09

Attachments:

• Pay Estimate No. 1

Agenda Item # 4C.

1

### **Contractor's Application for Payment No.**

		Comma	etor supplication	101 I dy mont 1101	
To (Owner):	City of St. Francis	Application	October 30, 2023	Application Date:	October 31, 2023
	City of St. Francis	Period:	0000001 30, 2023		0000001 51, 2025
Project: 2023 Street Rehabilitation Project From (Contractor): Via (Engineer): Hakans		Hakanson Anderson			
	2025 Street Kenabilitation 1 Toject	Park Const	ruction Company		Hakanson Anderson

### **Application For Payment**

### **Change Order Summary**

Approved Cha	ange Orders			1. ORIGINAL CONTRACT PRICE \$	\$266,415.91
Number		Additions	Deductions	2. Net change by Change Orders\$	\$0.00
				3. Current Contract Price (Line 1 ± 2) \$	\$266,415.91
				4. TOTAL COMPLETED AND STORED TO DATE \$	\$262,517.36
				5. RETAINAGE: \$	
				a. 5% X Work Completed \$	\$13,125.87
				b. 0% X Stored Material \$	\$0.00
				c. Total Retainage (Line 5.a + Line 5.b) \$	\$13,125.87
				6. AMOUNT ELIGIBLE TO DATE (Line 4 - Line 5.c) \$	\$249,391.49
				7. LESS PREVIOUS PAYMENTS \$	
	TOTALS	\$0.00	\$0.00	8. AMOUNT DUE THIS APPLICATION \$	\$249,391.49
NET CHA CHANGE		\$0.00			

### **Contractor's Certification**

The undersigned Contractor certifies, to the best of its knowledge, the following:

(1) All previous progress payments received from Owner on account of Work done under the Contract have been applied on account to discharge Contractor's legitimate obligations incurred in connection with the Work covered by prior

Applications for Payment; (2) Title to all Work, materials and equipment incorporated in said Work, or otherwise listed in or covered by this Application for Payment, will pass to Owner at time of payment free and clear of all Liens, security interests, and encumbrances (except such as are covered by a bond acceptable to Owner indemnifying Owner against any such Liens,


security interest, or encumbrances); and

(3) All the Work covered by this Application for Payment is in accordance with the Contract Documents and is not defective.

### **Contractor Signature**

Date: 11/01/23

### ENGINEER: HAKANSON ANDERSON



**OWNER: CITY OF ST. FRANCIS** 

(Owner)

Date

### Bid Schedule 'A': SAP 235-101-002 - 233rd Avenue

ITEM NO.	ITEM DESCRIPTION	ESTIMATED QUANTITY	UNIT	-	ONTRACT	CONTRACT AMOUNT	USED TO DATE	E	TENSION
1	MOBILIZATION	0.45	LUMP SUM	\$	33,700.00	\$ 15,165.00	0.45	\$	15,165.00
2	SALVAGE CASTING	2	EACH	\$	239.00	\$ 478.00	2	\$	478.00
3	SAWING CONCRETE PAVEMENT - FULL DEPTH	13	LIN FT	\$	8.00	\$ 104.00	13	\$	104.00
4	SAWING BITUMINOUS PAVEMENT - FULL DEPTH	354	LIN FT	\$	4.00	\$ 1,416.00	363	\$	1,452.00
5	REMOVE CURB AND GUTTER	285	LIN FT	\$	10.70	\$ 3,049.50	300	\$	3,210.00
6	REMOVE CONCRETE PAVEMENT	20	SQ YD	\$	53.60	\$ 1,072.00	20	\$	1,072.00
7	REMOVE BITUMINOUS PAVEMENT	251	SQ YD	\$	11.60	\$ 2,911.60	284.8	\$	3,303.68
8	AGGREGATE BASE CLASS 5	85	TON	\$	42.00	\$ 3,570.00	15.69	\$	658.98
9	MILL BITUMINOUS SURFACE	200	SQ YD	\$	5.95	\$ 1,190.00	200	\$	1,190.00
10	MILL BITUMINOUS SURFACE (SPECIAL)	781	SQ YD	\$	2.85	\$ 2,225.85	781	\$	2,225.85
11	BITUMINOUS MATERIAL FOR TACK COAT	224	GALLONS	\$	2.40	\$ 537.60	200	\$	480.00
12	TYPE SP 9.5 WEARING COURSE MIXTURE (2;B) 3.0" THICK	125	SQ YD	\$	40.30	\$ 5,037.50	159.4	\$	6,423.82
13	TYPE SP 12.5 WEARING COURSE MIXTRUE (2;B) 2.5" THICK	63	SQ YD	\$	40.80	\$ 2,570.40	81.2	\$	3,312.96
14	TYPE SP 9.5 WEARING COURSE MIXTURE (2;B)	264	TON	\$	79.80	\$ 21,067.20	264	\$	21,067.20
15	ADJUST VALVE BOX - WATER	4	EACH	\$	58.90	\$ 235.60	5	\$	294.50
16	INSTALL CASTING	2	EACH	\$	538.00	\$ 1,076.00	3	\$	1,614.00
20	GROUT CATCH BASIN OR MANHOLE	5	EACH	\$	178.00	\$ 890.00	5	\$	890.00
21	6" CONCRETE WALK	810	SQ FT	\$	21.00	\$ 17,010.00	704.25	\$	14,789.25
22	CONCRETE CURB AND GUTTER DESIGN SPECIAL	300	LIN FT	\$	43.40	\$ 13,020.00	369.5	\$	16,036.30
23	TRUNCATED DOMES	180	SQ FT	\$	65.10	\$ 11,718.00	173	\$	11,262.30
24	TRAFFIC CONTROL SUPERVISOR	0.45	LUMP SUM	\$	0.01	\$ 0.00	0.45	\$	0.00
25	TRAFFIC CONTROL	0.45	LUMP SUM	\$	3,640.00	\$ 1,638.00	0.45	\$	1,638.00
26	SIGN PANELS TYPE C	4	SQ FT	\$	98.80	\$ 395.20	4	\$	395.20
27	EROSION CONTROL SUPERVISOR	0.45	LUMP SUM	\$	116.00	\$ 52.20	0.45	\$	52.20
28	SEDIMENT CONTROL LOG TYPE COMPOST	285	LIN FT	\$	2.85	\$ 812.25	50	\$	142.50
29	COMMON TOPSOIL BORROW	20	CU YD	\$	126.00	\$ 2,520.00	4	\$	504.00
30	RESTORATION	330	SQ YD	\$	12.00	\$ 3,960.00	330	\$	3,960.00
31	4" SOLID LINE MULTI-COMPONENT	50	LIN FT	\$	3.70	\$ 185.00	52	\$	192.40

### Bid Schedule 'A': SAP 235-101-002 - 233rd Avenue (CONTINUED)

ITEM NO.	ITEM DESCRIPTION	ESTIMATED QUANTITY	UNIT	CONTRACT UNIT PRICE		CONTRACT AMOUNT	USED TO DATE	E	XTENSION
32	4" DOUBLE SOLID LINE MULTI-COMPONENT	205	LIN FT	\$ 7.40	\$	1,517.00	194	\$	1,435.60
33	24" SOLID LINE MULTI-COMPONENT	26	LIN FT	\$ 11.10	\$	288.60	39.5	\$	438.45
34	PAVEMENT MESSAGE MULTI-COMPONENT	41	SQ FT	\$ 14.80	\$	606.80	41	\$	606.80
35	CROSSWALK MULTI-COMPONENT	252	SQ FT	\$ 9.50	\$	2,394.00	252	\$	2,394.00
Total Bid Schedule 'A': SAP 235-101-002 - 233rd Avenue \$						118,713.30		\$	116,788.99

### Bid Schedule 'B': 235-138-001 - Fox Street

ITEM NO.		ESTIMATED QUANTITY	UNIT		ONTRACT		ONTRACT AMOUNT	USED TO DATE	-	VTENCION
-				-	_					XTENSION
	MOBILIZATION	0.18	LUMP SUM	\$	33,700.00	Ŧ	6,066.00	0.18	\$	6,066.00
	SALVAGE CASTING	3	EACH	\$	239.00	•	717.00	3	\$	717.00
4	SAWING BITUMINOUS PAVEMENT - FULL DEPTH	84	LIN FT	\$	4.00	\$	336.00	84	\$	336.00
5	REMOVE CURB AND GUTTER	80	LIN FT	\$	10.70	\$	856.00	80	\$	856.00
7	REMOVE BITUMINOUS PAVEMENT	18	SQ YD	\$	11.60	\$	208.80	18	\$	208.80
9	MILL BITUMINOUS SURFACE	64	SQ YD	\$	5.95	\$	380.80	64	\$	380.80
10	MILL BITUMINOUS SURFACE (SPECIAL)	1232	SQ YD	\$	2.85	\$	3,511.20	1,232	\$	3,511.20
11	BITUMINOUS MATERIAL FOR TACK COAT	241	GALLONS	\$	2.40	\$	578.40	200	\$	480.00
13	TYPE SP 12.5 WEARING COURSE MIXTRUE (2;B) 2.5" THICK	18	SQ YD	\$	40.80	\$	734.40	12.1	\$	493.68
14	TYPE SP 9.5 WEARING COURSE MIXTURE (2;B)	285	TON	\$	79.80	\$	22,743.00	285	\$	22,743.00
15	ADJUST VALVE BOX - WATER	1	EACH	\$	58.90	\$	58.90	1	\$	58.90
16	INSTALL CASTING	3	EACH	\$	538.00	\$	1,614.00	3	\$	1,614.00
17	ADJUST FRAME AND RING CASTING	4	EACH	\$	248.00	\$	992.00	4	\$	992.00
20	GROUT CATCH BASIN OR MANHOLE	7	EACH	\$	178.00	\$	1,246.00	7	\$	1,246.00
22	CONCRETE CURB AND GUTTER DESIGN SPECIAL	100	LIN FT	\$	43.40	\$	4,340.00	38	\$	1,649.20
24	TRAFFIC CONTROL SUPERVISOR	0.18	LUMP SUM	\$	0.01	\$	0.00	0.18	\$	0.00
25	TRAFFIC CONTROL	0.18	LUMP SUM	\$	3,640.00	\$	655.20	0.18	\$	655.20
26	SIGN PANELS TYPE C	12	SQ FT	\$	98.80	\$	1,185.60	12	\$	1,185.60
27	EROSION CONTROL SUPERVISOR	0.18	LUMP SUM	\$	116.00	\$	20.88	0.18	\$	20.88
28	SEDIMENT CONTROL LOG TYPE COMPOST	80	LIN FT	\$	2.85	\$	228.00	50	\$	142.50
29	COMMON TOPSOIL BORROW	5	CU YD	\$	126.00	\$	630.00	4	\$	504.00
30	RESTORATION	53	SQ YD	\$	12.00	\$	636.00	53	\$	636.00
								\$	44,496.76	

\$ 47,738.18

### Bid Schedule 'C': 235-139-001 - 232nd Avenue

ITEM NO.	ITEM DESCRIPTION	ESTIMATED QUANTITY	UNIT		ONTRACT NIT PRICE	CONTRACT AMOUNT	USED TO DATE	E	KTENSION
1	MOBILIZATION	0.27	LUMP SUM	\$	33,700.00	\$ 9,099.00	0.27	\$	9,099.00
2	SALVAGE CASTING	3	EACH	\$	239.00	\$ 717.00		\$	717.00
4	SAWING BITUMINOUS PAVEMENT - FULL DEPTH	196	LIN FT	\$	4.00	\$ 784.00	196	\$	784.00
5	REMOVE CURB AND GUTTER	136	LIN FT	\$	10.70	\$ 1,455.20	136	\$	1,455.20
7	REMOVE BITUMINOUS PAVEMENT	89	SQ YD	\$	11.60	\$ 1,032.40	89	\$	1,032.40
8	AGGREGATE BASE CLASS 5	25	TON	\$	42.00	\$ 1,050.00	15	\$	630.00
9	MILL BITUMINOUS SURFACE	64	SQ YD	\$	5.95	\$ 380.80	64	\$	380.80
10	MILL BITUMINOUS SURFACE (SPECIAL)	1127	SQ YD	\$	2.85	\$ 3,211.95	1,127	\$	3,211.95
11	BITUMINOUS MATERIAL FOR TACK COAT	242	GALLONS	\$	2.40	\$ 580.80	200	\$	480.00
12	TYPE SP 9.5 WEARING COURSE MIXTURE (2;B) 3.0" THICK	24	SQ YD	\$	40.30	\$ 967.20	42	\$	1,692.60
13	TYPE SP 12.5 WEARING COURSE MIXTRUE (2;B) 2.5" THICK	36	SQ YD	\$	40.80	\$ 1,468.80	70.6	\$	2,880.48
14	TYPE SP 9.5 WEARING COURSE MIXTURE (2;B)	286	TON	\$	79.80	\$ 22,822.80	286	\$	22,822.80
15	ADJUST VALVE BOX - WATER	3	EACH	\$	58.90	\$ 176.70	3	\$	176.70
16	INSTALL CASTING	3	EACH	\$	538.00	\$ 1,614.00	3	\$	1,614.00
17	ADJUST FRAME AND RING CASTING	3	EACH	\$	248.00	\$ 744.00	3	\$	744.00
18	ADJUST FRAME AND RING CASTING SPECIAL	2	EACH	\$	1,270.00	\$ 2,540.00	2	\$	2,540.00
19	CONSTRUCT DRAINAGE STRUCTURE DESIGN 4007	2	LIN FT	\$	2,230.00	\$ 4,460.00	3	\$	6,690.00
20	GROUT CATCH BASIN OR MANHOLE	7	EACH	\$	178.00	\$ 1,246.00	7	\$	1,246.00
21	6" CONCRETE WALK	280	SQ FT	\$	21.00	\$ 5,880.00	200	\$	4,200.00
22	CONCRETE CURB AND GUTTER DESIGN SPECIAL	150	LIN FT	\$	43.40	\$ 6,510.00	156	\$	6,770.40
23	TRUNCATED DOMES	37	SQ FT	\$	65.10	\$ 2,408.70	36	\$	2,343.60
24	TRAFFIC CONTROL SUPERVISOR	0.27	LUMP SUM	\$	0.01	\$ 0.00	0.27	\$	0.00
25	TRAFFIC CONTROL	0.27	LUMP SUM	\$	3,640.00	\$ 982.80	0.27	\$	982.80
26	SIGN PANELS TYPE C	8	SQ FT	\$	98.80	\$ 790.40	8	\$	790.40
27	EROSION CONTROL SUPERVISOR	0.27	LUMP SUM	\$	116.00	\$ 31.32	0.27	\$	31.32
28	SEDIMENT CONTROL LOG TYPE COMPOST	136	LIN FT	\$	2.85	\$ 387.60	50.0	\$	142.50
29	COMMON TOPSOIL BORROW	10	CU YD	\$	126.00	\$ 1,260.00	4.00	\$	504.00
30	RESTORATION	131	SQ YD	\$	12.00	\$ 1,572.00	131	\$	1,572.00
								\$	75,533.95

### **Bid Schedule 'D': Local Funding**

ITEM NO.	ITEM DESCRIPTION	ESTIMATED QUANTITY	UNIT	-	ONTRACT	-		USED TO DATE	E	XTENSION
1	MOBILIZATION	0.1	LUMP SUM	\$	33,700.00		3,370.00	0.1	\$	3,370.00
2	SALVAGE CASTING	1	EACH	\$	239.00	Ŧ	239.00	1	\$	239.00
3	SAWING CONCRETE PAVEMENT - FULL DEPTH	1	LIN FT	\$	8.00	\$	8.00	1	\$	8.00
4	SAWING BITUMINOUS PAVEMENT - FULL DEPTH	64	LIN FT	\$	4.00	\$	256.00	64	\$	256.00
5	REMOVE CURB AND GUTTER	60	LIN FT	\$	10.70	\$	642.00	60	\$	642.00
7	REMOVE BITUMINOUS PAVEMENT	13	SQ YD	\$	11.60	\$	150.80	13	\$	150.80
9	MILL BITUMINOUS SURFACE	64	SQ YD	\$	5.95	\$	380.80	64	\$	380.80
10	MILL BITUMINOUS SURFACE (SPECIAL)	663	SQ YD	\$	2.85	\$	1,889.55	663	\$	1,889.55
11	BITUMINOUS MATERIAL FOR TACK COAT	134	GALLONS	\$	2.40	\$	321.60	100	\$	240.00
13	TYPE SP 12.5 WEARING COURSE MIXTRUE (2;B) 2.5" THICK	13	SQ YD	\$	40.80	\$	530.40	42.1	\$	1,717.68
14	TYPE SP 9.5 WEARING COURSE MIXTURE (2;B)	158	TON	\$	79.80	\$	12,608.40	144.38	\$	11,521.52
15	ADJUST VALVE BOX - WATER	2	EACH	\$	58.90	\$	117.80	3	\$	176.70
16	INSTALL CASTING	1	EACH	\$	538.00	\$	538.00	1	\$	538.00
17	ADJUST FRAME AND RING CASTING	1	EACH	\$	248.00	\$	248.00	1	\$	248.00
20	GROUT CATCH BASIN OR MANHOLE	2	EACH	\$	178.00	\$	356.00	2	\$	356.00
22	CONCRETE CURB AND GUTTER DESIGN SPECIAL	60	LIN FT	\$	43.40	\$	2,604.00	60	\$	2,604.00
24	TRAFFIC CONTROL SUPERVISOR	0.1	LUMP SUM	\$	0.01	\$	0.00	0.1	\$	0.00
25	TRAFFIC CONTROL	0.1	LUMP SUM	\$	3,640.00	\$	364.00	0.1	\$	364.00
27	EROSION CONTROL SUPERVISOR	0.1	LUMP SUM	\$	116.00	\$	11.60	0.1	\$	11.60
28	SEDIMENT CONTROL LOG TYPE COMPOST	60	LIN FT	\$	2.85	\$	171.00		\$	-
29	COMMON TOPSOIL BORROW	4	CU YD	\$	126.00	\$	504.00	4	\$	504.00
30	RESTORATION	40	SQ YD	\$	12.00	\$	480.00	40	\$	480.00
	Total Bid Schedule 'D': Local Funding \$ 25,790								\$	25,697.66
	Bid Schedule 'A': SAP 235-101-002 - 233rd Avenue \$118,713.30								5	\$116,788.99
	Bid Schedule 'B	8': 235-138-001	- Fox Street				\$47,738.18			\$44,496.76
	Bid Schedule 'C': 235-139-001 - 232nd Avenue						\$74,173.47			\$75,533.95

Bid Schedule 'D': Local Funding

TOTAL \$266,415.91

\$25,790.95

\$25,697.66

\$262,517.36



# CITY COUNCIL AGENDA REPORT

**TO:** Kate Thunstrom, City Administrator

FROM: Todd Schwieger, Police Chief

SUBJECT: Embedded Systems Contract Renewal

DATE: November 6, 2023

### **OVERVIEW:**

Embedded Systems, Inc. provides warning siren maintenance for three outdoor warning sirens within the City of St. Francis located at Roanoke St/Ambassador Blvd, 23248 Woodbine St. and Edgewild Park at 1800 242<sup>nd</sup> Ave. The maintenance contract consists of repairing and maintaining the electronic/communication side of the sirens. Embedded Systems performs daily communication testing to assure the sirens are operating properly. The contract also includes decoder battery replacement every 3 years.

### ACTION TO BE CONSIDERED:

The renewal of the contract with Embedded Systems, Inc. to continue to provide outdoor warning siren maintenance for the City of St. Francis in 2024.

### **BUDGET IMPLICATION:**

The Embedded Systems, Inc. monthly maintenance fee of \$49.97 per siren per month (\$1,798.92 annually) is a slight increase over the previous year per siren rate of \$48.43 for a total annual increase of \$55.44. Siren maintenance fees are paid for out of the police department budget.

Attachments:

• Embedded Systems Contract Renewal

Agenda Item # 4D.

Embedded Systems, Inc.

Tel. (763) 757-3696 www.embedsys.com 11931 Hwy 65 NE, Minneapolis, MN 55434

Fax: (763) 767-2817 btorkelson@embedsys.com

### **Contract Renewal**

October 13, 2023

City of St. Francis Accounts Payable 23340 Cree Street NW St. Francis, MN 55070

We are at the end of another tornado season. Embedded Systems, Inc. has provided our best service toward maintaining the tornado sirens for your city for the past several years. We would be very pleased to continue to provide Tornado Siren Maintenance for your city.

The Monthly Siren Maintenance Fee for 2024 will be \$49.97 per siren, per month.

The decoder batteries for your city were replaced in 2023 for preventive maintenance. Battery replacement will occur once every 2 years for Hennepin County and once every three years for Anoka County for all units maintained by Embedded Systems under the original maintenance agreement, including those batteries which may have been replaced since the last scheduled replacement because of failure.

We are asking that you please sign and return this contract renewal to us before **November 25, 2023** to enable us to continue to provide our best service through the end of 2024. Feel free to fax the signed contract renewal to (763) 767-2817 or email it to <u>phowe@embedsys.com</u>.

Thank you for your business and we look forward to servicing your needs through the next year. If you have any questions, feel free to contact me directly.

Thank you,

Peggy Howe Embedded Systems, Inc.

Contract terms accepted:

Signature

Date

Phone

Email

For continuation of services through the end of the year 2024



# CITY COUNCIL AGENDA REPORT

**TO:**Kate Thunstrom, City Administrator**FROM:**Darcy Mulvihill, Finance

**SUBJECT:** Assessing Contract

DATE: November 6, 2023

### **OVERVIEW:**

The City has received a contract renewal proposal for assessing services from Erik Skogquist and Mary Wells. The proposal is for a 3 year contract. The rates per parcels stayed the same except for the improved residential parcels were reduced by 15 cents.

In Erik's email he said this about the rates:

"it looks like it would be between \$35-\$36,000 in 2024 based on the parcel counts and anticipated growth by the end of next year. Other than updating the years from the prior contract, we reduced the price for improved residential parcels by 15 cents to counter the addition of exempt parcels, since these are something that requires time and we need to value annually. By doing this it is more reflective of our workload and in the end I am happy to say that the difference amounts to only about a \$350 increase from 2023's estimated costs or 1%."

### ACTION TO BE CONSIDERED:

Renew the assessing contract with Erik Skogquist and Mary Wells.

### **BUDGET IMPLICATION:**

This amount is budgeted in the General Fund each year.

# AGREEMENT FOR ASSESSMENT SERVICES BETWEEN THE CITY OF ST. FRANCIS AND ERIK A. SKOGQUIST, SAMA AND MARY WELLS, SAMA IN THE CITY OF ST. FRANCIS, MN

This Agreement made and entered into this \_\_\_\_\_\_ day of \_\_\_\_\_\_, 20\_\_\_\_, by and between the City of St. Francis, 23340 Cree St NW, St Francis, MN 55070, a municipal corporations under the laws of Minnesota, hereinafter referred to as the "Municipality", and Erik Skogquist, Senior Accredited Minnesota Assessor #3121, 314 Monroe St, Anoka, MN 55303 and Mary Wells, Senior Accredited Minnesota Assessor #3561, 3405 Edmar Ln NE, East Bethel, MN 55092, hereinafter referred to as the "City Assessors".

### WITNESSETH:

WHEREAS, the City of St. Francis, lying wholly within Anoka County, Minnesota is a city constituting a separate assessment district; and

WHEREAS, pursuant to Minnesota Statutes 273.05, the city assessor shall be appointed by the city council; and

WHEREAS, it is the wish of the St. Francis City Council to appoint Erik Skogquist and Mary Wells the St. Francis City Assessors; and

WHEREAS, it is the wish of Erik Skogquist and Mary Wells to serve as the St. Francis City Assessors and to cooperate with the Municipality to perform fair and equitable assessments of the real property within the Municipality.

NOW, THEREFORE, in consideration of the mutual covenants herein contained, it is agreed as follows:

- 1. The effective period of this Agreement will be from January 1, 2024 to March 1, 2027 unless earlier terminated as provided herein.
- The City Assessors represents that they are residents of the State of Minnesota, possesses the knowledge and training in the field of property taxation necessary to perform the duties of a local assessor, and is duly licensed to perform such duties in compliance with Minnesota Statutes 270.48 and Minnesota Department of Revenue Standards.
- 3. All real property within the geographical boundaries of Municipality will be assessed by the City Assessors for taxation beginning with the 2025 assessment payable 2026.
- 4. The duties of the City Assessor with be carried out consistently and in accordance with the provisions of Minnesota Statutes 273.05, 273.064 and 273.08.
- 5. In consideration for said assessment services, the Municipality with pay the City Assessor quarterly payments (unless earlier terminated as herein provided) as follows:

- a) The first quarterly payment will be billed on March 1, 2024, the second on June 1, 2024, the third on September 1, 2024, and the fourth on December 1, 2024.
- b) The parties understand that to accomplish the delivery of the assessments on or before February 1, 2025, all work specific to the generation of that assessment must be done prior to February 1, 2025; the same will be true for subsequent years assessments, i.e. all work for the assessment year 2026 assessment must be done prior to February 1, 2026, etc.
- 6. For the assessment year 2025 assessment, the Municipality with pay the City Assessor as follows:
  - a) Ten and 25/100 Dollars (\$10.25) for each improved parcel of residential, seasonal recreational residential, and agricultural type property.
  - b) Four and 65/100 Dollars (\$4.65) for each unimproved parcel of residential, seasonal recreational residential, and agricultural type property.
  - c) Sixty two and 00/100 Dollars (\$62.00) for each improved and unimproved parcel of commercial, industrial and public utility type property.
  - d) Sixty two and 00/100 Dollars (\$62.00) for each improved and unimproved parcel of apartment or mobile/manufactured home park type property.
  - e) Four and 65/100 Dollars (\$4.65) for each improved and unimproved parcel of exempt type property.
- 7. The same procedure and rates will be followed in the frequency and computation of payments for assessment services for subsequent years.
- 8. The City Assessor will remit quarterly billings to the Municipality totaling twenty-five (25%) percent of the estimated annual bill, with the fourth payment making up the difference between the estimated and actual amount of parcels assessed. It is hereby agreed that a 1.65% monthly interest shall be charged after the billing date on the unpaid balances, if not paid within thirty (30) days of the billing date.
- 9. Notwithstanding Section 1 above, the City Assessor and/or Municipality have the right to terminate the Agreement by providing twelve months written notice prior to the beginning of assessment work for the tax year. Such notice to terminate must be sent by certified mail to the other party at the address set forth above. For example, to terminate effective as of the assessment year 2026 assessment, the party must provide written notice of termination to the other party no later than February 1, 2024. Provided further, that this agreement may be terminated at any time by the St. Francis City Council on charges by the Minnesota Commissioner of Revenue on neglect of duty on the part of the City Assessor.
- 10. The relationship between the parties is that of an independent contractor. Nothing contained in this Agreement is intended to or should be construed as creating the relationship of copartners, employee/employer, or joint ventures between the Municipality and the City Assessor. No tenure or any

rights or benefits, including Workers' Compensation, Unemployment Insurance, medical care, sick leave, vacation leave, severance pay, PERA, or other benefits available to Municipality employees will accrue to the City Assessors or employees of the City Assessors performing services under this Agreement. The relationship between the parties is that of an independent Contractor, the Municipality having no control as to the details of the work nor over the hours or time devoted to said task to be accomplished, said concern of the Municipality being limited only to the results of said work and not the means by which it is accomplished.

- 11. The City Assessors agree they will defend, indemnify, and hold harmless the Municipality, its officers and employees, against any and all liability, loss, costs, damages, and expenses which the Municipality, its officers or employees, may hereafter sustain, incur, or be required to pay arising out of the City Assessors' performance or failure to adequately perform his obligations pursuant to this Agreement.
- 12. All data collected, created, received, maintained, or disseminated for any purposes by activates of the City Assessors because of this Agreement is governed by the Minnesota Government Data Practiced Act, Minnesota Statutes Chapter 13, as amended, the Minnesota Rules implementing such act now in force or as adopted, as well as federal regulations on data privacy.
- 13. Pursuant to Minnesota Statutes 16B.06 subd. 4, the City Assessor agrees that the Municipality, the State Auditor, the Minnesota Department of Revenue, or any of their duly authorized representatives at any time during normal business hours and as often as they may reasonably deem necessary will have access to and the right to examine, audit, excerpt, and transcribe any books, documents, papers, records, etc, which are pertinent to the accounting practices and procedures of the City Assessors and involve transactions relating to this Agreement.
- 14. During the performance of this Agreement, the City Assessors agree that no person will, on the grounds of race, color, religion, age, sex, disability, marital status, public assistance, criminal record, creed, national origin or sexual orientation be excluded from full employment rights in, participation in, be denied the benefits of, or be otherwise subjected to discrimination under any and all applicable federal and state laws against discrimination.
- 15. a) The City Assessors warrant and represent that they are currently licensed as assessors by the State of Minnesota. In the event said license is cancelled, revoked, suspended or expires during the term of the contract, the City Assessors agree to immediately inform the Municipality. The Municipality will pay only for serviced pursuant to such licensing requirements.
  - b) The City Assessors will comply with all applicable federal and state statutes and regulations as well as local ordinances.
  - c) Failure to meet the requirements of Paragraphs a) and b) above may be cause for cancellation of this Agreement effective the date of receipt of notice of cancelation, notwithstanding the provisions of Sections 1 and 9 above.

16. Any reports, studies, photographs, negatives, or other documents prepared by the City Assessor in the performance of his obligations under this Agreement will be the exclusive property of the Municipality, and all such materials will be remitted to the Municipality by the City Assessors upon completion, termination, or cancellation of this Agreement upon the request of the Municipality. The City Assessors will not use, willingly allow, or cause to have such materials used for any purpose other than performance of the City Assessor's obligations under this Agreement without the prior written consent of the Municipality.

IN WITNESS THEROF, the Municipality and City Assessor have herby executed this agreement this \_\_\_\_\_ day of \_\_\_\_\_, 20\_\_\_\_.

### **CITY OF ST. FRANCIS**

By:
Title:
Dated:
By:
Title:
Dated:
CITY ASSESSORS
By:
Title: Erik A. Skogquist, SAMA License #3121
Dated:
By:
Title: Mary Wells, SAMA License #3561
Dated:



# CITY COUNCIL AGENDA REPORT

TO:	Mayor and Council
FROM:	Kate Thunstrom, City Administrator
SUBJECT:	Potential Change Orders (PCO) – City Hall / Fire Station Project
DATE:	November 6, 2023

### **OVERVIEW:**

As the City Hall and Fire Station project moves forward there are potential change orders that may be brought forward. These potential change orders will be an approval of the contractor and subs to move forward and are a commitment by the City when signed that we are honoring the final change order. The final change order document will be submitted with pay applications.

### PCO's for tonight's meeting:

Total Project Impact		\$8,838.18 Increase	9
PCO #002	Material	(\$2,000.34)	Savings on generator
PCO #002	Labor	\$15,450.52	Increase on generator
PCO #001	Material	(\$3,112.00)	Savings on code and wall rating updates
PCO #001	Labor	(\$1,5000.00)	Savings on code and wall rating updates

### ACTION TO BE CONSIDERED:

Council to review and recommend approval of PCO's as identified.

Attachments:

- PCO #001, Labor and Material for Code Changes and Plan Review Updates
- PCO #002, Labor and Material for Generator and Drawing Updates





Project: 4020 - St. Francis Clty Hall & Fire Station 3740 Bridge St NW St. Francis, Minnesota 55070

### Prime Contract Potential Change Order #002: CE #002 - PR 02 Generator, and Drawing Updates (Labor)

	ana Brannig	opaatoo (Laboi)	
TO:	St. Francis, MN (City of) 23340 Cree Street NW St. Francis, Minnesota 55070	FROM:	
PCO NUMBER/REVISION:	002/0	CONTRACT:	4020 St. Francis Clty Hall & Fire Station
REQUEST RECEIVED FROM:		CREATED BY:	Ryan Byrne (Stahl Construction Company)
STATUS:	Pending - In Review	CREATED DATE:	10/17/2023
REFERENCE:		PRIME CONTRACT CHANGE ORDER:	None
FIELD CHANGE:	No		
LOCATION:		ACCOUNTING METHOD:	Amount Based
SCHEDULE IMPACT:		PAID IN FULL:	No
EXECUTED:	No	SIGNED CHANGE ORDER RECEIVED DATE:	
		TOTAL AMOUNT:	\$15,450.52

POTENTIAL CHANGE ORDER TITLE: CE #002 - PR 02 Generator, and Drawing Updates (Labor)

CHANGE REASON: Design Development

POTENTIAL CHANGE ORDER DESCRIPTION: (The Contract Is Changed As Follows) CE #002 - PR02 Generator, Utilities Precast and Multiple Drawing Updates

### ATTACHMENTS:

St. Francis PR #2.pdf , \_Falcon Mechanical.pdf , \_Tekton.pdf , \_Sentra Sota.pdf , \_AJ Moore Electric.pdf , \_PR-02\_St Francis.pdf

#	Budget Code	Description	Amount
1	26-0000S DEMO.Electrical/Low Voltage.SUBCONTRACT	PR02 Update	\$4,619.78
2	03-4100S Precast Concrete.SUBCONTRACT	PR02 Update	\$0.00
3	03-0000S Concrete.SUBCONTRACT	PR02 Update	\$0.00
4	08-4000S Glass / Glazing.SUBCONTRACT	PR02 Update	\$600.00
5	02-4116S DEMO.Building Demolition.SUBCONTRACT	PR02 Update	\$0.00
6	21-0000S Fire Suppression.SUBCONTRACT	PR02 Update	\$0.00
7	22-0000S Plumbing.SUBCONTRACT	PR02 Update	\$2,112.00
8	05-0500S Erect Metals.SUBCONTRACT	PR02 Update	\$1,670.00
9	23-0000S DEMO.HVAC.SUBCONTRACT	PR02 Update	\$4,091.00
10	32-1600S Site Concrete.SUBCONTRACT	PR02 Update	\$0.00
11	01-7013M Survey / Layout.MATERIAL	PR02 Update	\$0.00
12	06-1000S Rough Carpentry.SUBCONTRACT	PR02 Update	\$1,372.00



#	Budget Code	Description	Amount				
13	09-9000S Painting / Coatings.SUBCONTRACT	PR02 Update	\$250.00				
		Subtotal:	\$14,714.78				
	GC Fee 5%						
		Grand Total:	\$15,450.52				

Ginnie Schneider (Brunton Architects & Engineers, Inc.)

St. Francis, MN (City of)

23340 Cree Street NW St. Francis, Minnesota 55070

### SIGNATURE

DATE

SIGNATURE

DATE

SIGNATURE

DA 30





Project: 4020-10 - St. Francis City Hall & Fire Station-Material 3740 Bridge Street NW St. Francis, Minnesota 55070

# Prime Contract Potential Change Order #002: CE #003 - PR02 Generator, Utilities Precast and Multiple Drawing Updates (Material)

TO:	St. Francis, MN (City of) 23340 Cree Street NW St. Francis, Minnesota 55070	FROM:	Stahl Construction Company 861 E. Hennepin Avenue, Suite 200 Minneapolis, Minnesota 55414
PCO NUMBER/REVISION:	002 / 0	CONTRACT:	4020-10 - St. Francis City Hall & Fire Station-Material Prime Contract
REQUEST RECEIVED FROM:		CREATED BY:	Ryan Byrne (Stahl Construction Company)
STATUS:	Pending - In Review	CREATED DATE:	10/17/2023
REFERENCE:		PRIME CONTRACT CHANGE ORDER:	None
FIELD CHANGE:	No		
LOCATION:		ACCOUNTING METHOD:	Amount Based
SCHEDULE IMPACT:		PAID IN FULL:	No
EXECUTED:	No	SIGNED CHANGE ORDER RECEIVED DATE:	
		TOTAL AMOUNT:	(\$2,000.34)

POTENTIAL CHANGE ORDER TITLE: CE #003 - PR02 Generator, Utilities Precast and Multiple Drawing Updates (Material)

CHANGE REASON: Design Development

**POTENTIAL CHANGE ORDER DESCRIPTION:** (*The Contract Is Changed As Follows*) <u>CE #003 - PR02 Generator, Utilities Precast and Multiple Drawing Updates (Material)</u>

### ATTACHMENTS:

St. Francis - PR-2 - 10-16-23.pdf , Falcon Mechanical.pdf , Sentra Sota.pdf , AJ Moore Electric.pdf , Ben's Structural.pdf

#	Budget Code	Description	Amount
1	08-1000S Doors / Frames / Hardware.SUBCONTRACT	PR02 Updates	\$2,577.00
2	05-1000S Furnish Metals.SUBCONTRACT	PR02 Updates	\$659.00
3	03-0000S Concrete.SUBCONTRACT	PR02 Updates	\$0.00
4	26-0000S Electrical / Low Voltage.SUBCONTRACT	PR02 Updates	\$(22,504.34)
5	03-4100S Precast Concrete.SUBCONTRACT	PR02 Updates	\$0.00
6	08-4000S Glass / Glazing.SUBCONTRACT	PR02 Updates	\$0.00
7	21-0000S Fire Suppression.SUBCONTRACT	PR02 Updates	\$0.00
8	22-0000S Plumbing.SUBCONTRACT	PR02 Updates	\$11,874.00
9	23-0000S HVAC.SUBCONTRACT	PR02 Updates	\$5,354.00
10	32-1600S Site Concrete.SUBCONTRACT	PR02 Updates	\$0.00
11	09-9000S Painting / Coatings.SUBCONTRACT	PR02 Updates	\$40.00
		Subtotal:	\$(2,000.34)
GC	GC Fee 1%		
	Grand Total:		





Project: 4020 - St. Francis Clty Hall & Fire Station 3740 Bridge St NW St. Francis, Minnesota 55070

# Prime Contract Potential Change Order #001: CE #001 - PR01 Code Changes and Plan Review Updates (Labor)

TO:	St. Francis, MN (City of) 23340 Cree Street NW St. Francis, Minnesota 55070	FROM:	
PCO NUMBER/REVISION:	001/0	CONTRACT:	4020 St. Francis Clty Hall & Fire Station
REQUEST RECEIVED FROM:		CREATED BY:	Ryan Byrne (Stahl Construction Company)
STATUS:	Pending - In Review	CREATED DATE:	10/17/2023
REFERENCE:		PRIME CONTRACT CHANGE ORDER:	None
FIELD CHANGE:	No		
LOCATION:		ACCOUNTING METHOD:	Amount Based
SCHEDULE IMPACT:		PAID IN FULL:	No
EXECUTED:	No	SIGNED CHANGE ORDER RECEIVED DATE:	
		TOTAL AMOUNT:	(\$1,500.00)

POTENTIAL CHANGE ORDER TITLE: CE #001 - PR01 Code Changes and Plan Review Updates (Labor)

CHANGE REASON: Design Development

**POTENTIAL CHANGE ORDER DESCRIPTION:** (*The Contract Is Changed As Follows*) <u>CE #001 - PR01 Code Plan Updates (Labor)</u>

### ATTACHMENTS:

SF City Hall- RFCDeduct 1- PDI 10.16.23.pdf , \_08 7100-Door Hardware.pdf , \_PR-01\_Struct\_St Francis.pdf , \_PR-01\_Arch\_St Francis.pdf , \_PR-01\_Arch\_St Francis.pdf

#	Budget Code	Description	Amount
1	03-4100S Precast Concrete.SUBCONTRACT	Precast Updates	\$0.00
2	09-2000S Drywall.SUBCONTRACT	Code and Wall rating updates	\$(1,500.00)
3	03-0000S Concrete.SUBCONTRACT	Storm Shelter / Foundation Plan	\$0.00
4	07-5000S Roofing.SUBCONTRACT	Cut for elevator @ Roof	\$0.00
	Subtotal:		
	GC Fee 5%		
		Grand Total:	\$(1,500.00)





Project: 4020-10 - St. Francis City Hall & Fire Station-Material 3740 Bridge Street NW St. Francis, Minnesota 55070

# Prime Contract Potential Change Order #001: CE #001 - PR01 Code Changes and Plan Review Updates (Material)

	0		
TO:	St. Francis, MN (City of) 23340 Cree Street NW St. Francis, Minnesota 55070	FROM:	Stahl Construction Company 861 E. Hennepin Avenue, Suite 200 Minneapolis, Minnesota 55414
PCO NUMBER/REVISION:	001/0	CONTRACT:	4020-10 - St. Francis City Hall & Fire Station-Material Prime Contract
REQUEST RECEIVED FROM:		CREATED BY:	Ryan Byrne (Stahl Construction Company)
STATUS:	Pending - In Review	CREATED DATE:	10/17/2023
REFERENCE:		PRIME CONTRACT CHANGE ORDER:	None
FIELD CHANGE:	No		
LOCATION:		ACCOUNTING METHOD:	Amount Based
SCHEDULE IMPACT:		PAID IN FULL:	No
EXECUTED:	No	SIGNED CHANGE ORDER RECEIVED DATE:	
		TOTAL AMOUNT:	(\$3,112.00)

POTENTIAL CHANGE ORDER TITLE: CE #001 - PR01 Code Changes and Plan Review Updates (Material)

CHANGE REASON: Design Development

**POTENTIAL CHANGE ORDER DESCRIPTION:** (*The Contract Is Changed As Follows*) <u>CE #001 - PR01 Code Changes and Plan Review Updates (Material)</u>

### ATTACHMENTS:

St. Francis - PR-1 - 10-16-23.pdf , SF City Hall- RFCDeduct 1- PDI 10.16.23.pdf , 08 7100-Door Hardware.pdf , PR-01\_Struct\_St Francis.pdf , PR-01\_Arch\_St Francis.pdf , PR-01 Narrative\_St Francis.pdf

#	Budget Code	Description	Amount
1	08-1000S Doors / Frames / Hardware.SUBCONTRACT	Wall rating changes for code	\$(2,612.00)
2	05-1000S Furnish Metals.SUBCONTRACT	Ships ladder tread positioning	\$0.00
3	03-4100S Precast Concrete.SUBCONTRACT	Precast updates	\$0.00
4	09-2000S Drywall.SUBCONTRACT	Code and wall rating updates	\$(500.00)
5	03-0000S Concrete.SUBCONTRACT	Storm shelter / foundation plan	\$0.00
6	07-5000S Roofing.SUBCONTRACT	Cut for elevator at roof	\$0.00
		Subtotal:	\$(3,112.00)
GC	GC Fee 1%		
		Grand Total:	\$(3,112.00)



# CITY COUNCIL AGENDA REPORT

**TO:** Kate Thunstrom, City Administrator

FROM: Paul Carpenter, Public Works Director

**SUBJECT:** Surplus Property

DATE: November 6, 2023

### **OVERVIEW:**

The new Public Works water/wastewater crane truck is now in service and we no longer need the old one that it has replaced.

Per recommendation from Enterprise, staff will dispose of this vehicle via Municibid. Municibid is used by more than 2500 governments and schools nationally to sell vehicles, equipment, and tools. Municibid requires no costs, fees, or contracts. St. Francis city code 8-7-3 authorizes the City to sell supplies, materials, or equipment at the highest price utilizing an electronic selling process in an open and interactive environment.

### ACTION TO BE CONSIDERED:

To adopt Resolution 2023-62 declaring the listed vehicle, 2007 Dodge Crane Truck with V.I.N. 3D6WH46A77G785241, as surplus to be disposed of under the guidelines of the St. Francis city code.

### **BUDGET IMPLICATION:**

None. Work performed prepping the vehicle for disposal will be conducted during regular business hours.

Attachments:

 Resolution 2023-62 Declaring Surplus Property and Authorizing the Disposal of said Property

### CITY OF ST. FRANCIS ST. FRANCIS, MN ANOKA COUNTY

### **RESOLUTION 2023-62**

### A RESOLUTION DECLARING SURPLUS PROPERTY AND AUTHORIZING THE DISPOSAL OF SAID PROPERTY

WHEREAS, Section 8-7-3 of the St. Francis City Code entitled "Disposal of Excess Property" outlines the procedure for disposal of City owned property; and

WHEREAS, pursuant to Section 8-7-3, the City has identified property owned by the City that is no longer needed for municipal service; and

WHEREAS, by the City Council of the City of St. Francis that the following property is hereby classified as surplus property, with the approximate value said property assigned as follows:

Surplus Property: 2007 Dodge Crane Truck VIN 3D6WH46A77G785241 Estimated Value Highest bidder on Auction/Ebid

ADOPTED BY THE CITY COUNCIL OF THE CITY OF ST. FRANCIS THIS 6<sup>th</sup> DAY OF NOVEMBER, 2023.

APPROVED:

ATTEST:

Joseph Muehlbauer, Mayor

Jennifer Wida, City Clerk



# CITY COUNCIL AGENDA REPORT

TO: City Administrator, Kate Thunstrom
FROM: Public Works Director; Paul Carpenter
SUBJECT: Rink Management Agreement
DATE: November 6, 2023

### **OVERVIEW:**

Based on last year's successful ice-skating season, we would like to again partner with the St Francis Home Run Club to manage our ice-skating facilities.

### Our goals continue to be:

1. Follow Council direction to stay within our operation and maintenance budget for our parks.

2. Continue to manage overtime while maintaining the highest quality standard for snow and ice removal on our City streets.

We had a successful 51-day season last year. The St Francis Home Run Club, an Insured Local Non-Profit Charitable Organization would like to manage the warming house again this season. They provide rink attendants, care for the rinks/facility, provide snow removal for the facility for a fee and provide snack vending with a small portion of the proceeds coming back to the City to cover any additional cost we may incur. Our Public Works Team will work with the organization to flood and maintain the ice. We are proposing a 51-day season (closed Christmas Day). This will run from 12-22-2023 thru 2-11-2024, weather permitting. The time selected for this season will allow ice making to happen during what should be the "optimum weather period", thus further reducing the amount of man hours it will take to make and maintain the ice. Of course, only if the weather permits.

### **ACTION TO BE CONSIDERED:**

A motion to authorize the Mayor to sign the Rink Management Agreement entering the City into a contract with The St Francis Home Run Club to manage the outdoor Ice Skating Facility.

### **BUDGET IMPLICATION:**

The payment the Home Run Club would receive is approximately \$8,364.00 weather permitting. This is based on a 51-day season (12-22-2023 thru 2-11-2024). This is a budgeted item and would be paid out of our Parks operation and maintenance budget.

Attachments:

Management Agreement

### MANAGEMENT AGREEMENT

THIS MANAGEMENT AGREEMENT is made and entered into this <u>6th</u> day of <u>November</u>, 2023, by and between the City of St. Francis, a Minnesota municipal corporation (the "City"), and St Francis Homerun Club, a Minnesota Nonprofit 501 C3 Charitable Organization (the "Contractor").

WHEREAS, Contractor is in the business of providing management services at recreational facilities including ice arenas and outdoor skating rinks; and

WHEREAS, the City desires to retain the services of Contractor to manage its outdoor skating rinks.

NOW, THEREFORE, in consideration of the foregoing premises, the mutual covenants and conditions set forth herein, and other good and valuable consideration, the receipt and sufficiency of which is hereby acknowledged, the parties agree as follows:

1. <u>MANAGEMENT SERVICES</u>. The City hereby retains Contactor to provide management services at the City's outdoor skating rinks. In connection with the foregoing, Contractor shall be responsible for the following:

- (A) Contractor shall provide all operational staff and shall be exclusively responsible for the management of such personnel and the payment of all wages and withholdings in connection therewith. Contractor shall provide site-specific training to all staff members with a focus on providing excellent customer service.
- (B) Contractor shall maintain all ice surfaces and keep the same free from snow and debris.
- (C) Contractor shall keep all walkways free from ice and snow.
- (D) Contractor shall clean and maintain the interior of the warming house and provide all supplies in connection therewith. Contractor's duties shall include, without limitation, vacuuming, cleaning bathrooms, cleaning windows, restocking toilet paper, hand soap, and hand towels, and providing basic first aid supplies.
- (E) Contractor shall keep all outdoor areas free from trash and debris.
- (F) Contractor shall ensure that all City ordinances, rules, and regulations are followed and enforced.
- (G) Contractor shall ensure that the ice rinks are used only by members of the public and for no private purpose or event without the City's prior written consent.
- (H) Contractor shall immediately notify the City in the event repairs are required to any building, equipment, or area.

- (I) Contractor shall secure all buildings and equipment when not in use and will be liable for any damages, thefts or other costs resulting from the failure to properly secure any building or equipment.
- (J) Contractor shall manage and take full responsibility for all concession activities, including obtaining all necessary licenses and permits and providing all concession merchandise and supplies. On a monthly basis, Contractor shall provide the City with a written report showing concession revenues, product costs, and the gross margin for each month. Along with such report, Contractor shall pay the City an amount equal to ten percent (10%) of the gross margin shown on such report. Contractor shall be entitled to retain the balance of concession proceeds, which amounts shall be in addition to the Management Fee paid hereunder.
- (K) Contractor shall ensure that any costs incurred in connection with the maintenance or operation of the ice rinks, above and beyond the Management Fee, are within budgeted amounts or otherwise approved in advance by the City.

2. <u>CITY RESPONSIBILITIES</u>. Notwithstanding any language in this Agreement to the Contrary, the City shall be responsible for the following:

- (A) The City shall perform all building and grounds repairs.
- (B) The City shall plow all parking areas.
- (C) The City shall provide basic utilities, including water, sewer, garbage, and local phone service (no long distance).
- (D) The City shall provide one (1) handicapped-accessible toilet (mini-biff) and shall be responsible for cleaning and maintaining the same.
- (E) The City shall provide blue hand towel service.
- (F) The City's Public Works Department shall work with the Contractor to make ice for the purpose of skating as weather and time permits. The Contractor must have all snow and debris removed from the ice surface before City Staff will attempt to make ice.
- 3. <u>MANAGEMENT FEE</u>.
- (A) For all services provided pursuant to this Agreement, the City shall pay Contractor the sum of One Hundred Sixty Four and 00/100 Dollars (164.00) per day of open operation (the "Management Fee").
- (B) Contractor acknowledges and agrees that the Management Fee shall constitute Contractor's entire compensation hereunder. All expenses of every kind incurred by Contractor in its performance under this Agreement shall be the sole responsibility of and be promptly paid by Contractor.

(C) All keys, property, and equipment must be returned by Contractor and a final inspection/inventory of the property must be performed by the City prior to the payment of the final installment of the Management Fee.

4. <u>TERM</u>. The term of this Agreement will be for the duration of the 2023-2024 ice skating season, which is anticipated to run approximately 51 days from **December 22nd, 2023**, through **February 11th, 2024**, weather permitting (closed Christmas Day). Notwithstanding the foregoing, this Agreement may be terminated at any time:

- (A) Upon the mutual written agreement of the parties;
- (B) By the City in the event the Contractor fails to fully and satisfactorily perform in accordance with the terms and conditions of this Agreement; provided, the City must provide Contractor with written notice and ten (10) days to correct the failure prior to termination.
- (C) By the City, immediately and without prior notice, in the event Contractor (i) files bankruptcy or becomes insolvent, (ii) sells all or substantially all of its assets, or (iii) dissolves or files a notice of intent to dissolve.

5. <u>CONTRACTOR'S REPRESENTATIONS</u>. In order to induce the City to enter into this Agreement, Contractor makes the following representations to the City:

- (A) The Contractor has visited the City's outdoor ice skating rinks and has had the opportunity to become familiar with and is satisfied as to the conditions that may affect its ability to perform under this Agreement.
- (B) The Contractor is familiar with and is satisfied as to all federal, state, and local laws and regulations that may affect its ability to perform under this Agreement.

6. <u>INDEPENDENT CONTRACTOR STATUS</u>. Contractor shall perform under this Agreement as an independent contractor and nothing contained herein is intended or shall be construed to make or constitute Contractor as the agent, employee, partner, joint venturer, or representative of the City, but rather Contractor shall act and perform hereunder according to its own means and methods, which means and methods shall at all times be under its exclusive charge and control.

7. <u>INSURANCE</u>. During the term of this Agreement, Contractor will maintain the following insurance: (1) commercial general liability insurance with coverage in the minimum coverage amount of \$1,500,000 per occurrence and \$2,000,000 annual aggregate that shall cover liability arising from premises, operations, products completed operations, personal injury, advertising injury, and contractually assumed liability; and (2) workers compensation insurance; and 3) if the Contractor utilizes an automobile to perform the duties under this agreement, automobile insurance with liability limit of \$1,000,000 combined single limit. All policies of insurance shall name the City as an additional insured and shall require the insurance provider to provide the City with written notice at least thirty (30) days prior to any reduction or termination of such insurance coverage. Upon the execution of this Agreement, and any time thereafter upon

demand of the City, Contractor shall provide a certificate of insurance showing the required coverage.

8. <u>INDEMNIFICATION</u>. To the fullest extent permitted by the law, the Contractor agrees to defend, indemnify and hold harmless the City, and its employees, officials, and agents from and against all claims, actions, damages, losses, and expenses including reasonable attorney fees, arising out of the Contractor's negligence or the Contractor's performance or failure to perform its obligations under this Agreement. The Contractor indemnification obligations shall apply to the Contractor's subcontractor(s), or anyone directly or indirectly employed or hired by the Contractor, or anyone for whose acts the Contractor may be liable. The Contractor agrees this indemnity obligations shall survive the completion or termination of this Agreement.

9. <u>REMEDIES</u>. In the event of the breach of this Agreement by Contractor, the City shall be entitled to seek all remedies available at law, in equity, or otherwise. Contractor shall pay the City's costs and expenses, including reasonable attorneys' fees, incurred by the City in order to enforce this Agreement. Contractor expressly agrees that any remedies available to the City are cumulative and in no way exclusive. The seeking or exercising by the City of a particular remedy does not constitute a waiver or relinquishment by the City of its right to seek or exercise any other remedy available to it at law, in equity, or otherwise.

- 10. <u>MISCELLANEOUS</u>.
- (A) <u>Governing Law</u>. This Agreement has been executed in the State of Minnesota and shall be governed by the laws of said state, without regard to the conflict of laws rules thereof.
- (B) Entire Agreement. This Agreement constitutes the entire agreement between the parties hereto pertaining to the subject matter hereof and supersedes all prior agreements, understandings, negotiations and discussions, whether oral or written, of the parties. There are no warranties, representations or agreements among the parties in connection with the subject matter hereof, except as set forth or referred to herein.
- (C) <u>Amendment</u>. No amendment or modification of this Agreement shall be deemed effective unless made in writing and signed by both parties.
- (D) <u>Waiver</u>. No waiver of any of the provisions of this Agreement shall constitute a waiver of any other provision, nor shall such waiver constitute a continuing waiver unless otherwise expressly provided in writing.
- (E) <u>Assignment</u>. Except as otherwise provided for herein, no party may assign this Agreement without the consent of the other party. All of the terms and provisions of this Agreement shall be binding upon and shall inure to the benefit of the parties hereto and their respective transferees, successors and permitted assigns.
- (F) <u>Severability</u>. In the event any provision of this Agreement is found invalid or unenforceable by a court of competent jurisdiction, such provision will be deemed stricken. The remaining provisions of this Agreement will continue to be valid

and binding and the Agreement will be reformed to replace the stricken provision with a valid and enforceable provision that comes as close as possible to expressing the intention of the stricken provision.

- (G) <u>Captions and Headings</u>. The captions and paragraph headings used in this Agreement are for convenience of reference only, and shall not affect the construction or interpretation of this Agreement or any of the provisions thereof.
- (H) <u>Counterparts</u>. This Agreement may be executed in any number of counterparts, deach of which shall be deemed an original, but all of which shall constitute one and the same instrument.

42

IN WITNESS WHEREOF, the undersigned, intending to be legally bound, have executed this Agreement as of the date first above written.

CITY:

# **CONTRACTOR:**

Varsity

By:

ST FRANCIS HOMERUN CLUB

Baseball Coach

CITY OF ST. FRANCIS

By: \_\_\_\_\_\_ Its: \_\_\_\_\_

514843\_1



# CITY COUNCIL AGENDA REPORT

TO: Kate Thunstrom, City Administrator

**FROM:** Jenni Wida, City Clerk

**SUBJECT:** Tobacco License – Saint Francis Tobacco Inc

DATE: November 6<sup>th</sup>, 2023

# **OVERVIEW:**

We received an application from Saint Francis Tobacco Inc for a tobacco license. The location where the license will be active is 3745 Bridge St NW

# ACTION TO BE CONSIDERED:

Approve tobacco license.

Attachments:

• Application



Phone: 763.753.2630 Fax: 763.753.9881

## **TOBACCO PRODUCTS LICENSE APPLICATION** FEE: \$150.00

Name of Business:	TOBACCO	······································
Street Address:	3745 Bridge St NW Saint Francis, MN 55070	(Street, City, State, Zip Code)
Mailing Address:		(Street, City, State, Zip Code)
Email Address:		
Name of Owner:	Adam Tel	
Business Phone:	Home Phone:	
Vendors Name:		
Mailing Address:	3745 Bridge St NW Saint Francis, MN 5507	0
Phone:		
TOBACCO PRODU	CTS MUST BE SOLD BEHIND THE COUNTER	• •
	icted of a crime relating to the sale of tobacco products revoked by any municipality within the last	
Have you read the at of St. Francis? Y	tached ordinance which regulates the sale of tob ES	acco products within the City
	all the information contained in this application in this application in is cause for denial or revocation of license.	s true and correct. I understand
10/25/2023	Atatil	OWNER
(Date)	(Signature) (Title)	
1	****	
Receipt #Date	Amount	

Sales Tax Form \_\_\_\_\_\_Worker's Comp Form Fire Dept. Insp #

Police Dept.

License #\_\_\_\_\_Council Approved



# **CITY COUNCIL AGENDA** REPORT

TO: Kate Thunstrom, City Administrator FROM:

Darcy Mulvihill, Finance

SUBJECT: Arbitrage Monitoring-Ehlers

DATE: November 6, 2023

# **OVERVIEW:**

With the sale of the bonds for the Fire Station/City Hall project, the city needs to have Arbitrage Monitoring in place. This service would watch to make sure we are meeting the requirements the federal government has on us for these tax-exempt bonds. The fee for just the 2023A Bonds is \$600 per year. Any payment due to the IRS is due within 60 days on each 5-year anniversary date of the Bonds (so on the 5-year, 10-year, 15 year and final maturity date of the Bonds).

# **ACTION TO BE CONSIDERED:**

Accept the contract with Ehlers to provide Arbitrage Services for the 2023A Bonds.

# **BUDGET IMPLICATION:**

This amount will be paid from the General Fund each year.

Attachments:

Arbitrage Services Contract.

MASTER ARBITRAGE SERVICES CONTRACT FOR:

# The City of St. Francis, Minnesota



Prepared by:

Ehlers

3060 Centre Pointe Drive

Roseville, Minnesota 55113

BUILDING COMMUNITIES. IT'S WHAT WE DO.



September 28, 2023

The City of St. Francis, Minnesota 23340 Cree Street NW St. Francis, Minnesota 55070-0730

# Re: Letter of Engagement to Retain Ehlers as Arbitrage Consulting and Monitoring Agent Related to the Arbitrage Provisions of the Internal Revenue Code of 1986 and Related Treasury Regulations

All tax-exempt Obligations ("Obligations") issued by or on behalf of the City of St. Francis, Minnesota ("Issuer") are subject to the arbitrage provisions of the Internal Revenue Code of 1986 and related Treasury regulations ("Tax Code). To comply with the statute and regulations the Issuer must undertake certain analyses. Ehlers & Associates, Inc. ("Ehlers") can provide arbitrage consulting and monitoring services that comply with the Tax Code and include the necessary reports and or analyses.

This Letter of Engagement ("Letter") is being presented to memorialize and clarify the terms of the Issuer's engagement of Ehlers as the Issuer's Arbitrage Consulting and Monitoring Agent. In this regard, Ehlers agrees to provide Issuer with those services described in Appendix A ("Services"). Ehlers shall be entitled to compensation by the Issuer also as described in Appendix A.

This Letter shall be effective as of the date of its execution by the Issuer and shall remain in effect for the life of each obligation defined herein as the "Term". Notwithstanding the foregoing, this Letter may be terminated by either party upon sixty (60) days prior written notice. All outstanding Ehlers projects will be completed and invoiced prior to the deemed termination date.

To perform the engagement, Issuer agrees to provide Ehlers all documents and information as are deemed necessary to fulfill the Issuer's reporting requirements related to the Tax Code, and within the applicable timeframe. Issuer agrees to provide Ehlers with timely and accurate information regarding pertinent cash and investment activity as well as pertinent revenue and expenditure activities for all funds related to the required service ("Arbitrage Information").

The Issuer is obligated to pay arbitrage due within sixty (60) days of the related installment date. All installment date analysis information must be provided to Ehlers within thirty (30) days of Issuer's receipt of any such request from Ehlers. The Issuer is ultimately responsible for the completion and filing of IRS Form 8038-T or 8038-R. Issuer, and not Ehlers, shall be responsible for payment of any arbitrage payment due and any interest or penalty for failure to make timely payments.

47

2

Ehlers shall deem all Arbitrage Information provided to it by the Issuer to be accurate and free of defect, as well as not containing any material misstatements, falsehoods, or omissions of fact. Issuer acknowledges that Ehlers shall be entitled to rely on all Arbitrage Information provided by the Issuer without further investigation as to its completeness or accuracy.

Issuer shall indemnify, hold harmless and defend Ehlers from and against any damages, costs or other liabilities (including reasonable attorneys' fees) arising from or relating to any breach of this Letter by Issuer, including, but not limited to, damages, costs and other liabilities arising out of any Arbitrage Information received and distributed by Ehlers. Further, in no event shall Ehlers' total aggregate liability under this Letter be more than the amount of fees paid by Issuer to Ehlers during the Term then in effect notwithstanding anything contained herein. In addition, Issuer acknowledges that Ehlers shall not be responsible and/or liable for any errors, misstatements or omissions associated with any arbitrage report or filing form, or for the correction thereof, that was prepared or distributed by any party other than Ehlers.

This Letter constitutes the entire agreement between the parties and is intended to supersede all agreements, whether oral or written, between the parties that were entered into relative to the subject matter hereof prior to the effective date of this Letter. No amendment or modification of this Letter shall be deemed valid unless made in writing and signed by both parties.

This Letter covers the Issuer's current outstanding Obligations and any future Obligations that Ehlers is informed about. If the Issuer agrees to contract with Ehlers for Arbitrage Services, the Issuer must inform Ehlers in writing if they do not want Ehlers to provide Arbitrage services on any currently outstanding and/or future individual Obligations. The Ehlers Election Form for declining the specific obligation(s) is provided in Appendix B.

If our engagement under the terms of this Letter is acceptable, please sign this Letter in the appropriate signature block below and return a signed copy to us for our records. If, however, you do not wish to engage our services, please note that election and return a copy of this Letter to us.

Please contact me if you have any questions or would like to discuss our engagement further. Sincerely,

## **EHLERS & ASSOCIATES, INC.**

los 2. The

Stephen H. Broden Senior Arbitrage Consultant | Managing Director

48

3

## SO ACCEPTED BY ISSUER

Issuer hereby accepts this Letter and engages Ehlers to provide the services noted herein and executes this Letter as of the date noted below:

Ву:	Title:
Name:	_Date:

# **APPENDIX A**

# Arbitrage Consulting Services

Ehlers will charge Issuer a consulting fee per obligation to provide Commingled Fund Analysis, <u>advanced</u> Consulting & Training, IRS Audit Assistance, IRS Payments & Overpayment Recoveries, and any atypical analysis not described above. Ehlers will charge fees in accordance with the fee schedule set forth below.

# **Base fee**

### \$300 per hour

# Arbitrage Reporting Services

Issuer engages Ehlers to provide the following services in connection with the preparation and distribution of Issuer's arbitrage reports, preparation of IRS filing forms, recommendations in connection with all Obligations of the Issuer subject to the Tax Code and for which arbitrage reports or filings are required. During the Term of the engagement, Ehlers shall provide the services hereinafter described with respect to all existing Obligations subject to the Tax Code and having arbitrage requirements. Ehlers shall provide these services for and any future Obligations that Ehlers is informed about. The Issuer must inform Ehlers in writing if they do not want Ehlers to provide Arbitrage services on any currently outstanding and/or future individual Obligations (see Appendix B for the Ehlers Election Form).

Ehlers agrees to provide the following services to Issuer:

- 1. Maintain a system for computing and tracking the arbitrage liability and future arbitrage computation dates, as necessary.
- 2. Evaluate and make recommendations on record keeping practices for those funds and accounts subject to arbitrage compliance.
- 3. Apprise Issuer of any changes in the arbitrage regulations that may occur during the term of this Agreement.
- 4. Issuer acknowledges that, in its sole discretion, Ehlers may contract with third parties selected by Ehlers for the performance of some of the services to be performed hereunder.

If required, Ehlers will charge Issuer a report fee per obligation to determine spending exceptions, bona fide debt service fund exemptions, rebate and yield restriction amounts for all funds related to the Obligations. Ehlers will charge fees in accordance with the fee schedule set forth below.

Base fee	\$600 per bond year
Atypical Additions to Base Fee:	
Variable rate bond analysis	\$200 to \$500 per hour
IRS Form 8038-R preparation	\$500 to \$1,000 per form
Discounts to Base Fee:	
Discretionary discounts	To be determined by Ehlers

## Proposal per Issue:

As shown above and on Debt Summary

\*This adjustment replaces the Base Fee with the amount listed above for each affected obligation.

Ehlers will invoice Issuer for the amount due. The invoice is due and payable by the Issuer within 60 days of the invoice date.

# Future Fee Changes

Ehlers reserves the right to adjust fees during the Term of the engagement without prior consent of the Issuer, but not more than annually. Prior to any fee adjustments, the Issuer will be notified in writing of the revised fees and their effective date.

# **APPENDIX B**

## **Election Regarding Arbitrage Monitoring Services**

The City of St. Francis, Minnesota 23340 Cree Street NW St. Francis, Minnesota 55070-0730

For the following Obligation(s)

## **Obligation Par Amount and Legal Name**

The City of St. Francis, Minnesota ("Issuer") has issued the above-referenced obligation(s) which is/are subject to the arbitrage provisions of the Internal Revenue Code of 1986 and related Treasury regulations. Issuer has elected not to retain Ehlers & Associates, Inc. ("Ehlers") to assist it in complying with the aforementioned arbitrage requirements. Ehlers shall have no liability to Issuer with respect to Issuer's actions or omissions involving the arbitrage provisions of the Internal Revenue Code of 1986 and related Treasury regulations.

Executed this \_\_\_\_\_ day of \_\_\_\_\_, 20\_\_\_

By:			
Title:			

Name:		
Date:_	 	 

# City of St. Francis, Minnesota

Agenda Item # 4J.

Outstanding Debt (As of 09/28/2023)

General Obligation	Original Par Amount	Settlement Date	Final Maturity	Arbitrage Yield	Next Service Type	Next Service Date	Service Level	Arbitrage Provider	Budg	et Notes
General Obligation Capital Improvement Bonds, Series 2023A	\$ 13,000,000	8/24/2023	02/01/2053	3.98029870	Interim	08/24/2026	Reporting	lssuer	\$	1,800 EIP Invests Bond Proceeds





# CITY COUNCIL AGENDA REPORT

TO:	Kate Thunstrom, City Administrator
FROM:	Colette Baumgardner, Community Development Director
SUBJECT:	Geotechnical Services RFP
DATE:	November 6, 2023

# **OVERVIEW**

Anoka County Regional Economic Development is facilitating a grant to help cover the predevelopment costs of development projects. The City received a grant to help fund the predevelopment work for geotechnical evaluation associated with a potential apartment development and potential city road through the site.

The grant amount is based on an initial estimate from Braun Intertec to complete twelve soiling borings across the site. These soil borings will provide critical information regarding the buildability of the site for future development.

# ACTION TO BE CONSIDERED

Release Request for Proposals (RFP) for Geotechnical Services at 323424340035, 323424310016, and 323424310020, subject to City Attorney review as to form

# **BUDGET IMPLICATION**

The grant is for the amount in the initial estimate from Braun Intertec. If the official proposal is for more than estimate, the City will be responsible for the difference. This expense would be covered by the Economic Development budget, and there should be sufficient funds already budgeted to cover any additional expense.

# **ATTACHMENTS**

- RFP for Geotechnical Services
- Application



Request for Proposal for Geotechnical Services

Colette Baumgardner Community Development Director 23340 Cree Street NW St. Francis, MN 55070 (763) 753-2630 City of St. Francis

Request for Proposal Geotechnical Services Location: Parcel IDs: 323424340035, 323424310016, and 323424310020

Issue Date: 11/7/2023 Due Date: 11/15/2023

#### **REQUEST FOR PROPOSAL (RFP) – GEOTECHNICAL SERVICES**

Notice is herby given that proposals will be received by the City of St. Francis for geotechnical services of the property located in St. Francis, Minnesota at the parcels identified as 323424340035, 323424310016, and 323424310020. Proposals received later than 5:30 pm on Wednesday, November 15, 2023 will not be considered. A copy of this Request for Proposal (RFP) may be obtained from the City's website at https://www.stfrancismn.org.

The City reserves the right to reject any and all proposals and waive irregularities and informalities in the submittal and evaluation process. This RFP does not obligate the City to pay any costs incurred by respondents in the preparation and submission of a proposal. Furthermore, the RFP does not obligate the City to accept or contract for any expressed or implied services. The City assures that no person shall, on the grounds of race, color, national origin, or sex be excluded from participation in, be denied the benefits of, or be otherwise subjected to discrimination under any program or activity. The City further assures that every effort will be made to ensure non-discrimination in all of its programs and activities. In addition to nondiscrimination compliance requirements, the contractor(s) ultimately awarded a contract shall comply with federal, state, and local laws, statutes and ordinances relative to the execution of the work. This requirement includes, but is not limited to, protection of public and employee safety and health; environmental protection; waste reduction and recycling; the protection of natural resources; permits; fees; taxes; and similar subjects.

Dated this 7th day of November, 2023.

Colette Baumgardner Community Development Director 23340 Cree Street NW St. Francis, MN 55070 (763) 753-2630

#### SCOPE OF WORK

Scope of work includes performing twelve soil borings, sealing boring holes, reviewing and testing samples, and creating a report that summarizes findings and provides recommendations on future development design. The borings should be split evenly between locations for public improvements/parking and residential construction areas shown below.



#### WORK REQUIREMENTS

- 1) Work shall be completed between November 2023 and February 1, 2024.
- 2) All work will be done in accordance with state and local code and law requirements.
- The work shall not damage existing property and the property be restored to initial conditions within reason.
- 4) Bidding contractors shall have, maintain, and provide written documentation of the following insurance requirements during the period of performance of services for the City.
  - 1. Commercial General Liability Insurance
    - a. \$1,500,000 per occurrence/\$2,000,000 annual aggregate
    - b. The policy shall cover liability arising from premises, operations, productscompleted operations, personal injury, advertising injury, and contractually assumed liability. The City shall be endorsed as additional insured. All policies shall be written on an occurrence basis using ISO form CG 00 01 07 98 or its equivalent.

- c. Automobile Insurance
- d. Coverage shall be provided for hired, non-owned and owned auto.
- e. Minimum limits: \$1,500,000 per occurrence /\$1,500,000 annual aggregate
- 2. Workers' Compensation and Employer's Liability as required by Minnesota Law.
- 3. Certificate of insurance must indicate if the policy is issued on a claims-made or occurrence basis.
- 4. All Certificates of Insurance shall provide that the insurance company gives the City sixty (60) days prior written notice of cancellation, non-renewal and/or any material change in policy.
- 5. The above sub-paragraphs establish the City's insurance requirements, and it is the sole responsibility of Contractor to purchase and maintain additional insurance that may be necessary in connection with this Proposal as it deems fit.
- Certificate of Insurance must indicate if the policy is issued pursuant to these requirements. Contractor shall not commence work until the Contractor has obtained the required insurance and filed an acceptable Certificate of Insurance with the City. Copies of insurance policies shall be submitted to the City upon request.
- 7. Nothing in this RFP shall constitute a waiver by the City of any statutory or common law immunities, limits, or exceptions on liability.

Certificates shall specifically indicate if the policy is written with an admitted or non-admitted carrier. Best's Rating for the insurer shall be noted on the Certificate, and shall not be less than A.

#### **RFP TIMELINE**

November 7, 2023	Release RFP
November 15, 2023	Proposals Due
November 20, 2023	Proposals Reviewed by City Council, Selection Made
November 21, 2023	Contractor Notified
February 1, 2024	Final Report Submitted

#### **TERMS AND CONDITIONS**

A. RFP Preparation Costs. Proposers shall bear all costs associated with proposal preparation, submission and attendance at presentation interviews, or any other activity associated with this RFP or otherwise.

B. Proposal Signature. The Cover Letter and Certification pages of the RFP shall be signed by the individual Proposer or a principal of the Proposer who is fully authorized to act on behalf of the Proposer(s) and can be held accountable for all representations.

C. Proposal Errors. Should the Proposer believe that an error appears in the RFP documents, Proposer shall notify the Project Information Contact below.

City of St. Francis Attn: Colette Baumgardner <u>cbaumgardner@stfrancismn.org</u> 763-235-2301

D. Withdrawal of Proposals. Any Proposer may withdraw a submitted proposal at any time by notifying, in writing, the Project Information Contact below.

City of St. Francis Attn: Colette Baumgardner <u>cbaumgardner@stfrancismn.org</u> 763-235-2301

E. Key Contact Person. The successful proposer will be expected to identify an individual to serve as the key contact person with the City. Any changes in the key contact person during the course of the project term must be agreed upon by the City, in advance.

F. Negotiation of Contract. The RFP award is subject to successful negotiation of a contract between the successful proposer and the City. The contract will include terms set forth in this section of the RFP and proposer's proposal. The City may, in its sole discretion, re-negotiate and/or award to another successful Proposer. Submission of a proposal as provided herein shall neither obligate nor entitle a prospective Proposer to enter into a contract with the City of St. Francis.

G. Proposer/City Relationship. The successful proposer will be required to work closely with City Staff during the course of the work.

H. Stop Work. The successful proposer shall stop work on the property and notify City if any additional work outside to the scope of work is identified.

I. Cost sheet Exceedance. Cost increases shall be submitted to the City in writing prior to authorization of payment.

#### **GENERAL CONDITIONS**

A. Invitation for Proposals. The issuance of this Request for Proposal ("RFP") constitutes only an invitation to submit proposals to the City of St. Francis. It is not to be construed as an official request for bids, but as a means by which the City can acquire information related to retaining Contractor services.

B. Submission of Proposals. The City is not obligated to respond to any proposal submitted nor is the City legally bound in any manner whatsoever by the submission of a proposal.

C. Compliance with Minimum Standards. The City reserves the right to determine, in its sole and absolute discretion, whether any aspect of any proposal satisfactorily meets the criteria established in this RFP.

D. Additions, Amendments, and Withdrawal/Cancellation of RFP. The City reserves the right to add to, amend, withdraw and/or cancel, in part or entirely, this RFP for any reason and at any time with no

liability to any prospective Proposer for any costs or expenses incurred in connection with the RFP or otherwise. If any part of the RFP is revised, addenda to the RFP will be provided to all Proposers who provided a copy of the RFP.

E. Cancellation. The City reserves the right, without any liability, to cancel the award of any proposals at any time before execution of any subsequent contract or agreement documents by all parties.

F. City Interests. The City reserves the right to reject any and all proposals which do not, in the City's judgment, serve the best interests of the City. The City also reserves the right to accept other than the lowest cost proposal.

G. City Rights. The City has broad rights with respect to the proposal detailed in this RFP. The City of St. Francis may decide to contract with more than one entity to develop the services contemplated herein. The City also reserves the right to:

- a. Withdraw this Request for Proposal at any time.
- b. Accept any proposal.
- c. Reject all proposals.
- d. Reject any proposal which, in its sole judgment, does not serve its best interests.
- e. Waive minor irregularities in the proposal request process.

H. Contract Negotiation. It is understood that any proposal received and evaluated by the City can be used as a basis for direct negotiation of the cost and terms of a contract between the City and the particular individual or entity submitting such a proposal. The City of St. Francis reserves the right to negotiate pertinent contract terms concurrently with any number of individuals or entities as it deems in the City's best interests, whether or not such individuals or entities submitted a proposal. It is the intention of the City to subsequently enter into a contract with the individual or entity with which the City can make the most satisfactory arrangements for its needs.

I. City Not Liable. It is agreed by and between the parties of this RFP that in no event shall the City itself nor any official, officer, employee, or agent of the City in any way be personally liable or responsible for any covenant or agreement therein obtained whether expressed or implied, nor for any statement, representation or warranty made herein or in any connection with this RFP.

J. Public Record/Confidentiality. Proposals submitted become a matter of public record. Information supplied by the Proposer to the City is subject to the Minnesota Government Data Practices Act, Minnesota Statutes Chapter 13. Such information is public unless it falls within one of the exceptions in the Act, such as security information, trade secret information, or labor relations information pursuant to Minnesota Statute Section 13.37. If the Proposer believes any non-public information will be supplied in response to the RFP, the Proposer shall take reasonable steps to identify and provide reasonable justification to the City regarding which data, if any, falls within the Minnesota Government Data Practices Act exceptions. The Proposer agrees as a condition of submitting a proposal that the City will not be held liable or accountable for any loss or damage which may result from a breach of confidentiality as may be related to the responses submitted.

K. Indemnification. To the fullest extent permitted by law, Proposers agrees to defend, indemnify and hold harmless the City, and its employees, officials, and agents from and against all claims, actions, damages, losses and expenses, including reasonable attorney fees, arising out of Proposer's negligence or the Proposer's performance or failure to perform its obligations under this Proposal and any

subsequent Agreement. Proposer's indemnification obligation shall apply to the Proposer's subcontractor(s), or anyone directly or indirectly employed or hired by Proposers, or anyone for whose acts Proposers may be liable. Proposers agree this indemnity obligation shall survive the completion or termination of work requested in this RFP and any subsequent Agreement.

L. Independent Contractor. It is expressly understood that the Proposers are an "independent contractor" and not an employee of the City. Proposers shall have control over the manner in which the Services are performed under their Proposal and any subsequent Agreement. Proposers shall supply, at its own expense, all materials, supplies, equipment and tools required to accomplish the Services contemplated by this RFP. Proposers shall not be entitled to any benefits from the City, including, without limitation, insurance benefits, sick and vacation leave, workers' compensation benefits, unemployment compensation, disability, severance pay, or retirement benefits. Nothing in this RFP or any subsequent Agreement shall be deemed to constitute a partnership, joint venture or agency relationship between the Parties.

M. Proposers' Costs. The City shall not be responsible for any costs incurred by Proposers in connection with this RFP. This RFP also does not commit the City either to award a contract or to pay for any costs incurred in the preparation of a proposal.

N. Use of Proposal Ideas. The City reserves the right to use any or all Proposer ideas presented. Selection or rejection of the proposal does not affect this right.

O. Awarding of Contract. The City reserves the right not to award a contract to any Proposer(s) and to reject all proposals. If the City decides to award a contract(s), the City will award a contract(s) to the qualified Proposer(s) whose proposal the City determines best meets the needs of the City and standards of the Anoka County Predevelopment Grant.



# **PREDEVELOPMENT GRANT APPLICATION**

Property Address:

Property Owner(s) Name: (if owned by a business or LLC, name of primary contact):

PID Number(s), if known:

On a separate piece of paper, please answer the following:

- Please describe the project. Detail the site, development potential, importance to the community, site complexities and compliance with municipal land use plans (zoning, Comp Plan, etc.) – 10 pts
- 2. Has an end-user been identified? Has a purchase agreement been executed?
- 3. Financial contribution While no financial contribution is required, will the property owner be financially contributing to the "Total Expense" of all predevelopment activities outlined in the table below?
  - If so, how much?

Please complete:

PREDEVELOPMENT TASK:	CONTRACTOR:	TIMELINE FOR WORK:	BID/QUOTE AMOUNT (\$):
Ex: Geotechnical Analysis	ABC GeoTech, LLC		\$1,234.12
	TOTAL EXPENSE		\$

\*\*\*Please include copies of all quotes/bids from chosen contractors with your application.

On a separate piece of paper, please answer the following:

# 1. Please describe the project. Detail the site, development potential, importance to the community, site complexities and compliance with municipal land use plans (zoning, Comp Plan, etc.) – 10 pts

This project is a horizontal mixed use development across PIDs: 32-34-24-31-0016, 32-34-24-34-0035, 32-34-24-34-0071, and 32-34-24-34-0033. The center parcels, 32-34-24-34-0035 and 32-34-24-31-0016, are guided for medium-high density residential. The corner lots, 32-34-24-34-0033 and 32-34-24-34-0071, will be used for 1-2 story commercial use, which is aligned with their guiding.

These parcels are critical to the City's downtown district along Bridge Street. The residential component will add more residents to the district and provide housing with walking access to all three schools – elementary, middle, and high school – making it perfect for families and teachers. The school district has told the City that they are in critical need of affordable housing for teachers early in their careers.

The density is allows for 7 - 12 units per acre, and the City would be in support of an amendment for higher density. The current development partner is exploring the option for higher density to know if an apartment building would pencil out. The City has received a lot of interest from townhome developers on the site, but we would like to know if an apartment building is feasible before committing to lower density housing.

The commercial component will be the landmark that starts off the Bridge Street development. The lot previously housed a historic church that had fallen into disrepair, and it is has left a whole in the physical development of the City since. The City has little to no commercial vacancy currently, and we often have to sell perspective business owners that there is not an adequate space available for lease in the City.

The City acquired these parcels in 2018 and 2019 after they had fallen into disrepair. The City has since been going through the title and survey process, which has been challenging in this area with the Auditors plat. The survey was submitted to the County to be reviewed for Judical Land Marker approval at the end of May, and the City is awaiting feedback for sending the courts for their review.

Once the JLM is in place, the City would like to make development of this site as easy as possible.

**2.** Has an end-user been identified? Has a purchase agreement been executed? Yes – the City has entered into a Memorandum of Understanding with Northshore Development Partners for an apartment building. See MOU attached.

# 3. Financial contribution - While no financial contribution is required, will the property owner be financially contributing to the "Total Expense" of all predevelopment activities outlined in the table below?

City would like to retain its funds for any additional expenses occurred that my not be included in the estimate such as unexpected soil conditions.

## If so, how much?

PREDEVELOPMENT	CONTRACTOR:	TIMELINE FOR	BID/QUOTE
TASK:		WORK:	AMOUNT (\$):
Preliminary	Braun Intertec	Fall 2023	\$8,500
Geotechnical			
Evaluation			



# CITY COUNCIL AGENDA REPORT

TO:	Kate Thunstrom, City Administrator
FROM:	Darcy Mulvihill, Finance Director
	Natalie Santillo, Accounting Tech/Deputy Clerk
SUBJECT:	Payment of Claims
DATE:	November 6, 2023

# **OVERVIEW:**

Attached are the bills received since the last council meeting. Total checks to be written are \$235,336.50 plus any additional bills that are handed out at council meeting.

Other Payments to be approved:

Debt service payments -N/A

Direct Transfers from Previous Month-N/A

Credit Card Payment- N/A

Manual Checks-N/A

# **ACTION TO BE CONSIDERED:**

Approved under consent agenda to allow the Finance Director to draft checks or ACH withdrawals for the attached bill list. Please note additional bills may be handed out at the council meeting.

## **BUDGET IMPLICATION:**

City bills

Attachments:

• Packet List-\$235,336.50

EXP CHECK RUN DATES 11/07/2023 - 11/07/2023 POSTED AND UNPOSTED OPEN - CHECK TYPE: PAPER CHECK

Invoice Numbe						
Inv Ref #	Vendor Description GL Distribution	Invoice Date Due Date Entered By	Invoice Amount	Amount Due	Status	Posted Post Date
<b>Vendor 17 - /</b> 10911	ALLIED BLACKTOP COMPANY					
00033559	ALLIED BLACKTOP COMPANY STREET SWEEPING	10/30/2023 ЈЅНООК	7,865.00	7,865.00	Open	N 11/06/2023
	603-49490-40403	STREET SWEEPING	7,865.00			
Total Vendor	17 - ALLIED BLACKTOP COMPANY					
			7,865.00	7,865.00		
.11142023	- ALLINA HEALTH					
00033531	ALLINA HEALTH OUTPATIENT MEDS - SFFD	05/24/2023 NSANTILLO	493.14	493.14	Open	N 11/06/2023
	101-42210-40217	OTHER OPERATING SUPPLIES	493.14			
Total Vendor	6592 - ALLINA HEALTH					
			493.14	493.14		
<b>vendor 7258</b> - 1054	- ALWAYS BRIGHT LIGHTS LTD					
00033579	ALWAYS BRIGHT LIGHTS LTD REPAIRED/STICHED DAMAGED SU	11/01/2023 MMER BANNERS DMULVIHILL	150.00	150.00	Open	N 11/06/2023
	101-45200-40311	CONTRACT	150.00			
Total Vendor	7258 - ALWAYS BRIGHT LIGHTS L	TD				
			150.00	150.00		
290	- ANOKA COUNTY FIRE PROTECTION					
00033557	ANOKA COUNTY FIRE PROTECTIO EDUCATION/TRAINING-C. YOUNG	NSANTILLO	240.00	240.00	Open	N 11/06/2023
Total Vendor	5496 - ANOKA COUNTY FIRE PROT	ECTION C		2.10.55		
			240.00	240.00		
Vendor 3811 · AR021430	- ANOKA COUNTY TREASURY DEPT.					
00033490	ANOKA COUNTY TREASURY DEPT. PD - MICROPHONE & STATE ACC		911.52	911.52	Open	N 11/06/2023
	101-42110-40311	CONTRACT	720.00			
	101-42110-40218	EQUIPMENT MAINTENANCE	191.52			

65

#### EXP CHECK RUN DATES 11/07/2023 - 11/07/2023 POSTED AND UNPOSTED OPEN - CHECK TYPE: PAPER CHECK

Invoice Numb	Invoice Number					
Inv Ref #	Vendor Description GL Distribution	Invoice Date Due Date Entered By	Invoice Amount	Amount Due	Status	Posted Post Date
Vendor 3811 B231017P	- ANOKA COUNTY TREASURY DEPT.					
00033499	ANOKA COUNTY TREASURY DEPT.	10/18/2023	225.00	225.00	Open	N
	BROADBAND 101-42110-40321	NSANTILLO BROADBAND	37.50			11/06/2023
	101-42210-40321	BROADBAND	37.50			
	101-43100-40321	BROADBAND	37.50			
	101-45200-40321	BROADBAND	37.50			
	601-49440-40321	BROADBAND	37.50			
	602-49490-40321	BROADBAND	37.50			
Total Vendor	<sup>-</sup> 3811 - ANOKA COUNTY TREASURY DEF	РТ.				
			1,136.52	1,136.52		
	- ASPEN MILLS					
321865 00033510		10/24/2022	56.95	56.95	0000	N
00033310	ASPEN MILLS	10/24/2023	50.95	30.93	Open	N 11 (05 (2022
	CHANTHAPANYA-UNIFORMS					11/06/2023
	101-42110-40437	CHANTHAPANYA-UNIFORMS	56.95			
322279						
00033580	ASPEN MILLS	10/31/2023	29.70	29.70	Open	Ν
	UNIFORMS-HOM	DMULVIHILL				11/06/2023
	101-42110-40437	UNIFORMS	29.70			
Total Vendor	~ 2591 - ASPEN MILLS					
			86.65	86.65		
	BELLBOY CORPORATION BAR SUPPLY					
0201220200 00033471	BELLBOY CORPORATION BAR SUPPLY	10/17/2023	1,636.49	1,636.49	Open	Ν
	LIQUOR	CBUSKEY	,	,	<b>I</b>	10/18/2023
	609-49751-40206	FREIGHT	13.20			.,,
	609-49751-40251	LIQUOR	1,233.29			
	609-49751-40252	BEER	390.00			
0201389400						
00033569	BELLBOY CORPORATION BAR SUPPLY	10/31/2023	345.30	345.30	Open	N
	LIQUOR	CBUSKEY	3.3.30	515150	epen.	10/31/2023
	609-49751-40206	FREIGHT	3.30			10, 31, 2023
	609-49751-40251	LIQUOR	342.00			
	009-797JI-702JI	LIQUUN	542.00			

66

#### EXP CHECK RUN DATES 11/07/2023 - 11/07/2023 POSTED AND UNPOSTED OPEN - CHECK TYPE: PAPER CHECK

nvoice Numbe	er					
Inv Ref #	Vendor Description GL Distribution	Invoice Date Due Date Entered By	Invoice Amount	Amount Due	Status	Posted Post Date
/endor 53 – E 0107558200	BELLBOY CORPORATION BAR SUPPLY					
00033570	BELLBOY CORPORATION BAR SUPPLY MISC 609-49751-40206 609-49751-40254	10/31/2023 CBUSKEY FREIGHT MISCELLANEOUS MERCHANDISE	277.06 7.26 269.80	277.06	Open	N 10/31/2023
0201393300						
00033571	BELLBOY CORPORATION BAR SUPPLY LIQUOR	10/31/2023 CBUSKEY	1,110.23	1,110.23	Open	N 10/31/2023
	609-49751-40206 609-49751-40251	FREIGHT LIQUOR	27.23 1,083.00			
Total Vendor	53 - BELLBOY CORPORATION BAR SUPP	PLY				
		-	3,369.08	3,369.08		
Vendor 7244 - 112652606	- BREAKTHRU BEVERAGE					
00033488	BREAKTHRU BEVERAGE LIQUOR/WINE/MISC	10/19/2023 CBUSKEY	4,500.67	4,500.67	Open	N 10/20/2023
	609-49751-40206 609-49751-40251	FREIGHT LIQUOR	61.24 3,785.02			
	609-49751-40253	WINE	492.00			
	609-49751-40254	MISCELLANEOUS MERCHANDISE	162.41			
112758911						
00033543	BREAKTHRU BEVERAGE LIQUOR/WINE/MISC	10/26/2023 CBUSKEY	6,273.53	6,273.53	Open	N 10/26/2023
	609-49751-40206	FREIGHT	116.00			_0, _0, _0_0
	609-49751-40254	MISCELLANEOUS MERCHANDISE	77.25			
	609-49751-40253	WINE	180.00			
	609-49751-40251	LIQUOR	5,900.28			
Total Vendor	7244 - BREAKTHRU BEVERAGE	-				
			10,774.20	10,774.20		
Vendor 9937 - 280037	- CIVICPLUS LLC					
00033473	CIVICPLUS LLC WEBSITE 11-01-2023 TO 10-31-202		4,311.50	4,311.50	Open	N 11/06/2023
	101-41110-40441	WEBSITE 11-01-2023 TO 10-31-2024	4,311.50			
Total Vendor	9937 - CIVICPLUS LLC					
			4,311.50	4,311.50		

67

Invoice Amount

Amount Due Status

#### EXP CHECK RUN DATES 11/07/2023 - 11/07/2023 POSTED AND UNPOSTED OPEN - CHECK TYPE: PAPER CHECK

Due Date

Invoice Date

Entered By

Vendor 4854 - CRYSTAL SPRINGS ICE 4007559 00033544 CRYSTAL SPRINGS ICE 10/27/2023 142.40 142.40 Open Ν MISC CBUSKEY 10/27/2023 4.00 609-49751-40206 FREIGHT 609-49751-40254 MISCELLANEOUS MERCHANDISE 138.40 Total Vendor 4854 - CRYSTAL SPRINGS ICE 142.40 142.40 Vendor 91 - DAHLHEIMER DIST. CO. INC. 2029544 00033470 10/18/2023 6,796.95 6,796.95 Open DAHLHEIMER DIST. CO. INC. Ν BEER/NA CBUSKEY 10/18/2023 609-49751-40255 N/A PRODUCTS 190.20 609-49751-40252 BEER 6,606.75 2027638 00033472 10/16/2023 199.00 199.00 Open DAHLHEIMER DIST. CO. INC. Ν BEER CBUSKEY 10/18/2023 609-49751-40252 BEER 199.00 2034617 00033514 10/25/2023 15,327.56 15,327.56 Open DAHLHEIMER DIST. CO. INC. Ν 10/25/2023 BEER CBUSKEY 609-49751-40255 N/A PRODUCTS 36.00 609-49751-40252 BEER 15,291.56 2035950 00033545 10/27/2023 408.90 408.90 Open DAHLHEIMER DIST. CO. INC. Ν BEER CBUSKEY 10/27/2023 609-49751-40252 BEER 408.90 2039617 00033581 11/01/2023 10,953.30 10,953.30 Open DAHLHEIMER DIST. CO. INC. Ν 11/01/2023 BEER/NA CBUSKEY 609-49751-40255 N/A PRODUCTS 79.80 609-49751-40252 10,873.50 BEER Total Vendor 91 - DAHLHEIMER DIST. CO. INC. 33,685.71 33,685.71

Vendor 10649 - DIAMOND MOWERS

Invoice Number
Inv Ref #

Vendor

Description

**GL** Distribution

Agenda Item # 4L.

Posted

Post Date

68

EXP CHECK RUN DATES 11/07/2023 - 11/07/2023 POSTED AND UNPOSTED OPEN - CHECK TYPE: PAPER CHECK

Invoice Numb	or		FAFER CHECK			
Inv Ref #	Vendor Description GL Distribution	Invoice Date Due Date Entered By	Invoice Amount	Amount Due	Status	Posted Post Date
Vendor 10649 250268	- DIAMOND MOWERS					
00033502	DIAMOND MOWERS	09/21/2023	21,885.00	21,885.00	Open	N
	MOWER 402-43100-40588	NSANTILLO MISCELLANEOUS EQUIPMENT	21,885.00			11/06/2023
Total Vendor	10649 - DIAMOND MOWERS					
			21,885.00	21,885.00		
Vendor 6028 N23-525	- DUSTY S DRAIN CLEANING					
00033503	DUSTY S DRAIN CLEANING	10/24/2023	245.00	245.00	Open	N 11 (06 (2022
	WINTERIZE PARK BUILDING 101-45200-40401	DMULVIHILL BUILDINGS MAINTENANCE	245.00			11/06/2023
Total Vendor	6028 - DUSTY S DRAIN CLEANING					
			245.00	245.00		
<b>vendor 107</b> - 969675	ECM PUBLISHERS, INC.					
00033500	ECM PUBLISHERS, INC. RESOLUTION 2023-61	10/20/2023 NSANTILLO	91.37	91.37	Open	N 11/06/2023
	101-41400-40351	RESOLUTION 2023-61	91.37			11,00,2025
Total Vendor	107 - ECM PUBLISHERS, INC.					
			91.37	91.37		
Vendor 110 - 412435	ELECTRO WATCHMAN, INC.					
00033561	ELECTRO WATCHMAN, INC.	10/26/2023	2,382.30	2,382.30	Open	N 11/06/2023
	LICENSE/SOFTWARE UPDATE 101-45200-40401	NSANTILLO BUILDINGS MAINTENANCE	397.05			11/00/2023
	101-43100-40401	BUILDINGS MAINTENANCE	397.05			
	101-42110-40401	BUILDINGS MAINTENANCE	397.05			
	101-41940-40401	BUILDINGS MAINTENANCE	397.05			
	601-49440-40401	BUILDINGS MAINTENANCE	397.05			
	602-49490-40401	BUILDINGS MAINTENANCE	397.05			
Total Vendor	110 - ELECTRO WATCHMAN, INC.					

Vendor 545 - ELITE SANITATION

69

Invoice Amount

Amount Due Status

#### EXP CHECK RUN DATES 11/07/2023 - 11/07/2023 POSTED AND UNPOSTED OPEN - CHECK TYPE: PAPER CHECK

Due Date

Invoice Date

2117 KCT #	Description GL Distribution	Entered By				Post Date
	· ELITE SANITATION					
30163 00033363	ELITE SANITATION	10/13/2023	1,032.50	1,032.50	Open	N
	PORTABLE RENTAL 9/17-10/14	/2023 NSANTILLO		_,		11/06/2023
	101-45200-40402	JANITORIAL SERVICE	1,032.50			
30234						
00033563	ELITE SANITATION	10/24/2023	122.00	122.00	Open	N
	PORTABLE TOILET RENTAL 10/ 101-45200-40402	24/2023 NSANTILLO	122.00			11/06/2023
	101-43200-40402		122.00			
Total Vendor	545 - ELITE SANITATION					
			1,154.50	1,154.50		
	- FERGUSON WATERWORKS #2516					
w∟005799 00033360	FERGUSON WATERWORKS #2516	10/05/2023	880.43	880.43	0000	Ν
00033300	DOLLAR GENERAL	NSANTILLO	860.45	000.45	open	11/06/2023
	601-49440-40259	WATER METERS	880.43			
Total Vendor	- 3447 - FERGUSON WATERWORKS #	2516				
			880.43	880.43		
Vendor 7512 38166352014	- GREAT LAKES COCA-COLA					
00033485	GREAT LAKES COCA-COLA	10/20/2023	878.82	878.82	Open	Ν
	MISC		878 83			10/20/2023
	609-49751-40254	MISCELLANEOUS MERCHANDISE	878.82			
Total Vendor	7512 - GREAT LAKES COCA-COLA					
			878.82	878.82		
Vendor 1145	- HACH COMPANY					
13796490						
00033554	HACH COMPANY CHEMICALS	10/27/2023	345.74	345.74	Open	N 11/06/2023
	602-49490-40235	DMULVIHILL LAB SUPPLIES	345.74			11/06/2023
_						
Total Vendor	1145 - HACH COMPANY					
			345.74	345.74		
Vendor 1645	- HAKANSON ANDERSON ASSOC I					

#### Vendor 1645 - HAKANSON ANDERSON ASSOC., INC.

Invoice Number Inv Ref #

Vendor

70

Agenda Item # 4L.

Posted

#### EXP CHECK RUN DATES 11/07/2023 - 11/07/2023 POSTED AND UNPOSTED OPEN - CHECK TYPE: PAPER CHECK

Invoice Number Inv Ref #	Vendor	Invoice Date Due Date	Invoice Amount	Amount Due	Statuc	Posted
INV KET #	vendor Description GL Distribution	Entered By	Invoice Amount	Amount Due	Status	Posted Post Date
Vendor 1645 · 51672	- HAKANSON ANDERSON ASSOC., INC.					
00033518	HAKANSON ANDERSON ASSOC., INC. MISC SITE PLAN REVIEWS 803-00000-22005 803-00000-22198 803-00000-22194 101-41910-40303	10/17/2023 NSANTILLO AUTO ZONE #5100 ST. FRANCIS ST. FRANCIS DENTAL CLINIC NORTHRUP GRUMANN SITE PLAN-21 ENGINEERING FEES	944.00 472.00 236.00 118.00 118.00	944.00	Open	N 11/06/2023
51673 00033519	HAKANSON ANDERSON ASSOC., INC. TURTLE PONDS 5TH ADDITION 101-41910-40303	10/17/2023 NSANTILLO ENGINEERING FEES	59.00 59.00	59.00	Open	N 11/06/2023
51674 00033520	HAKANSON ANDERSON ASSOC., INC. RIVERS EDGE 5TH ADDITION 803-00000-22043	10/17/2023 NSANTILLO RIVERS EDGE 5TH ADDITION	236.00 236.00	236.00	Open	N 11/06/2023
51675 00033521	HAKANSON ANDERSON ASSOC., INC. DOLLAR GENERAL 803-00000-22192	10/17/2023 NSANTILLO DOLLAR GENERAL	1,806.80 1,806.80	1,806.80	Open	N 11/06/2023
51676 00033522	HAKANSON ANDERSON ASSOC., INC. VISTA PRAIRIE 803-00000-22179	10/17/2023 NSANTILLO VISTA PRAIRIE	295.00 295.00	295.00	Open	N 11/06/2023
51677 00033523	HAKANSON ANDERSON ASSOC., INC. RIVERS EDGE 6TH ADDITION 803-00000-22043	10/17/2023 NSANTILLO RIVERS EDGE 6TH ADDITION	1,132.57	1,132.57	Open	N 11/06/2023
51678 00033524	HAKANSON ANDERSON ASSOC., INC. SERENITY AT SEELYE BROOK 803-00000-22004	10/17/2023 NSANTILLO SERENITY AT SEELYE BROOK	409.00 409.00	409.00	Open	N 11/06/2023
51679 00033525	HAKANSON ANDERSON ASSOC., INC. POPPY ST & 229TH RECON PROJECT 405-43100-40806		422.48 422.48	422.48	Open	N 11/06/2023

71

#### EXP CHECK RUN DATES 11/07/2023 - 11/07/2023 POSTED AND UNPOSTED OPEN - CHECK TYPE: PAPER CHECK

Invoice Numb Inv Ref #	Vendor Description GL Distribution	Invoice Date Due Date Entered By	Invoice Amount	Amount Due	Status	Posted Post Date
Vendor 1645 51680	- HAKANSON ANDERSON ASSOC., INC.					
00033526	HAKANSON ANDERSON ASSOC., INC. PATRIOT PARKWAY	10/17/2023 NSANTILLO	118.00	118.00	Open	N 11/06/2023
	405-43100-40809	PATRIOT PARKWAY	118.00			
51681						
00033527	HAKANSON ANDERSON ASSOC., INC. 2023 STREET REHAB PROJECT	10/17/2023	2,208.50	2,208.50	Open	N 11/06/2023
	405-43100-40811	NSANTILLO 2023 STREET REHAB PROJECT	2,208.50			11/00/2025
51682						
00033528	HAKANSON ANDERSON ASSOC., INC. GENERAL ENGINEERING	10/17/2023 NSANTILLO	413.00	413.00	Open	N 11/06/2023
	101-41910-40303	ENGINEERING FEES	413.00			11/00/2025
51683 00033529		10/17/2023	800.00	800.00	Open	Ν
10033329	HAKANSON ANDERSON ASSOC., INC. ROUTINE RETAINER	NSANTILLO	800.00	800.00	open	N 11/06/2023
	101-41910-40303	ROUTINE RETAINER	133.33			, ,
	101-43100-40303	ENGINEERING FEES	133.33			
	101-45200-40303	ENGINEERING FEES	133.33			
	601-49440-40303	ENGINEERING FEES	133.33			
	602-49490-40303	ENGINEERING FEES	133.33			
	603-49490-40303	ENGINEERING FEES	133.35			
51684 00033530	HAKANSON ANDERSON ASSOC., INC.	10/17/2023	147.00	147.00	Open	Ν
	BUILDING PERMIT REVIEWS	NSANTILLO	147.00			11/06/2023
	101-42400-40303	BUILDING PERMIT REVIEWS	147.00			
otal Vendor	1645 - HAKANSON ANDERSON ASSOC.,	INC.	8,991.35	8,991.35		
			0,991.55	8,991.33		
5603163	- HAWKINS, INC.					
00033374	HAWKINS, INC. CHLORINE	10/15/2023 DMULVIHILL	10.00	10.00	Open	N 11/06/2023
	601-49440-40216	CHEMICALS	10.00			, , <u>-</u>
602698		10 (15 (2022	22.22	~ ~ ~	_	
0033375	HAWKINS, INC.	10/15/2023	20.00	20.00	Open	N 11/06/2023
	CHLORINE 602-49490-40216	DMULVIHILL CHEMICALS	20.00			TT/00/2023
otal Vendor	<sup>,</sup> 1175 - HAWKINS, INC.					_
cal venuor	$\pm 175 = \Pi AWN \pm 105$ , $\pm 100$ .					Г

11/02/2023 08:48 AM

72

### Agenda Item # 4L.

### INVOICE REGISTER FOR CITY OF ST. FRANCIS

EXP CHECK RUN DATES 11/07/2023 - 11/07/2023 POSTED AND UNPOSTED OPEN - CHECK TYPE: PAPER CHECK

Invoice Numb				• ···· • -	<b></b>	
Inv Ref #	Vendor Description GL Distribution	Invoice Date Due Date Entered By	Invoice Amount	Amount Due	Status	Posted Post Date
√endor 1175	- HAWKINS, INC.		30.00	30.00		
	- HOISINGTON KOEGLER GROUP, INC					
018-041-61						
00033474	HOISINGTON KOEGLER GROUP, INC	10/14/2023	4,846.56	4,846.56	Open	N
	PLANNING SERVICES	CBAUMGARDNER				11/06/2023
	101-41910-40311	GENERAL PLANNING	888.59			
	803-00000-22001	TURTLE PONDS 6TH-2022	295.00			
	803-00000-22191	BLUFFS	277.50			
	803-00000-22194	NORTHRUP GRUMANN SITE PLAN-21	100.00			
	803-00000-22198	ST. FRANCIS DENTAL CLINIC	185.00			
	803-00000-22004	SERENITY AT SEELYE BROOK	693.82			
	803-00000-22005	AUTO ZONE #5100 ST. FRANCIS	798.95			
	803-00000-22140	MINNETONKA GAME-ORD AMENDMENT	1,393.95			
	404-41400-40589	CITY HALL/FIRE STATION	213.75			
Total Vendor	7513 - HOISINGTON KOEGLER GROUP,	INC				
			4,846.56	4,846.56		
5237	- INDIAN ISLAND WINERY INDIAN ISLAND WINERY WINE	10/16/2023 CBUSKEY	301.44	4,846.56	Open	N 10/25/2023
5237	INDIAN ISLAND WINERY				Open	
5237 00033515	INDIAN ISLAND WINERY WINE	CBUSKEY	301.44		Open	
5237 00033515	INDIAN ISLAND WINERY WINE 609-49751-40253	CBUSKEY	301.44		Open	
5237 00033515 Total Vendor Vendor 10476	INDIAN ISLAND WINERY WINE 609-49751-40253	CBUSKEY	301.44 301.44	301.44	Open	
5237 00033515 Total Vendor Vendor 10476 .11012023	INDIAN ISLAND WINERY WINE 609-49751-40253 10098 - INDIAN ISLAND WINERY - IUOE LOCAL #49	CBUSKEY WINE	301.44 301.44 301.44	301.44		10/25/2023
5237 00033515 Total Vendor Vendor 10476	INDIAN ISLAND WINERY WINE 609-49751-40253 10098 - INDIAN ISLAND WINERY - IUOE LOCAL #49 IUOE LOCAL #49	CBUSKEY WINE 11/01/2023	301.44 301.44	301.44		10/25/2023 N
5237 00033515 Total Vendor Vendor 10476 .11012023	INDIAN ISLAND WINERY WINE 609-49751-40253 10098 - INDIAN ISLAND WINERY - IUOE LOCAL #49 NOVEMBER UNION DUES	CBUSKEY WINE 11/01/2023 NSANTILLO	301.44 301.44 301.44 301.44 306.00	301.44		10/25/2023
5237 00033515 Total Vendor Vendor 10476 .11012023	INDIAN ISLAND WINERY WINE 609-49751-40253 10098 - INDIAN ISLAND WINERY - IUOE LOCAL #49 IUOE LOCAL #49	CBUSKEY WINE 11/01/2023	301.44 301.44 301.44	301.44		10/25/2023 N
5237 00033515 Total Vendor Vendor 10476 .11012023 00033507	INDIAN ISLAND WINERY WINE 609-49751-40253 10098 - INDIAN ISLAND WINERY - IUOE LOCAL #49 NOVEMBER UNION DUES	CBUSKEY WINE 11/01/2023 NSANTILLO	301.44 301.44 301.44 301.44 306.00	301.44 301.44 306.00		10/25/2023 N
5237 00033515 Total Vendor Vendor 10476 .11012023 00033507	INDIAN ISLAND WINERY WINE 609-49751-40253 10098 - INDIAN ISLAND WINERY - IUOE LOCAL #49 NOVEMBER UNION DUES 101-00000-21707	CBUSKEY WINE 11/01/2023 NSANTILLO	301.44 301.44 301.44 301.44 306.00	301.44		10/25/2023 N
5237 00033515 Total Vendor Vendor 10476 .11012023 00033507 Total Vendor Vendor 154 -	INDIAN ISLAND WINERY WINE 609-49751-40253 10098 - INDIAN ISLAND WINERY - IUOE LOCAL #49 NOVEMBER UNION DUES 101-00000-21707	CBUSKEY WINE 11/01/2023 NSANTILLO	301.44 301.44 301.44 306.00 306.00	301.44 301.44 306.00		10/25/2023 N
5237 00033515 Total Vendor Vendor 10476 .11012023 00033507 Total Vendor	INDIAN ISLAND WINERY WINE 609-49751-40253 10098 - INDIAN ISLAND WINERY - IUOE LOCAL #49 NOVEMBER UNION DUES 101-00000-21707 10476 - IUOE LOCAL #49 JOHNSON BROS WHLSE LIQUOR	CBUSKEY WINE 11/01/2023 NSANTILLO NOVEMBER UNION DUES 10/19/2023	301.44 301.44 301.44 306.00 306.00	301.44 301.44 306.00	Open	10/25/2023 N 11/06/2023
5237 00033515 Total Vendor Vendor 10476 .11012023 00033507 Total Vendor Vendor 154 - 2407067	INDIAN ISLAND WINERY WINE 609-49751-40253 10098 - INDIAN ISLAND WINERY - IUOE LOCAL #49 NOVEMBER UNION DUES 101-00000-21707 10476 - IUOE LOCAL #49 JOHNSON BROS WHLSE LIQUOR LIQUOR	CBUSKEY WINE 11/01/2023 NSANTILLO NOVEMBER UNION DUES 10/19/2023 CBUSKEY	301.44 301.44 301.44 306.00 306.00 306.00 4,867.16	301.44 301.44 306.00 306.00	Open	10/25/2023 N 11/06/2023
5237 00033515 Total Vendor Vendor 10476 .11012023 00033507 Total Vendor Vendor 154 - 2407067	INDIAN ISLAND WINERY WINE 609-49751-40253 10098 - INDIAN ISLAND WINERY - IUOE LOCAL #49 NOVEMBER UNION DUES 101-00000-21707 10476 - IUOE LOCAL #49 JOHNSON BROS WHLSE LIQUOR	CBUSKEY WINE 11/01/2023 NSANTILLO NOVEMBER UNION DUES 10/19/2023	301.44 301.44 301.44 306.00 306.00 306.00	301.44 301.44 306.00 306.00	Open	10/25/2023 N 11/06/2023

73

### EXP CHECK RUN DATES 11/07/2023 - 11/07/2023 POSTED AND UNPOSTED OPEN - CHECK TYPE: PAPER CHECK

Invoice Num Inv Ref #		Invoice Date Due Date	Thurico Amount	Amount Due	Status	Posted
TUA KEL #	Vendor Description GL Distribution	Entered By	Invoice Amount	Amount Due	Status	Posted Post Date
Vendor 154 2407068	- JOHNSON BROS WHLSE LIQUOR					
00033483	JOHNSON BROS WHLSE LIQUOR WINE 609-49751-40206 609-49751-40253	10/19/2023 CBUSKEY FREIGHT WINE	2,076.62 50.96 2,025.66	2,076.62	Open	N 10/19/2023
2411623						
00033535	JOHNSON BROS WHLSE LIQUOR LIQUOR 609-49751-40206 609-49751-40251	10/26/2023 CBUSKEY FREIGHT LIQUOR	6,501.34 67.34 6,434.00	6,501.34	Open	N 10/26/2023
2411624						
00033536	JOHNSON BROS WHLSE LIQUOR WINE	10/26/2023 CBUSKEY	404.74	404.74	Open	N 10/26/2023
	609-49751-40206 609-49751-40253	FREIGHT WINE	12.74 392.00			10, 20, 2023
Total Vendo	or 154 - JOHNSON BROS WHLSE LIQUO	R				
Total Vendo	r 154 - JOHNSON BROS WHLSE LIQUO	R	13,849.86	13,849.86		
Vendor 5182	r 154 - JOHNSON BROS WHLSE LIQUO	R	13,849.86	13,849.86		
Vendor 5182 9893		R 10/26/2023	13,849.86	13,849.86	Open	N
Vendor 5182	- KIMS KLEANING				Open	N 11/06/2023
<b>vendor 5182</b> 9893 00033546 9892	<b>- KIMS KLEANING</b> KIMS KLEANING WWTP CLEANING 602-49490-40402	10/26/2023 DMULVIHILL JANITORIAL SERVICE	324.50 324.50	324.50	·	11/06/2023
Vendor 5182 9893 00033546	2 - KIMS KLEANING KIMS KLEANING WWTP CLEANING 602-49490-40402 KIMS KLEANING	10/26/2023 DMULVIHILL JANITORIAL SERVICE 10/26/2023	324.50		Open	11/06/2023 N
<b>vendor 5182</b> 9893 00033546 9892	<b>- KIMS KLEANING</b> KIMS KLEANING WWTP CLEANING 602-49490-40402	10/26/2023 DMULVIHILL JANITORIAL SERVICE	324.50 324.50	324.50	·	11/06/2023
<b>Vendor 5182</b> 9893 00033546 9892	2 - KIMS KLEANING KIMS KLEANING WWTP CLEANING 602-49490-40402 KIMS KLEANING POLICE CLEANING	10/26/2023 DMULVIHILL JANITORIAL SERVICE 10/26/2023 DMULVIHILL	324.50 324.50 1,062.00	324.50	·	11/06/2023 N
<b>Vendor 5182</b> 9893 00033546 9892 00033547	2 - KIMS KLEANING KIMS KLEANING WWTP CLEANING 602-49490-40402 KIMS KLEANING POLICE CLEANING 101-42110-40402 KIMS KLEANING	10/26/2023 DMULVIHILL JANITORIAL SERVICE 10/26/2023 DMULVIHILL JANITORIAL SERVICE 10/26/2023	324.50 324.50 1,062.00	324.50	·	11/06/2023 N 11/06/2023 N
<b>Vendor 5182</b> 9893 00033546 9892 00033547 9891	R - KIMS KLEANING KIMS KLEANING WWTP CLEANING 602-49490-40402 KIMS KLEANING POLICE CLEANING 101-42110-40402	10/26/2023 DMULVIHILL JANITORIAL SERVICE 10/26/2023 DMULVIHILL JANITORIAL SERVICE	324.50 324.50 1,062.00 1,062.00	324.50	Open	N 11/06/2023 11/06/2023
<b>vendor 5182</b> 9893 00033546 9892 00033547 9891 00033548	2 - KIMS KLEANING KIMS KLEANING WWTP CLEANING 602-49490-40402 KIMS KLEANING POLICE CLEANING 101-42110-40402 KIMS KLEANING WATER PLANT CLEANING	10/26/2023 DMULVIHILL JANITORIAL SERVICE 10/26/2023 DMULVIHILL JANITORIAL SERVICE 10/26/2023 DMULVIHILL	324.50 324.50 1,062.00 1,062.00 236.00	324.50	Open	11/06/2023 N 11/06/2023 N
<b>Vendor 5182</b> 9893 00033546 9892 00033547 9891	<ul> <li>KIMS KLEANING</li> <li>KIMS KLEANING</li> <li>WWTP CLEANING</li> <li>602-49490-40402</li> <li>KIMS KLEANING</li> <li>POLICE CLEANING</li> <li>101-42110-40402</li> <li>KIMS KLEANING</li> <li>WATER PLANT CLEANING</li> <li>601-49440-40402</li> <li>KIMS KLEANING</li> </ul>	10/26/2023 DMULVIHILL JANITORIAL SERVICE 10/26/2023 DMULVIHILL JANITORIAL SERVICE 10/26/2023 DMULVIHILL JANITORIAL SERVICE 10/26/2023	324.50 324.50 1,062.00 1,062.00 236.00	324.50	Open	11/06/2023 N 11/06/2023 N 11/06/2023
<b>vendor 5182</b> 9893 00033546 9892 00033547 9891 00033548 9890	<ul> <li>KIMS KLEANING</li> <li>KIMS KLEANING</li> <li>WWTP CLEANING</li> <li>602-49490-40402</li> <li>KIMS KLEANING</li> <li>POLICE CLEANING</li> <li>101-42110-40402</li> <li>KIMS KLEANING</li> <li>WATER PLANT CLEANING</li> <li>601-49440-40402</li> <li>KIMS KLEANING</li> <li>PUBLIC WORKS CLEANING</li> <li>601-49440-40402</li> </ul>	10/26/2023 DMULVIHILL JANITORIAL SERVICE 10/26/2023 DMULVIHILL JANITORIAL SERVICE 10/26/2023 DMULVIHILL JANITORIAL SERVICE	324.50 324.50 1,062.00 1,062.00 236.00 236.00 1,062.00 265.50	324.50 1,062.00 236.00	Open Open	11/06/2023 N 11/06/2023 N 11/06/2023
<b>vendor 5182</b> 9893 00033546 9892 00033547 9891 00033548 9890	<ul> <li>KIMS KLEANING</li> <li>KIMS KLEANING</li> <li>WWTP CLEANING</li> <li>602-49490-40402</li> <li>KIMS KLEANING</li> <li>POLICE CLEANING</li> <li>101-42110-40402</li> <li>KIMS KLEANING</li> <li>WATER PLANT CLEANING</li> <li>601-49440-40402</li> <li>KIMS KLEANING</li> <li>PUBLIC WORKS CLEANING</li> </ul>	10/26/2023 DMULVIHILL JANITORIAL SERVICE 10/26/2023 DMULVIHILL JANITORIAL SERVICE 10/26/2023 DMULVIHILL JANITORIAL SERVICE 10/26/2023 DMULVIHILL	324.50 324.50 1,062.00 1,062.00 236.00 236.00 1,062.00	324.50 1,062.00 236.00	Open Open	11/06/2023 N 11/06/2023 N 11/06/2023

74

Agenda Item # 4L.

#### EXP CHECK RUN DATES 11/07/2023 - 11/07/2023 POSTED AND UNPOSTED OPEN - CHECK TYPE: PAPER CHECK

Invoice Numb Inv Ref #		Thurica Data Due Data	Thurica Amount	Amount Due	Status	Postod
INV RET #	Vendor Description GL Distribution	Invoice Date Due Date Entered By	Invoice Amount	Amount Due	Status	Posted Post Date
Vendor 5182	- KIMS KLEANING					
9889						
00033550	KIMS KLEANING	10/26/2023	118.00	118.00	Open	Ν
	COMMUNITY CENTER CLEANING	DMULVIHILL				11/06/2023
	101-45000-40402	JANITORIAL SERVICE	118.00			
9888						
00033551	KIMS KLEANING	10/26/2023	354.00	354.00	Open	Ν
	CITY HALL CLEANING	DMULVIHILL				11/06/2023
	101-41940-40402	JANITORIAL SERVICE	354.00			
Total Vendor	5182 - KIMS KLEANING					
			3,156.50	3,156.50		
			5,150.50	5,150.50		
<b>vendor 3135</b> .11012023 OF	- LAW ENFORCEMENT LABOR SVCS.					
00033508	LAW ENFORCEMENT LABOR SVCS. NOVEMBER OFFICER DUES	11/01/2023 NSANTILLO	540.00	540.00	Open	N 11/06/2023
	101-00000-21707	NOVEMBER OFFICER DUES	540.00			
.11012023 so	т					
00033509	LAW ENFORCEMENT LABOR SVCS.	11/01/2023	67.50	67.50	Open	Ν
	NOVEMBER SGT DUES	NSANTILLO				11/06/2023
	101-00000-21707	NOVEMBER SGT DUES	67.50			
Total Vendor	3135 - LAW ENFORCEMENT LABOR SV	۲ <b>۵</b> .				
			607.50	607.50		
Vendor 561 - .10162023	LEAGUE OF MN CITIES					
00033358	LEAGUE OF MN CITIES	10/16/2023	30.00	30.00	Open	Ν
	MN MAYORS DUES 2023-2024	DMULVIHILL			•	11/06/2023
	101-41110-40433	MN MAYORS DUES 2023-2024	30.00			
.10152023						
00033359	LEAGUE OF MN CITIES	10/15/2023	9,287.00	9,287.00	Open	Ν
	MEMBERSHIP DUES 2023-2024	DMULVIHILL		,	•	11/06/2023
	101-41400-40433	MEMBERSHIP DUES 2023-2024	9,287.00			
	561 - LEAGUE OF MN CITIES					
Total Vendor						
Total Vendor	JUI LEAGE OF MIL CITIES		9,317.00	9,317.00		

### Vendor 165 - LMC INSURANCE TRUST

75

### EXP CHECK RUN DATES 11/07/2023 - 11/07/2023 POSTED AND UNPOSTED OPEN - CHECK TYPE: PAPER CHECK

Inv Ref #	Vendor Description GL Distribution	Invoice Date Due Date Entered By	Invoice Amount	Amount Due	Status	Posted Post Date
Vendor 165 .10172023	- LMC INSURANCE TRUST					
00033364	LMC INSURANCE TRUST	10/17/2023	46,253.00	46,253.00	Open	Ν
		TR AND LIQUOR LI DMULVIHILL	·, ····	.,		11/06/2023
	609-49750-40360	LIQUOR LIABILITY INSURANCE	2,762.00			11,00,2023
	609-49750-40360	INSURANCE	5,353.72			
	602-49490-40360	INSURANCE	8,406.81			
	601-49440-40360	INSURANCE	5,501.61			
	101-49200-40360	INSURANCE	13.05			
	101-45200-40360	INSURANCE	5,044.96			
	101-45000-40360	INSURANCE	4.35			
	101-43210-40360	INSURANCE	152.22			
	101-43100-40360	INSURANCE	4,753.57			
	101-42400-40360	INSURANCE	447.96			
	101-42210-40360	INSURANCE	2,126.71			
	101-42110-40360	INSURANCE	8,567.73			
	101-41940-40360	INSURANCE	752.39			
	101-41910-40360	INSURANCE	621.92			
	101-41600-40360	INSURANCE	156.57			
	101-41500-40360	INSURANCE	504.50			
	101-41410-40360	INSURANCE	21.75			
	101-41400-40360		969.85			
	101-41110-40360	INSURANCE INSURANCE	909.85			
	101-41110-40300	INSURANCE	51.55			
Total Vendo	r 165 - LMC INSURANCE TRUST					
			46,253.00	46,253.00		
vendor 7906 339684	- LUBE-TECH					
00033573	LUBE-TECH	10/27/2023	427.91	427.91	Onen	N
	SUPPLIES	DMULVIHILL	727.91	727.91	open	11/06/2023
	602-49490-40229	PROJECT MAINTENANCE	427.91			11/00/2023
	002-49490-40229	FROJECI MAINTENANCE	427.31			
rotal Vendo	r 7906 - LUBE-TECH					
			427.91	427.91		
	- MCDONALD DIST CO.					
714422						
714422	- MCDONALD DIST CO.	10/18/2023	3,180.50	3,180.50	Open	Ν
	MCDONALD DIST CO. BEER/NA	10/18/2023 CBUSKEY		3,180.50	Open	N 10/18/2023
714422	MCDONALD DIST CO.		3,180.50 27.70	3,180.50	Open	

Invoice Number

76

Agenda Item # 4L.

### EXP CHECK RUN DATES 11/07/2023 - 11/07/2023 POSTED AND UNPOSTED OPEN - CHECK TYPE: PAPER CHECK

Invoice Numb		Trucico Dato Duo Dato	Trucian Amount	Amount Due	Ctatura	Destad
Inv Ref #	Vendor Description GL Distribution	Invoice Date Due Date Entered By	Invoice Amount	Amount Due	Status	Posted Post Date
Vendor 202 - 715528	MCDONALD DIST CO.					
00033513	MCDONALD DIST CO. BEER/NA 609-49751-40255 609-49751-40252	10/25/2023 CBUSKEY N/A PRODUCTS BEER	14,262.55 149.50 14,113.05	14,262.55	Open	N 10/25/2023
716681						
00033574	MCDONALD DIST CO. LIQUOR 609-49751-40251	11/01/2023 CBUSKEY LIQUOR	307.40 307.40	307.40	Open	N 11/01/2023
5910369						
5810268 00033575	MCDONALD DIST CO. BEER	11/01/2023 CBUSKEY	(20.30)	(20.30)	Open	N 11/01/2023
	609-49751-40252	BEER	(20.30)			_,,
716680						
00033576	MCDONALD DIST CO. BEER	11/01/2023 CBUSKEY	(61.30)	(61.30)	Open	N 11/01/2023
	609-49751-40252	BEER	(61.30)			,
716720						
00033577	MCDONALD DIST CO. BEER	11/01/2023 CBUSKEY	2,984.60	2,984.60	Open	N 11/01/2023
	609-49751-40252	BEER	2,984.60			
Total Vendor	202 - MCDONALD DIST CO.					
			20,653.45	20,653.45		
Vendor 3689 INV2385291	- METRO SALES, INC.					
00033491	METRO SALES, INC. COPIES	10/16/2023 NSANTILLO	421.43	421.43	Open	N 11/06/2023
	101-42110-40311	COPIES	421.43			II/ 00/ 2023
Total Vendor	3689 - METRO SALES, INC.					
			421.43	421.43		
Vendor 181 - 3829	METRO WEST INSPECTIONS SERVICE					
00033373	METRO WEST INSPECTIONS SERVICE	09/07/2023	1,366.06	1,366.06	Open	N
	INSPECTION SERVICES	CBAUMGARDNER				11/06/2023
	101-42400-40311	METRO WEST CONTRACT	1,366.06			

Agenda Item # 4L.

77

EXP CHECK RUN DATES 11/07/2023 - 11/07/2023 POSTED AND UNPOSTED OPEN - CHECK TYPE: PAPER CHECK

Invoice Numb	er					
Inv Ref #	Vendor Description GL Distribution	Invoice Date Due Date Entered By	Invoice Amount	Amount Due	Status	Posted Post Date
/endor 181 -	METRO WEST INSPECTIONS SERVICE					
			1,366.06	1,366.06		
Vendor 3505	- MN MUNICIPAL UTILITIES ASSOC.					
62563						
00033558	MN MUNICIPAL UTILITIES ASSOC.	10/26/2023	6,830.00	6,830.00	Open	N
	QTRLY SAFETY PROGRAM	DMULVIHILL				11/06/2023
	101-41400-40311	CONTRACT	683.00			
	101-42110-40311	CONTRACT	683.00			
	101-42210-40311	CONTRACT	683.00			
	101-43100-40311	CONTRACT	1,024.50			
	101-45200-40311	CONTRACT	1,024.50			
	601-49440-40311	CONTRACT	1,024.50			
	602-49490-40311	CONTRACT	1,024.50			
	609-49750-40311	CONTRACT	683.00			
rotal Vendor	3505 - MN MUNICIPAL UTILITIES AS	SOC.				
			6,830.00	6,830.00		
/endor 4745 · 733400112023	- MN NCPERS LIFE INSURANCE					
00033505	MN NCPERS LIFE INSURANCE	10/01/2023	128.00	128.00	Open	Ν
00000000			128.00	120.00	open	11/06/2023
	11/1/2023-11/30/2023 COVERAGE 101-00000-21713	NSANTILLO 11/1/2023-11/30/2023 COVERAGE	128.00			11/06/2025
	101-00000-21713	11/1/2023-11/30/2023 COVERAGE	128.00			
Total Vendor	4745 - MN NCPERS LIFE INSURANCE					
			128.00	128.00		
Vandan 6607						
2024 - MSFDA	- MN STATE FIRE DEPT ASSOCIATION					
00033501	MN STATE FIRE DEPT ASSOCIATION	10/24/2023	225.00	225.00	Open	Ν
	2024 MSFDA MEMBERSHIP DUES	NSANTILLO				11/06/2023
	101-42210-40433	DUES AND SUBSCRIPTIONS	225.00			
rotal Vendor	6697 - MN STATE FIRE DEPT ASSOCI	ATION				
			225.00	225.00		
/endor 1121 · L539-225122	- O' Reilly Auto Parts, Inc.					
00033560	O' Reilly Auto Parts, Inc.	10/25/2023	156.02	156.02	Onen	Ν
00000000	FD - BATTERY		130.02	130.02	open	
			156 00			11/06/2023
	101-42210-40221	VEHICLE MAINTENANCE	156.02			
otal Vendor	1121 - O' Reilly Auto Parts, Inc					
	-		156.02	156.02		
			130.02	130.02		F

78

Agenda Item # 4L.

### EXP CHECK RUN DATES 11/07/2023 - 11/07/2023 POSTED AND UNPOSTED OPEN - CHECK TYPE: PAPER CHECK

Invoice Numb	ber	OPEN - CHECK TYPE:				
Inv Ref #	Vendor Description GL Distribution	Invoice Date Due Date Entered By	Invoice Amount	Amount Due	Status	Posted Post Date
vendor 1121	- O' Reilly Auto Parts, Inc.					
Vendor 3753 217091	- PAUSTIS WINE COMPANY					
00033511	PAUSTIS WINE COMPANY WINE	10/23/2023 CBUSKEY	448.50	448.50	Open	N 10/23/2023
	609-49751-40206 609-49751-40253	FREIGHT WINE	12.50 436.00			
217710						
00033568	PAUSTIS WINE COMPANY WINE	10/31/2023 CBUSKEY	264.00	264.00	Open	N 10/31/2023
	609-49751-40206 609-49751-40253	FREIGHT	8.00 256.00			,,,
Total Vendor	~ 3753 - PAUSTIS WINE COMPANY					
			712.50	712.50		
<b>vendor 213 -</b> 71156055	- PEPSI COLA					
00033512	PEPSI COLA MISC	10/24/2023 CBUSKEY	389.25	389.25	Open	N 10/24/2023
	609-49751-40254	MISCELLANEOUS MERCHANDISE	389.25			10/ 11/ 2023
rotal Vendor	r 213 - PEPSI COLA					
			389.25	389.25		
vendor 214 - 6677122	- PHILLIPS WINE & SPIRITS CO.					
00033484	PHILLIPS WINE & SPIRITS CO. LIQUOR	10/19/2023 CBUSKEY	490.07	490.07	Open	N 10/19/2023
	609-49751-40206	FREIGHT	6.07			_0, _0, _0_0
	609-49751-40251	LIQUOR	484.00			
6680626	DUTILITIS WINE & COTOTIC CO	10/26/2022	2 120 76	2 120 76	Open	NI
00033537	PHILLIPS WINE & SPIRITS CO. LIQUOR	10/26/2023 CBUSKEY	2,130.76	2,130.76	Open	N 10/26/2023
	609-49751-40206 609-49751-40251	FREIGHT LIQUOR	40.05 2,090.71			
			,			
6680630 00033538	PHILLIPS WINE & SPIRITS CO.	10/26/2023	112.14	112.14	Open	Ν
	MISC 609-49751-40206	CBUSKEY FREIGHT	3.64			10/26/2023
	609-49751-40254	MISCELLANEOUS MERCHANDISE	108.50			

79

Agenda Item # 4L.

### EXP CHECK RUN DATES 11/07/2023 - 11/07/2023 POSTED AND UNPOSTED OPEN - CHECK TYPE: PAPER CHECK

_ •		OPEN - CHECK TYPE	: PAPER CHECK			
Invoice Num			_			_
Inv Ref #	Vendor Description GL Distribution	Invoice Date Due Date Entered By	Invoice Amount	Amount Due	Status	Posted Post Date
Vendor 214 6680629	- PHILLIPS WINE & SPIRITS CO.					
00033539	PHILLIPS WINE & SPIRITS CO. WINE	10/26/2023 CBUSKEY	2,163.54	2,163.54	Open	N 10/26/2023
	609-49751-40206 609-49751-40253	FREIGHT WINE	67.34 2,096.20			
Total Vendo	r 214 - PHILLIPS WINE & SPIRITS CO					
			4,896.51	4,896.51		
Vendor 458 · 35168966	- QUILL CORPORATION					
00033562	QUILL CORPORATION CITY COUNCIL NAME PLAQUE	10/17/2023 NSANTILLO	16.98	16.98	Open	N 11/06/2023
	101-41110-40441	MISCELLANEOUS	16.98			, ,, ,, _,
Total Vendo	r 458 - QUILL CORPORATION					
			16.98	16.98		
Vendor 1001 2012659527	4 - RED BULL DISTRIBUTION CO INC.					
00033567	RED BULL DISTRIBUTION CO INC. MISC	10/31/2023 CBUSKEY	145.76	145.76	Open	N 10/31/2023
	609-49751-40254	MISCELLANEOUS MERCHANDISE	145.76			
Total Vendo	r 10014 - RED BULL DISTRIBUTION CO	INC.				
			145.76	145.76		
Vendor 9925 B010853	- RMB ENVIRONMENTAL LABORATORIES,	INC				
00033372	RMB ENVIRONMENTAL LABORATORIES WEEKS 1 COOLER 1	, INC 10/16/2023 DMULVIHILL	496.58	496.58	Open	N 11/06/2023
	602-49490-40313	SAMPLE TESTING	496.58			,,
в008794						
00033478	RMB ENVIRONMENTAL LABORATORIES	DMULVIHILL	346.30	346.30	Open	N 11/06/2023
	602-49490-40313	SAMPLE TESTING	346.30			
в010974 00033479	RMB ENVIRONMENTAL LABORATORIES	. INC 10/19/2023	162.26	162.26	Open	Ν
00000170	ALL WEEKS COOLER 2	DMULVIHILL SAMPLE TESTING	162.26	102.20	open	11/06/2023
	602-49490-40313	SAMPLE LESIING	102.20			

80

#### EXP CHECK RUN DATES 11/07/2023 - 11/07/2023 POSTED AND UNPOSTED OPEN - CHECK TYPE: PAPER CHECK

Invoice Numb Inv Ref #	Vendor Description GL Distribution	Invoice Date Due Date Entered By	Invoice Amount	Amount Due	Status	Posted Post Date
Vendor 9925 B010933	- RMB ENVIRONMENTAL LABORATORIES,	INC				
00033480	RMB ENVIRONMENTAL LABORATORIES,	INC 10/19/2023	214.53	214.53	Open	Ν
	WEEKS 2-4 COOLER 1	DMULVIHILL				11/06/2023
	602-49490-40313	SAMPLE TESTING	214.53			
в011014						
00033516	RMB ENVIRONMENTAL LABORATORIES,	INC 10/25/2023	214.53	214.53	Open	Ν
	WEEKS2-4 COOLER1	DMULVIHILL				11/06/2023
	602-49490-40313	SAMPLE TESTING	214.53			
в011044						
00033517	RMB ENVIRONMENTAL LABORATORIES,	INC 10/25/2023	162.26	162.26	Open	Ν
	ALL WEEKS COOLER 2	DMULVIHILL				11/06/2023
	602-49490-40313	SAMPLE TESTING	162.26			
в011082						
00033572	RMB ENVIRONMENTAL LABORATORIES,		214.53	214.53	Open	N
	WEEKS 2-4 COOLER 1	DMULVIHILL	214 52			11/06/2023
	602-49490-40313	SAMPLE TESTING	214.53			
Total Vendor	9925 - RMB ENVIRONMENTAL LABORATO	RIES, INC				
			1,810.99	1,810.99		
vendor 6072	- ROYAL SUPPLY, INC					
5495						
00033489	ROYAL SUPPLY, INC	10/19/2023	340.25	340.25	Open	Ν
	SUPPLIES	DMULVIHILL				11/06/2023
	101-41940-40210	OPERATING SUPPLIES	56.71			
	101-42110-40217	OTHER OPERATING SUPPLIES	56.71			
	101-43100-40217	OTHER OPERATING SUPPLIES	56.71			
	101-45200-40217	OTHER OPERATING SUPPLIES	56.71			
	601-49440-40217 602-49490-40217	OTHER OPERATING SUPPLIES	56.71 56.70			
	002-49490-40217	OTHER OPERATING SUPPLIES	50.70			
Total Vendor	6072 - ROYAL SUPPLY, INC					
			340.25	340.25		
vendor 231 -	RUSSELL'S LOCK & KEY					
446753					_	
00033565	RUSSELL'S LOCK & KEY	10/31/2023	312.00	312.00	Open	N 11 (05 (2022
	KEYED PADLOCKS	NSANTILLO	212.00			11/06/2023
	602-49490-40229	PROJECT MAINTENANCE	312.00			
Total Vendor	231 - RUSSELL'S LOCK & KEY					
			312.00	312.00		
11/02/2023 0	8-48 AM					Page: 17/21

Agenda Item # 4L.

### Agenda Item # 4L.

### INVOICE REGISTER FOR CITY OF ST. FRANCIS

#### EXP CHECK RUN DATES 11/07/2023 - 11/07/2023 POSTED AND UNPOSTED OPEN - CHECK TYPE: PAPER CHECK

Invoice Numb	er	OFEN - CHECK TIFE, FAFEK CHECK				
Inv Ref #	Vendor Description GL Distribution	Invoice Date Due Date Entered By	Invoice Amount	Amount Due	Status	Posted Post Date
Vendor 231 -	RUSSELL'S LOCK & KEY					
Vendor 7455 2403105	- SOUTHERN GLAZERS OF MN					
00033486	SOUTHERN GLAZERS OF MN LIQUOR	10/19/2023 CBUSKEY	4,073.76	4,073.76	Open	N 10/20/2023
	609-49751-40251 609-49751-40251	FREIGHT LIQUOR	40.96 4,032.80			
2403106						
00033487	SOUTHERN GLAZERS OF MN WINE	10/19/2023 CBUSKEY	484.48	484.48	Open	N 10/20/2023
	609-49751-40206 609-49751-40253	FREIGHT WINE	4.48 480.00			
2405654						
00033540	SOUTHERN GLAZERS OF MN LIQUOR	10/26/2023 CBUSKEY	2,429.38	2,429.38	Open	N 10/26/2023
	609-49751-40206 609-49751-40251	FREIGHT LIQUOR	19.20 2,410.18			
2405652						
00033541	SOUTHERN GLAZERS OF MN WINE	10/26/2023 CBUSKEY	86.99	86.99	Open	N 10/26/2023
	609-49751-40206 609-49751-40253	FREIGHT WINE	1.28 85.71			
2405653						
00033542	SOUTHERN GLAZERS OF MN LIQUOR	10/26/2023 CBUSKEY	6,369.15	6,369.15	Open	N 10/26/2023
	609-49751-40206 609-49751-40251	FREIGHT LIQUOR	78.08 6,291.07			
Total Vendor	7455 - SOUTHERN GLAZERS OF MN					
			13,443.76	13,443.76		
Vendor 8792 .070123-0821	- ST. FRANCIS AREA SCHOOLS					
00033365	ST. FRANCIS AREA SCHOOLS COUNCIL MEETING JULY-AUGUST	10/17/2023 NSANTILLO	402.50	402.50	Open	N 11/06/2023
	101-41110-40441	COUNCIL MEETING JULY-AUGUST	402.50			, 00, 2023

### EXP CHECK RUN DATES 11/07/2023 - 11/07/2023 POSTED AND UNPOSTED OPEN - CHECK TYPE: PAPER CHECK

		OPEN - CHECK TYPE:				
nvoice Numb						
nv Ref #	Vendor Description GL Distribution	Invoice Date Due Date Entered By	Invoice Amount	Amount Due	Status	Posted Post Date
vendor 8792 070123-0831	- ST. FRANCIS AREA SCHOOLS					
0033366	ST. FRANCIS AREA SCHOOLS	10/17/2023	110.00	110.00	Open	N
	PLANNING & ZONING MEETING ROOM 101-41110-40441	NSANTILLO PLANNING & ZONING MEETING ROOM	110.00			11/06/2023
otal Vendor	8792 - ST. FRANCIS AREA SCHOOLS					
			512.50	512.50		
rendor 7007	- STERICYCLE, INC					
0033504	STERICYCLE, INC	10/20/2023	728.33	728.33	Open	Ν
	SHREDDING	NSANTILLO				11/06/2023
	602-49490-40200	SHREDDING	121.39			
	601-49440-40200	SHREDDING	121.39			
	101-45200-40200	SHREDDING	121.39			
	101-43100-40200	SHREDDING	121.39			
	101-41400-40200	SHREDDING	121.39			
	101-42110-40200	SHREDDING	121.38			
otal Vendor	7007 - STERICYCLE, INC	SHKEDDING	121.38			
otal Vendor		SHKEDDING	728.33	728.33		
/endor 255 -	7007 - STERICYCLE, INC	SHKEDDING		728.33		
	7007 - STERICYCLE, INC STREICHER STREICHER	10/20/2023		728.33	Open	N
' <b>endor 255 –</b> .661224	7007 - STERICYCLE, INC <b>STREICHER</b> UNIFORMS	10/20/2023 NSANTILLO	620.50		Open	N 11/06/2023
' <b>endor 255 –</b> .661224	7007 - STERICYCLE, INC STREICHER STREICHER	10/20/2023	728.33		Open	
' <b>endor 255 –</b> .661224	7007 - STERICYCLE, INC <b>STREICHER</b> UNIFORMS	10/20/2023 NSANTILLO	620.50		Open	
<b>endor 255 –</b> 661224 0033555	7007 - STERICYCLE, INC STREICHER UNIFORMS 208-00000-10100 STREICHER	10/20/2023 NSANTILLO CASH 10/20/2023	620.50		·	11/06/2023 N
<b>endor 255 –</b> 661224 0033555 661212	7007 - STERICYCLE, INC STREICHER UNIFORMS 208-00000-10100	10/20/2023 NSANTILLO CASH	728.33 620.50 620.50	620.50	·	11/06/2023
<b>endor 255 -</b> 661224 0033555 661212 0033556	• 7007 - STERICYCLE, INC • STREICHER UNIFORMS 208-00000-10100 STREICHER UNIFORMS	10/20/2023 NSANTILLO CASH 10/20/2023 NSANTILLO	728.33 620.50 620.50 206.67	620.50	·	11/06/2023 N
<b>endor 255 -</b> 661224 0033555 661212 0033556	• 7007 - STERICYCLE, INC • STREICHER UNIFORMS 208-00000-10100 STREICHER UNIFORMS 101-42110-40237	10/20/2023 NSANTILLO CASH 10/20/2023 NSANTILLO	728.33 620.50 620.50 206.67	620.50	·	11/06/2023 N
<pre>/endor 255661224 .0033555 .661212 .0033556</pre>	• 7007 - STERICYCLE, INC • STREICHER UNIFORMS 208-00000-10100 STREICHER UNIFORMS 101-42110-40237	10/20/2023 NSANTILLO CASH 10/20/2023 NSANTILLO	728.33 620.50 620.50 206.67 206.67	620.50	·	11/06/2023 N
<b>/endor 255 -</b> .661224 .0033555 .661212 .0033556 	<ul> <li>7007 - STERICYCLE, INC</li> <li>STREICHER</li> <li>UNIFORMS</li> <li>208-00000-10100</li> <li>STREICHER</li> <li>UNIFORMS</li> <li>101-42110-40237</li> <li>255 - STREICHER</li> <li>THE BERNICK COMPANIES</li> </ul>	10/20/2023 NSANTILLO CASH 10/20/2023 NSANTILLO SMALL EQUIPMENT	728.33 620.50 620.50 206.67 206.67	620.50	Open	11/06/2023 N 11/06/2023
<pre>'endor 255 - 661224 0033555 .661212 00033556 'otal Vendor 'endor 863 - 0140367</pre>	<ul> <li>7007 - STERICYCLE, INC</li> <li>STREICHER</li> <li>STREICHER</li> <li>UNIFORMS</li> <li>208-00000-10100</li> <li>STREICHER</li> <li>UNIFORMS</li> <li>101-42110-40237</li> <li>255 - STREICHER</li> <li>THE BERNICK COMPANIES</li> <li>THE BERNICK COMPANIES</li> </ul>	10/20/2023 NSANTILLO CASH 10/20/2023 NSANTILLO	728.33         620.50         620.50         206.67         206.67         827.17	620.50 206.67 827.17	Open	11/06/2023 N 11/06/2023
<pre>'endor 255 - 661224 0033555 .661212 00033556 'otal Vendor 'endor 863 - 0140367</pre>	<ul> <li>7007 - STERICYCLE, INC</li> <li>STREICHER</li> <li>UNIFORMS</li> <li>208-00000-10100</li> <li>STREICHER</li> <li>UNIFORMS</li> <li>101-42110-40237</li> <li>255 - STREICHER</li> <li>THE BERNICK COMPANIES</li> </ul>	10/20/2023 NSANTILLO CASH 10/20/2023 NSANTILLO SMALL EQUIPMENT 10/19/2023	728.33         620.50         620.50         206.67         206.67         827.17	620.50 206.67 827.17	Open	11/06/2023 N 11/06/2023

83

Agenda Item # 4L.

#### EXP CHECK RUN DATES 11/07/2023 - 11/07/2023 POSTED AND UNPOSTED OPEN - CHECK TYPE: PAPER CHECK

Invoice Number Inv Ref # Vendor Invoice Date Due Date Invoice Amount Amount Due Status Posted Description Entered By Post Date **GL** Distribution Vendor 863 - THE BERNICK COMPANIES 10142907 00033533 THE BERNICK COMPANIES 10/26/2023 24.50 24.50 Open Ν CBUSKEY MISC 10/26/2023 24.50 609-49751-40254 MISCELLANEOUS MERCHANDISE 10142906 00033534 10/26/2023 526.45 526.45 Open THE BERNICK COMPANIES Ν BEER/NA CBUSKEY 10/26/2023 609-49751-40255 49.20 N/A PRODUCTS 609-49751-40252 477.25 BEER Total Vendor 863 - THE BERNICK COMPANIES 1,170.25 1,170.25 Vendor 9559 - TIMESAVER OFF SITE SEC. INC M28640 00033362 TIMESAVER OFF SITE SEC. INC 10/12/2023 159.00 159.00 Open Ν 10.02.2023 CITY COUNCIL MINUTES NSANTILLO 11/06/2023 101-41400-40311 COUNCIL 159.00 Total Vendor 9559 - TIMESAVER OFF SITE SEC. INC 159.00 159.00 Vendor 4231 - USABLUEBOOK INV00164450 00033506 10/13/2023 USABLUEBOOK 1.479.53 1.479.53 Open Ν 11/06/2023 METERS NSANTILLO 601-49440-40259 1,479.53 WATER METERS Total Vendor 4231 - USABLUEBOOK 1,479.53 1,479.53 Vendor 5790 - WATER CONSERVATION SERVICE, IN 13561 00033582 11/01/2023 407.28 407.28 Open WATER CONSERVATION SERVICE, IN Ν 11/06/2023 LEAK LOCATE DMULVIHILL Total Vendor 5790 - WATER CONSERVATION SERVICE, IN 407.28 407.28 # of Invoices: 108 # Due: 108 Totals: 235,418.10 235,418.10

Agenda Item # 4L.

### EXP CHECK RUN DATES 11/07/2023 - 11/07/2023 POSTED AND UNPOSTED OPEN - CHECK TYPE: PAPER CHECK

Agenda Item # 4L.

_ • •		of En Check The	TATER CHECK		
Invoice Number Inv Ref #	Vendor Description GL Distribution	Invoice Date Due Date Entered By	Invoice Amount	Amount Due Status	Posted Post Date
<pre># of Credit Me Net of Invoice</pre>	mos: 2 # Due: 2 s and Credit Memos:	Totals:	(81.60) 235,336.50	(81.60) 235,336.50	
TOTALS BY	FUND				
	101 GENERAL FUND		55,733.87	55,733.87	
	208 POLICE FORFEITURE		620.50	620.50	
	402 CAPITAL EQUIPMENT FUND		21,885.00	21,885.00	
	404 BUILDING IMPROVEMENT FUND		213.75	213.75	
	405 STREET IMPROVEMENT FUND		2,748.98	2,748.98	
	601 WATER FUND		10,143.55	10,143.55	
	602 SEWER FUND		13,683.92	13,683.92	
	603 STORM WATER FUND		7,998.35	7,998.35	
	609 LIQUOR FUND		113,211.71	113,211.71	
	803 ESCROW		8,449.59	8,449.59	
TOTALS BY	DEPT/ACTIVITY				
	00000 UNASSIGNED		10,111.59	10,111.59	
	41110 CITY COUNCIL		4,962.31	4,962.31	
	41400 ADMINISTRATION		11,525.36	11,525.36	
	41410 ELECTIONS		21.75	21.75	
	41500 FINANCE		504.50	504.50	
	41600 LEGAL		156.57	156.57	
	41910 COMMUNITY DEVELOPMENT		2,233.84	2,233.84	
	41940 GOVERNMENT BUILDINGS		1,560.15	1,560.15	
	42110 POLICE		12,551.64	12,551.64	
	42210 FIRE		3,721.37	3,721.37	
	42400 BUILDING INSPECTIONS		1,961.02	1,961.02	
	43100 STREETS		31,423.53	31,423.53	
	43210 RECYCLING		152.22	152.22	
	45000 COMMUNITY CENTER		122.35	122.35	
	45200 PARKS		8,630.44	8,630.44	
	49200 UNALLOCATED		13.05	13.05	
	49440 ADMINISTRATION		10,143.55	10,143.55	
	49490 ADMINISTRATION		21,682.27	21,682.27	
	49750 LIQUOR STORE		8,798.72	8,798.72	
	49751 MERCHANDISE PURCHASES		104,412.99	104,412.99	

85



# CITY COUNCIL AGENDA REPORT

TO: Kate Thunstrom, City Administrator
FROM: Darcy Mulvihill, Finance Director
SUBJECT: Miscellaneous Special Assessments
DATE: November 6, 2023

## **OVERVIEW:**

Attached is the resolution to certify delinquent bills to 2024 taxes. They include utility billing accounts, storm water fees, admin citations and other fees. The council needs to hold a public hearing to allow for comment.

## **ACTION TO BE CONSIDERED:**

Council can resolve to certify these past due bills to the properties 2024 taxes. These will be a one-year assessment due and payable next year. There is a 10% fee added this covers the costs associated with assessing these bills.

There is one appeal attached from University Avenue on their Administrative Citation.

## **BUDGET IMPLICATION:**

Collecting revenues due to the city.

Attachments:

- Resolution 2023-63
- Assessments-Exhibit 1-Utility Bills-2023
- Assessments-Exhibit 2-Storm Water-2023
- Assessments-Exhibit 3-Administrative Citations & Other-2023
- University Appeal-2023

## CITY OF ST. FRANCIS ST. FRANCIS, MN ANOKA COUNTY

## **RESOLUTION 2023-63**

## A RESOLUTION AUTHORIZING AND DIRECTING CERTIFICATION OF MUNICIPAL UTILITY SERVICES, MAINTENANCE OF PRIVATE PROPERTY, ADMINISTRATIVE CIVIL NOTICE FEES, AND REPAIR OF LEAKS AS A LIEN UPON PREMISES

WHEREAS, the City of St. Francis Code Section 3-1-4: H provides as follows:

3-1-4: RULES AND REGULATIONS RELATING TO MUNICIPAL UTILITIES:

H. Municipal Utility Services and Charges a Lien:

1. Payment for all municipal utility (as that term is defined in City Code, Section 3.01) service and charges shall be the primary responsibility of the owner of the premises served and shall be billed to him unless otherwise contracted for and authorized in writing by the owner and the tenant, as agent for the owner, and consented to by the City of St. Francis, Minnesota. The City may collect the same in a civil action or, in the alternative and at the option of the City, as otherwise provided in this Subdivision.

2. Each such account is hereby made a lien upon the premises served. All such accounts which are more than thirty (30) days past due may, when authorized by resolution of the Council, be certified by the City Clerk of the City of St. Francis, Minnesota, to the County Auditor, and the City Clerk\ in so certifying shall specify the amount thereof, the description of the premises served, and the name of the owner thereof. The amount so certified shall be extended by the Auditor on the tax rolls against such premises in the same manner as other taxes, and collected by the County Treasurer, and paid to the City along with other taxes.

2-7-5: SPECIAL ASSESSMENT FOR COST RECOVERY:

B. Assessment. Charges for any services unpaid after billing for at least ninety (90) days, and after notice and hearing, may be certified to the County Auditor and collected as any other special assessment.

and

WHEREAS, THE City of St. Francis Code Section 2-11-3: E. 3(a)

2-11-3: ADMINISTRATIVE ENFORCEMENT OF CODE REGULATIONS-PROCEDURE City of St. Francis Resolution 2023-Page 2

## E. PAYMENT AND PENALTY:

3. No Payment of Penalty and No Correction of Violation. If the owner fails to pay the administrative civil penalty but fails to correct the City Code violation, the City may do any of the following, or any combination thereof: a. Assess the administrative civil penalty against the property pursuant to Minnesota Statutes Chapter 429.

## and

WHEREAS, the following accounts are more than thirty (30) days past due:

Parcel Number	Property Address	Amount Owed
See Exhibit 1 - Section 3-1-4 & 2-7-5	Delinquent Utility Bills	One Year Assessment
See Exhibit 2 - Section 3-1-4 & 2-7-5	Delinquent Storm Water Fees	One Year Assessment
See Exhibit 3 - Section 2-11-	3 Delinquent Administrative Civil Penalty & Other	One Year Assessment

NOW, THEREFORE, BE IT RESOLVED by the City of St. Francis that the City Clerk of the City of St. Francis certify to the County Auditor of the County of Anoka, State of Minnesota, the amounts thereof, the description of the premises served and the name of the owner thereof.

ADOPTED BY THE CITY COUNCIL OF THE CITY OF ST. FRANCIS THIS 6<sup>th</sup> DAY OF NOVEMBER, 2023

APPROVED:

ATTEST:

Joseph Muehlbauer, Mayor

Jennifer Wida, City Clerk

Attachments: Exhibits 1, 2 & 3

Parcel Number	Address	Amount	10%	Total
32-34-24-34-0030	3631 BRIDGE ST NW	\$ 6,402.40	640.24	7,042.64
31-34-24-34-0089	22967 MAKAH ST NW	\$ 5,407.98	540.80	5,948.78
33-34-24-21-0052	2882 235TH AVE	\$ 5,340.81	534.08	5,874.89
33-34-24-33-0010	3085 BRIDGE ST NW	\$ 4,011.38	401.14	4,412.52
31-34-24-31-0008	4531 230TH LN NW	\$ 3,484.54	348.45	3,832.99
33-34-24-21-0051	23641 FLORA CT NW	\$ 2,657.21	265.72	2,922.93
31-34-24-34-0023	22932 NAVAJO ST NW	\$ 2,575.09	257.51	2,832.60
32-34-24-21-0009	23514 UNDERCLIFT CT NW	\$ 2,535.86	253.59	2,789.45
31-34-24-34-0088	22953 MAKAH ST NW	\$ 2,497.84	249.78	2,747.62
33-34-24-24-0033	23453 EIDELWEISS ST NW	\$ 2,419.65	241.97	2,661.62
33-34-24-24-0017	2892 234TH LN NW	\$ 2,324.37	232.44	2,556.81
33-34-24-23-0030	3050 234TH LN NW	\$ 2,211.04	221.10	2,432.14
05-33-24-24-0106	22645 VINTAGE ST NW	\$ 2,199.66	219.97	2,419.63
33-34-24-33-0056	23093 KERRY ST NW	\$ 2,110.95	211.10	2,322.05
33-34-24-23-0014	3038 234TH LN NW	\$ 2,043.78	204.38	2,248.16
33-34-24-13-0044	23423 CROCUS ST NW	\$ 2,008.88	200.89	2,209.77
31-34-24-11-0032	23656 ELDORADO ST NW	\$ 1,992.37	199.24	2,191.61
31-34-24-34-0035	23058 NAVAJO ST	\$ 1,926.21	192.62	2,118.83
33-34-24-42-0020	2790 232ND LN NW	\$ 1,885.91	188.59	2,074.50
32-34-24-21-0006	23527 UNDERCLIFT CT NW	\$ 1,858.62	185.86	2,044.48
33-34-24-31-0086	2798 232ND LN NW	\$ 1,828.84	182.88	2,011.72
32-34-24-21-0041	3694 236TH LN NW	\$ 1,798.27	179.83	1,978.10
31-34-24-31-0045	23150 LIPAN ST NW	\$ 1,793.72	179.37	1,973.09
32-34-24-11-0017	3279 235TH LN NW	\$ 1,728.70	172.87	1,901.57
33-34-24-21-0064	23640 EIDELWEISS ST NW	\$ 1,695.45	169.55	1,865.00
33-34-24-32-0045	23222 KERRY ST NW	\$ 1,674.82	167.48	1,842.30
31-34-24-11-0047	23645 ELDORADO ST NW	\$ 1,663.99	166.40	1,830.39
32-34-24-23-0020	23311 YUCCA ST NW	\$ 1,650.92	165.09	1,816.01
33-34-24-31-0028	2873 233RD LN NW	\$ 1,637.32	163.73	1,801.05
31-34-24-31-0041	4455 232ND CT NW	\$ 1,618.96	161.90	1,780.86
32-34-24-12-0052	3429 236TH LANE NW	\$ 1,608.89	160.89	1,769.78
33-34-24-43-0077	2732 230TH CT NW	\$ 1,538.51	153.85	1,692.36
33-34-24-42-0012	2783 231ST LN NW	\$ 1,520.49	152.05	1,672.54
31-34-24-43-0036	4336 230TH AVE NW	\$ 1,504.11	150.41	1,654.52
05-33-24-12-0039	3448 228TH AVE NW	\$ 1,494.59	149.46	1,644.05
31-34-24-34-0091	22991 MAKAH ST NW	\$ 1,489.66	148.97	1,638.63
32-34-24-24-0013	23310 WOODBINE ST NW	\$ 1,488.33	148.83	1,637.16
05-33-24-24-0104	22709 VINTAGE ST NW	\$ 1,463.71	146.37	1,610.08
31-34-24-34-0073	4452 231ST AVE NW	\$ 1,451.72	145.17	1,596.89
31-34-24-34-0044	23010 MAKAH ST	\$ 1,428.41	142.84	1,571.25
33-34-24-23-0041	23346 JONQUIL ST	\$ 1,422.86	142.29	1,565.15
31-34-24-34-0036	4531 229TH LN NW	\$ 1,417.55	141.76	1,559.31
31-34-24-42-0008	23117 GUARANI ST NW	\$ 1,409.90	140.99	1,550.89

Parcel Number	Address	Amount	10%	Total
32-34-24-11-0009	3332 235TH AVE NW	\$ 1,381.16	138.12	1,519.28
32-34-24-11-0004	3258 235TH AVE NW	\$ 1,327.72	132.77	1,460.49
33-34-24-12-0113	2787 235TH AVE NW	\$ 1,326.67	132.67	1,459.34
31-34-24-34-0007	23021 KIOWA ST NW	\$ 1,311.89	131.19	1,443.08
05-33-24-23-0003	3864 225TH LN NW	\$ 1,311.73	131.17	1,442.90
31-34-24-41-0083	23145 ELDORADO ST NW	\$ 1,307.95	130.80	1,438.75
31-34-24-43-0024	4315 230TH AVE NW	\$ 1,300.37	130.04	1,430.41
33-34-24-31-0080	23168 DAHLIA ST NW	\$ 1,286.53	128.65	1,415.18
32-34-24-34-0018	22950 WOODBINE ST NW	\$ 1,278.00	127.80	1,405.80
33-34-24-21-0105	23641 EIDELWEISS ST NW	\$ 1,264.27	126.43	1,390.70
32-34-24-32-0038	23226 YUCCA ST NW	\$ 1,258.81	125.88	1,384.69
31-34-24-34-0041	22978 MAKAH ST NW	\$ 1,254.76	125.48	1,380.24
05-33-24-23-0049	3820 227TH AVE NW	\$ 1,247.93	124.79	1,372.72
05-33-24-23-0002	3908 225TH LN NW	\$ 1,218.34	121.83	1,340.17
31-34-24-11-0051	23694 DAKOTAH ST NW	\$ 1,215.29	121.53	1,336.82
33-34-24-24-0019	2875 234TH LN NW	\$ 1,214.39	121.44	1,335.83
31-34-24-31-0065	23221 NAVAJO ST NW	\$ 1,189.05	118.91	1,307.96
31-34-24-34-0064	4505 230TH LN NW	\$ 1,167.12	116.71	1,283.83
05-33-24-24-0078	3745 227TH AVE NW	\$ 1,150.13	115.01	1,265.14
33-34-24-32-0019	23161 IVYWOOD ST NW	\$ 1,147.94	114.79	1,262.73
31-34-24-42-0040	23159 FOX ST NW	\$ 1,130.72	113.07	1,243.79
33-34-24-43-0048	2693 230TH CT NW	\$ 1,125.52	112.55	1,238.07
05-33-24-23-0008	3814 225TH LN NW	\$ 1,103.37	110.34	1,213.71
32-34-24-32-0037	23238 YUCCA ST NW	\$ 1,097.58	109.76	1,207.34
33-34-24-24-0023	2827 234TH LN	\$ 1,075.62	107.56	1,183.18
32-34-24-23-0029	3936 233RD LN NW	\$ 1,056.03	105.60	1,161.63
33-34-24-33-0014	23085 IVYWOOD ST NW	\$ 1,047.68	104.77	1,152.45
06-33-24-11-0034	22785 ELDORADO ST	\$ 1,043.82	104.38	1,148.20
05-33-24-23-0046	3844 227TH AVE NW	\$ 1,039.43	103.94	1,143.37
31-34-24-31-0014	4524 231ST AVE NW	\$ 1,024.16	102.42	1,126.58
32-34-24-12-0046	23600 QUAY ST NW	\$ 1,003.08	100.31	1,103.39
33-34-24-43-0222	2651 230TH CT NW	\$ 987.18	98.72	1,085.90
06-33-24-11-0033	22787 ELDORADO ST	\$ 983.80	98.38	1,082.18
32-34-24-11-0011	3358 235TH AVE NW	\$ 982.29	98.23	1,080.52
32-34-24-31-0019	23125 AMBASSADOR BLVD NW	\$ 979.79	97.98	1,077.77
32-34-24-12-0062	23604 QUAY ST NW	\$ 966.63	96.66	1,063.29
31-34-24-31-0074	4535 232ND LN NW	\$ 962.29	96.23	1,058.52
33-34-24-31-0036	2868 233RD LN	\$ 954.20	95.42	1,049.62
33-34-24-12-0102	23571 CROCUS ST NW	\$ 949.74	94.97	1,044.71
33-34-24-32-0015	23109 KERRY ST NW	\$ 921.42	92.14	1,013.56
32-34-24-21-0005	23535 UNDERCLIFT CT NW	\$ 918.48	91.85	1,010.33
33-34-24-42-0032	2759 232ND LN NW	\$ 916.14	91.61	1,007.75
32-34-24-43-0024	22926 POPPY ST NW	\$ 914.84	91.48	1,006.32

Parcel Number	Address	Amount	10%	Total	
33-34-24-31-0008	23176 GLADIOLA ST NW	\$ 905.91	90.59	996.50	
32-34-24-23-0008	23390 AMBASSADOR BLVD NW	\$ 900.16	90.02	990.18	
33-34-24-23-0022	23307 JONQUIL ST NW	\$ 899.55	89.96	989.51	
33-34-24-43-0070	2747 230TH CT NW	\$ 893.27	89.33	982.60	
06-33-24-11-0068	22874 DAKOTAH ST NW	\$ 891.20	89.12	980.32	
33-34-24-43-0201	2761 231ST AVE	\$ 889.79	88.98	978.77	
33-34-24-21-0093	23549 EIDELWEISS ST NW	\$ 869.92	86.99	956.91	
32-34-24-11-0037	3264 235TH LN NW	\$ 835.79	83.58	919.37	
05-33-24-23-0018	3812 226TH AVE NW	\$ 834.64	83.46	918.10	
33-34-24-43-0213	2625 230TH CT	\$ 808.93	80.89	889.82	
31-34-24-34-0024	22944 NAVAJO ST NW	\$ 794.34	79.43	873.77	
33-34-24-21-0050	23633 FLORA CT	\$ 790.85	79.09	869.94	
33-34-24-32-0054	3038 232ND LN NW	\$ 787.08	78.71	865.79	
33-34-24-31-0088	2828 233RD LN NW	\$ 783.56	78.36	861.92	
06-33-24-11-0026	4158 228TH AVE NW	\$ 775.07	77.51	852.58	
31-34-24-31-0019	23111 NAVAJO ST NW	\$ 754.53	75.45	829.98	
32-34-24-23-0035	23382 YUCCA ST NW	\$ 754.51	75.45	829.96	
05-33-24-24-0015	3641 226TH AVE NW	\$ 743.78	74.38	818.16	
32-34-24-32-0031	23233 YUCCA ST NW	\$ 739.61	73.96	813.57	
32-34-24-12-0022	3420 235TH LN NW	\$ 726.75	72.68	799.43	
32-34-24-21-0014	3658 235TH LN NW	\$ 723.61	72.36	795.97	
33-34-24-31-0067	23121 EIDELWEISS ST NW	\$ 721.54	72.15	793.69	
31-34-24-42-0043	23199 FOX ST	\$ 720.11	72.01	792.12	
05-33-24-21-0011	3725 RIVER DR	\$ 691.97	69.20	761.17	
33-34-24-43-0068	2743 230TH CT NW	\$ 691.57	69.16	760.73	
06-33-24-11-0099	4148 228TH AVE NW	\$ 687.57	68.76	756.33	
31-34-24-34-0040	22966 MAKAH ST	\$ 670.22	67.02	737.24	
32-34-24-12-0042	3555 235TH LN NW	\$ 670.18	67.02	737.20	
06-33-24-11-0055	4127 228TH AVE NW	\$ 663.67	66.37	730.04	
33-34-24-24-0009	2842 234TH AVE NW	\$ 659.36	65.94	725.30	
05-33-24-24-0047	3748 226TH AVE NW	\$ 649.19	64.92	714.11	
31-34-24-42-0035	23108 JIVARO ST NW	\$ 646.38	64.64	711.02	
31-34-24-42-0058	23252 FOX ST NW	\$ 615.31	61.53	676.84	
32-34-24-34-0066	23020 BUTTERFIELD DR	\$ 598.00	59.80	657.80	
32-34-24-31-0034	3690 232ND AVE NW	\$ 556.55	55.66	612.21	
33-34-24-32-0035	23255 KERRY ST NW	\$ 535.77	53.58	589.35	
05-33-24-23-0042	3780 227TH CT NW	\$ 534.88	53.49	588.37	
33-34-24-24-0008	2830 234TH AVE NW	\$ 517.41	51.74	569.15	
32-34-24-31-0015	23109 BUTTERFIELD DR NW	\$ 511.75	51.18	562.93	
33-34-24-32-0017	23129 KERRY ST NW	\$ 500.92	50.09	551.01	
32-34-24-21-0012	23546 UNDERCLIFT CT NW	\$ 495.18	49.52	544.70	
05-33-24-21-0017	22819 RUM RIVER BLVD NW	\$ 491.32	49.13	540.45	
05-33-24-21-0018	22763 RUM RIVER BLVD NW	\$ 483.07	48.31	531.38	

Parcel Number	Address	Amount	10%	Total	
31-34-24-11-0053	23606 ST FRANCIS BLVD NW	\$ 474.69	47.47	522.16	
33-34-24-42-0042	23179 ARROWHEAD ST NW	\$ 450.73	45.07	495.80	
33-34-24-23-0048	23295 IVYWOOD ST	\$ 444.31	44.43	488.74	
33-34-24-21-0094	23569 EIDELWEISS ST NW	\$ 435.75	43.58	479.33	
31-34-24-41-0076	23154 DAKOTAH ST NW	\$ 431.25	43.13	474.38	
05-33-24-24-0100	22753 VINTAGE ST NW	\$ 408.17	40.82	448.99	
32-34-24-21-0036	23588 VINTAGE ST NW	\$ 406.19	40.62	446.81	
06-33-24-11-0058	4119 228TH AVE NW	\$ 399.81	39.98	439.79	
32-34-24-21-0026	3605 235TH LN NW	\$ 399.31	39.93	439.24	
31-34-24-14-0030	4000 DEGARDNER CIR NW	\$ 395.81	39.58	435.39	
31-34-24-34-0048	4506 230TH LN NW	\$ 382.35	38.24	420.59	
05-33-24-12-0058	22795 SILVEROD ST NW	\$ 357.14	35.71	392.85	
31-34-24-42-0020	23153 JIVARO ST NW	\$ 355.97	35.60	391.57	
06-33-24-11-0096	4132 228TH AVE NW	\$ 348.16	34.82	382.98	
32-34-24-43-0023	22918 POPPY ST NW	\$ 345.05	34.51	379.56	
32-34-24-32-0036	23242 YUCCA ST NW	\$ 328.22	32.82	361.04	
33-34-24-31-0069	23107 EIDELWEISS ST NW	\$ 317.42	31.74	349.16	
33-34-24-21-0009	23598 HEATHER ST NW	\$ 296.31	29.63	325.94	
05-33-24-24-0005	3736 225TH LN NW	\$ 281.39	28.14	309.53	
05-33-24-23-0047	3838 227TH AVE NW	\$ 272.22	27.22	299.44	
05-33-24-24-0086	3758 227TH CT NW	\$ 266.15	26.62	292.77	
31-34-24-34-0078	4462 230TH LN NW	\$ 260.49	26.05	286.54	
33-34-24-32-0046	23210 KERRY ST NW	\$ 258.18	25.82	284.00	
33-34-24-23-0036	23398 JONQUIL ST	\$ 249.31	24.93	274.24	
32-34-24-34-0066	23020 BUTTERFIELD DR	\$ 246.59	24.66	271.25	
33-34-24-21-0100	2823 236TH CT NW	\$ 246.26	24.63	270.89	
33-34-24-33-0028	23094 IVYWOOD ST NW	\$ 212.61	21.26	233.87	
32-34-24-31-0046	23135 BUTTERFIELD DR NW	\$ 211.69	21.17	232.86	
32-34-24-22-0009	23647 AMBASSADOR BLVD NW	\$ 194.93	19.49	214.42	
31-34-24-31-0029	4440 231ST CT NW	\$ 191.55	19.16	210.71	
31-34-24-42-0053	23210 FOX ST NW	\$ 171.01	17.10	188.11	
33-34-24-23-0042	23334 JONQUIL ST	\$ 155.46	15.55	171.01	
33-34-24-33-0022	3058 230TH LN NW	\$ 147.56	14.76	162.32	
31-34-24-24-0061	22939 NAVAJO ST	\$ 137.04	13.70	150.74	
05-33-24-12-0015	22876 QUAY ST NW	\$ 131.94	13.19	145.13	
33-34-24-42-0061	23332 ARROWHEAD ST NW	\$ 128.43	12.84	141.27	
33-34-24-42-0010	2757 231ST AVE NW	\$ 111.10	11.11	122.21	
06-33-24-11-0044	22806 ELDORADO ST NW	\$ 101.61	10.16	111.77	
32-34-24-24-0022	23308 YUCCA ST NW	\$ 100.44	10.04	110.48	
33-34-24-23-0045	23302 JONQUIL ST	\$ 70.00	7.00	77.00	
33-34-24-31-0017	23181 GLADIOLA ST NW	\$ 66.48	6.65	73.13	
32-34-24-21-0012	23546 UNDERCLIFT CT NW	\$ 59.97	6.00	65.97	
32-34-24-34-0053	22945 RUM RIVER BLVD NW	\$ 54.50	5.45	59.95	

Exhibit 1 County Fund #

Parcel Number	Address	F	Amount 10%		Total
33-34-24-42-0031	2743 232ND LN	\$	54.18	5.42	59.60
33-34-24-13-0036	23478 ARROWHEAD ST	\$	47.27	4.73	52.00
05-33-24-24-0096	22650 VINTAGE ST NW	\$	47.08	4.71	51.79
31-34-24-34-0034	23068 NAVAJO ST NW	\$	31.69	3.17	34.86
05-33-24-12-0057	3491 227TH AVE NW	\$	12.09	1.21	13.30
31-34-24-31-0011	4131 232ND AVE NW	\$	9.52	0.95	10.47

Total

\$ 184,488.28 \$ 18,448.83 \$ 202,937.11

PID         ADDRESS         AMOUNT         10% TC           05-33-24-12-0015         22876 QUAY ST NW         \$ 60.00         \$ 6.00         \$           05-33-24-12-0031         3468 227TH AVE NW         \$ 60.00         \$ 6.00         \$           05-33-24-12-0039         3448 228TH AVE NW         \$ 60.00         \$ 6.00         \$           05-33-24-12-0040         3440 228TH AVE NW         \$ 60.00         \$ 6.00         \$           05-33-24-12-0040         3440 228TH AVE NW         \$ 60.00         \$ 6.00         \$           05-33-24-12-0044         22816 POPPY ST NW         \$ 60.00         \$ 6.00         \$	66.00
05-33-24-12-00313468 227TH AVE NW\$60.00\$6.00\$05-33-24-12-00393448 228TH AVE NW\$60.00\$6.00\$05-33-24-12-00403440 228TH AVE NW\$60.00\$6.00\$	
05-33-24-12-0039         3448 228TH AVE NW         \$ 60.00         \$ 6.00         \$           05-33-24-12-0040         3440 228TH AVE NW         \$ 60.00         \$ 6.00         \$	
05-33-24-12-0040 3440 228TH AVE NW \$ 60.00 \$ 6.00 \$	
05-33-24-12-0045 22808 POPPY ST NW \$ 60.00 \$ 6.00 \$	
05-33-24-12-0046 22792 POPPY ST NW \$ 60.00 \$ 6.00 \$	
05-33-24-12-0051 22759 ROSE CT NW \$ 60.00 \$ 6.00 \$	
05-33-24-12-0057 3491 227TH AVE NW \$ 60.00 \$ 6.00 \$	
05-33-24-12-0058 22795 SILVEROD ST NW \$ 60.00 \$ 6.00 \$	
05-33-24-13-0016 22547 TULIP ST NW \$ 60.00 \$ 6.00 \$	
05-33-24-13-0018 22557 TULIP ST NW \$ 60.00 \$ 6.00 \$	
05-33-24-13-0028 22537 TULIP ST NW \$ 60.00 \$ 6.00 \$	
05-33-24-13-0030 22520 POPPY ST NW \$ 60.00 \$ 6.00 \$	66.00
05-33-24-13-0032 22600 POPPY ST NW \$ 60.00 \$ 6.00 \$	
05-33-24-21-0007 22865 RUM RIVER BLVD NW \$ 60.00 \$ 6.00 \$	
05-33-24-21-0011 3725 RIVER DR NW \$ 60.00 \$ 6.00 \$	
05-33-24-21-0017 22819 RUM RIVER BLVD NW \$ 60.00 \$ 6.00 \$	66.00
05-33-24-23-0001 3920 225TH LN NW \$ 60.00 \$ 6.00 \$	
05-33-24-23-0002 3908 225TH LN NW \$ 60.00 \$ 6.00 \$	
05-33-24-23-0003 3864 225TH LN NW \$ 60.00 \$ 6.00 \$	
05-33-24-23-0006 3840 225TH LN NW \$ 60.00 \$ 6.00 \$	
05-33-24-23-0007 3822 225TH LN NW \$ 60.00 \$ 6.00 \$	
05-33-24-23-0008 3814 225TH LN NW \$ 60.00 \$ 6.00 \$	
05-33-24-23-0015 3811 225TH LN NW \$ 60.00 \$ 6.00 \$	
05-33-24-23-0018 3812 226TH AVE NW \$ 60.00 \$ 6.00 \$	
05-33-24-23-0027 22552 ZEA ST NW \$ 60.00 \$ 6.00 \$	
05-33-24-23-0028 3845 226TH AVE NW \$ 60.00 \$ 6.00 \$	
05-33-24-23-0029 3837 226TH AVE NW \$ 60.00 \$ 6.00 \$	
05-33-24-23-0030 3829 226TH AVE NW \$ 60.00 \$ 6.00 \$	
05-33-24-23-0031 3821 226TH AVE NW \$ 60.00 \$ 6.00 \$	
05-33-24-23-0032 3813 226TH AVE NW \$ 60.00 \$ 6.00 \$	66.00
05-33-24-23-0041 3770 227TH CT NW \$ 60.00 \$ 6.00 \$	66.00
05-33-24-23-0042 3780 227TH CT NW \$ 60.00 \$ 6.00 \$	66.00
05-33-24-23-0043 3782 NW 227TH COURT GOV \$ 60.00 \$ 6.00 \$	66.00
05-33-24-23-0044 3781 227TH CT NW \$ 60.00 \$ 6.00 \$	66.00
05-33-24-23-0047 3838 227TH AVE NW \$ 60.00 \$ 6.00 \$	66.00
05-33-24-23-0048 3830 227TH AVE NW \$ 60.00 \$ 6.00 \$	66.00
05-33-24-23-0049 3820 227TH AVE NW \$ 60.00 \$ 6.00 \$	66.00
05-33-24-23-0050 3812 227TH AVE NW \$ 60.00 \$ 6.00 \$	66.00
05-33-24-23-0051 3802 227TH AVENUE GOV \$ 60.00 \$ 6.00 \$	66.00
05-33-24-23-0055 3950 227TH AVE NW \$ 60.00 \$ 6.00 \$	
05-33-24-24-0003 3752 225TH LN NW \$ 60.00 \$ 6.00 \$	66.00
05-33-24-24-0004 3744 225TH LN NW \$ 60.00 \$ 6.00 \$	66.00
05-33-24-24-0005 3736 225TH LN NW \$ 60.00 \$ 6.00 \$	
05-33-24-24-0006 3728 225TH LN NW \$ 60.00 \$ 6.00 \$	
05-33-24-24-0010 3662 225TH LN NW \$ 60.00 \$ 6.00 \$	
05-33-24-24-0015 3641 226TH AVE NW \$ 60.00 \$ 6.00 \$	66.00
05-33-24-24-0016 3633 226TH AVE NW \$ 60.00 \$ 6.00 \$	
05-33-24-24-0023 3765 225TH LN NW \$ 60.00 \$ 6.00 \$	
05-33-24-24-0025 3749 225TH LN NW \$ 60.00 \$ 6.00 \$	
05-33-24-24-0028 3725 225TH LN NW \$ 60.00 \$ 6.00 \$	
05-33-24-24-0029 3717 225TH LN NW \$ 60.00 \$ 6.00 \$	
05-33-24-24-0030 3709 225TH LN NW \$ 60.00 \$ 6.00 \$	
05-33-24-24-0037 3634 226TH AVE NW \$ 60.00 \$ 6.00 \$	66.00
05-33-24-24-0040 3656 226TH AVE NW \$ 60.00 \$ 6.00 \$	66.00

PID	ADDRESS	AMOUNT	10%	TOTAL
05-33-24-24-0041	3700 226TH AVE NW	\$ 60.00	\$ 6.00	\$ 66.00
05-33-24-24-0042	3708 226TH AVE NW	\$ 60.00	\$ 6.00	\$ 66.00
05-33-24-24-0044	3724 226TH AVE NW	\$ 60.00	\$ 6.00	\$ 66.00
05-33-24-24-0045	3732 226TH AVE NW	\$ 60.00	\$ 6.00	\$ 66.00
05-33-24-24-0047	3748 226TH AVE NW	\$ 60.00	\$ 6.00	\$ 66.00
05-33-24-24-0048	3756 226TH AVE NW	\$ 60.00	\$ 6.00	\$ 66.00
05-33-24-24-0050	3765 226TH AVE NW	\$ 60.00	\$ 6.00	\$ 66.00
05-33-24-24-0051	3757 226TH AVE NW	\$ 60.00	\$ 6.00	\$ 66.00
05-33-24-24-0054	3733 226TH AVE NW	\$ 60.00	\$ 6.00	\$ 66.00
05-33-24-24-0055	3725 226TH AVE NW	\$ 60.00	\$ 6.00	\$ 66.00
05-33-24-24-0058	3701 226TH AVE NW	\$ 60.00	\$ 6.00	\$ 66.00
05-33-24-24-0061	22507 TULIP ST NW	\$ 60.00	\$ 6.00	\$ 66.00
05-33-24-24-0062	22509 TULIP ST NW	\$ 60.00	\$ 6.00	\$ 66.00
05-33-24-24-0071	3615 226TH AVE NW	\$ 60.00	\$ 6.00	\$ 66.00
05-33-24-24-0072	3617 226TH AVE NW	\$ 60.00	\$ 6.00	\$ 66.00
05-33-24-24-0076	3759 227TH AVE NW	\$ 60.00	\$ 6.00	\$ 66.00
05-33-24-24-0077	3751 227TH AVE NW	\$ 60.00	\$ 6.00	\$ 66.00
05-33-24-24-0078	3745 227TH AVE NW	\$ 60.00	\$ 6.00	\$ 66.00
05-33-24-24-0079	3735 227TH AVE NW	\$ 60.00	\$ 6.00	\$ 66.00
05-33-24-24-0080	3727 227TH AVE NW	\$ 60.00	\$ 6.00	\$ 66.00
05-33-24-24-0081	3715 227TH AVE NW	\$ 60.00	\$ 6.00	\$ 66.00
05-33-24-24-0085	3752 227TH CT NW	\$ 60.00	\$ 6.00	\$ 66.00
05-33-24-24-0086	3758 227TH CT NW	\$ 60.00	\$ 6.00	\$ 66.00
05-33-24-24-0089	3762 227TH AVE NW	\$ 60.00	\$ 6.00	\$ 66.00
05-33-24-24-0092	3740 227TH AVE NW	\$ 60.00	\$ 6.00	\$ 66.00
05-33-24-24-0093	3730 227TH AVE NW	\$ 60.00	\$ 6.00	\$ 66.00
05-33-24-24-0095	3716 227TH AVE NW	\$ 60.00	\$ 6.00	\$ 66.00
05-33-24-24-0096	22650 VINTAGE ST NW	\$ 60.00	\$ 6.00	\$ 66.00
05-33-24-24-0104	22709 VINTAGE ST NW	\$ 60.00	\$ 6.00	\$ 66.00
05-33-24-24-0106	22645 VINTAGE ST NW	\$ 60.00	\$ 6.00	\$ 66.00
06-33-24-11-0026	4158 228TH AVE NW	\$ 60.00	\$ 6.00	\$ 66.00
06-33-24-11-0030	4174 228TH AVE NW	\$ 60.00	\$ 6.00	\$ 66.00
06-33-24-11-0034	22785 ELDORADO ST NW	\$ 60.00	\$ 6.00	\$ 66.00
06-33-24-11-0035	22772 ELDORADO ST NW	\$ 60.00	\$ 6.00	\$ 66.00
06-33-24-11-0037	22780 ELDORADO ST NW	\$ 60.00	\$ 6.00	\$ 66.00
06-33-24-11-0038	22784 ELDORADO ST NW	\$ 60.00	\$ 6.00	\$ 66.00
06-33-24-11-0041	22796 ELDORADO ST NW	\$ 60.00	\$ 6.00	\$ 66.00
06-33-24-11-0044	22806 ELDORADO ST NW	\$ 60.00	\$ 6.00	\$ 66.00
06-33-24-11-0045	4163 228TH AVE NW	\$ 60.00		
06-33-24-11-0046	4161 228TH AVE NW	\$ 60.00		\$ 66.00
06-33-24-11-0047	4157 228TH AVE NW	\$ 60.00	\$ 6.00	\$ 66.00
06-33-24-11-0048	4153 228TH AVE NW	\$ 60.00	\$ 6.00	\$ 66.00
06-33-24-11-0053	4135 228TH AVE NW	\$ 60.00	\$ 6.00	\$ 66.00
06-33-24-11-0054	4131 228TH AVE NW	\$ 60.00	\$ 6.00	\$ 66.00
06-33-24-11-0055	4127 228TH AVE NW	\$ 60.00	\$ 6.00	\$ 66.00
06-33-24-11-0057	4121 228TH AVE NW	\$ 60.00	\$ 6.00	\$ 66.00
06-33-24-11-0058	4119 228TH AVE NW	\$ 60.00	\$ 6.00	\$ 66.00
06-33-24-11-0061	22844 DAKOTAH ST NW	\$ 60.00	\$ 6.00	\$ 66.00
06-33-24-11-0062	22848 DAKOTAH ST NW	\$ 60.00	\$ 6.00	\$ 66.00
06-33-24-11-0064	22856 DAKOTAH ST NW	\$ 60.00	\$ 6.00	\$ 66.00
06-33-24-11-0067	22870 DAKOTAH ST NW	\$ 60.00	\$ 6.00 \$ 6.00	\$ 66.00
06-33-24-11-0068	22874 DAKOTAH ST NW	\$ 60.00	\$ 6.00	\$ 66.00 \$ 66.00
06-33-24-11-0085	22861 DAKOTAH ST NW	\$ 60.00	\$ 6.00 \$ 6.00	\$ 66.00
06-33-24-11-0086	22857 DAKOTAH ST NW	\$ 60.00	\$ 6.00	\$ 66.00
06-33-24-11-0087		\$ 60.00	\$ 6.00 \$ 6.00	\$ 66.00
06-33-24-11-0093	4120 228TH AVE NW	\$ 60.00	\$ 6.00	\$ 66.00

PID	ADDRESS	AMOUN	NT .		10%	TOTAL	
06-33-24-11-0096	4132 228TH AVE NW	\$	60.00	\$	6.00	\$	66.00
06-33-24-11-0099	4148 228TH AVE NW	\$	60.00	\$	6.00	\$	66.00
06-33-24-11-0100	UNASSIGNED SITUS GOV	\$	60.00	\$	6.00	\$	66.00
06-33-24-13-0006	4140 SAINT FRANCIS BLVD NW	\$	60.00	\$	6.00	\$	66.00
25-34-24-11-0002	24457 DOGWOOD ST NW	\$	60.00	\$	6.00	\$	66.00
25-34-24-11-0004	24409 DOGWOOD ST NW	\$	60.00	\$	6.00	\$	66.00
25-34-24-12-0003	24350 DOGWOOD ST NW	\$	60.00	\$	6.00	\$	66.00
25-34-24-12-0004	24302 DOGWOOD ST NW	\$	60.00	\$	6.00	\$	66.00
25-34-24-21-0002	410 245TH AVE NW	\$	60.00	\$	6.00	\$	66.00
25-34-24-21-0003	480 245TH AVE NW	\$	60.00	\$	6.00	\$	66.00
25-34-24-21-0004	532 245TH AVE NW	\$	60.00	\$	6.00	\$	66.00
25-34-24-21-0005	550 245TH AVE NW	\$	60.00	\$	6.00	\$	66.00
25-34-24-32-0015	23920 NORWAY ST NW	\$	60.00	\$	6.00	\$	66.00
25-34-24-33-0002	611 237TH AVE NW	\$	60.00	\$	6.00	\$	66.00
25-34-24-33-0014	633 237TH AVE NW	\$	60.00	\$	6.00	\$	66.00
25-34-25-13-0002	5144 241ST CT NW	\$	60.00	\$	6.00	\$	66.00
25-34-25-13-0004	5131 241ST CT NW	\$	60.00	\$	6.00	\$	66.00
25-34-25-21-0001	24295 ERKIUM ST NW	\$	60.00	\$	6.00	\$	66.00
25-34-25-22-0003	UNASSIGNED SITUS GOV	\$	60.00	\$	6.00	\$	66.00
25-34-25-22-0004	24425 SEELYE BROOK DR NW	\$	60.00	\$	6.00	\$	66.00
25-34-25-31-0004	5341 241ST AVE NW	\$	60.00	\$	6.00	\$	66.00
25-34-25-31-0009	23940 COBALT ST NW	\$	60.00	\$	6.00	\$	66.00
25-34-25-31-0014	5214 241ST AVE NW	\$	60.00	\$	6.00	\$	66.00
25-34-25-32-0001	5425 240TH LN NW	\$	60.00	\$	6.00	\$	66.00
25-34-25-32-0003	5519 240TH LN NW	\$	60.00	\$	6.00	\$	66.00
25-34-25-32-0005	24028 GERMANIUM ST NW	\$	60.00	\$	6.00	\$	66.00
25-34-25-32-0009	5521 239TH LN NW	\$	60.00	\$	6.00	\$	66.00
25-34-25-32-0010	5475 239TH LN NW	\$	60.00	\$	6.00	\$	66.00
25-34-25-33-0001	5409 AMBASSADOR BLVD NW	\$	60.00	\$	6.00	\$	66.00
25-34-25-33-0002	5425 AMBASSADOR BLVD NW	\$	60.00	\$	6.00	\$	66.00
25-34-25-33-0006	5555 AMBASSADOR BLVD NW	\$	60.00	\$	6.00	\$	66.00
25-34-25-34-0003	5261 238TH AVE NW	\$	60.00	\$	6.00	\$	66.00
25-34-25-34-0004	5202 238TH AVE NW	\$	60.00	\$	6.00	\$	66.00
25-34-25-34-0010	5304 238TH AVE NW	\$	60.00	\$	6.00	\$	66.00
25-34-25-41-0002	4838 241ST AVE NW	\$	60.00	\$	6.00	\$	66.00
25-34-25-41-0003	4874 241ST AVE NW	\$	60.00	\$	6.00	\$	66.00
25-34-25-41-0005	23993 UTE ST NW	\$	60.00	\$	6.00	\$	66.00
25-34-25-41-0006	23951 UTE ST NW	\$	60.00	\$	6.00	\$	66.00
25-34-25-41-0008	23902 UTE ST NW	\$	60.00	\$	6.00	\$	66.00
25-34-25-41-0012	4885 241ST AVE NW	\$	60.00		6.00	+	66.00
25-34-25-41-0013	4915 241ST AVE NW	\$	60.00	\$	6.00	\$	66.00
25-34-25-42-0004	5190 241ST AVE NW	\$	60.00	\$	6.00	\$	66.00
25-34-25-42-0010	5179 241ST AVE NW	\$	60.00	\$	6.00	\$	66.00
25-34-25-43-0003	23745 XKIMO ST NW	\$	60.00	\$	6.00	\$	66.00
25-34-25-43-0005	5113 238TH AVE NW	\$	60.00	\$	6.00	\$	66.00
25-34-25-43-0007	5153 AMBASSADOR BLVD NW	\$	60.00	\$	6.00	\$	66.00
25-34-25-43-0008	UNASSIGNED SITUS GOV	\$	60.00	\$	6.00	\$	66.00
25-34-25-43-0009	UNASSIGNED SITUS GOV	\$	60.00	\$	6.00	\$	66.00
25-34-25-43-0013	UNASSIGNED SITUS GOV	\$	60.00	\$	6.00	\$	66.00
25-34-25-44-0004	4889 239TH AVE NW	\$	60.00	\$	6.00	\$	66.00
25-34-25-44-0007	4830 239TH AVE NW	\$	60.00	\$	6.00	\$	66.00
25-34-25-44-0010	4922 239TH AVE NW	\$	60.00	\$	6.00	\$	66.00
25-34-25-44-0012	4953 AMBASSADOR BLVD NW	\$	60.00	\$	6.00	\$	66.00
25-34-25-44-0015	23736 ROANOKE ST NW	\$	60.00	\$	6.00	\$	66.00
26-34-24-41-0017	1057 240TH LN NW	\$	60.00	\$	6.00	\$	66.00
26-34-24-41-0019	833 240TH LN NW	\$	60.00	\$	6.00	\$	66.00
		- <del>-</del>		. <u> </u>	5.00	Ŧ	

PID	ADDRESS	AMOUNT	10%	TOTAL
26-34-24-41-0025	23980 PALM ST NW	\$ 60.00	\$ 6.00	\$ 66.00
26-34-24-41-0027	23936 PALM ST NW	\$ 60.00	\$ 6.00	\$ 66.00
26-34-24-43-0004	23723 UNITY ST NW	\$ 60.00	\$ 6.00	\$ 66.00
26-34-24-43-0009	23870 UNITY ST NW	\$ 60.00		\$ 66.00
26-34-24-43-0010	UNASSIGNED SITUS GOV	\$ 60.00	\$ 6.00	\$ 66.00
26-34-24-43-0011	23766 UNITY ST NW	\$ 60.00	\$ 6.00	\$ 66.00
26-34-24-43-0013	23807 UNITY ST NW	\$ 60.00		\$ 66.00
26-34-24-44-0016	867 239TH AVE NW	\$ 60.00		\$ 66.00
26-34-24-44-0017	UNASSIGNED SITUS GOV	\$ 60.00	\$ 6.00	\$ 66.00
26-34-24-44-0018	23825 SYCAMORE ST NW	\$ 60.00	\$ 6.00	\$ 66.00
26-34-24-44-0021	23834 PALM ST NW	\$ 60.00	\$ 6.00	\$ 66.00
26-34-24-44-0022	976 239TH AVE NW	\$ 60.00	\$ 6.00	\$ 66.00
26-34-24-44-0024	23791 SYCAMORE ST NW	\$ 60.00	\$ 6.00	\$ 66.00
26-34-25-11-0004	24298 SEELYE BROOK DR NW	\$ 60.00	\$ 6.00	\$ 66.00
26-34-25-12-0006	24421 NEON ST NW	\$ 60.00	\$ 6.00	\$ 66.00
26-34-25-12-0008	5846 245TH AVE NW	\$ 60.00	\$ 6.00	\$ 66.00
26-34-25-12-0009	24428 NEON ST NW	\$ 60.00	\$ 6.00	\$ 66.00
26-34-25-13-0005	24251 NEON ST NW	\$ 60.00		\$ 66.00
26-34-25-13-0006	24224 NEON ST NW	\$ 60.00	\$ 6.00	\$ 66.00
26-34-25-21-0002	UNASSIGNED SITUS GOV	\$ 60.00	\$ 6.00	\$ 66.00
26-34-25-22-0001	UNASSIGNED SITUS GOV	\$ 60.00	\$ 6.00	\$ 66.00
26-34-25-31-0003	6141 AMBASSADOR BLVD NW	\$ 60.00	\$ 6.00	\$ 66.00
26-34-25-42-0001	23944 SEELYE BROOK DR NW	\$ 60.00	\$ 6.00	\$ 66.00
26-34-25-42-0003	24057 NEON ST NW	\$ 60.00	\$ 6.00	\$ 66.00
26-34-25-42-0004	5809 240TH AVE NW	\$ 60.00		\$ 66.00
26-34-25-42-0007	23964 NEON ST NW	\$ 60.00	\$ 6.00	\$ 66.00
26-34-25-43-0002	5900 AMBASSADOR BLVD NW	\$ 60.00	\$ 6.00	\$ 66.00
26-34-25-43-0011	5770 AMBASSADOR BLVD NW	\$ 60.00	\$ 6.00	\$ 66.00
27-34-24-11-0002	24318 NW HUMMINGBIRD ST. GOV	\$ 60.00		\$ 66.00
27-34-24-11-0012	24461 NW HUMMINGBIRD ST. GOV	\$ 60.00	\$ 6.00	\$ 66.00
27-34-24-12-0010	24395 MARTIN ST NW	\$ 60.00	\$ 6.00	\$ 66.00
27-34-24-12-0011	24367 MARTIN ST NW	\$ 60.00		\$ 66.00
27-34-24-12-0014	1793 243RD AVE NW	\$ 60.00		\$ 66.00
27-34-24-13-0002	1944 242ND AVE NW	\$ 60.00	\$ 6.00	\$ 66.00
27-34-24-13-0006	1933 242ND AVE NW	\$ 60.00	\$ 6.00	\$ 66.00
27-34-24-13-0007	1863 NW 242ND AVE. GOV	\$ 60.00		\$ 66.00
27-34-24-13-0008	1821 242ND AVE NW	\$ 60.00		\$ 66.00
27-34-24-14-0011	24161 HUMMINGBIRD ST NW	\$ 60.00	\$ 6.00	\$ 66.00
27-34-24-14-0013	24245 HUMMINGBIRD ST NW	\$ 60.00		
27-34-24-21-0003	2127 243RD AVE NW	\$ 60.00		
27-34-24-23-0003	24278 RAVEN ST NW	\$ 60.00		\$ 66.00
27-34-24-23-0004	24232 RAVEN ST NW	\$ 60.00		\$ 66.00
27-34-24-23-0006	24146 RAVEN ST NW	\$ 60.00		\$ 66.00
27-34-24-23-0011	24191 VERDIN ST NW	\$ 60.00		\$ 66.00
27-34-24-24-0004	24109 RAVEN ST NW	\$ 60.00		\$ 66.00
27-34-24-24-0006	2134 243RD AVE NW	\$ 60.00		\$ 66.00
27-34-24-24-0008	UNASSIGNED SITUS GOV	\$ 60.00		\$ 66.00
27-34-24-24-0012	2150 242ND AVE NW	\$ 60.00		\$ 66.00
27-34-24-42-0001	24103 JAY ST NW	\$ 60.00		\$ 66.00
27-34-24-43-0003	1859 237TH AVE NW	\$ 60.00		\$ 66.00
27-34-24-44-0002	1721 237TH AVE NW	\$ 60.00		\$ 66.00
27-34-25-12-0001	UNASSIGNED SITUS GOV	\$ 60.00		\$ 66.00
27-34-25-24-0001	UNASSIGNED SITUS GOV	\$ 60.00		\$ 66.00
27-34-25-31-0001	6938 AMBASSADOR BLVD NW	\$ 60.00		\$ 66.00
27-34-25-34-0001	UNASSIGNED SITUS GOV	\$ 60.00		\$ 66.00
27-34-25-41-0004	6423 AMBASSADOR BLVD NW	\$ 60.00		\$ 66.00
		÷ 00.00	÷ 0.00	÷ 00.00

PID	ADDRESS	AMOUNT	<b>10%</b>	TOTAL	
27-34-25-42-0001	UNASSIGNED SITUS GOV	\$ 60.00	\$ 6.00	\$	66.00
27-34-25-43-0001	UNASSIGNED SITUS GOV	\$ 60.00	\$ 6.00	\$	66.00
27-34-25-43-0002	UNASSIGNED SITUS GOV	\$ 60.00	\$ 6.00	\$	66.00
27-34-25-44-0004	UNASSIGNED SITUS GOV	\$ 60.00	\$ 6.00	\$	66.00
28-34-24-11-0003	2423 244TH AVE NW	\$ 60.00	\$ 6.00	\$	66.00
28-34-24-11-0004	UNASSIGNED SITUS GOV	\$ 60.00	\$ 6.00	\$	66.00
28-34-24-11-0005	2549 244TH AVE NW	\$ 60.00	\$ 6.00	\$	66.00
28-34-24-12-0002	UNASSIGNED SITUS GOV	\$ 60.00	\$ 6.00	\$	66.00
28-34-24-12-0004	24360 YUKON ST NW	\$ 60.00	\$ 6.00	\$	66.00
28-34-24-12-0008	24398 CROCUS ST NW	\$ 60.00	\$ 6.00	\$	66.00
28-34-24-12-0010	24442 CROCUS ST NW	\$ 60.00	\$ 6.00	\$	66.00
28-34-24-13-0003	24069 RUM RIVER BLVD NW	\$ 60.00	\$ 6.00	\$	66.00
28-34-24-13-0007	UNASSIGNED SITUS GOV	\$ 60.00	\$ 6.00	\$	66.00
28-34-24-13-0008	2680 243RD AVE NW	\$ 60.00	\$ 6.00	\$	66.00
28-34-24-13-0009	2614 243RD AVE NW	\$ 60.00	\$ 6.00	\$	66.00
28-34-24-14-0003	24220 VERDIN ST NW	\$ 60.00	\$ 6.00	\$	66.00
28-34-24-14-0005	24118 VERDIN ST NW	\$ 60.00	\$ 6.00	\$	66.00
28-34-24-14-0006	2588 243RD AVE NW	\$ 60.00	\$ 6.00	\$	66.00
28-34-24-24-0004	2945 241ST AVE NW	\$ 60.00	\$ 6.00	\$	66.00
28-34-24-31-0011	23955 RUM RIVER BLVD NW	\$ 60.00	\$ 6.00	\$	66.00
28-34-24-32-0003	3020 241ST AVE NW	\$ 60.00	\$ 6.00	\$	66.00
28-34-24-32-0004	UNASSIGNED SITUS GOV	\$ 60.00	\$ 6.00	\$	66.00
28-34-24-33-0001	UNASSIGNED SITUS GOV	\$ 60.00	\$ 6.00	\$	66.00
28-34-24-34-0004	2930 239TH AVE NW	\$ 60.00	\$ 6.00	\$	66.00
28-34-24-42-0002	24069 RUM RIVER BLVD NW	\$ 60.00	\$ 6.00	\$	66.00
28-34-24-43-0003	2633 239TH AVE NW	\$ 60.00	\$ 6.00	\$	66.00
29-34-24-11-0002	24439 RIVERBANK LN NW	\$ 60.00	\$ 6.00	\$	66.00
29-34-24-12-0005	3531 KINGS HWY NW	\$ 60.00	\$ 6.00	\$	66.00
29-34-24-12-0006	3461 KINGS HWY NW	\$ 60.00	\$ 6.00	\$	66.00
29-34-24-12-0007	24321 RIVERBANK LN NW	\$ 60.00	\$ 6.00	\$	66.00
29-34-24-12-0008	24333 RIVERBANK LN NW	\$ 60.00	\$ 6.00	\$	66.00
29-34-24-12-0012	24373 RIVERBANK LN NW	\$ 60.00	\$ 6.00	\$	66.00
29-34-24-12-0019	3484 KINGS HWY NW	\$ 60.00	\$ 6.00	\$	66.00
29-34-24-12-0021	24358 RIVERBANK LN NW	\$ 60.00	\$ 6.00	\$	66.00
29-34-24-12-0027	24381 RIVERBANK LN NW	\$ 60.00	\$ 6.00	\$	66.00
29-34-24-13-0009	24301 RIVERBANK LN NW	\$ 60.00	\$ 6.00	\$	66.00
29-34-24-23-0003	24223 SAINT FRANCIS BLVD NW	\$ 60.00	\$ 6.00	\$	66.00
30-34-24-11-0005	24360 SAINT FRANCIS BLVD NW	\$ 60.00	\$ 6.00	\$	66.00
30-34-24-12-0004	4333 241ST AVE NW	\$ 60.00	\$ 6.00	\$	66.00
30-34-24-12-0007	UNASSIGNED SITUS GOV	\$ 60.00	\$ 6.00	\$	66.00
30-34-24-13-0004	UNASSIGNED SITUS GOV	\$ 60.00	6.00	\$	66.00
30-34-24-13-0007	4275 241ST AVE NW	\$ 60.00	6.00	\$	66.00
30-34-24-21-0002	4559 241ST AVE NW	\$ 60.00	 6.00	\$	66.00
30-34-24-24-0005	UNASSIGNED SITUS GOV	\$ 60.00	\$ 6.00	\$	66.00
30-34-24-31-0004	4554 241ST AVE NW	\$ 60.00	\$ 6.00	\$	66.00
30-34-24-31-0005	4520 241ST AVE NW	\$ 60.00	 6.00	\$	66.00
30-34-24-33-0002	23893 NW ROANOAK STREET GOV	\$ 60.00	\$ 6.00	\$	66.00
30-34-24-33-0004	23821 ROANOKE ST NW	\$ 60.00	\$ 6.00	\$	66.00
30-34-24-34-0002	4485 AMBASSADOR BLVD NW	\$ 60.00	6.00	\$	66.00
31-34-24-11-0009	4128 DEGARDNER CIR NW	\$ 60.00	6.00	\$	66.00
31-34-24-11-0012	4106 DEGARDNER CIR NW	\$ 60.00	\$ 6.00	\$	66.00
31-34-24-11-0013	23524 DEGARDNER CIR NW	\$ 60.00	\$ 6.00	\$	66.00
31-34-24-11-0014	23550 DEGARDNER CIR NW	\$ 60.00	6.00	\$	66.00
31-34-24-11-0018	4103 DEGARDNER CIR NW	\$ 60.00	6.00	\$	66.00
31-34-24-11-0032	23656 ELDORADO ST NW	\$ 60.00	\$ 6.00	\$	66.00
31-34-24-11-0036	4120 236TH LN NW	\$ 60.00	\$ 6.00	\$	66.00

PID	ADDRESS	AMOUNT		10%	TOTAL	
31-34-24-11-0037	4100 236TH LN NW	\$ 60.0	) \$	6.00	\$	66.00
31-34-24-11-0045	23675 ELDORADO ST NW	\$ 60.0			\$	66.00
31-34-24-11-0047	23645 ELDORADO ST NW	\$ 60.0	) \$	6.00	\$	66.00
31-34-24-11-0051	23694 DAKOTAH ST NW	\$ 60.0	) \$	6.00	\$	66.00
31-34-24-11-0053	23606 SAINT FRANCIS BLVD NW	\$ 60.0	) \$	6.00	\$	66.00
31-34-24-12-0003	4314 AMBASSADOR BLVD NW	\$ 60.0	-		\$	66.00
31-34-24-14-0014	4050 DEGARDNER CIR NW	\$ 60.0			\$	66.00
31-34-24-14-0027	23306 CREE ST NW	\$ 60.0	) \$	6.00	\$	66.00
31-34-24-14-0029	4006 DEGARDNER CIR NW	\$ 60.0			\$	66.00
31-34-24-14-0030	4000 DEGARDNER CIR NW	\$ 60.0	) \$	6.00	\$	66.00
31-34-24-21-0002	4555 236TH LN NW	\$ 60.0	) \$	6.00	\$	66.00
31-34-24-21-0008	4510 236TH LN NW	\$ 60.0	) \$	6.00	\$	66.00
31-34-24-21-0016	4485 236TH LN NW	\$ 60.0			\$	66.00
31-34-24-21-0017	4461 236TH LN NW	\$ 60.0	-		\$	66.00
31-34-24-21-0020	23611 KANABEC ST NW	\$ 60.0	) \$	6.00	\$	66.00
31-34-24-22-0003	23522 PEDERSON DR NW	\$ 60.0	) \$	6.00	\$	66.00
31-34-24-23-0004	4721 233RD CT NW	\$ 60.0			\$	66.00
31-34-24-23-0005	4769 233RD CT NW	\$ 60.0			\$	66.00
31-34-24-23-0006	4717 234TH CT NW	\$ 60.0			\$	66.00
31-34-24-23-0009	4628 234TH CT NW	\$ 60.0			\$	66.00
31-34-24-23-0012	23371 ONEIDA ST NW	\$ 60.0			\$	66.00
31-34-24-23-0013	4700 234TH CT NW	\$ 60.0			\$	66.00
31-34-24-24-0004	4553 233RD LN NW	\$ 60.0			\$	66.00
31-34-24-24-0005	4516 233RD LN NW	\$ 60.0			\$	66.00
31-34-24-24-0006	4534 233RD LN NW	\$ 60.0			\$	66.00
31-34-24-31-0008	4531 230TH LN NW	\$ 60.0			\$	66.00
31-34-24-31-0014	4524 231ST AVE NW	\$ 60.0			\$	66.00
31-34-24-31-0017	23135 NAVAJO ST NW	\$ 60.0			\$	66.00
31-34-24-31-0018	23123 NAVAJO ST NW	\$ 60.0			\$	66.00
31-34-24-31-0019	23111 NAVAJO ST NW	\$ 60.0			\$	66.00
31-34-24-31-0022	4471 231ST AVE NW	\$ 60.0	) \$	6.00	\$	66.00
31-34-24-31-0032	4417 NW 231ST COURT GOV	\$ 60.0	) \$	6.00	\$	66.00
31-34-24-31-0034	4429 231ST CT NW	\$ 60.0	) \$	6.00	\$	66.00
31-34-24-31-0035	4437 231ST CT NW	\$ 60.0	) \$	6.00	\$	66.00
31-34-24-31-0041	4455 232ND CT NW	\$ 60.0	) \$	6.00	\$	66.00
31-34-24-31-0045	23150 LIPAN ST NW	\$ 60.0	) \$	6.00	\$	66.00
31-34-24-31-0046	23164 LIPAN ST NW	\$ 60.0	) \$	6.00	\$	66.00
31-34-24-31-0049	4488 NW 232ND COURT GOV	\$ 60.0			\$	66.00
31-34-24-31-0050	4506 232ND CT NW	\$ 60.0	) \$	6.00	\$	66.00
31-34-24-31-0051	4512 NW 232ND COURT GOV	\$ 60.0	) \$	6.00	\$	66.00
31-34-24-31-0054	4515 NW 232ND COURT GOV	\$ 60.0				66.00
31-34-24-31-0056	4489 232ND CT NW	\$ 60.0				66.00
31-34-24-31-0058	4512 232ND CT NW	\$ 60.0				66.00
31-34-24-31-0060	4536 232ND LN NW	\$ 60.0	C \$	6.00		66.00
31-34-24-31-0064	23233 NAVAJO ST NW	\$ 60.0	) \$	6.00		66.00
31-34-24-31-0065	23221 NAVAJO ST NW	\$ 60.0	C \$	6.00	\$	66.00
31-34-24-31-0067	23191 NAVAJO ST NW	\$ 60.0	C \$	6.00	\$	66.00
31-34-24-31-0069	23169 NAVAJO ST NW	\$ 60.0	) \$	6.00		66.00
31-34-24-31-0074	4535 232ND LN NW	\$ 60.0				66.00
31-34-24-31-0080	23248 NAVAJO ST NW	\$ 60.0				66.00
31-34-24-31-0082	23222 NW NAVAJO STREET GOV	\$ 60.0				66.00
31-34-24-31-0084	23192 NAVAJO ST NW	\$ 60.0				66.00
31-34-24-31-0085	23180 NAVAJO ST NW	\$ 60.0				66.00
31-34-24-31-0094	23273 LIPAN ST NW	\$ 60.0				66.00
31-34-24-32-0002	4756 233RD CT NW	\$ 60.0	) \$	6.00		66.00
31-34-24-32-0004	4709 232ND AVE NW	\$ 60.0	) \$	6.00	\$	66.00
·					-	

31:32:42:32:0005       223190 ONEIDA ST NW       \$       60.00       \$       66.00         31:32:42:32:0007       22286 ONEIDA ST NW       \$       60.00       \$       66.00         31:32:42:32:0007       22286 ONEIDA ST NW       \$       60.00       \$       66.00         31:32:42:32:0007       22281 ONEIDA ST NW       \$       60.00       \$       66.00         31:32:42:32:0012       4240 DNEIDA ST NW       \$       60.00       \$       66.00         31:32:42:32:0012       4640 232ND AVE NW       \$       60.00       \$       66.00         31:32:42:34:0005       23008 NAVALO ST NW       \$       60.00       \$       66.00         31:34:24:34:0007       23021 KIOWA ST NW       \$       60.00       \$       66.00         31:34:24:34:0007       23021 KIOWA ST NW       \$       60.00       \$       66.00         31:34:24:34:0007       23021 KIOWA ST NW       \$       60.00       \$       66.00       \$       66.00       \$       66.00       \$       66.00       \$       66.00       \$       66.00       \$       66.00       \$       66.00       \$       66.00       \$       66.00       \$       66.00       \$       66.00       \$	PID	ADDRESS	AMOUNT	10%	TOTAL
31:32:42:32:006       22220 ONEIDA ST NW       \$ 60:00       \$ 66:00         31:32:42:32:007       2286 ONEIDA ST NW       \$ 60:00       \$ 66:00         31:32:42:32:008       4724:23:000       4724:23:000       \$ 67:00       \$ 66:00         31:32:42:32:001       228171 ONEIDA ST NW       \$ 60:00       \$ 66:00       \$ 66:00         31:32:42:32:001       23171 ONEIDA ST NW       \$ 60:00       \$ 66:00       \$ 66:00         31:32:42:34:0005       23041 KIOWA ST NW       \$ 60:00       \$ 66:00       \$ 66:00         31:32:42:34:0005       23041 KIOWA ST NW       \$ 60:00       \$ 66:00       \$ 66:00         31:32:42:34:0011       22969 NW KIOWA STREET GOV       \$ 60:00       \$ 66:00       \$ 66:00         31:34:24:34:0017       22932 NAVAJO ST NW       \$ 60:00       \$ 66:00       \$ 66:00         31:34:24:34:0022       22932 NAVAJO ST NW       \$ 60:00       \$ 66:00       \$ 66:00         31:34:24:34:0022       22932 NAVAJO ST NW       \$ 60:00       \$ 60:00       \$ 66:00         31:34:24:34:0022       22990 NAVAJO ST NW       \$ 60:00       \$ 60:00       \$ 66:00         31:34:24:34:0022       22990 NAVAJO ST NW       \$ 60:00       \$ 60:00       \$ 66:00         31:34:24:34:0023       22990 NAVAJO ST NW					
31-32-423-0007       22286 ONEIDA ST NW       \$       60.00       \$       66.00         31-32-423-0010       22251 ONEIDA ST NW       \$       60.00       \$       66.00         31-32-423-0011       23171 ONEIDA ST NW       \$       60.00       \$       66.00         31-32-423-0012       4464 022ND AVE NW       \$       60.00       \$       66.00         31-32-423-0005       23006 NAVAJO ST NW       \$       60.00       \$       66.00       \$       66.00       \$       66.00       \$       66.00       \$       66.00       \$       66.00       \$       66.00       \$       66.00       \$       66.00       \$       66.00       \$       66.00       \$       66.00       \$       66.00       \$       66.00       \$       66.00       \$       66.00       \$       66.00       \$       66.00       \$       66.00       \$       66.00       \$       66.00       \$       66.00       \$       66.00       \$       66.00       \$       66.00       \$       66.00       \$       66.00       \$       66.00       \$       66.00       \$       66.00       \$       66.00       \$       66.00       \$       66.00       \$       66.00 </td <td></td> <td></td> <td></td> <td></td> <td></td>					
31:32:42:32:008       4724 23:3RD CT NW       \$ 60:00       \$ 60:00       \$ 66:00         31:32:42:32:001       2231 (1 ONEIDA ST NW       \$ 60:00       \$ 60:00       \$ 66:00         31:32:42:32:0011       22171 (ONEIDA ST NW       \$ 60:00       \$ 66:00       \$ 66:00         31:32:42:32:005       23008 NAVAJO ST NW       \$ 60:00       \$ 66:00       \$ 66:00         31:32:42:34:005       23008 NAVAJO ST NW       \$ 60:00       \$ 66:00       \$ 66:00         31:32:42:34:007       23021 RAVKAJO ST NW       \$ 60:00       \$ 66:00       \$ 66:00         31:32:42:34:007       23291 RAVKAJO ST NW       \$ 60:00       \$ 66:00       \$ 66:00         31:32:42:34:0023       22932 NAVAJO ST NW       \$ 60:00       \$ 66:00       \$ 66:00         31:32:42:34:0021       22980 NAVAJO ST NW       \$ 60:00       \$ 66:00       \$ 66:00         31:32:42:34:0021       22980 NAVAJO ST NW       \$ 60:00       \$ 66:00       \$ 66:00         31:32:42:34:0021       22980 NAVAJO ST NW       \$ 60:00       \$ 66:00       \$ 66:00         31:32:42:34:0021       22980 NAVAJO ST NW       \$ 60:00       \$ 66:00       \$ 66:00         31:32:42:34:0021       200:01 NVAJO ST NW       \$ 60:00       \$ 66:00       \$ 66:00       \$ 66:00	31-34-24-32-0007				
31:32:42:32:0010       232:51 ONEIDA ST NW       \$ 60:00       \$ 66:00         31:32:42:32:0012       23:00E NAVALO ST NW       \$ 60:00       \$ 66:00       \$ 66:00         31:32:42:32:0012       23:00E NAVALO ST NW       \$ 60:00       \$ 66:00       \$ 66:00         31:32:42:43:0005       23:00E NAVALO ST NW       \$ 60:00       \$ 66:00       \$ 66:00         31:32:42:43:0007       23:01E NOW ST NW       \$ 60:00       \$ 66:00       \$ 66:00         31:32:42:43:0017       24:44:22TH LN NW       \$ 60:00       \$ 66:00       \$ 66:00         31:32:42:43:0017       24:44:22TH LN NW       \$ 60:00       \$ 66:00       \$ 66:00         31:32:42:43:0022       22932 NAVAJO ST NW       \$ 60:00       \$ 66:00       \$ 66:00         31:32:42:43:0022       22932 NAVAJO ST NW       \$ 60:00       \$ 66:00       \$ 66:00         31:32:42:43:0023       23:03 NAVAJO ST NW       \$ 60:00       \$ 66:00       \$ 66:00         31:32:42:43:0030       23:03 NAVAJO ST NW       \$ 60:00       \$ 66:00       \$ 66:00         31:32:42:43:0030       23:03 NAVAJO ST NW       \$ 60:00       \$ 66:00       \$ 66:00       \$ 66:00         31:32:42:44:0035       23:03 NAVAJO ST NW       \$ 60:00       \$ 66:00       \$ 66:00       \$ 66:00       \$ 66:00 <td></td> <td></td> <td></td> <td></td> <td></td>					
31:32:423:0011       23171 ONEIDA ST NW       \$ 60.00       \$ 66.00       \$ 66.00         31:32:42:32:0012       6400 S 1000       \$ 60.00       \$ 66.00       \$ 66.00         31:34:24:33:0005       2300B NAVAJO ST NW       \$ 60.00       \$ 66.00       \$ 66.00         31:34:24:34:0007       23021 KIOWA ST NW       \$ 60.00       \$ 66.00       \$ 66.00         31:34:24:34:0017       22961 NW KIOWA STREET GOV       \$ 60.00       \$ 66.00       \$ 66.00         31:34:24:34:0017       22982 NAVAJO ST NW       \$ 60.00       \$ 66.00       \$ 66.00         31:34:24:34:0021       22982 NAVAJO ST NW       \$ 60.00       \$ 66.00       \$ 66.00         31:34:24:34:0022       22980 NAVAJO ST NW       \$ 60.00       \$ 66.00       \$ 66.00         31:34:24:34:0022       22980 NAVAJO ST NW       \$ 60.00       \$ 66.00       \$ 66.00         31:34:24:34:0023       22980 NAVAJO ST NW       \$ 60.00       \$ 66.00       \$ 66.00         31:34:24:34:0031       23030 NAVAJO ST NW       \$ 60.00       \$ 66.00       \$ 66.00       \$ 66.00         31:34:24:34:0031       23050 NAVAJO ST NW       \$ 60.00       \$ 66.00       \$ 66.00       \$ 66.00       \$ 66.00       \$ 66.00       \$ 66.00       \$ 66.00       \$ 66.00       \$ 66.00       \$ 66.	31-34-24-32-0010				
31:32:423-00012       4640.232ND.AVE.NW       \$ 60.00       \$ 66.00       \$ 66.00         31:34:243-0005       23041 KIOWA ST NW       \$ 60.00       \$ 66.00       \$ 66.00         31:34:243-0005       23041 KIOWA ST NW       \$ 60.00       \$ 66.00       \$ 66.00         31:34:243-0011       22061 KIOWA ST NW       \$ 60.00       \$ 66.00       \$ 66.00         31:34:24:34-0011       2266 NW KIOWA ST REET GOV       \$ 60.00       \$ 66.00       \$ 66.00         31:34:24:34-0012       22932 NAVAJO ST NW       \$ 60.00       \$ 66.00       \$ 66.00         31:34:24:34-0024       22944 NAVAJO ST NW       \$ 60.00       \$ 66.00       \$ 66.00         31:34:24:34-0028       22922 NAVAJO ST NW       \$ 60.00       \$ 66.00       \$ 66.00         31:34:24:34-0028       22922 NAVAJO ST NW       \$ 60.00       \$ 66.00       \$ 66.00         31:34:24:34-0028       2303 NAVAJO ST NW       \$ 60.00       \$ 66.00       \$ 66.00         31:34:24:34-0031       2303 NAVAJO ST NW       \$ 60.00       \$ 66.00       \$ 66.00       \$ 66.00         31:34:24:34-0032       23030 NAVAJO ST NW       \$ 60.00       \$ 66.00       \$ 66.00       \$ 66.00       \$ 66.00       \$ 66.00       \$ 66.00       \$ 66.00       \$ 66.00       \$ 66.00       \$ 66.00<	31-34-24-32-0011	23171 ONEIDA ST NW			
31:32:23:30005       23006 NAVAJO ST NW       \$ 60.00       \$ 66.00       \$ 66.00         31:32:23:30005       23021 KIOWA ST NW       \$ 60.00       \$ 66.00       \$ 66.00         31:32:23:30005       23021 KIOWA ST NW       \$ 60.00       \$ 66.00       \$ 66.00         31:32:24:34:0017       23021 KIOWA ST REET GOV       \$ 60.00       \$ 66.00       \$ 66.00         31:32:24:34:0017       2444 223TH LN NW       \$ 60.00       \$ 66.00       \$ 66.00         31:32:24:34:0021       22932 NAVAJO ST NW       \$ 60.00       \$ 66.00       \$ 66.00         31:32:24:34:0022       22982 NAVAJO ST NW       \$ 60.00       \$ 66.00       \$ 66.00         31:34:24:34:0022       22982 NAVAJO ST NW       \$ 60.00       \$ 66.00       \$ 66.00         31:34:24:34:0032       23030 NAVAJO ST NW       \$ 60.00       \$ 66.00       \$ 66.00         31:34:24:34:0032       23030 NAVAJO ST NW       \$ 60.00       \$ 66.00       \$ 66.00         31:34:24:34:0032       23030 NAVAJO ST NW       \$ 60.00       \$ 66.00       \$ 66.00       \$ 66.00         31:34:24:34:0032       23030 NAVAJO ST NW       \$ 60.00       \$ 66.00       \$ 66.00       \$ 66.00       \$ 66.00       \$ 66.00       \$ 66.00       \$ 66.00       \$ 66.00       \$ 66.00       \$ 66.00	31-34-24-32-0012	4640 232ND AVE NW	\$ 60.00		
31:34:24:34:0005       23041 KIOWA ST NW       \$       60.00       \$       66.00         31:34:24:34:0017       22969 NW KIOWA STREET GOV       \$       60.00       \$       66.00         31:34:24:34:0017       4444 229TH LN NW       \$       60.00       \$       66.00         31:34:24:34:0017       4444 229TH LN NW       \$       60.00       \$       66.00         31:34:24:34:0024       22934 NAXAJO ST NW       \$       60.00       \$       66.00         31:34:24:34:0027       22980 NAXAJO ST NW       \$       60.00       \$       66.00         31:34:24:34:0028       22992 NAXAJO ST NW       \$       60.00       \$       66.00         31:34:24:34:0029       UNAXJO ST NW       \$       60.00       \$       66.00         31:34:24:34:0031       23030 NAVAJO ST NW       \$       60.00       \$       66.00         31:34:24:34:0032       23030 NAVAJO ST NW       \$       60.00       \$       66.00         31:34:24:34:0031       23030 NAVAJO ST NW       \$       60.00       \$       66.00         31:34:24:34:0036       2301H LN NW       \$       60.00       \$       66.00         31:34:24:34:0056       2301H LN NW       \$       60.00       <	31-34-24-33-0005	23008 NAVAJO ST NW	\$ 60.00		
31:34:24:34:0007       23021 KIOWA ST NW       \$ 60.00       \$ 6.00       \$ 66.00         31:34:24:34:0011       22699 NW KIOWA STREET GOV       \$ 60.00       \$ 6.00       \$ 66.00         31:34:24:34:0023       22932 NAVAJO ST NW       \$ 60.00       \$ 6.00       \$ 66.00         31:34:24:34:0024       22944 NAVAJO ST NW       \$ 60.00       \$ 6.00       \$ 66.00         31:34:24:34:0027       22980 NAVAJO ST NW       \$ 60.00       \$ 6.00       \$ 66.00         31:34:24:34:0028       22992 NAVAJO ST NW       \$ 60.00       \$ 6.00       \$ 66.00         31:34:24:34:0028       22991 NAVAJO ST NW       \$ 60.00       \$ 6.00       \$ 66.00         31:34:24:34:0031       23030 NAVAJO ST NW       \$ 60.00       \$ 6.00       \$ 66.00         31:34:24:34:0031       23030 NAVAJO ST NW       \$ 60.00       \$ 6.00       \$ 66.00         31:34:24:34:0036       23058 NAVAJO ST NW       \$ 60.00       \$ 6.00       \$ 6.00       \$ 6.00       \$ 6.00       \$ 6.00       \$ 6.00       \$ 6.00       \$ 6.00       \$ 6.00       \$ 6.00       \$ 6.00       \$ 6.00       \$ 6.00       \$ 6.00       \$ 6.00       \$ 6.00       \$ 6.00       \$ 6.00       \$ 6.00       \$ 6.00       \$ 6.00       \$ 6.00       \$ 6.00       \$ 6.00       \$ 6.00	31-34-24-34-0005	23041 KIOWA ST NW	\$ 60.00	\$ 6.00	
31:34:24:34:0017       4444 223TH LN NW       \$ 60.00       \$ 6.00       \$ 66.00         31:34:24:34:0023       2232 NAVAJO ST NW       \$ 60.00       \$ 6.00       \$ 66.00         31:34:24:34:0024       22940 NAVAJO ST NW       \$ 60.00       \$ 6.00       \$ 66.00         31:34:24:34:0027       22980 NAVAJO ST NW       \$ 60.00       \$ 6.00       \$ 66.00         31:34:24:34:0028       22929 NAVAJO ST NW       \$ 60.00       \$ 6.00       \$ 66.00         31:34:24:34:0030       23030 NAVAJO ST NW       \$ 60.00       \$ 6.00       \$ 66.00         31:34:24:34:0030       23030 NAVAJO ST NW       \$ 60.00       \$ 6.00       \$ 66.00         31:34:24:34:0031       23034 NAVAJO ST NW       \$ 60.00       \$ 6.00       \$ 66.00         31:34:24:34:0036       23032 NAVAJO ST NW       \$ 60.00       \$ 6.00       \$ 66.00         31:34:24:34:0041       22978 NW MAKAH ST NW       \$ 60.00       \$ 6.00       \$ 66.00         31:34:24:34:0041       22978 NW MAKAH ST REET GOV       \$ 60.00       \$ 6.00       \$ 66.00         31:34:24:34:0056       23091 NW NAVAJO ST NW       \$ 60.00       \$ 6.00       \$ 66.00       \$ 66.00         31:34:24:34:0066       4511 230TH LN NW       \$ 60.00       \$ 6.00       \$ 66.00       \$ 66.00	31-34-24-34-0007	23021 KIOWA ST NW	\$ 60.00	\$ 6.00	
31:34:24:34:0017       4444 223TH LN NW       \$ 60.00       \$ 6.00       \$ 66.00         31:34:24:34:0023       2232 NAVAJO ST NW       \$ 60.00       \$ 6.00       \$ 66.00         31:34:24:34:0024       22940 NAVAJO ST NW       \$ 60.00       \$ 6.00       \$ 66.00         31:34:24:34:0027       22980 NAVAJO ST NW       \$ 60.00       \$ 6.00       \$ 66.00         31:34:24:34:0028       22929 NAVAJO ST NW       \$ 60.00       \$ 6.00       \$ 66.00         31:34:24:34:0030       23030 NAVAJO ST NW       \$ 60.00       \$ 6.00       \$ 66.00         31:34:24:34:0030       23030 NAVAJO ST NW       \$ 60.00       \$ 6.00       \$ 66.00         31:34:24:34:0031       23034 NAVAJO ST NW       \$ 60.00       \$ 6.00       \$ 66.00         31:34:24:34:0036       23032 NAVAJO ST NW       \$ 60.00       \$ 6.00       \$ 66.00         31:34:24:34:0041       22978 NW MAKAH ST NW       \$ 60.00       \$ 6.00       \$ 66.00         31:34:24:34:0041       22978 NW MAKAH ST REET GOV       \$ 60.00       \$ 6.00       \$ 66.00         31:34:24:34:0056       23091 NW NAVAJO ST NW       \$ 60.00       \$ 6.00       \$ 66.00       \$ 66.00         31:34:24:34:0066       4511 230TH LN NW       \$ 60.00       \$ 6.00       \$ 66.00       \$ 66.00	31-34-24-34-0011	22969 NW KIOWA STREET GOV	\$ 60.00	\$ 6.00	\$ 66.00
31:34:24:34:0027       22940 NAVAJO ST NW       \$ 60.00       \$ 6.00       \$ 66.00         31:34:24:34:0027       22980 NAVAJO ST NW       \$ 60.00       \$ 6.00       \$ 66.00         31:34:24:34:0028       22992 NAVAJO ST NW       \$ 60.00       \$ 6.00       \$ 66.00         31:34:24:34:0030       23030 NAVAJO ST NW       \$ 60.00       \$ 6.00       \$ 66.00         31:34:24:34:0030       23030 NAVAJO ST NW       \$ 60.00       \$ 6.00       \$ 66.00         31:34:24:34:0031       23034 NAVAJO ST NW       \$ 60.00       \$ 6.00       \$ 66.00         31:34:24:34:0036       4531 229TH LIN NW       \$ 60.00       \$ 6.00       \$ 66.00         31:34:24:34:0041       22966 MAKAH ST NW       \$ 60.00       \$ 6.00       \$ 66.00         31:34:24:34:0041       22978 NW MAKAH STREET GOV       \$ 60.00       \$ 6.00       \$ 66.00         31:34:24:34:0052       23081 NW NAVAJO STREET GOV       \$ 60.00       \$ 6.00       \$ 66.00         31:34:24:34:0062       4517 NW 230TH LANE       \$ 60.00       \$ 6.00       \$ 66.00         31:34:24:34:0062       4511 230TH LN W       \$ 60.00       \$ 6.00       \$ 66.00         31:34:24:34:0064       4505 230TH LI NW       \$ 60.00       \$ 6.00       \$ 66.00         31:34:24:34:0066 </td <td>31-34-24-34-0017</td> <td>4444 229TH LN NW</td> <td>\$ 60.00</td> <td>\$ 6.00</td> <td>\$ 66.00</td>	31-34-24-34-0017	4444 229TH LN NW	\$ 60.00	\$ 6.00	\$ 66.00
31:34:24:34:0027       22980 NAVAJO ST NW       \$ 60.00       \$ 6.00       \$ 66.00         31:34:24:34:0028       22992 NAVAJO ST NW       \$ 60.00       \$ 6.00       \$ 66.00         31:34:24:34:0030       23030 NAVAJO ST NW       \$ 60.00       \$ 6.00       \$ 66.00         31:34:24:34:0031       23033 NAVAJO ST NW       \$ 60.00       \$ 6.00       \$ 66.00         31:34:24:34:0031       23034 NAVAJO ST NW       \$ 60.00       \$ 6.00       \$ 66.00         31:34:24:34:0036       4531 229TH LN NW       \$ 60.00       \$ 6.00       \$ 66.00         31:34:24:34:0036       4531 229TH LN NW       \$ 60.00       \$ 6.00       \$ 66.00         31:34:24:34:0041       22966 MAKAH ST RUM       \$ 60.00       \$ 6.00       \$ 66.00         31:34:24:34:0043       23061 NW NAVAJO STREET GOV       \$ 60.00       \$ 6.00       \$ 66.00         31:34:24:34:0061       23081 NW NAVAJO ST RUM       \$ 60.00       \$ 6.00       \$ 66.00         31:34:24:34:0061       23081 NW NAVAJO ST RUM       \$ 60.00       \$ 6.00       \$ 66.00         31:34:24:34:0062       23081 NW NAVAJO ST RUM       \$ 60.00       \$ 6.00       \$ 66.00         31:34:24:34:0064       4505 230TH LN NW       \$ 60.00       \$ 6.00       \$ 66.00         31:34:24:34:	31-34-24-34-0023	22932 NAVAJO ST NW	\$ 60.00	\$ 6.00	\$ 66.00
31:34:24:34:0028       22992 NAVAJO ST NW       \$ 60:00       \$ 60:00       \$ 66:00         31:34:24:34:0030       23030 NAVAJO ST NW       \$ 60:00       \$ 66:00       \$ 66:00         31:34:24:34:0031       23030 NAVAJO ST NW       \$ 60:00       \$ 66:00       \$ 66:00         31:34:24:34:0035       23036 NAVAJO ST NW       \$ 60:00       \$ 66:00       \$ 66:00         31:34:24:34:0035       23036 NAVAJO ST NW       \$ 60:00       \$ 66:00       \$ 66:00         31:34:24:34:0036       4531 229TH LN NW       \$ 60:00       \$ 66:00       \$ 66:00         31:34:24:34:0041       22978 NW MAKAH STREET GOV       \$ 60:00       \$ 66:00       \$ 66:00         31:34:24:34:0056       23091 NW NAVAJO STREET GOV       \$ 60:00       \$ 66:00       \$ 66:00         31:34:24:34:0056       23099 NW NAVAJO STREET GOV       \$ 60:00       \$ 66:00       \$ 66:00         31:34:24:34:0056       23099 NW NAVAJO STRW       \$ 60:00       \$ 66:00       \$ 66:00         31:34:24:34:0064       4511 230TH LN RGOV       \$ 60:00       \$ 66:00       \$ 66:00         31:34:24:34:0064       4511 230TH LN NW       \$ 60:00       \$ 66:00       \$ 66:00         31:34:24:34:0064       4512 230TH LN NW       \$ 60:00       \$ 66:00       \$ 66:00       \$ 66:00	31-34-24-34-0024	22944 NAVAJO ST NW	\$ 60.00	\$ 6.00	\$ 66.00
31:34:24:34:0029       UNASSIGNED SITUS GOV       \$ 60:00       \$ 6:00       \$ 6:60.00         31:34:24:34:0031       23030 NAVAJO ST NW       \$ 60:00       \$ 6:00       \$ 6:60.00         31:34:24:34:0031       23034 NAVAJO ST NW       \$ 60:00       \$ 6:00       \$ 6:60.00         31:34:24:34:0036       23058 NAVAJO ST NW       \$ 60:00       \$ 6:00       \$ 6:60.01         31:34:24:34:0040       22966 MAKAH ST NW       \$ 60:00       \$ 6:00       \$ 6:60.01         31:34:24:34:0041       22978 NW MAKAH STREET GOV       \$ 60:00       \$ 6:00       \$ 6:60.01         31:34:24:34:0041       22978 NW MAKAH STREET GOV       \$ 60:00       \$ 6:00       \$ 6:60.01         31:34:24:34:0051       23081 NW NAVAJO STREET GOV       \$ 60:00       \$ 6:00       \$ 6:60.01         31:34:24:34:0061       2309 NVAJO ST NW       \$ 60:00       \$ 6:00       \$ 6:60.01         31:34:24:34:0062       4517 NW 230TH LANE GOV       \$ 60:00       \$ 6:00       \$ 6:60.01         31:34:24:34:0062       4517 NW 230TH LANE GOV       \$ 60:00       \$ 6:00       \$ 6:60.01         31:34:24:34:0064       4505 230TH LIN NW       \$ 60:00       \$ 6:00       \$ 6:60.01         31:34:24:34:0066       4481 230TH LIN NW       \$ 60:00       \$ 6:00       \$ 6:60.01	31-34-24-34-0027	22980 NAVAJO ST NW	\$ 60.00	\$ 6.00	\$ 66.00
31:34:24:34-0031       23030 NAVAJO ST NW       \$ 60.00       \$ 6.00       \$ 66.00         31:34:24:34-0031       23034 NAVAJO ST NW       \$ 60.00       \$ 6.00       \$ 66.00         31:34:24:34-0035       23058 NAVAJO ST NW       \$ 60.00       \$ 6.00       \$ 66.00         31:34:24:34-0036       4531 229TH LN NW       \$ 60.00       \$ 6.00       \$ 66.00         31:34:24:34-0040       22966 MAKAH ST NW       \$ 60.00       \$ 6.00       \$ 66.00         31:34:24:34-0041       22978 NW MAKAH STREET GOV       \$ 60.00       \$ 6.00       \$ 66.00         31:34:24:34-0050       23081 NW NAVAJO STREET GOV       \$ 60.00       \$ 6.00       \$ 66.00         31:34:24:34-0050       23091 NW NAVAJO STREET GOV       \$ 60.00       \$ 6.00       \$ 66.00         31:34:24:34-0061       22939 NAVAJO ST NW       \$ 60.00       \$ 6.00       \$ 66.00         31:34:24:34-0062       4511 20TH LN NW       \$ 60.00       \$ 6.00       \$ 66.00         31:34:24:34-0064       4505 230TH LN NW       \$ 60.00       \$ 6.00       \$ 66.00         31:34:24:34-0064       4505 230TH LN NW       \$ 60.00       \$ 6.00       \$ 66.00         31:34:24:34-0064       4481 230TH LN NW       \$ 60.00       \$ 6.00       \$ 66.00         31:34:24:34-006	31-34-24-34-0028	22992 NAVAJO ST NW	\$ 60.00	\$ 6.00	\$ 66.00
31:34:24:34-0031       23030 NAVAJO ST NW       \$ 60.00       \$ 6.00       \$ 66.00         31:34:24:34-0031       23034 NAVAJO ST NW       \$ 60.00       \$ 6.00       \$ 66.00         31:34:24:34-0035       23058 NAVAJO ST NW       \$ 60.00       \$ 6.00       \$ 66.00         31:34:24:34-0036       4531 229TH LN NW       \$ 60.00       \$ 6.00       \$ 66.00         31:34:24:34-0040       22966 MAKAH ST NW       \$ 60.00       \$ 6.00       \$ 66.00         31:34:24:34-0041       22978 NW MAKAH STREET GOV       \$ 60.00       \$ 6.00       \$ 66.00         31:34:24:34-0050       23081 NW NAVAJO STREET GOV       \$ 60.00       \$ 6.00       \$ 66.00         31:34:24:34-0050       23091 NW NAVAJO STREET GOV       \$ 60.00       \$ 6.00       \$ 66.00         31:34:24:34-0061       22939 NAVAJO ST NW       \$ 60.00       \$ 6.00       \$ 66.00         31:34:24:34-0062       4511 20TH LN NW       \$ 60.00       \$ 6.00       \$ 66.00         31:34:24:34-0064       4505 230TH LN NW       \$ 60.00       \$ 6.00       \$ 66.00         31:34:24:34-0064       4505 230TH LN NW       \$ 60.00       \$ 6.00       \$ 66.00         31:34:24:34-0064       4481 230TH LN NW       \$ 60.00       \$ 6.00       \$ 66.00         31:34:24:34-006	31-34-24-34-0029				
31:34:24:34:0035       23034 NAVAJO ST NW       \$ 60.00       \$ 6.00       \$ 66.00         31:34:24:34:0036       4531 229TH LN NW       \$ 60.00       \$ 6.00       \$ 66.00         31:34:24:34:0036       4531 229TH LN NW       \$ 60.00       \$ 6.00       \$ 66.00         31:34:24:34:0041       22966 MAKAH ST NW       \$ 60.00       \$ 6.00       \$ 66.00         31:34:24:34:0041       22978 NW MAKAH ST REET GOV       \$ 60.00       \$ 6.00       \$ 66.00         31:34:24:34:0056       23081 NW NAVAJO STREET GOV       \$ 60.00       \$ 6.00       \$ 66.00         31:34:24:34:0056       2309 NW NAVAJO STREET GOV       \$ 60.00       \$ 6.00       \$ 66.00         31:34:24:34:0056       2309 NW NAVAJO STREET GOV       \$ 60.00       \$ 6.00       \$ 66.00         31:34:24:34:0056       2309 NW NAVAJO STREET GOV       \$ 60.00       \$ 6.00       \$ 66.00         31:34:24:34:0056       44517 NW 230TH LAN E GOV       \$ 60.00       \$ 6.00       \$ 66.00         31:34:24:34:0064       4505 230TH LN NW       \$ 60.00       \$ 6.00       \$ 66.00         31:34:24:34:0064       4505 230TH LN NW       \$ 60.00       \$ 6.00       \$ 66.00         31:34:24:34:0067       4473 230TH LN NW       \$ 60.00       \$ 6.00       \$ 66.00	31-34-24-34-0030	23030 NAVAJO ST NW	\$ 60.00	\$ 6.00	\$ 66.00
31:34:24:34:0036       23058 NAVAJO ST NW       \$ 60.00       \$ 6.00       \$ 66.00         31:34:24:34:0040       22966 MAKAH ST NW       \$ 60.00       \$ 6.00       \$ 66.00         31:34:24:34:0040       22978 NW MAKAH STREET GOV       \$ 60.00       \$ 6.00       \$ 66.00         31:34:24:34:0041       22978 NW MAKAH STREET GOV       \$ 60.00       \$ 6.00       \$ 66.00         31:34:24:34:0050       23081 NW NAVAJO STREET GOV       \$ 60.00       \$ 6.00       \$ 66.00         31:34:24:34:0050       230981 NW NAVAJO STREET GOV       \$ 60.00       \$ 6.00       \$ 66.00         31:34:24:34:0051       23098 NW NAVAJO STREET GOV       \$ 60.00       \$ 6.00       \$ 66.00         31:34:24:34:0061       22939 NAVAJO STNW       \$ 60.00       \$ 6.00       \$ 66.00         31:34:24:34:0061       22939 NAVAJO STNW       \$ 60.00       \$ 6.00       \$ 66.00         31:34:24:34:0064       4505 230TH LN NW       \$ 60.00       \$ 6.00       \$ 66.00         31:34:24:34:0064       4505 230TH LN NW       \$ 60.00       \$ 6.00       \$ 66.00         31:34:24:34:0074       44505 231TH LN NW       \$ 60.00       \$ 6.00       \$ 66.00         31:34:24:34:0077       4473 230TH LN NW       \$ 60.00       \$ 6.00       \$ 66.00         <	31-34-24-34-0031				
31:34-24:34-0036       4531 229TH LN NW       \$ 60.00       \$ 6.00       \$ 66.00         31:34-24:34-0040       22966 MAKAH ST NW       \$ 60.00       \$ 6.00       \$ 66.00         31:34-24:34-0041       22978 NW MAKAH ST REET GOV       \$ 60.00       \$ 66.00       \$ 66.00         31:34-24:34-0050       23081 NW NAVAJO STREET GOV       \$ 60.00       \$ 66.00       \$ 66.00         31:34-24:34-0056       23009 NW NAVAJO STREET GOV       \$ 60.00       \$ 66.00       \$ 66.00         31:34-24:34-0056       23009 NW NAVAJO STREET GOV       \$ 60.00       \$ 66.00       \$ 66.00         31:34-24:34-0056       23009 NW NAVAJO STREET GOV       \$ 60.00       \$ 66.00       \$ 66.00         31:34-24:34-0062       4511 230TH LANE GOV       \$ 60.00       \$ 66.00       \$ 66.00         31:34-24:34-0066       4481 230TH LN NW       \$ 60.00       \$ 6.00       \$ 66.00         31:34-24:34-0067       4473 230TH LN NW       \$ 60.00       \$ 6.00       \$ 66.00         31:34-24:34-0067       4472 230TH LN NW       \$ 60.00       \$ 6.00       \$ 66.00         31:34-24:34-0067       4472 230TH LN NW       \$ 60.00       \$ 6.00       \$ 66.00         31:34-24:34-0074       4452 231ST AVE NW       \$ 60.00       \$ 6.00       \$ 66.00	31-34-24-34-0035	23058 NAVAJO ST NW	\$ 60.00	\$ 6.00	\$ 66.00
31-34-24-34-0041       22978 NW MAKAH STREET GOV       \$ 60.00       \$ 6.00       \$ 66.00         31-34-24-34-0050       23081 NW NAVAJO STREET GOV       \$ 60.00       \$ 6.00       \$ 66.00         31-34-24-34-0056       23091 NW NAVAJO STREET GOV       \$ 60.00       \$ 6.00       \$ 66.00         31-34-24-34-0056       23099 NW NAVAJO STREET GOV       \$ 60.00       \$ 6.00       \$ 66.00         31-34-24-34-0061       22939 NAVAJO STREET GOV       \$ 60.00       \$ 6.00       \$ 66.00         31-34-24-34-0062       4517 NW 207H LANE GOV       \$ 60.00       \$ 6.00       \$ 66.00         31-34-24-34-0063       4511 230TH LN NW       \$ 60.00       \$ 6.00       \$ 66.00         31-34-24-34-0064       4505 230TH LN NW       \$ 60.00       \$ 6.00       \$ 66.00         31-34-24-34-0067       4473 230TH LN NW       \$ 60.00       \$ 6.00       \$ 66.00         31-34-24-34-0067       4475 231ST CT NW       \$ 60.00       \$ 6.00       \$ 66.00         31-34-24-34-0073       4452 231ST AVE NW       \$ 60.00       \$ 6.00       \$ 66.00         31-34-24-34-0074       4452 231ST AVE NW       \$ 60.00       \$ 6.00       \$ 66.00         31-34-24-34-0075       4464 231ST AVE NW       \$ 60.00       \$ 6.00       \$ 66.00 <t< td=""><td>31-34-24-34-0036</td><td>4531 229TH LN NW</td><td>\$ 60.00</td><td>\$ 6.00</td><td></td></t<>	31-34-24-34-0036	4531 229TH LN NW	\$ 60.00	\$ 6.00	
31-34-24-34-0041       22978 NW MAKAH STREET GOV       \$ 60.00       \$ 6.00       \$ 66.00         31-34-24-34-0050       23081 NW NAVAJO STREET GOV       \$ 60.00       \$ 6.00       \$ 66.00         31-34-24-34-0056       23091 NW NAVAJO STREET GOV       \$ 60.00       \$ 6.00       \$ 66.00         31-34-24-34-0056       23099 NW NAVAJO STREET GOV       \$ 60.00       \$ 6.00       \$ 66.00         31-34-24-34-0061       22939 NAVAJO STREET GOV       \$ 60.00       \$ 6.00       \$ 66.00         31-34-24-34-0062       4517 NW 207H LANE GOV       \$ 60.00       \$ 6.00       \$ 66.00         31-34-24-34-0063       4511 230TH LN NW       \$ 60.00       \$ 6.00       \$ 66.00         31-34-24-34-0064       4505 230TH LN NW       \$ 60.00       \$ 6.00       \$ 66.00         31-34-24-34-0067       4473 230TH LN NW       \$ 60.00       \$ 6.00       \$ 66.00         31-34-24-34-0067       4475 231ST CT NW       \$ 60.00       \$ 6.00       \$ 66.00         31-34-24-34-0073       4452 231ST AVE NW       \$ 60.00       \$ 6.00       \$ 66.00         31-34-24-34-0074       4452 231ST AVE NW       \$ 60.00       \$ 6.00       \$ 66.00         31-34-24-34-0075       4464 231ST AVE NW       \$ 60.00       \$ 6.00       \$ 66.00 <t< td=""><td>31-34-24-34-0040</td><td>22966 MAKAH ST NW</td><td>\$ 60.00</td><td>\$ 6.00</td><td>\$ 66.00</td></t<>	31-34-24-34-0040	22966 MAKAH ST NW	\$ 60.00	\$ 6.00	\$ 66.00
31-34-24-34-0050       23081 NW NAVAJO STREET GOV       \$       60.00       \$       60.00       \$       66.00         31-34-24-34-0061       22039 NW NAVAJO STREET GOV       \$       60.00       \$       66.00       \$       66.00         31-34-24-34-0061       22939 NAVAJO ST NW       \$       60.00       \$       60.00       \$       66.00         31-34-24-34-0061       4517 NW 230TH LANE GOV       \$       60.00       \$       60.00       \$       66.00         31-34-24-34-0064       4505 230TH LN NW       \$       60.00       \$       66.00       \$       66.00         31-34-24-34-0066       4451 230TH LN NW       \$       60.00       \$       66.00       \$       66.00       \$       66.00       \$       66.00       \$       66.00       \$       66.00       \$       66.00       \$       66.00       \$       66.00       \$       66.00       \$       66.00       \$       66.00       \$       66.00       \$       66.00       \$       66.00       \$       66.00       \$       66.00       \$       66.00       \$       66.00       \$       66.00       \$       66.00       \$       66.00       \$       66.00       \$       66.00 <td>31-34-24-34-0041</td> <td>22978 NW MAKAH STREET GOV</td> <td>\$ 60.00</td> <td>\$ 6.00</td> <td></td>	31-34-24-34-0041	22978 NW MAKAH STREET GOV	\$ 60.00	\$ 6.00	
31-34-24-34-0050       23081 NW NAVAJO STREET GOV       \$       60.00       \$       60.00       \$       66.00         31-34-24-34-0061       22039 NW NAVAJO STREET GOV       \$       60.00       \$       66.00       \$       66.00         31-34-24-34-0061       22939 NAVAJO ST NW       \$       60.00       \$       60.00       \$       66.00         31-34-24-34-0061       4517 NW 230TH LANE GOV       \$       60.00       \$       60.00       \$       66.00         31-34-24-34-0064       4505 230TH LN NW       \$       60.00       \$       66.00       \$       66.00         31-34-24-34-0066       4451 230TH LN NW       \$       60.00       \$       66.00       \$       66.00       \$       66.00       \$       66.00       \$       66.00       \$       66.00       \$       66.00       \$       66.00       \$       66.00       \$       66.00       \$       66.00       \$       66.00       \$       66.00       \$       66.00       \$       66.00       \$       66.00       \$       66.00       \$       66.00       \$       66.00       \$       66.00       \$       66.00       \$       66.00       \$       66.00       \$       66.00 <td>31-34-24-34-0048</td> <td>4506 230TH LN NW</td> <td>\$ 60.00</td> <td></td> <td></td>	31-34-24-34-0048	4506 230TH LN NW	\$ 60.00		
31-34-24-34-0061       22939 NAVAJO ST NW       \$ 60.00       \$ 6.00       \$ 66.00         31-34-24-34-0062       4517 NW 230TH LANE GOV       \$ 60.00       \$ 6.00       \$ 66.00         31-34-24-34-0063       4511 230TH LN NW       \$ 60.00       \$ 60.00       \$ 66.00         31-34-24-34-0064       4505 230TH LN NW       \$ 60.00       \$ 60.00       \$ 66.00         31-34-24-34-0066       4481 230TH LN NW       \$ 60.00       \$ 60.00       \$ 66.00         31-34-24-34-0066       4481 230TH LN NW       \$ 60.00       \$ 60.00       \$ 66.00         31-34-24-34-0067       4473 230TH LN NW       \$ 60.00       \$ 60.00       \$ 66.00         31-34-24-34-0067       4473 230TH LN NW       \$ 60.00       \$ 60.00       \$ 66.00         31-34-24-34-0073       4452 231ST CT NW       \$ 60.00       \$ 60.00       \$ 66.00         31-34-24-34-0074       4452 231ST AVE NW       \$ 60.00       \$ 60.00       \$ 66.00         31-34-24-34-0077       4474 230TH LN NW       \$ 60.00       \$ 60.00       \$ 66.00         31-34-24-34-0078       4462 230TH LN NW       \$ 60.00       \$ 60.00       \$ 66.00         31-34-24-34-0078       4462 230TH LN NW       \$ 60.00       \$ 60.00       \$ 66.00         31-34-24-34-0084	31-34-24-34-0050	23081 NW NAVAJO STREET GOV	\$ 60.00	\$ 6.00	\$ 66.00
31-34-24-34-0062       4517 NW 230TH LANE GOV       \$ 60.00       \$ 6.00       \$ 66.00         31-34-24-34-0063       4511 230TH LN NW       \$ 60.00       \$ 60.00       \$ 66.00         31-34-24-34-0064       4505 230TH LN NW       \$ 60.00       \$ 60.00       \$ 66.00         31-34-24-34-0066       4481 230TH LN NW       \$ 60.00       \$ 60.00       \$ 66.00         31-34-24-34-0067       4473 230TH LN NW       \$ 60.00       \$ 60.00       \$ 66.00         31-34-24-34-0069       23040 KIOWA ST NW       \$ 60.00       \$ 60.00       \$ 66.00         31-34-24-34-0074       4452 231ST CT NW       \$ 60.00       \$ 60.00       \$ 66.00         31-34-24-34-0075       4464 231ST AVE NW       \$ 60.00       \$ 60.00       \$ 66.00         31-34-24-34-0077       4474 230TH LN NW       \$ 60.00       \$ 60.00       \$ 66.00         31-34-24-34-0078       4462 230TH LN NW       \$ 60.00       \$ 60.00       \$ 66.00         31-34-24-34-0078       4462 230TH LN NW       \$ 60.00       \$ 60.00       \$ 66.00         31-34-24-34-0084       22958 MAKAH ST NW       \$ 60.00       \$ 60.00       \$ 66.00         31-34-24-34-0086       4451 229TH LN NW       \$ 60.00       \$ 60.00       \$ 66.00         31-34-24-34-0086 <td< td=""><td>31-34-24-34-0056</td><td>23009 NW NAVAJO STREET GOV</td><td>\$ 60.00</td><td></td><td></td></td<>	31-34-24-34-0056	23009 NW NAVAJO STREET GOV	\$ 60.00		
31-34-24-34-0062       4517 NW 230TH LANE GOV       \$ 60.00       \$ 6.00       \$ 66.00         31-34-24-34-0063       4511 230TH LN NW       \$ 60.00       \$ 6.00       \$ 66.00         31-34-24-34-0064       4505 230TH LN NW       \$ 60.00       \$ 60.00       \$ 66.00         31-34-24-34-0066       4481 230TH LN NW       \$ 60.00       \$ 60.00       \$ 66.00         31-34-24-34-0067       4473 230TH LN NW       \$ 60.00       \$ 60.00       \$ 66.00         31-34-24-34-0069       23040 KIOWA ST NW       \$ 60.00       \$ 60.00       \$ 66.00         31-34-24-34-0074       4452 231ST CT NW       \$ 60.00       \$ 60.00       \$ 66.00         31-34-24-34-0075       4464 231ST AVE NW       \$ 60.00       \$ 60.00       \$ 66.00         31-34-24-34-0075       4464 231ST AVE NW       \$ 60.00       \$ 60.00       \$ 66.00         31-34-24-34-0076       4462 230TH LN NW       \$ 60.00       \$ 60.00       \$ 66.00         31-34-24-34-0078       4462 230TH LN NW       \$ 60.00       \$ 60.00       \$ 66.00         31-34-24-34-0084       22958 MAKAH ST NW       \$ 60.00       \$ 60.00       \$ 66.00         31-34-24-34-0086       4451 229TH LN NW       \$ 60.00       \$ 60.00       \$ 66.00         31-34-24-34-0086 <td< td=""><td>31-34-24-34-0061</td><td>22939 NAVAJO ST NW</td><td>\$ 60.00</td><td>\$ 6.00</td><td>\$ 66.00</td></td<>	31-34-24-34-0061	22939 NAVAJO ST NW	\$ 60.00	\$ 6.00	\$ 66.00
31-34-24-34-0064       4505 230TH LN NW       \$ 60.00       \$ 60.00       \$ 66.00         31-34-24-34-0066       4481 230TH LN NW       \$ 60.00       \$ 60.00       \$ 66.00         31-34-24-34-0067       4473 230TH LN NW       \$ 60.00       \$ 66.00       \$ 66.00         31-34-24-34-0067       4473 230TH LN NW       \$ 60.00       \$ 66.00       \$ 66.00         31-34-24-34-0067       4452 231ST CT NW       \$ 60.00       \$ 66.00       \$ 66.00         31-34-24-34-0073       4452 231ST CT NW       \$ 60.00       \$ 66.00       \$ 66.00         31-34-24-34-0074       4458 231ST AVE NW       \$ 60.00       \$ 66.00       \$ 66.00         31-34-24-34-0075       4464 231ST AVE NW       \$ 60.00       \$ 66.00       \$ 66.00         31-34-24-34-0078       4462 230TH LN NW       \$ 60.00       \$ 66.00       \$ 66.00         31-34-24-34-0078       4462 230TH LN NW       \$ 60.00       \$ 66.00       \$ 66.00         31-34-24-34-0078       4462 230TH LN NW       \$ 60.00       \$ 66.00       \$ 66.00         31-34-24-34-0084       22958 KIOWA ST NW       \$ 60.00       \$ 66.00       \$ 66.00         31-34-24-34-0086       4451 229TH LN NW       \$ 60.00       \$ 66.00       \$ 66.00         31-34-24-34-0089       2295	31-34-24-34-0062	4517 NW 230TH LANE GOV	\$ 60.00	\$ 6.00	
31-34-24-34-0066       4481 230TH LN NW       \$ 60.00       \$ 60.00       \$ 66.00         31-34-24-34-0067       4473 230TH LN NW       \$ 60.00       \$ 60.00       \$ 66.00         31-34-24-34-0069       23040 KIOWA ST NW       \$ 60.00       \$ 60.00       \$ 66.00         31-34-24-34-0073       4452 231ST CT NW       \$ 60.00       \$ 66.00       \$ 66.00         31-34-24-34-0074       4458 231ST AVE NW       \$ 60.00       \$ 60.00       \$ 66.00         31-34-24-34-0075       4464 231ST AVE NW       \$ 60.00       \$ 60.00       \$ 66.00         31-34-24-34-0077       4474 230TH LN NW       \$ 60.00       \$ 60.00       \$ 66.00         31-34-24-34-0078       4462 230TH LN NW       \$ 60.00       \$ 60.00       \$ 66.00         31-34-24-34-0084       22958 KIOWA ST NW       \$ 60.00       \$ 60.00       \$ 66.00         31-34-24-34-0084       22951 MAKAH ST NW       \$ 60.00       \$ 60.00       \$ 66.00         31-34-24-34-0088       22953 MAKAH ST NW       \$ 60.00       \$ 60.00       \$ 66.00         31-34-24-34-0089       22967 MAKAH ST NW       \$ 60.00       \$ 60.00       \$ 66.00         31-34-24-34-0089       22991 MAKAH ST NW       \$ 60.00       \$ 60.00       \$ 66.00         31-34-24-34-0096 <td< td=""><td>31-34-24-34-0063</td><td>4511 230TH LN NW</td><td>\$ 60.00</td><td>\$ 6.00</td><td>\$ 66.00</td></td<>	31-34-24-34-0063	4511 230TH LN NW	\$ 60.00	\$ 6.00	\$ 66.00
31-34-24-34-0067       4473 230TH LN NW       \$ 60.00       \$ 6.00       \$ 66.00         31-34-24-34-0069       23040 KIOWA ST NW       \$ 60.00       \$ 6.00       \$ 66.00         31-34-24-34-0073       4452 231ST CT NW       \$ 60.00       \$ 6.00       \$ 66.00         31-34-24-34-0074       4452 231ST AVE NW       \$ 60.00       \$ 6.00       \$ 66.00         31-34-24-34-0075       4464 231ST AVE NW       \$ 60.00       \$ 6.00       \$ 66.00         31-34-24-34-0077       4474 230TH LN NW       \$ 60.00       \$ 6.00       \$ 66.00         31-34-24-34-0078       4462 230TH LN NW       \$ 60.00       \$ 6.00       \$ 66.00         31-34-24-34-0078       4462 230TH LN NW       \$ 60.00       \$ 6.00       \$ 66.00         31-34-24-34-0084       22958 KIOWA ST NW       \$ 60.00       \$ 6.00       \$ 66.00         31-34-24-34-0084       22957 MAKAH ST NW       \$ 60.00       \$ 6.00       \$ 66.00         31-34-24-34-0088       22957 MAKAH ST NW       \$ 60.00       \$ 6.00       \$ 66.00         31-34-24-34-0089       22967 MAKAH ST NW       \$ 60.00       \$ 6.00       \$ 66.00         31-34-24-34-0094       4421 231ST AVE NW       \$ 60.00       \$ 6.00       \$ 66.00         31-34-24-34-0096       4447 231ST A	31-34-24-34-0064	4505 230TH LN NW	\$ 60.00	\$ 6.00	\$ 66.00
31-34-24-34-0069       23040 KIOWA ST NW       \$ 60.00       \$ 6.00       \$ 66.00         31-34-24-34-0073       4452 231ST CT NW       \$ 60.00       \$ 6.00       \$ 66.00         31-34-24-34-0074       4458 231ST AVE NW       \$ 60.00       \$ 60.00       \$ 66.00         31-34-24-34-0075       4464 231ST AVE NW       \$ 60.00       \$ 60.00       \$ 66.00         31-34-24-34-0077       4474 230TH LN NW       \$ 60.00       \$ 60.00       \$ 66.00         31-34-24-34-0078       4462 230TH LN NW       \$ 60.00       \$ 6.00       \$ 66.00         31-34-24-34-0084       22958 KIOWA ST NW       \$ 60.00       \$ 6.00       \$ 66.00         31-34-24-34-0084       22958 KIOWA ST NW       \$ 60.00       \$ 6.00       \$ 66.00         31-34-24-34-0084       22953 MAKAH ST NW       \$ 60.00       \$ 6.00       \$ 66.00         31-34-24-34-0088       22957 MAKAH ST NW       \$ 60.00       \$ 6.00       \$ 66.00         31-34-24-34-0089       22967 MAKAH ST NW       \$ 60.00       \$ 6.00       \$ 66.00         31-34-24-34-0091       22997 MAKAH ST NW       \$ 60.00       \$ 6.00       \$ 66.00         31-34-24-34-0094       4421 231ST AVE NW       \$ 60.00       \$ 6.00       \$ 66.00         31-34-24-34-0095       4433 23	31-34-24-34-0066	4481 230TH LN NW	\$ 60.00	\$ 6.00	\$ 66.00
31-34-24-34-0073       4452 231ST CT NW       \$ 60.00       \$ 6.00       \$ 66.00         31-34-24-34-0074       4458 231ST AVE NW       \$ 60.00       \$ 6.00       \$ 66.00         31-34-24-34-0075       4464 231ST AVE NW       \$ 60.00       \$ 6.00       \$ 66.00         31-34-24-34-0077       4474 230TH LN NW       \$ 60.00       \$ 6.00       \$ 66.00         31-34-24-34-0078       4462 230TH LN NW       \$ 60.00       \$ 6.00       \$ 66.00         31-34-24-34-0084       22958 KIOWA ST NW       \$ 60.00       \$ 6.00       \$ 66.00         31-34-24-34-0084       22958 KIOWA ST NW       \$ 60.00       \$ 6.00       \$ 66.00         31-34-24-34-0084       22958 MAKAH ST NW       \$ 60.00       \$ 6.00       \$ 66.00         31-34-24-34-0088       22957 MAKAH ST NW       \$ 60.00       \$ 6.00       \$ 66.00         31-34-24-34-0091       22991 MAKAH ST NW       \$ 60.00       \$ 6.00       \$ 66.00         31-34-24-34-0094       4421 231ST AVE NW       \$ 60.00       \$ 6.00       \$ 66.00         31-34-24-34-0095       4433 231ST AVE NW       \$ 60.00       \$ 6.00       \$ 66.00         31-34-24-34-0094       4421 231ST AVE NW       \$ 60.00       \$ 6.00       \$ 66.00         31-34-24-34-0095       4433 231ST	31-34-24-34-0067	4473 230TH LN NW	\$ 60.00	\$ 6.00	\$ 66.00
31-34-24-34-0074       4458 231ST AVE NW       \$ 60.00       \$ 6.00       \$ 66.00         31-34-24-34-0075       4464 231ST AVE NW       \$ 60.00       \$ 6.00       \$ 66.00         31-34-24-34-0077       4474 230TH LN NW       \$ 60.00       \$ 60.00       \$ 66.00         31-34-24-34-0078       4462 230TH LN NW       \$ 60.00       \$ 60.00       \$ 66.00         31-34-24-34-0084       22958 KIOWA ST NW       \$ 60.00       \$ 60.00       \$ 66.00         31-34-24-34-0086       4451 229TH LN NW       \$ 60.00       \$ 60.00       \$ 66.00         31-34-24-34-0086       4451 229TH LN NW       \$ 60.00       \$ 66.00       \$ 66.00         31-34-24-34-0088       22953 MAKAH ST NW       \$ 60.00       \$ 66.00       \$ 66.00         31-34-24-34-0089       22967 MAKAH ST NW       \$ 60.00       \$ 6.00       \$ 66.00         31-34-24-34-0091       22991 MAKAH ST NW       \$ 60.00       \$ 6.00       \$ 66.00         31-34-24-34-0095       44421 231ST AVE NW       \$ 60.00       \$ 6.00       \$ 66.00         31-34-24-34-0096       4447 231ST AVE NW       \$ 60.00       \$ 6.00       \$ 66.00         31-34-24-41-0070       4188 NW 232RD AVE RW       \$ 60.00       \$ 6.00       \$ 66.00         31-34-24-41-0084       4	31-34-24-34-0069	23040 KIOWA ST NW	\$ 60.00	\$ 6.00	\$ 66.00
31-34-24-34-0075       4464 231ST AVE NW       \$ 60.00       \$ 6.00       \$ 66.00         31-34-24-34-0077       4474 230TH LN NW       \$ 60.00       \$ 6.00       \$ 66.00         31-34-24-34-0078       4462 230TH LN NW       \$ 60.00       \$ 6.00       \$ 66.00         31-34-24-34-0078       4462 230TH LN NW       \$ 60.00       \$ 6.00       \$ 66.00         31-34-24-34-0084       22958 KIOWA ST NW       \$ 60.00       \$ 6.00       \$ 66.00         31-34-24-34-0086       4451 229TH LN NW       \$ 60.00       \$ 6.00       \$ 66.00         31-34-24-34-0088       22953 MAKAH ST NW       \$ 60.00       \$ 6.00       \$ 66.00         31-34-24-34-0089       22967 MAKAH ST NW       \$ 60.00       \$ 6.00       \$ 66.00         31-34-24-34-0091       22991 MAKAH ST NW       \$ 60.00       \$ 6.00       \$ 66.00         31-34-24-34-0094       4421 231ST AVE NW       \$ 60.00       \$ 6.00       \$ 66.00         31-34-24-34-0096       4447 231ST AVE NW       \$ 60.00       \$ 6.00       \$ 66.00         31-34-24-41-0007       4188 NW 232RD AVE GOV       \$ 60.00       \$ 6.00       \$ 66.00         31-34-24-41-0007       4188 NW 232RD AVE GOV       \$ 60.00       \$ 6.00       \$ 66.00         31-34-24-41-0074       418	31-34-24-34-0073	4452 231ST CT NW	\$ 60.00	\$ 6.00	\$ 66.00
31-34-24-34-0077       4474 230TH LN NW       \$ 60.00       \$ 60.00       \$ 66.00         31-34-24-34-0078       4462 230TH LN NW       \$ 60.00       \$ 60.00       \$ 66.00         31-34-24-34-0084       22958 KIOWA ST NW       \$ 60.00       \$ 60.00       \$ 66.00         31-34-24-34-0086       4451 229TH LN NW       \$ 60.00       \$ 66.00       \$ 66.00         31-34-24-34-0086       4451 229TH LN NW       \$ 60.00       \$ 66.00       \$ 66.00         31-34-24-34-0088       22953 MAKAH ST NW       \$ 60.00       \$ 66.00       \$ 66.00         31-34-24-34-0089       22967 MAKAH ST NW       \$ 60.00       \$ 66.00       \$ 66.00         31-34-24-34-0091       22991 MAKAH ST NW       \$ 60.00       \$ 66.00       \$ 66.00         31-34-24-34-0091       22991 MAKAH ST NW       \$ 60.00       \$ 66.00       \$ 66.00         31-34-24-34-0094       4421 231ST AVE NW       \$ 60.00       \$ 66.00       \$ 66.00         31-34-24-34-0095       4433 231ST AVE NW       \$ 60.00       \$ 60.00       \$ 66.00         31-34-24-41-0007       4188 NW 232RD AVE GOV       \$ 60.00       \$ 60.00       \$ 66.00         31-34-24-41-0008       4185 232ND AVE NW       \$ 60.00       \$ 60.00       \$ 66.00         31-34-24-41-0010	31-34-24-34-0074	4458 231ST AVE NW	\$ 60.00	\$ 6.00	\$ 66.00
31-34-24-34-0078       4462 230TH LN NW       \$ 60.00       \$ 60.00       \$ 66.00         31-34-24-34-0084       22958 KIOWA ST NW       \$ 60.00       \$ 60.00       \$ 66.00         31-34-24-34-0086       4451 229TH LN NW       \$ 60.00       \$ 60.00       \$ 66.00         31-34-24-34-0088       22953 MAKAH ST NW       \$ 60.00       \$ 60.00       \$ 66.00         31-34-24-34-0089       22967 MAKAH ST NW       \$ 60.00       \$ 60.00       \$ 66.00         31-34-24-34-0091       22991 MAKAH ST NW       \$ 60.00       \$ 60.00       \$ 66.00         31-34-24-34-0094       4421 231ST AVE NW       \$ 60.00       \$ 60.00       \$ 66.00         31-34-24-34-0094       4421 231ST AVE NW       \$ 60.00       \$ 60.00       \$ 66.00         31-34-24-34-0095       4433 231ST AVE NW       \$ 60.00       \$ 60.00       \$ 66.00         31-34-24-34-0096       4447 231ST AVE NW       \$ 60.00       \$ 60.00       \$ 66.00         31-34-24-41-0007       4188 NW 232RD AVE GOV       \$ 60.00       \$ 60.00       \$ 66.00         31-34-24-41-0008       4185 232ND AVE NW       \$ 60.00       \$ 60.00       \$ 66.00         31-34-24-41-0010       4145 232ND AVE NW       \$ 60.00       \$ 60.00       \$ 66.00         31-34-24-41-0071	31-34-24-34-0075	4464 231ST AVE NW	\$ 60.00	\$ 6.00	
31-34-24-34-0084       22958 KIOWA ST NW       \$ 60.00       \$ 6.00       \$ 66.00         31-34-24-34-0086       4451 229TH LN NW       \$ 60.00       \$ 6.00       \$ 66.00         31-34-24-34-0088       22953 MAKAH ST NW       \$ 60.00       \$ 6.00       \$ 66.00         31-34-24-34-0089       22967 MAKAH ST NW       \$ 60.00       \$ 6.00       \$ 66.00         31-34-24-34-0091       22991 MAKAH ST NW       \$ 60.00       \$ 6.00       \$ 66.00         31-34-24-34-0094       4421 231ST AVE NW       \$ 60.00       \$ 6.00       \$ 66.00         31-34-24-34-0094       4421 231ST AVE NW       \$ 60.00       \$ 6.00       \$ 66.00         31-34-24-34-0095       4433 231ST AVE NW       \$ 60.00       \$ 6.00       \$ 66.00         31-34-24-34-0096       4447 231ST AVE NW       \$ 60.00       \$ 6.00       \$ 66.00         31-34-24-41-007       4188 NW 232RD AVE GOV       \$ 60.00       \$ 60.00       \$ 66.00         31-34-24-41-0070       4185 232ND AVE NW       \$ 60.00       \$ 60.00       \$ 66.00         31-34-24-41-0010       4145 232ND AVE NW       \$ 60.00       \$ 60.00       \$ 66.00         31-34-24-41-0071       4121 232ND AVE NW       \$ 60.00       \$ 66.00       \$ 66.00         31-34-24-41-0074       2	31-34-24-34-0077	4474 230TH LN NW	\$ 60.00	\$ 6.00	
31-34-24-34-00864451 229TH LN NW\$60.00\$6.00\$66.0031-34-24-34-008822953 MAKAH ST NW\$60.00\$6.00\$66.0031-34-24-34-008922967 MAKAH ST NW\$60.00\$6.00\$66.0031-34-24-34-009122991 MAKAH ST NW\$60.00\$6.00\$66.0031-34-24-34-009122991 MAKAH ST NW\$60.00\$6.00\$66.0031-34-24-34-00944421 231ST AVE NW\$60.00\$6.00\$66.0031-34-24-34-00954433 231ST AVE NW\$60.00\$6.00\$66.0031-34-24-34-00964447 231ST AVE NW\$60.00\$6.00\$66.0031-34-24-41-00074188 NW 232RD AVE GOV\$60.00\$6.00\$66.0031-34-24-41-00084185 232ND AVE NW\$60.00\$6.00\$66.0031-34-24-41-00104145 232ND AVE NW\$60.00\$6.00\$66.0031-34-24-41-007423170 NW DAKOTAH ST. GOV\$60.00\$6.00\$66.0031-34-24-41-007823142 DAKOTAH ST NW\$60.00\$6.00\$66.0031-34-24-41-008423151 ELDORADO ST NW\$60.00\$6.00\$66.0031-34-24-41-008923171 DAKOTAH ST NW\$60.00\$6.00\$66.00					
31-34-24-34-008822953 MAKAH ST NW\$60.00\$6.00\$66.0031-34-24-34-008922967 MAKAH ST NW\$60.00\$6.00\$66.0031-34-24-34-009122991 MAKAH ST NW\$60.00\$6.00\$66.0031-34-24-34-00944421 231ST AVE NW\$60.00\$6.00\$\$66.0031-34-24-34-00954433 231ST AVE NW\$60.00\$6.00\$\$66.0031-34-24-34-00964447 231ST AVE NW\$\$60.00\$\$66.0031-34-24-34-00964447 231ST AVE NW\$\$60.00\$\$66.0031-34-24-41-0074188 NW 232RD AVE GOV\$60.00\$\$66.00\$66.0031-34-24-41-0084185 232ND AVE NW\$60.00\$\$60.00\$\$66.0031-34-24-41-00104145 232ND AVE NW\$\$60.00\$\$66.00\$66.0031-34-24-41-00714121 232ND AVE NW\$\$60.00\$\$66.00\$66.0031-34-24-41-007423170 NW DAKOTAH ST. GOV\$60.00\$\$60.00\$\$60.00\$\$60.00\$\$60.00\$\$60.00\$\$60.00\$\$60.00\$\$60.00\$\$60.00\$\$60.00\$\$60.00\$\$60.00\$ <td< td=""><td>31-34-24-34-0084</td><td>22958 KIOWA ST NW</td><td>\$ 60.00</td><td></td><td></td></td<>	31-34-24-34-0084	22958 KIOWA ST NW	\$ 60.00		
31-34-24-34-008922967 MAKAH ST NW\$60.00\$6.00\$66.0031-34-24-34-009122991 MAKAH ST NW\$60.00\$6.00\$66.0031-34-24-34-00944421 231ST AVE NW\$60.00\$6.00\$66.0031-34-24-34-00954433 231ST AVE NW\$60.00\$6.00\$66.0031-34-24-34-00964447 231ST AVE NW\$60.00\$6.00\$66.0031-34-24-34-00964447 231ST AVE NW\$60.00\$6.00\$66.0031-34-24-41-00074188 NW 232RD AVE GOV\$60.00\$6.00\$66.0031-34-24-41-0084185 232ND AVE NW\$60.00\$6.00\$66.0031-34-24-41-0014145 232ND AVE NW\$60.00\$6.00\$66.0031-34-24-41-007423170 NW DAKOTAH ST. GOV\$60.00\$6.00\$66.0031-34-24-41-007823142 DAKOTAH ST. GOV\$60.00\$6.00\$66.0031-34-24-41-007823142 DAKOTAH ST NW\$60.00\$6.00\$66.0031-34-24-41-008323145 ELDORADO ST NW\$60.00\$6.00\$66.0031-34-24-41-008423151 ELDORADO ST NW\$60.00\$6.00\$66.0031-34-24-41-008923171 DAKOTAH ST NW\$60.00\$6.00\$66.00	31-34-24-34-0086	4451 229TH LN NW	\$ 60.00	\$ 6.00	\$ 66.00
31-34-24-34-009122991 MAKAH ST NW\$ 60.00\$ 6.00\$ 66.0031-34-24-34-00944421 231ST AVE NW\$ 60.00\$ 6.00\$ 66.0031-34-24-34-00954433 231ST AVE NW\$ 60.00\$ 6.00\$ 66.0031-34-24-34-00964447 231ST AVE NW\$ 60.00\$ 6.00\$ 66.0031-34-24-34-00964447 231ST AVE NW\$ 60.00\$ 6.00\$ 66.0031-34-24-41-00074188 NW 232RD AVE GOV\$ 60.00\$ 6.00\$ 66.0031-34-24-41-0084185 232ND AVE NW\$ 60.00\$ 6.00\$ 66.0031-34-24-41-00104145 232ND AVE NW\$ 60.00\$ 6.00\$ 66.0031-34-24-41-007423170 NW DAKOTAH ST. GOV\$ 60.00\$ 6.00\$ 66.0031-34-24-41-007823142 DAKOTAH ST NW\$ 60.00\$ 6.00\$ 66.0031-34-24-41-008323145 ELDORADO ST NW\$ 60.00\$ 6.00\$ 66.0031-34-24-41-008423151 ELDORADO ST NW\$ 60.00\$ 6.00\$ 66.0031-34-24-41-008923171 DAKOTAH ST NW\$ 60.00\$ 6.00\$ 66.00					
31-34-24-34-00944421 231ST AVE NW\$ 60.00\$ 6.00\$ 66.0031-34-24-34-00954433 231ST AVE NW\$ 60.00\$ 6.00\$ 66.0031-34-24-34-00964447 231ST AVE NW\$ 60.00\$ 6.00\$ 66.0031-34-24-34-00964447 231ST AVE NW\$ 60.00\$ 6.00\$ 66.0031-34-24-41-00074188 NW 232RD AVE GOV\$ 60.00\$ 6.00\$ 66.0031-34-24-41-0084185 232ND AVE NW\$ 60.00\$ 6.00\$ 66.0031-34-24-41-00104145 232ND AVE NW\$ 60.00\$ 6.00\$ 66.0031-34-24-41-00714121 232ND AVE NW\$ 60.00\$ 6.00\$ 66.0031-34-24-41-007423170 NW DAKOTAH ST. GOV\$ 60.00\$ 6.00\$ 66.0031-34-24-41-007823142 DAKOTAH ST NW\$ 60.00\$ 6.00\$ 66.0031-34-24-41-008323145 ELDORADO ST NW\$ 60.00\$ 6.00\$ 66.0031-34-24-41-008423151 ELDORADO ST NW\$ 60.00\$ 6.00\$ 66.0031-34-24-41-008923171 DAKOTAH ST NW\$ 60.00\$ 6.00\$ 66.00					
31-34-24-34-00954433 231ST AVE NW\$ 60.00\$ 6.00\$ 66.0031-34-24-34-00964447 231ST AVE NW\$ 60.00\$ 6.00\$ 66.0031-34-24-41-00074188 NW 232RD AVE GOV\$ 60.00\$ 60.00\$ 66.0031-34-24-41-00084185 232ND AVE NW\$ 60.00\$ 60.00\$ 66.0031-34-24-41-00104145 232ND AVE NW\$ 60.00\$ 60.00\$ 66.0031-34-24-41-00714121 232ND AVE NW\$ 60.00\$ 60.00\$ 66.0031-34-24-41-007423170 NW DAKOTAH ST. GOV\$ 60.00\$ 60.00\$ 66.0031-34-24-41-007823142 DAKOTAH ST NW\$ 60.00\$ 60.00\$ 66.0031-34-24-41-008323145 ELDORADO ST NW\$ 60.00\$ 6.00\$ 66.0031-34-24-41-008423151 ELDORADO ST NW\$ 60.00\$ 6.00\$ 66.0031-34-24-41-008923171 DAKOTAH ST NW\$ 60.00\$ 6.00\$ 66.00	31-34-24-34-0091				
31-34-24-34-00964447 231ST AVE NW\$ 60.00\$ 6.00\$ 66.0031-34-24-41-00074188 NW 232RD AVE GOV\$ 60.00\$ 6.00\$ 66.0031-34-24-41-00084185 232ND AVE NW\$ 60.00\$ 6.00\$ 66.0031-34-24-41-00104145 232ND AVE NW\$ 60.00\$ 6.00\$ 66.0031-34-24-41-00714121 232ND AVE NW\$ 60.00\$ 6.00\$ 66.0031-34-24-41-007423170 NW DAKOTAH ST. GOV\$ 60.00\$ 6.00\$ 66.0031-34-24-41-007823142 DAKOTAH ST NW\$ 60.00\$ 6.00\$ 66.0031-34-24-41-008323145 ELDORADO ST NW\$ 60.00\$ 6.00\$ 66.0031-34-24-41-008423151 ELDORADO ST NW\$ 60.00\$ 6.00\$ 66.0031-34-24-41-008923171 DAKOTAH ST NW\$ 60.00\$ 6.00\$ 66.00					
31-34-24-41-00074188 NW 232RD AVE GOV\$ 60.00\$ 6.00\$ 66.0031-34-24-41-00084185 232ND AVE NW\$ 60.00\$ 6.00\$ 66.0031-34-24-41-00104145 232ND AVE NW\$ 60.00\$ 6.00\$ 66.0031-34-24-41-00714121 232ND AVE NW\$ 60.00\$ 6.00\$ 66.0031-34-24-41-007423170 NW DAKOTAH ST. GOV\$ 60.00\$ 6.00\$ 66.0031-34-24-41-007823142 DAKOTAH ST NW\$ 60.00\$ 6.00\$ 66.0031-34-24-41-008323145 ELDORADO ST NW\$ 60.00\$ 6.00\$ 66.0031-34-24-41-008423151 ELDORADO ST NW\$ 60.00\$ 6.00\$ 66.0031-34-24-41-008923171 DAKOTAH ST NW\$ 60.00\$ 6.00\$ 66.00	31-34-24-34-0095				
31-34-24-41-00084185 232ND AVE NW\$ 60.00\$ 66.0031-34-24-41-00104145 232ND AVE NW\$ 60.00\$ 60.00\$ 66.0031-34-24-41-00714121 232ND AVE NW\$ 60.00\$ 60.00\$ 66.0031-34-24-41-007423170 NW DAKOTAH ST. GOV\$ 60.00\$ 60.00\$ 66.0031-34-24-41-007823142 DAKOTAH ST NW\$ 60.00\$ 60.00\$ 66.0031-34-24-41-008323145 ELDORADO ST NW\$ 60.00\$ 60.00\$ 66.0031-34-24-41-008423151 ELDORADO ST NW\$ 60.00\$ 6.00\$ 66.0031-34-24-41-008923171 DAKOTAH ST NW\$ 60.00\$ 6.00\$ 66.00	31-34-24-34-0096				
31-34-24-41-00104145 232ND AVE NW\$60.00\$66.0031-34-24-41-00714121 232ND AVE NW\$60.00\$66.0031-34-24-41-007423170 NW DAKOTAH ST. GOV\$60.00\$60.00\$31-34-24-41-007823142 DAKOTAH ST NW\$60.00\$60.00\$66.0031-34-24-41-008323145 ELDORADO ST NW\$60.00\$6.00\$66.0031-34-24-41-008423151 ELDORADO ST NW\$\$60.00\$6.00\$66.0031-34-24-41-008923171 DAKOTAH ST NW\$\$60.00\$\$60.00\$66.00	31-34-24-41-0007				
31-34-24-41-00714121 232ND AVE NW\$60.00\$66.0031-34-24-41-007423170 NW DAKOTAH ST. GOV\$60.00\$66.0031-34-24-41-007823142 DAKOTAH ST NW\$60.00\$60.00\$31-34-24-41-008323145 ELDORADO ST NW\$60.00\$60.00\$66.0031-34-24-41-008423151 ELDORADO ST NW\$60.00\$6.00\$66.0031-34-24-41-008923171 DAKOTAH ST NW\$\$60.00\$6.00\$66.00					
31-34-24-41-007423170 NW DAKOTAH ST. GOV\$60.00\$6.00\$66.0031-34-24-41-007823142 DAKOTAH ST NW\$60.00\$6.00\$66.0031-34-24-41-008323145 ELDORADO ST NW\$60.00\$6.00\$66.0031-34-24-41-008423151 ELDORADO ST NW\$60.00\$6.00\$66.0031-34-24-41-008923171 DAKOTAH ST NW\$60.00\$6.00\$66.00					
31-34-24-41-007823142 DAKOTAH ST NW\$60.00\$66.0031-34-24-41-008323145 ELDORADO ST NW\$60.00\$60.00\$66.0031-34-24-41-008423151 ELDORADO ST NW\$60.00\$60.00\$66.0031-34-24-41-008923171 DAKOTAH ST NW\$60.00\$6.00\$66.0031-34-24-41-008923171 DAKOTAH ST NW\$60.00\$6.00\$66.00					
31-34-24-41-0083       23145 ELDORADO ST NW       \$ 60.00       \$ 66.00         31-34-24-41-0084       23151 ELDORADO ST NW       \$ 60.00       \$ 60.00       \$ 66.00         31-34-24-41-0089       23171 DAKOTAH ST NW       \$ 60.00       \$ 6.00       \$ 66.00					
31-34-24-41-0084         23151 ELDORADO ST NW         \$ 60.00         \$ 6.00         \$ 66.00           31-34-24-41-0089         23171 DAKOTAH ST NW         \$ 60.00         \$ 6.00         \$ 66.00					
31-34-24-41-0089         23171 DAKOTAH ST NW         \$ 60.00         \$ 6.00         \$ 66.00	31-34-24-41-0083				
	31-34-24-41-0084				
31-34-24-41-0101         4114 NW 231ST LANE GOV         \$ 60.00         \$ 6.00         \$ 66.00					
	31-34-24-41-0101	4114 NW 231ST LANE GOV	\$ 60.00	\$ 6.00	\$ 66.00

PID	ADDRESS	AMOUNT	10%	TOTAL
31-34-24-41-0103	4128 NW 231ST LANE GOV	\$ 60.00	\$ 6.00	\$ 66.00
31-34-24-41-0104	23150 ELDORADO ST NW	\$ 60.00	\$ 6.00	\$ 66.00
31-34-24-41-0106	23138 NW ELDORADO ST. GOV	\$ 60.00	\$ 6.00	\$ 66.00
31-34-24-41-0108	23128 ELDORADO ST NW	\$ 60.00	\$ 6.00	\$ 66.00
31-34-24-42-0008	23117 GUARANI ST NW	\$ 60.00	\$ 6.00	\$ 66.00
31-34-24-42-0014	23122 GUARANI ST NW	\$ 60.00	\$ 6.00	\$ 66.00
31-34-24-42-0016	23107 JIVARO ST NW	\$ 60.00	\$ 6.00	\$ 66.00
31-34-24-42-0019	23141 JIVARO ST NW	\$ 60.00	\$ 6.00	\$ 66.00
31-34-24-42-0020	23153 JIVARO ST NW	\$ 60.00	\$ 6.00	\$ 66.00
31-34-24-42-0027	23198 JIVARO ST NW	\$ 60.00	\$ 6.00	\$ 66.00
31-34-24-42-0033	23128 JIVARO ST NW	\$ 60.00	\$ 6.00	\$ 66.00
31-34-24-42-0034	23116 JIVARO ST NW	\$ 60.00	\$ 6.00	\$ 66.00
31-34-24-42-0035	23108 JIVARO ST NW	\$ 60.00	\$ 6.00	\$ 66.00
31-34-24-42-0038	23129 PEDERSON DR NW	\$ 60.00	\$ 6.00	\$ 66.00
31-34-24-42-0039	UNASSIGNED SITUS GOV	\$ 60.00	\$ 6.00	\$ 66.00
31-34-24-42-0040	23159 FOX ST NW	\$ 60.00	\$ 6.00	\$ 66.00
31-34-24-42-0043	23199 FOX ST NW	\$ 60.00	\$ 6.00	\$ 66.00
31-34-24-42-0048	23255 FOX ST NW	\$ 60.00	\$ 6.00	\$ 66.00
31-34-24-42-0049	23162 FOX ST NW	\$ 60.00	\$ 6.00	\$ 66.00
31-34-24-42-0050	23176 FOX ST NW	\$ 60.00	\$ 6.00	\$ 66.00
31-34-24-42-0052	23198 FOX ST NW	\$ 60.00	\$ 6.00	\$ 66.00
31-34-24-42-0053	23210 FOX ST NW	\$ 60.00	\$ 6.00	\$ 66.00
31-34-24-42-0058	23252 FOX ST NW	\$ 60.00	\$ 6.00	\$ 66.00
31-34-24-43-0012	23108 GUARANI ST NW	\$ 60.00	\$ 6.00	\$ 66.00
31-34-24-43-0017	23058 GUARANI ST NW	\$ 60.00	\$ 6.00	\$ 66.00
31-34-24-43-0019	23040 GUARANI ST NW	\$ 60.00	\$ 6.00	\$ 66.00
31-34-24-43-0020	23020 GUARANI ST NW	\$ 60.00	\$ 6.00	\$ 66.00
31-34-24-43-0024	4315 230TH AVE NW	\$ 60.00	\$ 6.00	\$ 66.00
31-34-24-43-0028	23067 JIVARO ST NW	\$ 60.00	\$ 6.00	\$ 66.00
31-34-24-43-0029	23077 JIVARO ST NW	\$ 60.00	\$ 6.00	\$ 66.00
31-34-24-43-0038	4356 230TH AVE NW	\$ 60.00	\$ 6.00	\$ 66.00
31-34-24-43-0039	4360 230TH AVE NW	\$ 60.00	\$ 6.00	\$ 66.00
31-34-24-43-0041	4374 230TH AVE NW	\$ 60.00	\$ 6.00	\$ 66.00
31-34-24-43-0042	4382 230TH AVE NW	\$ 60.00	\$ 6.00	\$ 66.00
31-34-24-43-0043	4390 NW 230TH AVENUE GOV	\$ 60.00	\$ 6.00	\$ 66.00
31-34-24-43-0049	4343 230TH AVE NW	\$ 60.00	\$ 6.00	\$ 66.00
31-34-24-43-0051	4363 230TH AVE NW	\$ 60.00	\$ 6.00	\$ 66.00
32-34-24-11-0004	3258 235TH AVE NW	\$ 60.00	\$ 6.00	\$ 66.00
32-34-24-11-0006	3282 235TH AVE NW	\$ 60.00		
32-34-24-11-0009	3332 235TH AVE NW	\$ 60.00		\$ 66.00
32-34-24-11-0011	3358 235TH AVE NW	\$ 60.00		\$ 66.00
32-34-24-11-0012	3368 235TH AVE NW	\$ 60.00		\$ 66.00
32-34-24-11-0017	3279 235TH LN NW	\$ 60.00		\$ 66.00
32-34-24-11-0018	3289 235TH LN NW	\$ 60.00		\$ 66.00
32-34-24-11-0020	3315 235TH LN NW	\$ 60.00	\$ 6.00	\$ 66.00
32-34-24-11-0021	3327 235TH LN NW	\$ 60.00		\$ 66.00
32-34-24-11-0022	3339 235TH LN NW	\$ 60.00		\$ 66.00
32-34-24-11-0027	3364 235TH LN NW	\$ 60.00		\$ 66.00
32-34-24-11-0028	3370 235TH LN NW	\$ 60.00	\$ 6.00	\$ 66.00
32-34-24-11-0030	3386 235TH LN NW	\$ 60.00		\$ 66.00
32-34-24-11-0037	3264 235TH LN NW	\$ 60.00	\$ 6.00	\$ 66.00
32-34-24-11-0038	3276 235TH LN NW	\$ 60.00	\$ 6.00	\$ 66.00
32-34-24-11-0039	3290 235TH LN NW	\$ 60.00	\$ 6.00	\$ 66.00
32-34-24-11-0040	3304 235TH LN NW	\$ 60.00		\$ 66.00
32-34-24-11-0045	3273 235TH AVE NW	\$ 60.00		\$ 66.00
32-34-24-11-0047	23585 MARIGOLD ST NW	\$ 60.00	\$ 6.00	\$ 66.00
		Ψ 00.00	Ψ 0.00	÷ 00.00

PID	ADDRESS	AMOUNT		10%	TOTAL	
32-34-24-11-0050	23551 MARIGOLD ST NW	\$ 60.00	\$	6.00	\$	66.00
32-34-24-11-0052	3393 236TH LN NW	\$ 60.00	\$	6.00	\$	66.00
32-34-24-11-0056	3396 236TH LN NW	\$ 60.00	\$	6.00	\$	66.00
32-34-24-11-0058	3374 236TH LN NW	\$ 60.00	\$	6.00	\$	66.00
32-34-24-11-0059	3356 236TH LN NW	\$ 60.00	\$	6.00	\$	66.00
32-34-24-11-0061	23612 MARIGOLD ST NW	\$ 60.00	\$	6.00	\$	66.00
32-34-24-11-0063	23598 MARIGOLD ST NW	\$ 60.00	\$	6.00	\$	66.00
32-34-24-11-0066	UNASSIGNED SITUS GOV	\$ 60.00	\$	6.00	\$	66.00
32-34-24-11-0070	3332 236TH LN NW	\$ 60.00	\$	6.00	\$	66.00
32-34-24-11-0071	3328 236TH LN NW	\$ 60.00	\$	6.00	\$	66.00
32-34-24-11-0073	3325 237TH AVE NW	\$ 60.00	\$	6.00	\$	66.00
32-34-24-11-0082	23656 MARIGOLD ST NW	\$ 60.00	\$	6.00	\$	66.00
32-34-24-11-0087	23705 MARIGOLD ST NW	\$ 60.00	\$	6.00	\$	66.00
32-34-24-11-0092	UNASSIGNED SITUS GOV	\$ 60.00	\$	6.00	\$	66.00
32-34-24-12-0006	3428 235TH AVE NW	\$ 60.00	\$	6.00	\$	66.00
32-34-24-12-0008	3448 235TH AVE NW	\$ 60.00	\$	6.00	\$	66.00
32-34-24-12-0016	3425 235TH LN NW	\$ 60.00	\$	6.00	\$	66.00
32-34-24-12-0017	3439 235TH LN NW	\$ 60.00	\$	6.00	\$	66.00
32-34-24-12-0020	3408 235TH LN NW	\$ 60.00		6.00	\$	66.00
32-34-24-12-0022	3420 235TH LN NW	\$ 60.00	\$	6.00	\$	66.00
32-34-24-12-0025	3452 235TH LN NW	\$ 60.00		6.00	\$	66.00
32-34-24-12-0026	3458 235TH LN NW	\$ 60.00		6.00	\$	66.00
32-34-24-12-0027	3447 235TH AVE NW	\$ 60.00	\$	6.00	\$	66.00
32-34-24-12-0030	3427 235TH AVE NW	\$ 60.00		6.00	\$	66.00
32-34-24-12-0037	3564 235TH LN NW	\$ 60.00		6.00	\$	66.00
32-34-24-12-0042	3555 235TH LN NW	\$ 60.00		6.00	\$	66.00
32-34-24-12-0045	3593 235TH LN NW	\$ 60.00		6.00	\$	66.00
32-34-24-12-0046	23600 QUAY ST NW	\$ 60.00	\$	6.00	\$	66.00
32-34-24-12-0047	23596 QUAY ST NW	\$ 60.00		6.00	\$	66.00
32-34-24-12-0049	3457 236TH LN NW	\$ 60.00		6.00	\$	66.00
32-34-24-12-0052	3429 236TH LN NW	\$ 60.00		6.00	\$	66.00
32-34-24-12-0053	3419 236TH LN NW	\$ 60.00	\$	6.00	\$	66.00
32-34-24-12-0054	3405 236TH LN NW	\$ 60.00		6.00	\$	66.00
32-34-24-12-0063	3595 237TH AVE NW	\$ 60.00		6.00	\$	66.00
32-34-24-12-0068	3543 237TH AVE NW	\$ 60.00	\$	6.00	\$	66.00
32-34-24-12-0069	3527 237TH AVE NW	\$ 60.00	\$	6.00	\$	66.00
32-34-24-12-0070	3517 237TH AVE NW	\$ 60.00	\$	6.00	\$	66.00
32-34-24-12-0076	23660 QUAY ST NW	\$ 60.00		6.00	\$	66.00
32-34-24-12-0078	UNASSIGNED SITUS GOV	\$ 60.00	\$	6.00	\$	66.00
32-34-24-13-0005	3586 232ND CT NW	\$ 60.00		6.00	\$	66.00
32-34-24-13-0009	3595 232ND CT NW	\$ 60.00	\$	6.00	\$	66.00
32-34-24-13-0011	3579 232ND CT NW	\$ 60.00		6.00	\$	66.00
32-34-24-14-0003	23400 RUM RIVER BLVD NW	\$ 60.00		6.00	\$	66.00
32-34-24-21-0005	23535 UNDERCLIFT CT W	\$ 60.00		6.00	\$	66.00
32-34-24-21-0009	23514 UNDERCLIFT CT NW	\$ 60.00		6.00	\$	66.00
32-34-24-21-0014	3658 235TH LN NW	\$ 60.00	-	6.00	\$	66.00
32-34-24-21-0015	3670 235TH LN NW	\$ 60.00	\$	6.00	\$	66.00
32-34-24-21-0023	23548 VINTAGE CT NW	\$ 60.00	\$	6.00	\$	66.00
32-34-24-21-0024	23554 VINTAGE ST NW	\$ 60.00		6.00	\$	66.00
32-34-24-21-0026	3605 235TH LN NW	\$ 60.00	\$	6.00	\$	66.00
32-34-24-21-0027	3627 235TH LN NW	\$ 60.00		6.00	\$	66.00
32-34-24-21-0030	3665 235TH LN NW	\$ 60.00	\$	6.00	\$	66.00
32-34-24-21-0036	23588 VINTAGE ST NW	\$ 60.00	\$	6.00	\$	66.00
32-34-24-21-0037	23576 VINTAGE ST NW	\$ 60.00		6.00	\$	66.00
32-34-24-21-0038	3697 236TH LN NW	\$ 60.00		6.00	\$	66.00
32-34-24-21-0039	3691 236TH LN NW	\$ 60.00		6.00	\$	66.00

PID	ADDRESS	AMOU	INT		10%	TOTAL	
32-34-24-21-0041	3694 236TH LN NW	\$	60.00	\$	6.00	\$	66.00
32-34-24-21-0043	3676 236TH LN NW	\$	60.00	\$	6.00	\$	66.00
32-34-24-21-0047	3643 236TH LN NW	\$	60.00	\$	6.00	\$	66.00
32-34-24-21-0049	3656 236TH LN NW	\$	60.00	\$	6.00	\$	66.00
32-34-24-21-0050	UNASSIGNED SITUS GOV	\$	60.00	\$	6.00	\$	66.00
32-34-24-21-0051	UNASSIGNED SITUS GOV	\$	60.00	\$	6.00	\$	66.00
32-34-24-21-0052	UNASSIGNED SITUS GOV	\$	60.00	\$	6.00	\$	66.00
32-34-24-21-0053	UNASSIGNED SITUS GOV	\$	60.00	\$	6.00	\$	66.00
32-34-24-21-0056	UNASSIGNED SITUS GOV	\$	60.00	\$	6.00	\$	66.00
32-34-24-22-0012	23611 AMBASSADOR BLVD NW	\$	60.00	\$	6.00	\$	66.00
32-34-24-22-0022	3980 STARK DR NW	\$	60.00	\$	6.00	\$	66.00
32-34-24-22-0031	23539 SAINT FRANCIS BLVD NW	\$	60.00	\$	6.00	\$	66.00
32-34-24-23-0008	23390 AMBASSADOR BLVD NW	\$	60.00	\$	6.00	\$	66.00
32-34-24-23-0009	23376 AMBASSADOR BLVD NW	\$	60.00	\$	6.00	\$	66.00
32-34-24-23-0013	3815 233RD AVE NW	\$	60.00	\$	6.00	\$	66.00
32-34-24-23-0020	23311 YUCCA ST NW	\$	60.00	\$	6.00	\$	66.00
32-34-24-23-0021	3903 233RD AVE NW	\$	60.00	\$	6.00	\$	66.00
32-34-24-23-0028	3924 233RD LN NW	\$	60.00	\$	6.00	\$	66.00
32-34-24-23-0029	3936 233RD LN NW	\$	60.00	\$	6.00	\$	66.00
32-34-24-23-0031	3925 233RD AVE NW	\$	60.00	\$	6.00	\$	66.00
32-34-24-23-0035	23382 YUCCA ST NW	\$	60.00	\$	6.00	\$	66.00
32-34-24-23-0043	UNASSIGNED SITUS GOV	\$	60.00	\$	6.00	\$	66.00
32-34-24-24-0013	23310 WOODBINE ST NW	\$	60.00	\$	6.00	\$	66.00
32-34-24-24-0014	23351 WOODBINE ST NW	\$	60.00	\$	6.00	\$	66.00
32-34-24-24-0019	23356 WOODBINE ST NW	\$	60.00	\$	6.00	\$	66.00
32-34-24-24-0027	3703 234TH AVE NW	\$	60.00	\$	6.00	\$	66.00
32-34-24-24-0035	23291 UNDERCLIFT ST NW	\$	60.00	\$	6.00	\$	66.00
32-34-24-24-0038	23290 VINTAGE ST NW	\$	60.00	\$	6.00	\$	66.00
32-34-24-24-0039	23288 VINTAGE ST NW	\$	60.00	\$	6.00	\$	66.00
32-34-24-24-0044	23242 VINTAGE ST NW	\$	60.00	\$	6.00	\$	66.00
32-34-24-24-0049	23271 VINTAGE ST NW	\$	60.00	\$	6.00	\$	66.00
32-34-24-24-0058	23246 UNDERCLIFT ST NW	\$	60.00	\$	6.00	\$	66.00
32-34-24-24-0063	23290 UNDERCLIFT ST NW	\$	60.00	\$	6.00	\$	66.00
32-34-24-24-0065	23266 UNDERCLIFT ST NW	\$	60.00	\$	6.00	\$	66.00
32-34-24-31-0015	23109 BUTTERFIELD DR NW	\$	60.00	\$	6.00	\$	66.00
32-34-24-31-0021	23162 BUTTERFIELD DR NW	\$	60.00	\$	6.00	\$	66.00
32-34-24-31-0023	23110 BUTTERFIELD DR NW	\$	60.00	\$	6.00	\$	66.00
32-34-24-31-0028	23284 WOODBINE ST NW	\$	60.00	\$	6.00	\$	66.00
32-34-24-31-0030	23260 WOODBINE ST NW	\$	60.00	\$	6.00		66.00
32-34-24-31-0032	3712 232ND AVE NW	\$	60.00	\$	6.00	\$	66.00
32-34-24-31-0034	3690 232ND AVE NW	\$	60.00	\$	6.00	\$	66.00
32-34-24-31-0037	23283 WOODBINE ST NW	\$	60.00	\$	6.00	\$	66.00
32-34-24-31-0046	23135 BUTTERFIELD DR NW	\$	60.00	\$	6.00	\$	66.00
32-34-24-31-0052	23131 BUTTERFIELD DR NW	\$	60.00	\$	6.00	\$	66.00
32-34-24-31-0057	23237 VINTAGE ST NW	\$	60.00	\$	6.00	\$	66.00
32-34-24-31-0063	23229 UNDERCLIFT ST NW	\$	60.00	\$	6.00	\$	66.00
32-34-24-32-0001	3814 233RD AVE NW	\$	60.00	\$	6.00	\$	66.00
32-34-24-32-0006	23216 AMBASSADOR BLVD NW	\$	60.00	\$	6.00	\$	66.00
32-34-24-32-0031	23233 YUCCA ST NW 23262 YUCCA ST NW	\$	60.00	\$	6.00	\$	66.00
32-34-24-32-0034	23262 YUCCA ST NW 23242 YUCCA ST NW	\$ \$	60.00	\$	6.00	\$	66.00
32-34-24-32-0036		-	60.00	\$	6.00	\$ ¢	66.00
32-34-24-32-0037		\$	60.00	\$ ¢	6.00	\$ ¢	66.00
32-34-24-32-0038	23226 YUCCA ST NW	\$	60.00	\$ ¢	6.00	\$ ¢	66.00
32-34-24-32-0053	3832 232ND AVE NW 101	\$ \$	60.00	\$ ¢	6.00	\$ \$	66.00
32-34-24-32-0060	3831 232ND AVE NW 104		60.00	\$ ¢	6.00	\$ \$	66.00
32-34-24-32-0061	3831 232ND AVE NW 104	\$	60.00	\$	6.00	φ	66.00

PID	ADDRESS	AMOU	NT	10%	TOTAL	
32-34-24-32-0065	3853 232ND AVE NW 104	\$	60.00	\$ 6.00	\$	66.00
32-34-24-32-0066	3853 232ND AVE NW 104	\$	60.00	\$ 6.00	\$	66.00
32-34-24-32-0069	3853 232ND AVE NW 104	\$	60.00	\$ 6.00	\$	66.00
32-34-24-32-0071	3853 232ND AVE NW 104	\$	60.00	\$ 6.00	\$	66.00
32-34-24-32-0072	23295 NW ST. FRANCIS BLVD GOV	\$	60.00	\$ 6.00	\$	66.00
32-34-24-32-0073	UNASSIGNED SITUS GOV	\$	60.00	\$ 6.00	\$	66.00
32-34-24-32-0074	3854 232ND AVE NW	\$	60.00	\$ 6.00	\$	66.00
32-34-24-32-0083	3854 232ND AVE NW	\$	60.00	\$ 6.00	\$	66.00
32-34-24-34-0005	22910 WOODBINE ST NW	\$	60.00	\$ 6.00	\$	66.00
32-34-24-34-0006	22904 WOODBINE ST NW	\$	60.00	\$ 6.00	\$	66.00
32-34-24-34-0008	22939 AMBASSADOR BLVD NW	\$	60.00	\$ 6.00	\$	66.00
32-34-24-34-0018	22950 WOODBINE ST NW	\$	60.00	\$ 6.00	\$	66.00
32-34-24-34-0021	22958 BUTTERFIELD DR NW	\$	60.00	\$ 6.00	\$	66.00
32-34-24-34-0030	3631 BRIDGE ST NW	\$	60.00	\$ 6.00	\$	66.00
32-34-24-34-0049	UNASSIGNED SITUS GOV	\$	60.00	\$ 6.00	\$	66.00
32-34-24-34-0050	3747 BRIDGE ST NW	\$	60.00	\$ 6.00	\$	66.00
32-34-24-34-0053	22945 RUM RIVER BLVD NW	\$	60.00	\$ 6.00	\$	66.00
32-34-24-34-0058	22921 RUM RIVER BLVD NW	\$	60.00	\$ 6.00	\$	66.00
32-34-24-34-0064	22978 BUTTERFIELD DR NW	\$	60.00	\$ 6.00	\$	66.00
32-34-24-34-0069	UNASSIGNED SITUS GOV	\$	60.00	\$ 6.00	\$	66.00
32-34-24-43-0017	3503 BRIDGE ST NW	\$	60.00	\$ 6.00	\$	66.00
32-34-24-43-0024	22926 POPPY ST NW	\$	60.00	\$ 6.00	\$	66.00
32-34-24-43-0028	22950 POPPY ST NW	\$	60.00	\$ 6.00	\$	66.00
32-34-24-43-0031	22938 POPPY ST NW	\$	60.00	\$ 6.00	\$	66.00
32-34-24-44-0006	3296 BRIDGE ST NW	\$	60.00	\$ 6.00	\$	66.00
32-34-24-44-0007	3256 BRIDGE ST NW	\$	60.00	\$ 6.00	\$	66.00
32-34-24-44-0023	22905 POPPY ST NW	\$	60.00	\$ 6.00	\$	66.00
33-34-24-12-0042	2623 235TH AVE NW	\$	60.00	\$ 6.00	\$	66.00
33-34-24-12-0051	23521 NW BITTERSWEET ST. GOV	\$	60.00	\$ 6.00	\$	66.00
33-34-24-12-0111	2769 NW 235TH AVE. GOV	\$	60.00	\$ 6.00	\$	66.00
33-34-24-12-0113	2787 235TH AVE NW	\$	60.00	\$ 6.00	\$	66.00
33-34-24-12-0118	23590 CROCUS ST NW	\$	60.00	\$ 6.00	\$	66.00
33-34-24-13-0012	23387 ARROWHEAD ST NW	\$	60.00	\$ 6.00	\$	66.00
33-34-24-13-0019	23475 ARROWHEAD ST NW	\$	60.00	\$ 6.00	\$	66.00
33-34-24-13-0028	23386 ARROWHEAD ST NW	\$	60.00	\$ 6.00	\$	66.00
33-34-24-13-0030	23404 NW ARROWHEAD STREET GOV	\$	60.00	\$ 6.00	\$	66.00
33-34-24-13-0036	23478 ARROWHEAD ST NW	\$	60.00	\$ 6.00	\$	66.00
33-34-24-13-0039	23487 CROCUS ST NW	\$	60.00	\$ 6.00	\$	66.00
33-34-24-13-0040	23473 CROCUS ST NW	\$	60.00	\$ 6.00		66.00
33-34-24-13-0044	23423 CROCUS ST NW	\$	60.00	\$ 6.00	\$	66.00
33-34-24-13-0046	2793 234TH LN NW	\$	60.00	\$ 6.00	\$	66.00
33-34-24-14-0008	2567 234TH CT NW	\$	60.00	\$ 6.00	\$	66.00
33-34-24-21-0004	23542 HEATHER ST NW	\$	60.00	\$ 6.00	\$	66.00
33-34-24-21-0008	23584 HEATHER ST NW	\$	60.00	\$ 6.00	\$	66.00
33-34-24-21-0009	23598 HEATHER ST NW	\$	60.00	\$ 6.00	\$	66.00
33-34-24-21-0011	23618 HEATHER ST NW	\$	60.00	\$ 6.00	\$	66.00
33-34-24-21-0016	23680 HEATHER ST NW	\$	60.00	\$ 6.00	\$	66.00
33-34-24-21-0025	2929 235TH AVE NW	\$	60.00	\$ 6.00	\$	66.00
33-34-24-21-0032	23593 HEATHER ST NW	\$	60.00	\$ 6.00	\$	66.00
33-34-24-21-0035	23639 HEATHER ST NW	\$	60.00	\$ 6.00	\$	66.00
33-34-24-21-0037	2934 237TH AVE NW	\$	60.00	\$ 6.00	\$	66.00
33-34-24-21-0039	2910 237TH AVE NW	\$	60.00	\$ 6.00	\$	66.00
33-34-24-21-0042	23620 FLORA CT NW	\$	60.00	\$ 6.00	\$	66.00
33-34-24-21-0044	23598 FLORA CT NW	\$	60.00	\$ 6.00	\$	66.00
33-34-24-21-0046	23593 FLORA CT NW	\$	60.00	\$ 6.00	\$	66.00
33-34-24-21-0048	23611 FLORA CT NW	\$	60.00	\$ 6.00	\$	66.00

PID	ADDRESS	AMOUNT		10%	TOTAL	
33-34-24-21-0049	23625 FLORA CT NW	\$ 60.	.00	\$ 6.00	\$	66.00
33-34-24-21-0051	23641 FLORA CT NW	\$ 60.		\$ 6.00	\$	66.00
33-34-24-21-0052	2882 NW 235TH AVE. GOV	\$ 60.	.00	\$ 6.00	\$	66.00
33-34-24-21-0053	2890 235TH AVE NW	\$ 60.		\$ 6.00	\$	66.00
33-34-24-21-0056	2932 235TH AVE NW	\$ 60.		\$ 6.00	\$	66.00
33-34-24-21-0057	2940 235TH AVE NW	\$ 60.	.00	\$ 6.00	\$	66.00
33-34-24-21-0064	23640 EIDELWEISS ST NW	\$ 60.	.00	\$ 6.00	\$	66.00
33-34-24-21-0065	23628 EIDELWEISS ST NW	\$ 60.	.00	\$ 6.00	\$	66.00
33-34-24-21-0072	2883 237TH AVE NW	\$ 60.	.00	\$ 6.00	\$	66.00
33-34-24-21-0076	2833 237TH AVE NW	\$ 60.	.00	\$ 6.00	\$	66.00
33-34-24-21-0093	23549 EIDELWEISS ST NW	\$ 60.	.00	\$ 6.00	\$	66.00
33-34-24-21-0094	23569 EIDELWEISS ST NW	\$ 60.	.00	\$ 6.00	\$	66.00
33-34-24-21-0105	23641 EIDELWEISS ST NW	\$ 60.	.00	\$ 6.00	\$	66.00
33-34-24-21-0113	2844 235TH AVE NW	\$ 60.	.00	\$ 6.00	\$	66.00
33-34-24-21-0114	2840 235TH AVE NW	\$ 60.	.00	\$ 6.00	\$	66.00
33-34-24-21-0116	2824 235TH AVE NW	\$ 60.	.00	\$ 6.00	\$	66.00
33-34-24-21-0122	2811 235TH AVE NW	\$ 60.	.00	\$ 6.00	\$	66.00
33-34-24-22-0009	3009 235TH AVE NW	\$ 60.		\$ 6.00	\$	66.00
33-34-24-22-0014	23525 RUM RIVER BLVD NW	\$ 60.		\$ 6.00	\$	66.00
33-34-24-23-0003	23431 IVYWOOD ST NW	\$ 60.	.00	\$ 6.00	\$	66.00
33-34-24-23-0005	23411 IVYWOOD ST NW	\$ 60.		\$ 6.00	\$	66.00
33-34-24-23-0008	23367 IVYWOOD ST NW	\$ 60.	.00	\$ 6.00	\$	66.00
33-34-24-23-0013	23309 IVYWOOD ST NW	\$ 60.	.00	\$ 6.00	\$	66.00
33-34-24-23-0014	3038 234TH LN NW	\$ 60.	.00	\$ 6.00	\$	66.00
33-34-24-23-0015	23374 IVYWOOD ST NW	\$ 60.	.00	\$ 6.00	\$	66.00
33-34-24-23-0016	23366 IVYWOOD ST NW	\$ 60.	.00	\$ 6.00	\$	66.00
33-34-24-23-0017	23352 IVYWOOD ST NW	\$ 60.	.00	\$ 6.00	\$	66.00
33-34-24-23-0020	23320 IVYWOOD ST NW	\$ 60.	.00	\$ 6.00	\$	66.00
33-34-24-23-0022	23307 JONQUIL ST NW	\$ 60.	.00	\$ 6.00	\$	66.00
33-34-24-23-0023	23323 JONQUIL ST NW	\$ 60.	.00	\$ 6.00	\$	66.00
33-34-24-23-0026	23355 JONQUIL ST NW	\$ 60.	.00	\$ 6.00	\$	66.00
33-34-24-23-0027	23369 JONQUIL ST NW	\$ 60.	.00	\$ 6.00	\$	66.00
33-34-24-23-0035	3073 234TH LN NW	\$ 60.	.00	\$ 6.00	\$	66.00
33-34-24-23-0041	23346 JONQUIL ST NW	\$ 60.	.00	\$ 6.00	\$	66.00
33-34-24-23-0042	23334 JONQUIL ST NW	\$ 60.	.00	\$ 6.00	\$	66.00
33-34-24-23-0045	23302 JONQUIL ST NW	\$ 60.	.00	\$ 6.00	\$	66.00
33-34-24-23-0047	23297 IVYWOOD ST NW	\$ 60.		\$ 6.00	\$	66.00
33-34-24-23-0048	23295 IVYWOOD ST NW	\$ 60.		\$ 6.00	\$	66.00
33-34-24-24-0009	2842 234TH AVE NW			6.00		66.00
33-34-24-24-0010	UNASSIGNED SITUS GOV			\$ 6.00		66.00
33-34-24-24-0014	23414 EIDELWEISS ST NW		.00	\$ 6.00	\$	66.00
33-34-24-24-0017	2892 234TH AVE NW		.00	\$ 6.00	\$	66.00
33-34-24-24-0019	2875 234TH LN NW		.00	\$ 6.00	\$	66.00
33-34-24-24-0022	2841 234TH LN NW		.00	\$ 6.00	\$	66.00
33-34-24-24-0023	2827 234TH LN NW		.00	\$ 6.00	\$	66.00
33-34-24-24-0030	23419 EIDELWEISS ST NW		.00	\$ 6.00	\$	66.00
33-34-24-24-0031	23427 EIDELWEISS ST NW		.00	\$ 6.00	\$	66.00
33-34-24-24-0033	23453 EIDELWEISS ST NW		.00	\$ 6.00	\$	66.00
33-34-24-24-0034	2834 234TH LN NW		.00	\$ 6.00	\$	66.00
33-34-24-31-0005	23140 GLADIOLA ST NW		.00	\$ 6.00	\$	66.00
33-34-24-31-0006	23152 GLADIOLA ST NW		.00	\$ 6.00	\$	66.00
33-34-24-31-0008	23176 GLADIOLA ST NW		.00	\$ 6.00	\$	66.00
33-34-24-31-0009	23188 GLADIOLA ST NW		.00	\$ 6.00	\$	66.00
33-34-24-31-0011	23214 GLADIOLA ST NW		.00	\$ 6.00	\$	66.00
33-34-24-31-0014	2954 233RD LN NW		.00	\$ 6.00	\$	66.00
33-34-24-31-0018	23169 GLADIOLA ST NW	\$ 60.	.00	\$ 6.00	\$	66.00

PID	ADDRESS	AMOUNT		10%	TOTAL	
33-34-24-31-0025	2909 233RD LN NW	\$ 60.00	\$	6.00	\$	66.00
33-34-24-31-0026	2897 233RD LN NW	\$ 60.00	\$	6.00	\$	66.00
33-34-24-31-0028	2873 233RD LN NW	\$ 60.00	\$	6.00	\$	66.00
33-34-24-31-0030	2813 232ND LN NW	\$ 60.00	\$	6.00	\$	66.00
33-34-24-31-0036	2868 233RD LN NW	\$ 60.00	\$	6.00	\$	66.00
33-34-24-31-0038	2814 232ND LN NW	\$ 60.00	\$	6.00	\$	66.00
33-34-24-31-0043	23171 FLORA ST NW	\$ 60.00	\$	6.00	\$	66.00
33-34-24-31-0048	23164 FLORA ST NW	\$ 60.00	\$	6.00	\$	66.00
33-34-24-31-0067	23121 EIDELWEISS ST NW	\$ 60.00	\$	6.00	\$	66.00
33-34-24-31-0069	23107 EIDELWEISS ST NW	\$ 60.00	\$	6.00	\$	66.00
33-34-24-31-0080	23168 DAHLIA ST NW	\$ 60.00	\$	6.00	\$	66.00
33-34-24-31-0083	2808 231ST LN NW	\$ 60.00	\$	6.00	\$	66.00
33-34-24-31-0086	2798 NW 232ND LANE GOV	\$ 60.00	\$	6.00	\$	66.00
33-34-24-31-0089	2816 233RD LN NW	\$ 60.00	\$	6.00	\$	66.00
33-34-24-31-0090	2802 233RD LN NW	\$ 60.00	\$	6.00	\$	66.00
33-34-24-31-0093	2827 233RD LN NW	\$ 60.00	\$	6.00	\$	66.00
33-34-24-31-0095	2851 233RD LN NW	\$ 60.00	\$	6.00	\$	66.00
33-34-24-32-0015	23109 KERRY ST NW	\$ 60.00	\$	6.00	\$	66.00
33-34-24-32-0019	23161 IVYWOOD ST NW	\$ 60.00	\$	6.00	\$	66.00
33-34-24-32-0025	23162 IVYWOOD ST NW	\$ 60.00	\$	6.00	\$	66.00
33-34-24-32-0027	23292 IVYWOOD ST NW	\$ 60.00	\$	6.00	\$	66.00
33-34-24-32-0028	23278 IVYWOOD ST NW	\$ 60.00	\$	6.00	\$	66.00
33-34-24-32-0029	23260 IVYWOOD ST NW	\$ 60.00	\$	6.00	\$	66.00
33-34-24-32-0031	3067 232ND LN NW	\$ 60.00	\$	6.00	\$	66.00
33-34-24-32-0033	23237 KERRY ST NW	\$ 60.00	\$	6.00	\$	66.00
33-34-24-32-0035	23255 KERRY ST NW	\$ 60.00	\$	6.00	\$	66.00
33-34-24-32-0039	23270 KERRY ST NW	\$ 60.00	\$	6.00	\$	66.00
33-34-24-32-0045	23222 KERRY ST NW	\$ 60.00	\$	6.00	\$	66.00
33-34-24-32-0046	23210 KERRY ST NW	\$ 60.00	\$	6.00	\$	66.00
33-34-24-32-0047	23198 KERRY ST NW	\$ 60.00	\$	6.00	\$	66.00
33-34-24-32-0049	23154 KERRY ST NW	\$ 60.00	\$	6.00	\$	66.00
33-34-24-32-0050	23291 IVYWOOD ST NW	\$ 60.00	\$	6.00	\$	66.00
33-34-24-32-0051	23283 IVYWOOD ST NW	\$ 60.00	\$	6.00	\$	66.00
33-34-24-32-0053	23259 IVYWOOD ST NW	\$ 60.00	\$	6.00	\$	66.00
33-34-24-32-0054	3038 232ND LN NW	\$ 60.00	\$	6.00	\$	66.00
33-34-24-32-0056	3060 232ND LN NW	\$ 60.00	\$	6.00	\$	66.00
33-34-24-32-0059	23187 KERRY ST NW	\$ 60.00	\$	6.00	\$	66.00
33-34-24-32-0060	23167 KERRY ST NW	\$ 60.00	\$	6.00	\$	66.00
33-34-24-33-0006	22905 LAKE GEORGE BLVD NW	\$ 60.00	\$	6.00	\$	66.00
33-34-24-33-0007	UNASSIGNED SITUS GOV	\$ 60.00			\$	66.00
33-34-24-33-0010	3085 BRIDGE ST NW	\$ 60.00	\$	6.00	\$	66.00
33-34-24-33-0014	23085 IVYWOOD ST NW	\$ 60.00		6.00	\$	66.00
33-34-24-33-0020	3036 230TH LN NW	\$ 60.00	\$	6.00	\$	66.00
33-34-24-33-0023	3070 230TH LN NW	\$ 60.00	\$	6.00	\$	66.00
33-34-24-33-0028	23094 IVYWOOD ST NW	\$ 60.00	\$	6.00	\$	66.00
33-34-24-33-0031	23058 IVYWOOD ST NW	\$ 60.00	\$	6.00	\$	66.00
33-34-24-33-0033	3061 230TH LN NW	\$ 60.00	\$	6.00	\$	66.00
33-34-24-33-0051	3112 BRIDGE ST NW	\$ 60.00	\$	6.00	\$	66.00
33-34-24-33-0053	23090 KERRY ST NW	\$ 60.00	\$	6.00	\$	66.00
33-34-24-33-0055	23081 KERRY ST NW	\$ 60.00	\$	6.00	\$	66.00
33-34-24-33-0056	23093 KERRY ST NW	\$ 60.00	\$	6.00	\$	66.00
33-34-24-34-0076	UNASSIGNED SITUS GOV	\$ 60.00	\$	6.00	\$	66.00
33-34-24-42-0010	2757 231ST LN NW	\$ 60.00	\$	6.00	\$	66.00
33-34-24-42-0012	2783 231ST LN NW	\$ 60.00	-	6.00	\$	66.00
33-34-24-42-0013	23173 DAHLIA ST NW	\$ 60.00	-	6.00	\$	66.00
33-34-24-42-0017	2768 231ST LN NW	\$ 60.00	_	6.00	\$	66.00

PID	ADDRESS	AMOUNT			<b>10%</b>	TOTAL	
33-34-24-42-0018	2780 231ST LN NW	\$	60.00	\$	6.00	\$	66.00
33-34-24-42-0019	2792 NW 231ST LANE GOV	\$	60.00	\$	6.00	\$	66.00
33-34-24-42-0020	2790 232ND LN NW	\$	60.00	\$	6.00	\$	66.00
33-34-24-42-0022	2770 232ND LN NW	\$	60.00	\$	6.00	\$	66.00
33-34-24-42-0026	2776 233RD LN NW	\$	60.00	\$	6.00	\$	66.00
33-34-24-42-0031	2743 232ND LN NW	\$	60.00	\$	6.00	\$	66.00
33-34-24-42-0032	2759 232ND LN NW	\$	60.00	\$	6.00	\$	66.00
33-34-24-42-0035	2791 232ND LN NW	\$	60.00	\$	6.00	\$	66.00
33-34-24-42-0036	2799 232ND LN NW	\$	60.00	\$	6.00	\$	66.00
33-34-24-42-0042	23179 ARROWHEAD ST NW	\$	60.00	\$	6.00	\$	66.00
33-34-24-42-0048	23255 ARROWHEAD ST NW	\$	60.00	\$	6.00	\$	66.00
33-34-24-42-0054	23329 ARROWHEAD ST NW	\$	60.00	\$	6.00	\$	66.00
33-34-24-42-0055	23335 ARROWHEAD ST NW	\$	60.00	\$	6.00	\$	66.00
33-34-24-42-0058	23341 ARROWHEAD ST NW	\$	60.00	\$	6.00	\$	66.00
33-34-24-42-0063	23118 BITTERSWEET ST NW	\$	60.00	\$	6.00	\$	66.00
33-34-24-42-0069	23165 ARROWHEAD ST NW	\$	60.00	\$	6.00	\$	66.00
33-34-24-42-0071	23141 NW ARROWHEAD STREET GOV		60.00	\$	6.00	\$	66.00
33-34-24-42-0072	23129 ARROWHEAD ST NW	\$	60.00	\$	6.00	\$	66.00
33-34-24-43-0050	2697 230TH CT NW		60.00	\$	6.00	\$	66.00
33-34-24-43-0057	2721 NW 230TH COURT GOV		60.00	\$	6.00	\$	66.00
33-34-24-43-0058	2723 230TH CT NW	\$	60.00	\$	6.00	\$	66.00
33-34-24-43-0059	2725 230TH CT NW		60.00	\$	6.00	\$	66.00
33-34-24-43-0064	2735 230TH CT NW		60.00	\$	6.00	\$	66.00
33-34-24-43-0066	2739 230TH CT NW		60.00	\$	6.00	\$	66.00
33-34-24-43-0067	2741 230TH CT NW		60.00	\$	6.00	\$	66.00
33-34-24-43-0068	2743 230TH CT NW		60.00	\$	6.00	\$	66.00
33-34-24-43-0070	2747 230TH CT NW		60.00	\$	6.00	\$	66.00
33-34-24-43-0073	2714 230TH COURT GOV	\$	60.00	\$	6.00	\$	66.00
33-34-24-43-0075	2728 230TH CT NW		60.00	\$	6.00	\$	66.00
33-34-24-43-0077	2732 230TH CT NW	\$	60.00	\$	6.00	\$	66.00
33-34-24-43-0078	2734 230TH CT NW	\$	60.00	\$	6.00	\$	66.00
33-34-24-43-0108	23051 ARROWHEAD ST NW	\$	60.00	\$	6.00	\$	66.00
33-34-24-43-0110	2761 229TH AVE NW	\$	60.00	\$	6.00	\$	66.00
33-34-24-43-0157	2754 230TH LN NW	\$	60.00	\$	6.00	\$	66.00
33-34-24-43-0160	2764 230TH LN NW	\$	60.00	\$	6.00	\$	66.00
33-34-24-43-0166	23014 BITTERSWEET ST NW	\$	60.00	\$	6.00	\$	66.00
33-34-24-43-0169	23030 BITTERSWEET ST NW	\$	60.00	\$	6.00	\$	66.00
33-34-24-43-0187	2766 231ST AVE NW	\$	60.00	\$	6.00	\$	66.00
33-34-24-43-0188	2762 231ST AVE NW	\$	60.00	\$	6.00	\$	66.00
33-34-24-43-0189	2760 NW 231ST AVE NW GOV		60.00	\$	6.00		66.00
33-34-24-43-0195	2765 230TH LN NW	\$	60.00	\$	6.00	\$	66.00
33-34-24-43-0196	2769 230TH LN NW	\$	60.00	\$	6.00	\$	66.00
33-34-24-43-0201	2761 231ST AVE NW	\$	60.00	\$	6.00	\$	66.00
33-34-24-43-0210	23092 BITTERSWEET ST NW	\$	60.00	\$	6.00	\$	66.00
33-34-24-43-0211	23100 BITTERSWEET ST NW	\$	60.00	\$	6.00	\$	66.00
33-34-24-43-0213	2625 230TH CT NW		60.00	\$	6.00	\$	66.00
33-34-24-43-0215	2617 NW 230TH COURT GOV		60.00	\$	6.00	\$	66.00
33-34-24-43-0218	2595 NW 230TH COURT GOV	\$	60.00	\$	6.00	\$	66.00
33-34-24-43-0222	2651 230TH CT NW		60.00	\$	6.00	\$	66.00
33-34-24-43-0224	2641 230TH CT NW		60.00	\$	6.00	\$	66.00
33-34-24-43-0226	2633 230TH CT NW		60.00	\$	6.00	\$	66.00
33-34-25-11-0003	7382 HILL AND DALE DR NW		60.00	\$	6.00	\$	66.00
33-34-25-11-0004	23640 NACRE ST NW		60.00	\$	6.00	\$	66.00
33-34-25-13-0002	23473 VARIOLITE ST NW		60.00	\$	6.00	\$	66.00
33-34-25-13-0003	23449 VARIOLITE ST NW		60.00	\$	6.00	\$	66.00
33-34-25-24-0005	23430 VARIOLITE ST NW		60.00	\$	6.00	\$	66.00
				Ŧ	2.00	. <b>.</b>	

PID	ADDRESS	AMOU	INT		10%	TOTAL	
33-34-25-31-0002	23114 VARIOLITE ST NW	\$	60.00	\$	6.00	\$	66.00
33-34-25-34-0003	7781 229TH AVE NW	\$	60.00	\$	6.00	\$	66.00
33-34-25-42-0002	23115 VARIOLITE ST NW	\$	60.00	\$	6.00	\$	66.00
33-34-25-43-0001	22951 VARIOLITE ST NW	\$	60.00	\$	6.00	\$	66.00
34-34-24-11-0004	1620 237TH AVE NW	\$	60.00	\$	6.00	\$	66.00
34-34-24-11-0005	1620 237TH AVE NW	\$	60.00	\$	6.00	\$	66.00
34-34-24-24-0006	23390 NIGHTINGALE ST NW	\$	60.00	\$	6.00	\$	66.00
34-34-24-31-0005	23224 NIGHTINGALE ST NW	\$	60.00	\$	6.00	\$	66.00
34-34-24-34-0007	2145 229TH AVE NW	\$	60.00	\$	6.00	\$	66.00
34-34-24-34-0008	22986 NIGHTINGALE ST NW	\$	60.00	\$	6.00	\$	66.00
34-34-24-34-0010	2077 229TH AVE NW	\$	60.00	\$	6.00	\$	66.00
34-34-25-11-0001	UNASSIGNED SITUS GOV	\$	60.00	\$	6.00	\$	66.00
34-34-25-12-0001	UNASSIGNED SITUS GOV	\$	60.00	\$	6.00	\$	66.00
34-34-25-13-0001	UNASSIGNED SITUS GOV	\$	60.00	\$	6.00	\$	66.00
34-34-25-14-0001	UNASSIGNED SITUS GOV	\$	60.00	\$	6.00	\$	66.00
34-34-25-31-0009	23207 SPRING HILL RD NW	\$	60.00	\$	6.00	\$	66.00
34-34-25-32-0003	7110 233RD AVE NW	\$	60.00	\$	6.00	\$	66.00
34-34-25-34-0003	23003 SPRING HILL RD NW	\$	60.00	\$	6.00	\$	66.00
34-34-25-34-0004	23055 SPRING HILL RD NW	\$	60.00	\$	6.00	\$	66.00
34-34-25-41-0001	UNASSIGNED SITUS GOV	\$	60.00	\$	6.00	\$	66.00
34-34-25-42-0001	UNASSIGNED SITUS GOV	\$	60.00	\$	6.00	\$	66.00
34-34-25-43-0003	UNASSIGNED SITUS GOV	\$	60.00	\$	6.00	\$	66.00
34-34-25-44-0004	UNASSIGNED SITUS GOV	\$	60.00	\$	6.00	\$	66.00
35-34-24-11-0009	23681 TAMARACK ST NW	\$	60.00	\$	6.00	\$	66.00
35-34-24-11-0014	873 235TH AVE NW	\$	60.00	\$	6.00	\$	66.00
35-34-24-12-0005	1054 237TH AVE NW	\$	60.00	\$	6.00	\$	66.00
35-34-24-13-0002	23420 TAMARACK ST NW	\$	60.00	\$	6.00	\$	66.00
35-34-24-14-0004	834 235TH AVE NW	\$	60.00	\$	6.00	\$	66.00
35-34-24-14-0005	854 235TH AVE NW	\$	60.00	\$	6.00	\$	66.00
35-34-24-14-0008	23323 REDWOOD CT NW	\$	60.00	\$	6.00	\$	66.00
35-34-24-14-0012	23415 TAMARACK ST NW	\$	60.00	\$	6.00	\$	66.00
35-34-24-14-0013	23391 TAMARACK ST NW	\$	60.00	\$	6.00	\$	66.00
35-34-24-21-0002	UNASSIGNED SITUS GOV	\$	60.00	\$	6.00	\$	66.00
35-34-24-22-0012	1524 237TH AVE NW	\$	60.00	\$	6.00	\$	66.00
35-34-24-22-0013	1562 237TH AVE NW	\$	60.00	\$	6.00	\$	66.00
35-34-24-23-0002	23474 NW DRAKE STREET GOV	\$	60.00	\$	6.00	\$	66.00
35-34-24-23-0004	23384 DRAKE ST NW	\$	60.00	\$	6.00	\$	66.00
35-34-24-23-0005	23340 DRAKE ST NW	\$	60.00	\$	6.00	\$	66.00
35-34-24-23-0008	23375 NW DRAKE ST NW GOV	\$	60.00		6.00		66.00
35-34-24-24-0002	1214 237TH AVE NW	\$	60.00			\$	66.00
35-34-24-32-0003	23222 DRAKE ST NW	\$	60.00		6.00	\$	66.00
35-34-24-32-0006	23261 DRAKE ST NW	\$	60.00		6.00	\$	66.00
35-34-24-32-0008	1463 231ST LN NW	\$	60.00	\$	6.00	\$	66.00
35-34-24-33-0001	1461 229TH AVE NW	\$	60.00	\$	6.00	\$	66.00
35-34-24-34-0005	23050 BLUEBIRD ST NW	\$	60.00	\$	6.00	\$	66.00
35-34-24-41-0003	23155 TAMARACK ST NW	\$	60.00	\$	6.00	\$	66.00
35-34-24-42-0002	23148 TAMARACK ST NW	\$	60.00	\$	6.00	\$	66.00
35-34-24-43-0011	23032 TAMARACK ST NW	\$	60.00	\$	6.00	\$	66.00
35-34-24-44-0002	901 229TH AVE NW	\$	60.00	\$	6.00	\$	66.00
35-34-24-44-0005	825 229TH AVE NW	\$	60.00	\$	6.00	\$	66.00
35-34-24-44-0006		\$ \$	60.00	\$ ¢	6.00	\$	66.00
35-34-24-44-0007	923 229TH AVE NW	\$	60.00	\$ \$	6.00	\$	66.00
35-34-25-11-0001 35-34-25-11-0005	23545 BRIDGESTONE RD NW 23540 BRIDGESTONE RD NW	\$ \$	60.00	<u></u> ት \$	6.00	\$ \$	66.00
35-34-25-11-0005	5632 AMBASSADOR BLVD NW	\$	60.00 60.00	<u></u> ծ \$	6.00	\$ \$	66.00 66.00
35-34-25-11-0007	UNASSIGNED SITUS GOV	\$ \$	60.00	Դ Տ	6.00 6.00	\$ \$	66.00
33-34-23-11-0010		φ	00.00	φ	0.00	φ	00.00

#### City of St. Francis Delinquent Storm Water Invoices-2023

Exhibit 2 County Fund #

PID	ADDRESS	AMOL	JNT	<b>10%</b>	TOTAL	
35-34-25-11-0012	23636 BRIDGESTONE RD NW	\$	60.00	\$ 6.00	\$	66.00
35-34-25-11-0014	5712 236TH AVE NW	\$	60.00	\$ 6.00	\$	66.00
35-34-25-12-0001	5821 236TH AVE NW	\$	60.00	\$ 6.00	\$	66.00
35-34-25-12-0002	5901 236TH AVE NW	\$	60.00	\$ 6.00	\$	66.00
35-34-25-12-0003	5915 236TH AVE NW	\$	60.00	\$ 6.00	\$	66.00
35-34-25-24-0001	UNASSIGNED SITUS GOV	\$	60.00	\$ 6.00	\$	66.00
35-34-25-32-0001	UNASSIGNED SITUS GOV	\$	60.00	\$ 6.00	\$	66.00
35-34-25-33-0002	6405 229TH AVE NW	\$	60.00	\$ 6.00	\$	66.00
35-34-25-33-0004	6295 229TH AVE NW	\$	60.00	\$ 6.00	\$	66.00
35-34-25-33-0005	UNASSIGNED SITUS GOV	\$	60.00	\$ 6.00	\$	66.00
36-34-24-14-0004	23462 UNIVERSITY AVE NW	\$	60.00	\$ 6.00	\$	66.00
36-34-24-14-0006	23350 UNIVERSITY AVE NW	\$	60.00	\$ 6.00	\$	66.00
36-34-24-14-0007	UNASSIGNED SITUS GOV	\$	60.00	\$ 6.00	\$	66.00
36-34-24-31-0002	421 231ST AVE NW	\$	60.00	\$ 6.00	\$	66.00
36-34-24-32-0001	633 229TH AVE NW	\$	60.00	\$ 6.00	\$	66.00
36-34-24-34-0004	445 229TH AVE NW	\$	60.00	\$ 6.00	\$	66.00
36-34-24-41-0001	23216 UNIVERSITY AVE NW	\$	60.00	\$ 6.00	\$	66.00
36-34-24-41-0002	23260 UNIVERSITY AVE NW	\$	60.00	\$ 6.00	\$	66.00
36-34-24-42-0003	331 231ST AVE NW	\$	60.00	\$ 6.00	\$	66.00
36-34-24-42-0005	23158 FLINTWOOD ST NW	\$	60.00	\$ 6.00	\$	66.00
36-34-24-42-0006	23214 FLINTWOOD ST NW	\$	60.00	\$ 6.00	\$	66.00
36-34-24-43-0002	231 229TH AVE NW	\$	60.00	\$ 6.00	\$	66.00
36-34-24-43-0003	UNASSIGNED SITUS GOV	\$	60.00	\$ 6.00	\$	66.00
36-34-24-43-0008	23034 GOLDENROD ST NW	\$	60.00	\$ 6.00	\$	66.00
36-34-25-11-0002	4920 AMBASSADOR BLVD NW	\$	60.00	\$ 6.00	\$	66.00
36-34-25-11-0008	23552 SALISH ST NW	\$	60.00	\$ 6.00	\$	66.00
36-34-25-11-0010	23631 SALISH ST NW	\$	60.00	\$ 6.00	\$	66.00
36-34-25-12-0005	5220 AMBASSADOR BLVD NW	\$	60.00	\$ 6.00	\$	66.00
36-34-25-14-0004	23375 SALISH ST NW	\$	60.00	\$ 6.00	\$	66.00
36-34-25-14-0007	23446 SALISH ST NW	\$	60.00	\$ 6.00	\$	66.00
36-34-25-14-0009	23366 SALISH ST NW	\$	60.00	\$ 6.00	\$	66.00
36-34-25-14-0010	23318 SALISH ST NW	\$	60.00	\$ 6.00	\$	66.00
36-34-25-21-0003	5224 AMBASSADOR BLVD NW	\$	60.00	\$ 6.00	\$	66.00
36-34-25-22-0004	5512 AMBASSADOR BLVD NW	\$	60.00	\$ 6.00	\$	66.00
36-34-25-31-0004	23157 BRIDGESTONE RD NW	\$	60.00	\$ 6.00	\$	66.00
36-34-25-33-0005	UNASSIGNED SITUS GOV	\$	60.00	\$ 6.00	\$	66.00
36-34-25-41-0003	23283 SALISH ST NW	\$	60.00	\$ 6.00	\$	66.00
36-34-25-41-0006	4856 232ND AVE NW	\$	60.00	\$ 6.00	\$	66.00

Total

\$ 52,680.00 \$ 5,268.00 \$ 57,948.00

#### City of St. Francis Delinquent Admin Citations & Escrows-2023

#### Exhibit 3 County Fund

PID	Parcel Address	Reason	Remaining	10%	Total
32-34-24-34-0030	3631 Bridge St NW	Code Enforcement	\$ 1,800.00	\$ 180.00	\$ 1,980.00
31-34-24-31-0014	4524 231st Ave NW	Code Enforcement	\$ 200.00	\$ 20.00	\$ 220.00
05-33-24-23-0050	3812 227th Ave NW	Code Enforcement	\$ 100.00	\$ 10.00	\$ 110.00
36-34-24-14-0004	23462 University Ave NW	Code Enforcement	\$ 9,000.00	\$ 900.00	\$ 9,900.00
35-34-24-34-0002	1221 229th Ave NW	Dangerous Dog Hearing	\$ 864.90	\$ 86.49	\$ 951.39
				\$ -	\$ -
				\$ -	\$ -
				\$ -	\$ -
				\$ -	\$ -
				\$ -	\$ -
				\$ -	\$ -
				\$ -	\$ -
				\$ -	\$ -
				\$ -	\$ -
				\$ -	\$ -

Total

\$11,964.90 \$1,196.49 \$13,161.39



# CITY COUNCIL AGENDA REPORT

TO:	Darcy Mulvihill, Finance Director
FROM:	Colette Baumgardner, Community Development Director
SUBJECT:	Special Assessment for 23462 University Ave Ext NW
DATE:	11-1-2023 for 11-6-2023 meeting

# **OVERVIEW**

In June 2023, significant code violations were reported to code enforcement at 23462 University Ave Ext NW. Staff has since issued citations against the property and has made multiple attempts to contact the property owner. The property owner has not responded to these requests. Staff presented these code violations to City Council on October 16, 2023 and is preparing next steps for abatement.

The property was sent a special assessment for the total of all citations to date. This assessment will be used to help pay for the upfront cost of the abatement.

The appeal received via mail indicates that the property owner is not familiar with citations and previous contact methods. Staff has reached out to the property owner at the updated contact information in the letter via phone and via mail and has not yet heard back.

It is important to the general welfare of the community for the property to be cleaned up. In order to the reduce the assessment to the property, it is critical for the property owner to make a reasonable plan to clean up the property for it to align with City Code. To date, staff has not received a plan. If no plan is presented, the assessed amount will be necessary to cover some of the initial costs of abatement.

A summary of attempted contacts is below.

- 6/27/2023 mailed notice to owner address and property
- 8/1/2023 site visit to property, knocked on door and taped notice to front door
- 8/1/2023 called number posted on property and left a voicemail
- 8/3/2023 mailed citation #1 to owner address and property
- 8/15/2023 mailed citation #2 to owner address and property
- 8/22/2023 called number posted on property and left a voicemail
- 9/5/2023 mailed citation #3 via certified mail to owner address and received confirmation of receipt
- 9/14/2023 called number posted on property and left a voicemail
- 9/14/2023 mailed citation #4 via certified mail to owner address and received confirmation of receipt
- 11/1/2023 called number on appeal for assessment and left a voicemail
- 11/1/2023 mailed a letter explaining the assessment

### ACTION TO BE CONSIDERED

Determine the assessment amount for the property.

# **ATTACHMENTS**

- 1. Appeal Request from October 27, 2023
- 2. Administrative Issue Notice 6/27/23
- 3. Administrative Citation #1 Dated 8/4/23
- 4. Administrative Citation #2 Dated 8/15/23
- 5. Administrative Citation #3 Dated 9/5/23
- 6. Administrative Citation #4 Dated 9/14/23
- 7. Select photos of conditions of property

RECEIVED OCT 30 Agenda Item # 7A.

City of St. Francis 10/み子/みのみろ

To whom this may concern:

In reguards to a letter that was mailed to me at 33462 University Ave Ext NW Bethel, MN 55605 I'd like to file an appeal for the following reasons:

I'm not sure if this is a mix-up of some kind or some kind of joke. In the letter it is stated as some kind of special assessment. I would like to know what special assessment is this? What authorizes the city to just give someone a \$9,000,° special assessment without any explanation or any details behind it? This is completely it ogical and quite abound. I'm just going to assume this was a mistake or mix-up and you can further discuss this matter with me, at your earliest convenience. I can be reach by phone (le12-201-3le17) + Trenton's cell number, or stop by for an in-person conversation. Thank you for your time and I look forward to hearing them you soon.

pomeauner

gate

Addness

Trenton Trovik 10.27.22

23462 University Are Extended NW Bethe, MN 55033



# **ADMINISTRATIVE NOTICE**

OPEN IMMEDIATELY TROVIK, TRENTON 17863 POTASSIUM ST NW RAMSEY, MN 55303 Issue Date: 6/27/2023

Regarding Address: 23462 UNIVERSITY AVE NW ST FRANCIS, MN 55070

This is an **Administrative Notice** issued under St. Francis City Code Chapter 2-11. If you correct the conditions leading to this **Notice** before the compliance date, there will be no further action. If the conditions are not corrected as of the compliance date, an **Administrative Citation** may be issued.

On 4/5/2022 and again on 6/27/2023, the following violations of St. Francis City Code were documented:

# Violation: Parking on Unapproved Surface

# City Code/ Summary: 10-68-20. Recreational camping vehicle, utility trailer, boat, unlicensed vehicle, storage and parking.

A. It is unlawful for any person to park or store a recreational camping vehicle, utility trailer, boat or unlicensed vehicle (operable) in the required setback area of any property.

B. Properties which are less than 9 acres in size and are zoned for or used for residential purposes, shall be limited to a maximum of three (3) Recreational Camping Vehicles, Utility Trailers, Boats or Unlicensed Vehicles (operable), or a combination thereof, stored outside of an accessory structure or attached garage:

1. All such vehicles must be parked on an approved parking surface. The approved parking surface shall apply to the entire area beneath, and extending 12 inches around the perimeter of the recreational camping vehicles, utility trailer, boat or unlicensed vehicle (operable).

2. A maximum of one (1) unlicensed vehicle (operable) shall be allowed on any property within a Residential District. This vehicle shall be parked according to the regulations listed in Section 10-72-02.

Action Required: Discontinue parking on the yard and park on approved parking surface or store in an enclosed building. You may have one (1) unlicensed, operable vehicle parked on an approved surface.

Compliance Date: 7/18/2023 Potential Initial Fine: \$100.00

# Violation: Refuse and Junk

#### City Code/ Summary: 8-2-1. Refuse, junk and nuisances

A. *Findings.* The Council finds that unregulated deposit and storage of junk and unregulated storage and non-mandatory collection of refuse are not only a potential, but immediate, habitat for rodents, the spread of noxious weeds and other hazardous conditions of decay which are unsanitary, unhealthy, and ecological blight. The Council further finds that such hazardous conditions must not only be halted in the future but also corrected for the present. The Council recognizes that the regulations, prohibitions and remedies provided for herein are bold steps but absolutely essential to the health of the residents and ecology of the community.

B. *Definitions*. The following term, as used in this Section, shall have the meanings stated:

1. **Refuse** means and includes all organic and inorganic:

(1) Material resulting from the manufacture, preparation of serving of food or food products;

(2) Spoiled, decayed or waste food from any source;

(3) Bottles, cans, glassware, paper or paper products, crockery, ashes, rags and discarded clothing;

(4) Tree, lawn or bush clippings and weeds;

(5) Furniture, household furnishings or appliances, or parts or components thereof; or

(6) Human or household waste of all kinds not included in any other portion of this definition.

2. **Junk** means and includes all:

(1) <u>Unregistered</u>, <u>unlicensed</u> or inoperable (including, but not limited to, the lack of component parts) motor vehicles, motorized vehicles or equipment, bicycles, boats, outboard motors, or trailers, or parts or components thereof;

(2) Inoperable (including, but not limited to, the lack of component parts) agricultural implements or parts or components thereof, machines and mechanical equipment of all kinds

or parts of components thereof, and by-products or waste from manufacturing operations of all kinds;

(3) Used lumber or waste demolition; or

(4) Felled trees and tree branches that are not immediately processed into lumber, wood for fuel, fence components, or other such ultimate use.

3. <u>Nuisance means and includes (1) maintaining or permitting a condition which</u> unreasonably annoys, injures or endangers the safety, health, morals, comfort or repose of any considerable number of members of the public; (2) interfering with obstructing or rendering dangerous for passage, any street, public right-of-way or waters used by the public; or (3) any other act or omission declared by law to be a public nuisance.

4. **Residential premises** mean any building consisting of any number of dwelling units, each with individual kitchen facilities, and in the case of multiple dwelling units in such building, each unit shall be considered "residential premises".

5. **Commercial premises** shall consist of two types: (1) any premises where a commercial, industrial or governmental enterprise of any kind is carried on where food is prepared or served from a central kitchen, including restaurants, clubs, churches, schools and health care facilities; or, (2) any premises where a commercial, industrial or governmental enterprise of any kind is carried on where food is not prepared or served.

C. *Refuse Storage*.

1. It is unlawful for any person to store refuse on residential or commercial premises, type (2), for a continuous period in excess of seven (7) days.

2. It is unlawful for any person to store refuse on commercial premises, type (1), for a continuous period in excess of ninety-six (96) hours.

3. It is unlawful to store organic refuse unless it is drained, wrapped (in paper or plastic) and placed in an impervious and leak-proof container with a tight-fitting cover.

D. Mandatory Collection of Refuse.

1. It is unlawful for each occupant of residential or commercial (of either type) premises to fail or refuse to subscribe for, receive and pay for (at going rates for the class of service) the refuse collection services of a garbage and refuse hauler licensed by the City.

2. It is unlawful for any person to obstruct a licensed garbage and refuse hauler in the performance of its duties.

3. If any person fails or refuses to comply with Section 8-2-1.E.1 of this Code, the City may, upon fifteen (15) days' notice in writing mailed to the owner of such premises at the address appearing on the tax rolls of the County, and as an additional and not alternate to any other remedy provided herein, subscribe and pay for the services of such hauler and certify all

costs to the County Auditor to be spread upon the tax rolls as a special assessment on the subject premises.

E. Junk Storage.

1. It is unlawful to park or store junk on any premises unless it is housed within a completely enclosed building or on duly licensed junk dealer premises.

2. If any person fails or refuses to comply with Subparagraph A of this Subdivision, the City may, upon fifteen (15) days' notice in writing mailed to the owner of such premises at the address appearing on the tax rolls, and as an additional and not alternate to any other remedy provided herein, physically remove the junk, dispose of it as valueless, and certify all costs thereof to the County Auditor to be spread upon the tax rolls as a special assessment on the subject property.

F. *Nuisance*. It is unlawful for any person to permit or maintain a nuisance upon any premises

Action Required: Store all parts, refuse and junk in an enclosed building or remove from property. This includes tires and all vehicle related parts.

Compliance Date: 7/18/2023 Potential Initial Fine: \$100.00

### **Violation: Failure to Register Rental Property**

#### City Code/ Summary: 4-6-2: Rental housing licensing

Every non-owner-occupied rental dwelling unit or owner-occupied dwelling with individual rooms or units being rented to a non-family member, and its premises used whole or in part as a home or residence, for a family or person, shall conform to the requirements of this Ordinance irrespective of when such building was constructed, altered or repaired.

No person, firm or corporation shall operate a rental dwelling unit without first having obtained a license to do so from the City as provided for in this Ordinance.

Action Required: Secure Rental Housing License as stipulated by city code. (Rental application is enclosed.) Compliance Date: 7/18/2023 Potential Initial Fine: \$100.00

Violation: Using RV as Living Quarters

#### City Code/Summary: 10-41-04. Dwelling unit restriction

A Except as may be expressly allowed by this Ordinance, no garage, tent, accessory building or motor home shall at any time be used as living quarters, temporarily or permanently. Tents, playhouses or similar structures may be used for play or recreational purposes on a temporary basis or occasionally.

B. Basements and cellars may be used as living quarters or rooms as a portion of the principal residential dwelling, only in conformance with the State Building Code.

#### Action Required: Discontinue living in RV as this is prohibited by City Code. Compliance Date: 7/18/2023 Potential Initial Fine: \$100.00

### **Violation: Business Use of Property**

#### City Code/Summary: 10-68-10 Home Occupations

All home occupations shall be further defined to distinguish permitted home occupations from interim home occupations and home extended businesses. Home occupations which are not specifically prohibited and fail to satisfy the permitted home occupation criteria shall require an interim use permit, as provided for in this Ordinance.

Action Required: If a home occupation is taking place or if property is being used as a commercial business, an application for approval must be completed. Please speak to Jodie in Community Development at 763-235-2309. Compliance Date: 7/18/2023 Potential Initial Fine: \$100.00

Please refer to the enclosed Administrative Citation Program brochure for more information regarding this notice. Also, refer to this brochure for instructions on applying for an extension of the compliance date if necessary. You can view the full city code online at stfrancismn.org/city-code/ or you can obtain a copy of the City Code Chapter 2-11 at St. Francis City Hall located at 23340 Cree Street NW, St. Francis, MN 55070.

Please note that if your property is not brought into compliance by the date listed above, the City may issue an **Administrative Citation** and/or access your property to abate or remedy the situation. If the city abates the violation, the penalty and all additional costs are immediately due. If unpaid, the penalty and abatement costs will be charged to your property taxes in the form of a Special Assessment.

\$100
\$200
\$500
\$1,000

5th Offense and Beyond: \$2,000

Please reach out to discuss your property as soon as possible. Contact Jodie with the Community Development Department with questions. 763-235-2309.



# **ADMINISTRATIVE CITATION**

Citation #23-4

Issue Date: 8/4/2023

OPEN IMMEDIATELY TROVIK, TRENTON 17863 POTASSIUM ST NW RAMSEY, MN 55303

Regarding Address: 23462 UNIVERSITY AVE NW ST FRANCIS, MN 55070

This is an Administrative Citation issued under St. Francis City Code Chapter 2-11. On 6/27/2023, you were issued an Administrative Notice due to the violation(s) present on your property. This Citation is being given because you failed to remedy the conditions leading to the Administrative Notice.

On 8/1/2023 the following violation(s) of St. Francis City Code was documented to continue to exist:

#### <u>Violation: Parking on unapproved surface</u> <u>City Code/ Summary: 10-68-20. Recreational camping vehicle, utility trailer, boat,</u> <u>unlicensed vehicle, storage and parking.</u>

A. It is unlawful for any person to park or store a recreational camping vehicle, utility trailer, boat or unlicensed vehicle (operable) in the required setback area of any property.

B. Properties which are less than 9 acres in size and are zoned for or used for residential purposes, shall be limited to a maximum of three (3) Recreational Camping Vehicles, Utility Trailers, Boats or Unlicensed Vehicles (operable), or a combination thereof, stored outside of an accessory structure or attached garage:

1. All such vehicles must be parked on an approved parking surface. The approved parking surface shall apply to the entire area beneath, and extending 12 inches around the perimeter of the recreational camping vehicles, utility trailer, boat or unlicensed vehicle (operable).

2. A maximum of one (1) unlicensed vehicle (operable) shall be allowed on any property within a Residential District. This vehicle shall be parked according to the regulations listed in Section 10-72-02.

Action Required: Discontinue parking on the yard and park on approved parking surface or store in an enclosed building. You may have one (1) unlicensed, operable vehicle parked on an approved surface.

Compliance Date: 8/10/2023 Fine Due: \$100.00

#### <u>Violation: Refuse and junk</u> <u>City Code/ Summary: 8-2-1. Refuse, junk ad nuisances</u>

A. *Findings.* The Council finds that unregulated deposit and storage of junk and unregulated storage and non-mandatory collection of refuse are not only a potential, but immediate, habitat for rodents, the spread of noxious weeds and other hazardous conditions of decay which are unsanitary, unhealthy, and ecological blight. The Council further finds that such hazardous conditions must not only be halted in the future but also corrected for the present. The Council recognizes that the regulations, prohibitions and remedies provided for herein are bold steps but absolutely essential to the health of the residents and ecology of the community.

B. *Definitions*. The following term, as used in this Section, shall have the meanings stated:

1. **Refuse** means and includes all organic and inorganic:

(1) Material resulting from the manufacture, preparation of serving of food or food products;

(2) Spoiled, decayed or waste food from any source;

(3) Bottles, cans, glassware, paper or paper products, crockery, ashes, rags and discarded clothing;

(4) Tree, lawn or bush clippings and weeds;

(5) Furniture, household furnishings or appliances, or parts or components thereof; or

(6) Human or household waste of all kinds not included in any other portion of this definition.

2. **Junk** means and includes all:

(1) Unregistered, unlicensed or inoperable (including, but not limited to, the lack of component parts) motor vehicles, motorized vehicles or equipment, bicycles, boats, outboard motors, or trailers, or parts or components thereof;

(2) Inoperable (including, but not limited to, the lack of component parts) agricultural implements or parts or components thereof, machines and mechanical equipment of all kinds or parts of components thereof, and by-products or waste from manufacturing operations of all kinds;

(3) Used lumber or waste demolition; or

(4) Felled trees and tree branches that are not immediately processed into lumber, wood for fuel, fence components, or other such ultimate use.

3. **Nuisance** means and includes (1) maintaining or permitting a condition which unreasonably annoys, injures or endangers the safety, health, morals, comfort or repose of any considerable number of members of the public; (2) interfering with obstructing or rendering dangerous for passage, any street, public right-of-way or waters used by the public; or (3) any other act or omission declared by law to be a public nuisance.

4. **Residential premises** means any building consisting of any number of dwelling units, each with individual kitchen facilities, and in the case of multiple dwelling units in such building, each unit shall be considered "residential premises".

5. **Commercial premises** shall consist of two types: (1) any premises where a commercial, industrial or governmental enterprise of any kind is carried on where food is prepared or served from a central kitchen, including restaurants, clubs, churches, schools and health care facilities; or, (2) any premises where a commercial, industrial or governmental enterprise of any kind is carried on where food is not prepared or served.

### C. Refuse Storage.

1. It is unlawful for any person to store refuse on residential or commercial premises, type (2), for a continuous period in excess of seven (7) days.

2. It is unlawful for any person to store refuse on commercial premises, type (1), for a continuous period in excess of ninety-six (96) hours.

3. It is unlawful to store organic refuse unless it is drained, wrapped (in paper or plastic) and placed in an impervious and leak-proof container with a tight-fitting cover.

### D. Mandatory Collection of Refuse.

1. It is unlawful for each occupant of residential or commercial (of either type) premises to fail or refuse to subscribe for, receive and pay for (at going rates for the class of service) the refuse collection services of a garbage and refuse hauler licensed by the City.

2. It is unlawful for any person to obstruct a licensed garbage and refuse hauler in the performance of its duties.

3. If any person fails or refuses to comply with Section 8-2-1.E.1 of this Code, the City may, upon fifteen (15) days' notice in writing mailed to the owner of such premises at the address appearing on the tax rolls of the County, and as an additional and not alternate to any other remedy provided herein, subscribe and pay for the services of such hauler and certify all costs to the County Auditor to be spread upon the tax rolls as a special assessment on the subject premises.

E. Junk Storage.

1. It is unlawful to park or store junk on any premises unless it is housed within a completely enclosed building or on duly licensed junk dealer premises.

If any person fails or refuses to comply with Subparagraph A of this Subdivision, the 2. City may, upon fifteen (15) days' notice in writing mailed to the owner of such premises at the address appearing on the tax rolls, and as an additional and not alternate to any other remedy provided herein, physically remove the junk, dispose of it as valueless, and certify all costs thereof to the County Auditor to be spread upon the tax rolls as a special assessment on the subject property.

F. *Nuisance*. It is unlawful for any person to permit or maintain a nuisance upon any premises

Action Required: Action Required: Store all parts, refuse and junk in an enclosed building or remove from property. This includes tires and all vehicle related parts.

Compliance Date: 8/10/2023 Fine Due: \$100.00

# **Violation: Failure to Register Rental Property**

City Code/ Summary: 4-6-2:

Every non-owner-occupied rental dwelling unit shall conform to the requirements of this Ordinance irrespective of when such building was constructed, altered or repaired. Nonowner occupied is residential structures in which the owner does not occupy units contained in the structure.

No person, firm or corporation shall operate a rental dwelling unit without first having obtained a license to do so from the City as provided for in this Ordinance.

Action Required: Secure Rental Housing License as stipulated by city code.

Compliance Date: 8/10/2023 **Fine Due:** \$100.00

#### **Violation: Using RV as Living Quarters** City Code/Summary: 10-41-04. Dwelling unit restriction

A Except as may be expressly allowed by this Ordinance, no garage, tent, accessory building or motor home shall at any time be used as living quarters, temporarily or permanently. Tents, playhouses or similar structures may be used for play or recreational purposes on a temporary basis or occasionally.

B. Basements and cellars may be used as living quarters or rooms as a portion of the principal residential dwelling, only in conformance with the State Building Code.

Action Required: Discontinue living in RV as this is prohibited by City Code.

Compliance Date: 8/10/2023 Fine Due: \$100.00

#### Violation: Business Use of Property

#### City Code/Summary: 10-68-10 Home Occupations

All home occupations shall be further defined to distinguish permitted home occupations from interim home occupations and home extended businesses. Home occupations which are not specifically prohibited and fail to satisfy the permitted home occupation criteria shall require an interim use permit, as provided for in this Ordinance.

Action Required: If a home occupation is taking place or if property is being used as a commercial business, an application for approval must be completed. Please speak to Jodie in Community Development at 763-235-2309.

Compliance Date: 8/10/2023 Fine Due: \$100.00

Total Fines Due: \$500.00 Payment Due: 8/10/2023 Payable to: City of St. Francis

Please refer to the enclosed Administrative Citation Program brochure for more information regarding this notice. Also, refer to this brochure for instructions on applying for an extension of the compliance date if necessary.

You can view the full code online

https://library.municode.com/mn/st.\_francis/codes/code\_of\_ordinances

or you can obtain a copy of the City Code Chapter 2-11 at St. Francis City Hall located at 23340 Cree Street NW, St. Francis, MN 55070.

Please note that payment does not satisfy the above required actions. If your property is not brought into compliance, subsequent citations can be issued. The City may access your property to abate the conditions leading to the violation. If unpaid, penalties and abatement costs will be charged to your property taxes in the form of a Special Assessment.

Contact the Community Development Department with questions. 763-753-2630



# **ADMINISTRATIVE CITATION**

2nd Citation #23-5

Issue Date: 8/15/2023

OPEN IMMEDIATELY TROVIK, TRENTON 17863 POTASSIUM ST NW RAMSEY, MN 55303

Regarding Address: 23462 UNIVERSITY AVE NW ST FRANCIS, MN 55070

This is an Administrative Citation issued under St. Francis City Code Chapter 2-11. On 6/27/2023, you were issued an Administrative Notice due to the violation(s) present on your property. This Citation is being given because you failed to remedy the conditions leading to the Administrative Notice.

On 8/14/2023 the following violation(s) of St. Francis City Code was documented to continue to exist:

#### <u>Violation: Parking on unapproved surface</u> <u>City Code/ Summary: 10-68-20. Recreational camping vehicle, utility trailer, boat,</u> unlicensed vehicle, storage and parking.

A. It is unlawful for any person to park or store a recreational camping vehicle, utility trailer, boat or unlicensed vehicle (operable) in the required setback area of any property.

B. Properties which are less than 9 acres in size and are zoned for or used for residential purposes, shall be limited to a maximum of three (3) Recreational Camping Vehicles, Utility Trailers, Boats or Unlicensed Vehicles (operable), or a combination thereof, stored outside of an accessory structure or attached garage:

1. All such vehicles must be parked on an approved parking surface. The approved parking surface shall apply to the entire area beneath, and extending 12 inches around the perimeter of the recreational camping vehicles, utility trailer, boat or unlicensed vehicle (operable).

2. A maximum of one (1) unlicensed vehicle (operable) shall be allowed on any property within a Residential District. This vehicle shall be parked according to the regulations listed in Section 10-72-02.

Action Required: Action Required: Discontinue parking on the yard and park on approved parking surface or store in an enclosed building. You may have one (1) unlicensed, operable vehicle parked on an approved surface.

Compliance Date: 8/22/2023 Fine Due: \$200.00

#### <u>Violation: Refuse and junk</u> <u>City Code/ Summary: 8-2-1. Refuse, junk ad nuisances</u>

A. *Findings.* The Council finds that unregulated deposit and storage of junk and unregulated storage and non-mandatory collection of refuse are not only a potential, but immediate, habitat for rodents, the spread of noxious weeds and other hazardous conditions of decay which are unsanitary, unhealthy, and ecological blight. The Council further finds that such hazardous conditions must not only be halted in the future but also corrected for the present. The Council recognizes that the regulations, prohibitions and remedies provided for herein are bold steps but absolutely essential to the health of the residents and ecology of the community.

B. *Definitions*. The following term, as used in this Section, shall have the meanings stated:

1. **Refuse** means and includes all organic and inorganic:

(1) Material resulting from the manufacture, preparation of serving of food or food products;

(2) Spoiled, decayed or waste food from any source;

(3) Bottles, cans, glassware, paper or paper products, crockery, ashes, rags and discarded clothing;

(4) Tree, lawn or bush clippings and weeds;

(5) Furniture, household furnishings or appliances, or parts or components thereof; or

(6) Human or household waste of all kinds not included in any other portion of this definition.

2. **Junk** means and includes all:

(1) Unregistered, unlicensed or inoperable (including, but not limited to, the lack of component parts) motor vehicles, motorized vehicles or equipment, bicycles, boats, outboard motors, or trailers, or parts or components thereof;

(2) Inoperable (including, but not limited to, the lack of component parts) agricultural implements or parts or components thereof, machines and mechanical equipment of all kinds or parts of components thereof, and by-products or waste from manufacturing operations of all kinds;

(3) Used lumber or waste demolition; or

(4) Felled trees and tree branches that are not immediately processed into lumber, wood for fuel, fence components, or other such ultimate use.

3. **Nuisance** means and includes (1) maintaining or permitting a condition which unreasonably annoys, injures or endangers the safety, health, morals, comfort or repose of any considerable number of members of the public; (2) interfering with obstructing or rendering dangerous for passage, any street, public right-of-way or waters used by the public; or (3) any other act or omission declared by law to be a public nuisance.

4. **Residential premises** means any building consisting of any number of dwelling units, each with individual kitchen facilities, and in the case of multiple dwelling units in such building, each unit shall be considered "residential premises".

5. **Commercial premises** shall consist of two types: (1) any premises where a commercial, industrial or governmental enterprise of any kind is carried on where food is prepared or served from a central kitchen, including restaurants, clubs, churches, schools and health care facilities; or, (2) any premises where a commercial, industrial or governmental enterprise of any kind is carried on where food is not prepared or served.

### C. Refuse Storage.

1. It is unlawful for any person to store refuse on residential or commercial premises, type (2), for a continuous period in excess of seven (7) days.

2. It is unlawful for any person to store refuse on commercial premises, type (1), for a continuous period in excess of ninety-six (96) hours.

3. It is unlawful to store organic refuse unless it is drained, wrapped (in paper or plastic) and placed in an impervious and leak-proof container with a tight-fitting cover.

### D. Mandatory Collection of Refuse.

1. It is unlawful for each occupant of residential or commercial (of either type) premises to fail or refuse to subscribe for, receive and pay for (at going rates for the class of service) the refuse collection services of a garbage and refuse hauler licensed by the City.

2. It is unlawful for any person to obstruct a licensed garbage and refuse hauler in the performance of its duties.

3. If any person fails or refuses to comply with Section 8-2-1.E.1 of this Code, the City may, upon fifteen (15) days' notice in writing mailed to the owner of such premises at the address appearing on the tax rolls of the County, and as an additional and not alternate to any other remedy provided herein, subscribe and pay for the services of such hauler and certify all costs to the County Auditor to be spread upon the tax rolls as a special assessment on the subject premises.

E. Junk Storage.

1. It is unlawful to park or store junk on any premises unless it is housed within a completely enclosed building or on duly licensed junk dealer premises.

If any person fails or refuses to comply with Subparagraph A of this Subdivision, the 2. City may, upon fifteen (15) days' notice in writing mailed to the owner of such premises at the address appearing on the tax rolls, and as an additional and not alternate to any other remedy provided herein, physically remove the junk, dispose of it as valueless, and certify all costs thereof to the County Auditor to be spread upon the tax rolls as a special assessment on the subject property.

F. *Nuisance*. It is unlawful for any person to permit or maintain a nuisance upon any premises

Action Required: Action Required: Store all parts, refuse and junk in an enclosed building or remove from property. This includes tires and all vehicle related parts.

**Compliance Date: 8/22/23** Fine Due: \$200.00

# **Violation: Failure to Register Rental Property**

City Code/ Summary: 4-6-2:

Every non-owner-occupied rental dwelling unit shall conform to the requirements of this Ordinance irrespective of when such building was constructed, altered or repaired. Nonowner occupied is residential structures in which the owner does not occupy units contained in the structure.

No person, firm or corporation shall operate a rental dwelling unit without first having obtained a license to do so from the City as provided for in this Ordinance.

Action Required: Secure Rental Housing License as stipulated by city code.

**Compliance Date: 8/22/2023** Fine Due: \$200.00

#### **Violation: Using RV as Living Quarters** City Code/Summary: 10-41-04. Dwelling unit restriction

A Except as may be expressly allowed by this Ordinance, no garage, tent, accessory building or motor home shall at any time be used as living quarters, temporarily or permanently. Tents, playhouses or similar structures may be used for play or recreational purposes on a temporary basis or occasionally.

B. Basements and cellars may be used as living quarters or rooms as a portion of the principal residential dwelling, only in conformance with the State Building Code.

Action Required: Discontinue living in RV as this is prohibited by City Code.

Compliance Date: 8/22/2023 Fine Due: \$200.00

#### Violation: Business Use of Property

#### City Code/Summary: 10-68-10 Home Occupations

All home occupations shall be further defined to distinguish permitted home occupations from interim home occupations and home extended businesses. Home occupations which are not specifically prohibited and fail to satisfy the permitted home occupation criteria shall require an interim use permit, as provided for in this Ordinance.

Action Required: If a home occupation is taking place or if property is being used as a commercial business, an application for approval must be completed. Please speak to Jodie in Community Development at 763-235-2309.

Compliance Date: 8/22/2023 Fine Due: \$200.00

Total Fines Due: \$1000.00 Payment Due: 8/23/2023 Payable to: City of St. Francis

Please refer to the enclosed Administrative Citation Program brochure for more information regarding this notice. Also, refer to this brochure for instructions on applying for an extension of the compliance date if necessary.

You can view the full code online

https://library.municode.com/mn/st.\_francis/codes/code\_of\_ordinances

or you can obtain a copy of the City Code Chapter 2-11 at St. Francis City Hall located at 23340 Cree Street NW, St. Francis, MN 55070.

Please note that payment does not satisfy the above required actions. If your property is not brought into compliance, subsequent citations can be issued. The City may access your property to abate the conditions leading to the violation. If unpaid, penalties and abatement costs will be charged to your property taxes in the form of a Special Assessment.

Contact the Community Development Department with questions. 763-753-2630



# **ADMINISTRATIVE CITATION**

3rd Citation #23-6

Issue Date: 9/5/2023

OPEN IMMEDIATELY TROVIK, TRENTON 17863 POTASSIUM ST NW RAMSEY, MN 55303

Regarding Address: 23462 UNIVERSITY AVE NW ST FRANCIS, MN 55070

This is an Administrative Citation issued under St. Francis City Code Chapter 2-11. On 6/27/2023, you were issued an Administrative Notice due to the violation(s) present on your property. This Citation is being given because you failed to remedy the conditions leading to the Administrative Notice.

The following violation(s) of St. Francis City Code was documented to continue to exist:

#### <u>Violation: Parking on unapproved surface</u> <u>City Code/ Summary: 10-68-20. Recreational camping vehicle, utility trailer, boat,</u> <u>unlicensed vehicle, storage and parking.</u>

A. It is unlawful for any person to park or store a recreational camping vehicle, utility trailer, boat or unlicensed vehicle (operable) in the required setback area of any property.

B. Properties which are less than 9 acres in size and are zoned for or used for residential purposes, shall be limited to a maximum of three (3) Recreational Camping Vehicles, Utility Trailers, Boats or Unlicensed Vehicles (operable), or a combination thereof, stored outside of an accessory structure or attached garage:

1. All such vehicles must be parked on an approved parking surface. The approved parking surface shall apply to the entire area beneath, and extending 12 inches around the perimeter of the recreational camping vehicles, utility trailer, boat or unlicensed vehicle (operable).

2. A maximum of one (1) unlicensed vehicle (operable) shall be allowed on any property within a Residential District. This vehicle shall be parked according to the regulations listed in Section 10-72-02.

Action Required: Action Required: Discontinue parking on the yard and park on approved parking surface or store in an enclosed building. You may have one (1) unlicensed, operable vehicle parked on an approved surface. Compliance Date: 9/11/2023 Fine Due: \$500.00

#### <u>Violation: Refuse and junk</u> City Code/ Summary: 8-2-1. Refuse, junk ad nuisances

A. *Findings.* The Council finds that unregulated deposit and storage of junk and unregulated storage and non-mandatory collection of refuse are not only a potential, but immediate, habitat for rodents, the spread of noxious weeds and other hazardous conditions of decay which are unsanitary, unhealthy, and ecological blight. The Council further finds that such hazardous conditions must not only be halted in the future but also corrected for the present. The Council recognizes that the regulations, prohibitions and remedies provided for herein are bold steps but absolutely essential to the health of the residents and ecology of the community.

B. *Definitions*. The following term, as used in this Section, shall have the meanings stated:

1. **Refuse** means and includes all organic and inorganic:

(1) Material resulting from the manufacture, preparation of serving of food or food products;

(2) Spoiled, decayed or waste food from any source;

(3) Bottles, cans, glassware, paper or paper products, crockery, ashes, rags and discarded clothing;

(4) Tree, lawn or bush clippings and weeds;

(5) Furniture, household furnishings or appliances, or parts or components thereof; or

(6) Human or household waste of all kinds not included in any other portion of this definition.

2. **Junk** means and includes all:

(1) Unregistered, unlicensed or inoperable (including, but not limited to, the lack of component parts) motor vehicles, motorized vehicles or equipment, bicycles, boats, outboard motors, or trailers, or parts or components thereof;

(2) Inoperable (including, but not limited to, the lack of component parts) agricultural implements or parts or components thereof, machines and mechanical equipment of all kinds or parts of components thereof, and by-products or waste from manufacturing operations of all kinds;

(3) Used lumber or waste demolition; or

(4) Felled trees and tree branches that are not immediately processed into lumber, wood for fuel, fence components, or other such ultimate use.

3. **Nuisance** means and includes (1) maintaining or permitting a condition which unreasonably annoys, injures or endangers the safety, health, morals, comfort or repose of any considerable number of members of the public; (2) interfering with obstructing or rendering dangerous for passage, any street, public right-of-way or waters used by the public; or (3) any other act or omission declared by law to be a public nuisance.

4. **Residential premises** means any building consisting of any number of dwelling units, each with individual kitchen facilities, and in the case of multiple dwelling units in such building, each unit shall be considered "residential premises".

5. **Commercial premises** shall consist of two types: (1) any premises where a commercial, industrial or governmental enterprise of any kind is carried on where food is prepared or served from a central kitchen, including restaurants, clubs, churches, schools and health care facilities; or, (2) any premises where a commercial, industrial or governmental enterprise of any kind is carried on where food is not prepared or served.

### C. Refuse Storage.

1. It is unlawful for any person to store refuse on residential or commercial premises, type (2), for a continuous period in excess of seven (7) days.

2. It is unlawful for any person to store refuse on commercial premises, type (1), for a continuous period in excess of ninety-six (96) hours.

3. It is unlawful to store organic refuse unless it is drained, wrapped (in paper or plastic) and placed in an impervious and leak-proof container with a tight-fitting cover.

### D. Mandatory Collection of Refuse.

1. It is unlawful for each occupant of residential or commercial (of either type) premises to fail or refuse to subscribe for, receive and pay for (at going rates for the class of service) the refuse collection services of a garbage and refuse hauler licensed by the City.

2. It is unlawful for any person to obstruct a licensed garbage and refuse hauler in the performance of its duties.

3. If any person fails or refuses to comply with Section 8-2-1.E.1 of this Code, the City may, upon fifteen (15) days' notice in writing mailed to the owner of such premises at the address appearing on the tax rolls of the County, and as an additional and not alternate to any other remedy provided herein, subscribe and pay for the services of such hauler and certify all costs to the County Auditor to be spread upon the tax rolls as a special assessment on the subject premises.

E. Junk Storage.

1. It is unlawful to park or store junk on any premises unless it is housed within a completely enclosed building or on duly licensed junk dealer premises.

If any person fails or refuses to comply with Subparagraph A of this Subdivision, the 2. City may, upon fifteen (15) days' notice in writing mailed to the owner of such premises at the address appearing on the tax rolls, and as an additional and not alternate to any other remedy provided herein, physically remove the junk, dispose of it as valueless, and certify all costs thereof to the County Auditor to be spread upon the tax rolls as a special assessment on the subject property.

F. *Nuisance*. It is unlawful for any person to permit or maintain a nuisance upon any premises

Action Required: Action Required: Store all parts, refuse and junk in an enclosed building or remove from property. This includes tires and all vehicle related parts.

Compliance Date: 9/11/2023 Fine Due: \$500.00

# **Violation: Failure to Register Rental Property**

City Code/ Summary: 4-6-2:

Every non-owner-occupied rental dwelling unit shall conform to the requirements of this Ordinance irrespective of when such building was constructed, altered or repaired. Nonowner occupied is residential structures in which the owner does not occupy units contained in the structure.

No person, firm or corporation shall operate a rental dwelling unit without first having obtained a license to do so from the City as provided for in this Ordinance.

Action Required: Secure Rental Housing License as stipulated by city code.

**Compliance Date: 9/11/2023** Fine Due: \$500.00

#### **Violation: Using RV as Living Quarters** City Code/Summary: 10-41-04. Dwelling unit restriction

A Except as may be expressly allowed by this Ordinance, no garage, tent, accessory building or motor home shall at any time be used as living quarters, temporarily or permanently. Tents, playhouses or similar structures may be used for play or recreational purposes on a temporary basis or occasionally.

B. Basements and cellars may be used as living quarters or rooms as a portion of the principal residential dwelling, only in conformance with the State Building Code.

Action Required: Discontinue living in RV as this is prohibited by City Code.

Compliance Date: 9/11/2023 Fine Due: \$500.00

#### Violation: Business Use of Property

#### City Code/Summary: 10-68-10 Home Occupations

All home occupations shall be further defined to distinguish permitted home occupations from interim home occupations and home extended businesses. Home occupations which are not specifically prohibited and fail to satisfy the permitted home occupation criteria shall require an interim use permit, as provided for in this Ordinance.

Action Required: If a home occupation is taking place or if property is being used as a commercial business, an application for approval must be completed. Please speak to Jodie in Community Development at 763-235-2309.

Compliance Date: 9/11/2023 Fine Due: \$500.00

Total Fines Due: \$2500.00 Payment Due: 9/11/2023 Payable to: City of St. Francis

Please refer to the enclosed Administrative Citation Program brochure for more information regarding this notice. Also, refer to this brochure for instructions on applying for an extension of the compliance date if necessary.

You can view the full code online

https://library.municode.com/mn/st.\_francis/codes/code\_of\_ordinances

or you can obtain a copy of the City Code Chapter 2-11 at St. Francis City Hall located at 23340 Cree Street NW, St. Francis, MN 55070.

Please note that payment does not satisfy the above required actions. If your property is not brought into compliance, subsequent citations can be issued. The City may access your property to abate the conditions leading to the violation. If unpaid, penalties and abatement costs will be charged to your property taxes in the form of a Special Assessment.

Contact the Community Development Department with questions. 763-753-2630



# **ADMINISTRATIVE CITATION**

4th Citation #23-7

Issue Date: 9/14/2023

OPEN IMMEDIATELY TROVIK, TRENTON 17863 POTASSIUM ST NW RAMSEY, MN 55303

Regarding Address: 23462 UNIVERSITY AVE NW ST FRANCIS, MN 55070

This is an Administrative Citation issued under St. Francis City Code Chapter 2-11. On 6/27/2023, you were issued an Administrative Notice due to the violation(s) present on your property. This Citation is being given because you failed to remedy the conditions leading to the Administrative Notice.

The following violation(s) of St. Francis City Code was documented to continue to exist:

#### <u>Violation: Parking on unapproved surface</u> <u>City Code/ Summary: 10-68-20. Recreational camping vehicle, utility trailer, boat,</u> <u>unlicensed vehicle, storage and parking.</u>

A. It is unlawful for any person to park or store a recreational camping vehicle, utility trailer, boat or unlicensed vehicle (operable) in the required setback area of any property.

B. Properties which are less than 9 acres in size and are zoned for or used for residential purposes, shall be limited to a maximum of three (3) Recreational Camping Vehicles, Utility Trailers, Boats or Unlicensed Vehicles (operable), or a combination thereof, stored outside of an accessory structure or attached garage:

1. All such vehicles must be parked on an approved parking surface. The approved parking surface shall apply to the entire area beneath, and extending 12 inches around the perimeter of the recreational camping vehicles, utility trailer, boat or unlicensed vehicle (operable).

2. A maximum of one (1) unlicensed vehicle (operable) shall be allowed on any property within a Residential District. This vehicle shall be parked according to the regulations listed in Section 10-72-02.

Action Required: Action Required: Discontinue parking on the yard and park on approved parking surface or store in an enclosed building. You may have one (1) unlicensed, operable vehicle parked on an approved surface. Compliance Date: 9/21/2023 Fine Due: \$1000.00

#### <u>Violation: Refuse and junk</u> City Code/ Summary: 8-2-1. Refuse, junk ad nuisances

A. *Findings.* The Council finds that unregulated deposit and storage of junk and unregulated storage and non-mandatory collection of refuse are not only a potential, but immediate, habitat for rodents, the spread of noxious weeds and other hazardous conditions of decay which are unsanitary, unhealthy, and ecological blight. The Council further finds that such hazardous conditions must not only be halted in the future but also corrected for the present. The Council recognizes that the regulations, prohibitions and remedies provided for herein are bold steps but absolutely essential to the health of the residents and ecology of the community.

B. *Definitions*. The following term, as used in this Section, shall have the meanings stated:

1. **Refuse** means and includes all organic and inorganic:

(1) Material resulting from the manufacture, preparation of serving of food or food products;

(2) Spoiled, decayed or waste food from any source;

(3) Bottles, cans, glassware, paper or paper products, crockery, ashes, rags and discarded clothing;

(4) Tree, lawn or bush clippings and weeds;

(5) Furniture, household furnishings or appliances, or parts or components thereof; or

(6) Human or household waste of all kinds not included in any other portion of this definition.

2. **Junk** means and includes all:

(1) Unregistered, unlicensed or inoperable (including, but not limited to, the lack of component parts) motor vehicles, motorized vehicles or equipment, bicycles, boats, outboard motors, or trailers, or parts or components thereof;

(2) Inoperable (including, but not limited to, the lack of component parts) agricultural implements or parts or components thereof, machines and mechanical equipment of all kinds or parts of components thereof, and by-products or waste from manufacturing operations of all kinds;

(3) Used lumber or waste demolition; or

(4) Felled trees and tree branches that are not immediately processed into lumber, wood for fuel, fence components, or other such ultimate use.

3. **Nuisance** means and includes (1) maintaining or permitting a condition which unreasonably annoys, injures or endangers the safety, health, morals, comfort or repose of any considerable number of members of the public; (2) interfering with obstructing or rendering dangerous for passage, any street, public right-of-way or waters used by the public; or (3) any other act or omission declared by law to be a public nuisance.

4. **Residential premises** means any building consisting of any number of dwelling units, each with individual kitchen facilities, and in the case of multiple dwelling units in such building, each unit shall be considered "residential premises".

5. **Commercial premises** shall consist of two types: (1) any premises where a commercial, industrial or governmental enterprise of any kind is carried on where food is prepared or served from a central kitchen, including restaurants, clubs, churches, schools and health care facilities; or, (2) any premises where a commercial, industrial or governmental enterprise of any kind is carried on where food is not prepared or served.

### C. Refuse Storage.

1. It is unlawful for any person to store refuse on residential or commercial premises, type (2), for a continuous period in excess of seven (7) days.

2. It is unlawful for any person to store refuse on commercial premises, type (1), for a continuous period in excess of ninety-six (96) hours.

3. It is unlawful to store organic refuse unless it is drained, wrapped (in paper or plastic) and placed in an impervious and leak-proof container with a tight-fitting cover.

### D. Mandatory Collection of Refuse.

1. It is unlawful for each occupant of residential or commercial (of either type) premises to fail or refuse to subscribe for, receive and pay for (at going rates for the class of service) the refuse collection services of a garbage and refuse hauler licensed by the City.

2. It is unlawful for any person to obstruct a licensed garbage and refuse hauler in the performance of its duties.

3. If any person fails or refuses to comply with Section 8-2-1.E.1 of this Code, the City may, upon fifteen (15) days' notice in writing mailed to the owner of such premises at the address appearing on the tax rolls of the County, and as an additional and not alternate to any other remedy provided herein, subscribe and pay for the services of such hauler and certify all costs to the County Auditor to be spread upon the tax rolls as a special assessment on the subject premises.

E. Junk Storage.

1. It is unlawful to park or store junk on any premises unless it is housed within a completely enclosed building or on duly licensed junk dealer premises.

If any person fails or refuses to comply with Subparagraph A of this Subdivision, the 2. City may, upon fifteen (15) days' notice in writing mailed to the owner of such premises at the address appearing on the tax rolls, and as an additional and not alternate to any other remedy provided herein, physically remove the junk, dispose of it as valueless, and certify all costs thereof to the County Auditor to be spread upon the tax rolls as a special assessment on the subject property.

F. *Nuisance*. It is unlawful for any person to permit or maintain a nuisance upon any premises

Action Required: Action Required: Store all parts, refuse and junk in an enclosed building or remove from property. This includes tires and all vehicle related parts.

Compliance Date: 9/21/2023 Fine Due: \$1000.00

# **Violation: Failure to Register Rental Property**

City Code/ Summary: 4-6-2:

Every non-owner-occupied rental dwelling unit shall conform to the requirements of this Ordinance irrespective of when such building was constructed, altered or repaired. Nonowner occupied is residential structures in which the owner does not occupy units contained in the structure.

No person, firm or corporation shall operate a rental dwelling unit without first having obtained a license to do so from the City as provided for in this Ordinance.

Action Required: Secure Rental Housing License as stipulated by city code.

**Compliance Date: 9/21/2023** Fine Due: \$1000.00

#### **Violation: Using RV as Living Quarters** City Code/Summary: 10-41-04. Dwelling unit restriction

A Except as may be expressly allowed by this Ordinance, no garage, tent, accessory building or motor home shall at any time be used as living quarters, temporarily or permanently. Tents, playhouses or similar structures may be used for play or recreational purposes on a temporary basis or occasionally.

B. Basements and cellars may be used as living quarters or rooms as a portion of the principal residential dwelling, only in conformance with the State Building Code.

Action Required: Discontinue living in RV as this is prohibited by City Code.

Compliance Date: 9/21/2023 Fine Due: \$1000.00

#### Violation: Business Use of Property

#### City Code/Summary: 10-68-10 Home Occupations

All home occupations shall be further defined to distinguish permitted home occupations from interim home occupations and home extended businesses. Home occupations which are not specifically prohibited and fail to satisfy the permitted home occupation criteria shall require an interim use permit, as provided for in this Ordinance.

Action Required: If a home occupation is taking place or if property is being used as a commercial business, an application for approval must be completed. Please speak to Jodie in Community Development at 763-235-2309.

Compliance Date: 9/21/2023 Fine Due: \$1000.00

Total Fines Due: \$5000.00 Payment Due: 9/21/2023 Payable to: City of St. Francis

Please refer to the enclosed Administrative Citation Program brochure for more information regarding this notice. Also, refer to this brochure for instructions on applying for an extension of the compliance date if necessary.

You can view the full code online

https://library.municode.com/mn/st.\_francis/codes/code\_of\_ordinances

or you can obtain a copy of the City Code Chapter 2-11 at St. Francis City Hall located at 23340 Cree Street NW, St. Francis, MN 55070.

Please note that payment does not satisfy the above required actions. If your property is not brought into compliance, subsequent citations can be issued. The City may access your property to abate the conditions leading to the violation. If unpaid, penalties and abatement costs will be charged to your property taxes in the form of a Special Assessment.

Contact the Community Development Department with questions. 763-753-2630











## 08/14/2023 14:14







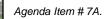
-

(A)

Agenda Item # 7A.









## 09/11/2023 14:47



# 09/11/2023 14:50









09/21/2023 08:59



### **CITY COUNCIL** AGENDA REPORT

то:	Mayor and Council	
FROM:	Kate Thunstrom, City Administrator	
SUBJECT:	Ordinance Update – Fee Schedule, First Reading	
DATE:	November 6, 2023	

#### **OVERVIEW:**

Annually Staff reviews fees in place to consider if the structure is still necessary, if we are in alignment with surrounding communities and that we are covering our costs. Additionally, there are fees which are identified in State Statute and costs to cover consultants for building, engineering and planning. Proposed changes to the 2024 Fee Schedule structure include the following:

- Potentially Dangerous and Dangerous Dog. Create a fee to address the ongoing cost of administration and the Police Department for situations involving a dangerous dog. This is standard in cities to have this fee to assist in the staffing time to handle these situations.
- Investigation. Updated to cover cost
- Finger Printing. Updated to cover cost
- Food Truck. There have been conversations to the State level that cities are charging an unnecessary fee. The Trucks are required to register with the State and the County and the city level is excessive and duplicative. Staff proposes removing
- Copies. Updated to include Police Department documentation and increases charge of copying and postage
- Micro Unit Inspection. Fee created to meet new requirements for allowing micro units
- Home Occupation (Permitted). Removed to align with city code updates
- Unsubsidized Access Charge. Removing the out of city excess charges for future hook up to city water and sewer. Requested by Council member
- Sewer Rates. Per the work session on 11/11/2022, staff has increased the utility fees to address the increased cost of plant management, chemicals and piping needs.
- Stormwater Fee. Per the work session on 3/27/2023, staff has increased the stormwater fee by \$1.00 per month and included a late fee to address the nearly 1/3 of the properties that require multiple notices.
- Water Rates. Per the work session on 11/11/2022, staff has increased the utility fees to address the increased cost of plant management, chemicals and piping needs.

#### TIMELINE:

1<sup>st</sup> Reading: November 6, 2023

2 <sup>nd</sup> Reading:	November 20, 2023
30-day public Comment:	December 1, 2023 (delayed due to holiday)
Effective:	January 1, 2024

#### ACTION TO BE CONSIDERED:

Motion to approve Ordinance 324 – Amending City Code 2-9-1 Fee schedule as proposed

Attachments:

- Ordinance 324 Amending City Code 2-9-1 Fee Schedule
- Exhibit A Fee Schedule

#### CITY OF ST. FRANCIS ST. FRANCIS, MN ANOKA COUNTY

#### **ORDINANCE 324**

#### AN ORDINANCE AMENDING SECTION 2-9-1 OF THE CITY CODE REGARDING THE FEE SCHEDULE

THE CITY OF ST. FRANCIS ORDAINS:

<u>Section 1.</u> Code Amended. That all previously adopted versions of the fee schedule are deleted and Section 2-9-1, Second Series shall hereby be added to read as established in Exhibit A.

<u>Section 2.</u> Effective Date. This Ordinance shall take effect thirty days after publication or as noted in the amendment.

PASSED AND ADOPTED BY THE CITY COUNCIL OF THE CITY OF ST. FRANCIS THIS 6<sup>TH</sup> DAY OF NOVEMBER, 2023.

APPROVED:

Joseph Muehlbauer Mayor of St. Francis

ATTEST:

Jennifer Wida City Clerk

#### 2-9-1. Fee schedule.

#### ADMINISTRATIVE FEES

ADMINISTRATIVE PENALTIES		
1 <sup>st</sup> Offense	\$100	
2 <sup>nd</sup> Offense	\$200	
3 <sup>rd</sup> Offense	\$500	
4 <sup>th</sup> Offense	\$1,000	
5 <sup>th</sup> Offense and beyond	\$2,000	
Administrative Hearing Fee	\$750	

ANIMAL FEES		
Administrative Fee	\$50/Day	
Pick up Service Fee		
- 8 a.m. to 6 p.m.	\$60/Hour	
- 6 p.m. to 8 a.m.	\$80/Hour	
Boarding Fee	\$25/Day	
Dog License	\$10/1-2 Year Vaccinations	
	\$15/3 Year Vaccinations	
Potentially Dangerous Dog Registration	<u>\$250/Year</u>	
Dangerous Dog Registrations	<u>\$500/Year</u>	
Kennel		
- Homebased	\$70/Year	
- Commercial	\$90/Year	
Chickens	\$120/One time	

AMUSEMENT AND RECREATION	
Amusement Machine	\$15/Location + \$15/Machine
Dance	
- Annual	\$100/Year
- Per Event	\$10/Event

BUSINESS AND SERVICE LICENSES		
Investigation Fee	\$ <u>50</u> 35	
Adult Entertainment Use	\$4,000/Year	
Bed and Breakfast Use	\$100/Year	
Sauna/Massage Parlors	\$2,000/Year	
Fireworks		
- Retail/Tent	\$50/Occurrence	
- Pyrotechnic Display	\$50/Occurrence	
Pawnbroker	\$1,000/Year + \$1.25 per Transaction	
Refuse Hauler	\$200/Year + \$50/Truck	
Massage Therapist	\$200/Year	

Taxicab	
- Driver License Fee	\$150/Year
- Operator License Fee	\$150/Year
Towing/Impound	\$150/Year
Finger Printing	\$15.00 per card/Customer Provides Fingerprint Card
Transient Merchant/Peddler	
- Week	\$50
- Month	\$150
- 60 Days	\$300
Food Truck - Year	<del>\$50/Calendar Year</del>
- Food Truck - Day	<del>\$10</del>
- Farmers Market – Season	<u>\$120</u>
- Farmers Market - Day	<u>\$20</u>
Excavations/Mining	
- Active Area Fee	\$50/Acre
- Inactive Area Fee	\$25/Acre
- Restoration Credit	\$25/Acre

COUNCIL/COMMISSION PAY		
City Council Per Diems Per Day	\$35 for four hours or less; \$70 for more than four hours	
<ul> <li>Special Council Meetings</li> <li>Council Retreats/Work Sessions</li> <li>Economic Development Authority Negotiations (EDA)</li> <li>League of MN Cities Functions</li> <li>Labor Negotiations</li> <li>Employee Interviews</li> <li>Mayor Only: <ul> <li>School/County Liaison</li> <li>MN Mayors Association</li> <li>Speaking Engagements and other Civic Org.</li> <li>Closing Property Acquisition</li> <li>Fire District Study Group</li> </ul> </li> </ul>	Prior Approval Required Prior Approval Required Prior Approval Required Mayor may appoint Council members to fulfill his obligations and approve attendance.	
Planning Commission - Chairman - Member	\$25/Meeting Paid Annually	
Park Commission - Chairman - Member	\$20/Meeting Paid Annually \$25/Meeting Paid Annually \$20/Meeting Paid Annually \$20/Meeting Paid Annually	
Economic Development Authority Upper Rum River Watershed—Resident Appointed by Council	\$20/Meeting Paid Annually \$20/Meeting Paid Annually	

DOCUMENT SERVICES	
Accident, Police, and Fire Reports	\$.25/Page; Over 100 Pages TBD

(Supp. No. 11)

Copies	\$.25/page
- Paper/Copied	\$ <u>40.00/ per drive</u>
- Thumb Drive <u>- videos or photos</u>	<u>\$40.00 minimum per video plus additional redaction</u>
<u>Body worn &amp; squad cam –redaction</u>	<u>fees and staff time.</u>
<ul> <li>Colored Copies of Photos</li> <li>Certificate of Survey (non-homeowner)</li> <li>City Council Agenda &amp; Minutes (mailed)</li> <li>Resident</li> <li>Non-Resident</li> <li>Planning/Park Commission Agenda &amp; Minutes (mailed)</li> </ul>	\$3/Page \$2/each \$25/Year <u>or\$5/weekly</u> \$25/Year + Postage <u>or\$10/weekly + Postage</u>
º Resident	\$12/Year
º Non-Resident	\$12/Year + Postage

GENERAL AND MISCELLANEOUS		
Election Filing Fee	\$5	
Mileage reimbursement for Personal	Current IRS Rate	
Notary	\$2/Document	
Public Nuisance Violation Administration Fee (assessable)	\$75/Occurrence	
Certify Delinquent Invoices (except utilities)	10% of Delinquency	
Certify Delinquent Utility Bills	10% of Delinquency	
Fire Department Charges	See Ordinance 138	
Fire Department - Burn Permit	\$10.00	
Returned Checks	\$30/Check	
Snowmobile Permit	\$15/Annual	
Special Assessment Administrative Fee	\$100	
Special Assessment Search	\$20/Each	

LIQUOR AND TOBACCO LICENSE	
Liquor License	
- 3.2% Malt—Off Sale	\$50/Year
- 3.2% Malt—Off Sale—Special Event	\$25/Event
- 3.2% Malt—On Sale	\$200/Year
- Club License	\$200/Year
- Wine License	\$200/Year
<ul> <li>Intoxicating Liquor—On Sale</li> </ul>	\$4,000/Year
<ul> <li>Intoxicating Liquor—Sunday Sales</li> </ul>	\$200/Year
- Investigation Fee:	
Single Application	\$200
<sup> </sup>	\$300
<sup>⁰</sup> Corporation	\$400
Tobacco License	\$150/Year

#### **BUILDING FEES**

BUILDING PERMIT BY EVALUATION	
\$1 to \$500	\$29.50
\$501 to \$2,000	\$28 for the first \$500 plus \$3.70 for each additional \$100 or fraction thereof, to and including \$2,000.
\$2,001 to \$25,000	\$83.50 for the first \$2,000 plus \$16.55 for each additional \$1,000 or fraction thereof, to and including \$25,000.
\$25,001 to \$50,000	\$464.15 for the first \$25,000 plus \$12 for each additional \$1,000 or fraction thereof, to and including \$50,000.
\$50,001 to \$100,000	\$764.15 for the first \$50,000 plus \$8.45 for each additional \$1,000 or fraction thereof, to and including \$100,000.
\$100,001 to \$500,000	\$1,186.65 for the first \$100,000 plus \$6.75 for each additional \$1,000 or fraction thereof, to and including \$500,000.
\$500,001 to \$1,000,000	\$3,886.65 for the first \$500,000 plus \$5.50 for each additional \$1,000 or fraction thereof, to and including \$1,000,000.
\$1,000,001 and up	\$6,636.65 for the first \$1,000,000 plus \$4.50 for each additional \$1,000 or fraction thereof.

Adopted valuation schedule for Building Permit fees. Fees for Building Permits include: 1) the fees as set forth in the fee schedule and 2) the surcharge required by Minnesota Statute 326b.148 or as amended.

Plan Review fee of 65% of the building permit fee for valuation-based building permits & all commercial permits. (Except as per MN Rules 1300.0160, Subp. 5 for similar plans after first submittal, a 25% plan review fee may be paid-residential valuation-based building permits only.)

BUILDING PERMIT—SET FEE	FEE	ESCROW/STATE FEE
Admin Zoning Fee for Permits	\$50	
Accessory Structures 200 sq. ft. and less	\$50 zoning permit	
Accessory Structure over 200 sq. ft	By valuation	State Surcharge
Basement Finishes Permit	\$140	State Surcharge
Building Demolition	\$110	\$500
Building Demolition—Commercial	By Valuation	\$1,000
Building Relocation Permit	\$110	Performance Security
		Required
Contractor Verification Fee	\$10	
Dock Permit	\$50	\$250
Driveway Permit—New & Replacement		
- Under 75' Length	\$50	\$250
- Over 75' Length	\$100	\$500
- Over 600' Length	\$350	\$2,000
<ul> <li>Parking Pad or Driveway Extension</li> </ul>	\$50	
Fence—Residential Only		
- 6' and under	\$50 Zoning Permit	
Fireplace	\$120	State Surcharge
Fuel Tank Removal	\$120	

Engineer's Review of Building Permit	\$154	
HVAC—Heating Installations	\$120	State Surcharge
HVAC—Air Conditioning	\$120	State Surcharge
Inspections—After Hours	\$70/Hour, minimum 2	
	hours	
Investigation Fee	Not to exceed permit fee	
Irrigation—Connected to City	\$75 back flow preventer	State Surcharge
Manufactured Home Setup	\$100	State Surcharge
Micro-Unit Inspection, per MN Rule 327.30	<u>\$100</u>	
On-Site Septic		
- Type I—IV	\$275	
- Type V	By cost incurred	
<ul> <li>Operating Permit</li> </ul>	\$125/Year	
- Soil Verification	\$120	
<ul> <li>Septic System Pumping Verification</li> </ul>	\$20	
Parking Lot—Commercial	\$120	\$1,000 + State Surcharge
Plan/Zone Review of Building Permit	\$195	
Plumbing	\$120	State Surcharge
Pools exceeding 5,000 gallon and 24" in depth	By Valuation	State Surcharge
Re-Inspection Fee	Not to exceed \$75/Trip	
Retaining Wall Over Four Feet	By Valuation	State Surcharge
Roofing—Residential Single-Unit Detached	\$120	State Surcharge
Roofing—Residential attached townhomes,	By Valuation	State Surcharge
twinhomes, and multifamily		
Siding—Residential Only	\$95	State Surcharge
Signs	\$120	State Surcharge
Solar—Residential/Commercial	\$120	State Surcharge
Water Softener Permit—Residential Only	\$75	State Surcharge
Water Heater—Residential Only	\$75	State Surcharge
Windows/Doors	\$120	State Surcharge
Commercial Buildings (Plumbing, Mechanical, Fire Alarm, etc.)	By Valuation	State Surcharge

• All commercial permits and anything not listed above will be based on valuation + plan review + State Surcharge.

- Permits over 180 days of inactivity are null and void with no refund.
- Permit extension not to exceed ½ permit fee and Building Inspector makes determination.

• No refund on plan review fees; maximum refund is 75% of total fee for permit fees; no refund for State Surcharge.

• STATE SURCHARGE collected in accordance with MN Statutes 326B.148.

NEW CONSTRUCTION/REMODEL ESCROW DEPOSITS	
Admin Escrow Fee/Non-Refundable \$250/per property	
3" Topsoil	\$1,000
Culvert \$1,500	
Curb Box and Meter	\$1,500
Driveway	\$3,000

Erosion Control	\$300—\$500	
Final Grading	\$500—\$1,500	
Litter/Debris Clean-Up	\$300—\$500	
Retaining Wall	\$30.00 per sq. ft.	
Sidewalk	\$12.00 per sq. ft.	
Sod/Seed	\$3,500	
Steps	\$12.00 per sq. ft.	
Swimming Pool Fence	\$1,500	
Street Cleaning	\$250	
Trees	\$750	

#### COMMUNITY DEVELOPMENT FEES

LAND AND PROPERTY USE	FEE	ESCROW/STATE FEE
Administrative Subdivision	\$350	\$2,000
Annexation	\$250	\$2,000
Appeal	\$200	\$1,000
Comprehensive Plan Amendment	\$450	\$2,000
Conditional Use Permit	\$350	\$2,000
Environmental Review	\$350	\$650
Excavation/Fill Permit (Admin)	\$100	\$250
Excavation/Fill Permit (IUP)	\$350	\$2,000
Home Occupation (IUP)	\$350	\$2,000
Home Occupation (Permitted)	<del>\$50</del>	
Interim Use Permit	\$350	\$2,000
Minor Subdivision	\$350	\$2,000
Ordinance Amendment	\$350	\$2,000
Planned Unit Development	\$350	\$2,000
Rental Housing Licensing		
- Single Family or First Unit	\$50	
- Each Additional Unit	\$15/Each	
- Late Fee Due 1/16	\$50	
- Late Fee Due 3/16	\$150	
- Conversion Fee	\$100	
- Re-Inspection Fee	\$25/Each Unit	
Sign Permit Zoning Review (Admin)	\$75	
Sign Permit Zoning Review (Full)	\$250	\$350
Sign Permit Zoning Review (Temporary)	\$25	
Sign Permit—Commercial	By Valuation	State Surcharge
Rezoning	\$350	\$2,000
Site and Building Plan Review (Admin)	\$100	\$250
Site and Building Plan Review (Full)	\$350	\$2,000
Street/Utility Easement Vacation	\$350	\$1,000
Subdivision		
- Sketch Plan	\$300	\$500
<ul> <li>Preliminary Plat (Rural)</li> </ul>	\$400	\$400 + \$125/Lot

	1	1 1
<ul> <li>Preliminary Plat (Urban)</li> </ul>	\$400	\$425 + \$175/Lot
- Final Plat	\$350	\$650
Temporary Habitat Permit	\$500	\$5,000
Temporary Outdoor Sales Permit/License	\$50	
Wetland		
<ul> <li>Replacement Plan Review with Plat</li> </ul>	\$350	\$650
<ul> <li>Replacement Plan and Excavation</li> </ul>	\$350	\$650
- Delineation	\$350	\$1,000
Vacant Building Registration Fee		
- First Year	\$125	
- Second Year Renewal	\$250	
- Third Year Renewal	\$350	
- Fourth Year Renewal	\$500	
<ul> <li>Fifth Year Renewal and Beyond</li> </ul>	\$700	
<ul> <li>Vacant Building Administration Fee</li> </ul>	\$100	
Variance Application	\$350	\$2,000
Park Dedication	2,500/Lot	
TIF Application/Business Subsidy	\$350	\$3,000

• Applicants are responsible for all costs incurred by City for consultant fees.

#### PUBLIC WORKS FEES

PARK AND FIELD	Resident	Non-Resident
Concession Stand	\$50/Event	\$100/Event
Ball Park Use—		
<ul> <li>Non-profit Organization</li> </ul>	\$150 - Annual Fee	
<ul> <li>Outside Organization</li> </ul>	\$100/Night for Season	\$200/Night for Season
• One Game Fee	\$40/Game	\$80/Game
Damage Deposit	\$50—Refundable	\$75—Refundable
Key Replacement	\$50/Each	\$50/Each
Football Field	\$40/Each	\$50/Each
Football Youth Program	\$60/Week per team	
Woodbury Gazebo Rental	\$80/Event	\$130/Event
Rink Rental for Reserved Time	\$30/Hour for afterhours	\$80/Hour for afterhours
	rental	rental
Restroom	\$30/Event	\$60/Event
Picnic Shelter	\$30/Event	\$60/Event
Soccer Youth Program	\$60/Week per team	
Soccer Field	\$40/Each	\$50/Each
Warming House	\$80/Event	\$130/Event

COMMUNITY CENTER	
Resident \$50/Event	
Non-Resident	\$100/Event
Damage Deposit \$150	
Late Key Return	\$25 if not returned within 2 business days of event

City Benefit	
- St. Francis Lions/Lioness	Damage Deposit +
- St. Francis Senior Citizens Group	Fees will be waived for these uses unless the Council
- St. Francis Area Jaycees	specifically determines that the fees should be
- St. Francis Youth Association	imposed.
(4-H, Scouts, Hockey, etc.)	
<ul> <li>St. Francis Ambassador Program</li> </ul>	
- St. Francis Area Chamber of Commerce	
- Other Government Agencies	
<ul> <li>Local Church Organizations</li> </ul>	Donations will be accepted for use of facility unless
<ul> <li>St. Francis Based Non-Profit</li> </ul>	Council specifically determines that the fees should be
Organizations	imposed.
Priority for Use in Event of Conflict	
- City of St. Francis	Based on earliest request if more than one applicant
<ul> <li>Non-Profit located with the City limits</li> </ul>	of the same class seeks conflicting dates.
<ul> <li>Residents (individuals or groups)</li> </ul>	
<ul> <li>Non-Profit located outside of City limits</li> </ul>	
<ul> <li>Non-Residents (individuals or groups)</li> </ul>	

EQUIPMENT AND STAFF USE		
One Ton Truck with Plow	\$55/Hour	
Belos with Attachment	\$55/Hour	
Crane Truck	\$60/Hour	
Electric Generator	\$60/Hour	
Grader	\$90/Hour	
Zero Turn Mower	\$50/Hour	
Pick Up Truck	\$40/Hour	
Tandem Axle Truck	\$90/Hour	
Tandem Axle Truck with Plow	\$110/Hour	
Tool Cat/Skid Steer w/Attachments	\$80/Hour	
Tractor with Loader or Attachments	\$60/Hour	
Pay Loader - Hourly equipment rates DO NOT include the cost of the operator or cost of fuel and gas.	\$90/Hour	
Staff Time	Two Times Step 8 of Their Pay Grade	

STREET AND ROADS	
Road Right-of-Way—Registration	\$35 + \$2,000 Escrow
Road Right-of-Way—Permit Application	\$150 + Consultant Fees
Street Opening	\$50 + bond or Deposit and Consultant Fees
Small Cell/Pole Attachment	\$500 per unit 1-5
	\$100 per unit 6+

#### UTILITY FEES

(Supp. No. 11)

- Created: 2023-04-27 10:18:20 [EST]

Access Charge		
- Sewer Equivalent Connection	\$4,284/Each	
- Water Equivalent Connection	\$3,060/Each	
Unsubsidized Access Charge (outside city limits)		
- Water Equivalent Connection		
	<del>\$8,568/Each Equivalent Unit</del>	
	\$6,120/Each equivalent Unit	
Truck Line Charge		
<ul> <li>Water Truck Line Availability</li> </ul>	\$2,956/Net developable acres	
<ul> <li>Sanitary Sewer Truck Line Availability</li> </ul>	\$4,150/Net developable acres	
Tapping and Connection Permits		
<ul> <li>Tapping and Water Connection</li> </ul>	\$125	
<ul> <li>Tapping and Sewer Connection</li> </ul>	\$125	
- Water Connection	\$50	
- Sewer Connection	\$50	
Water Meter Deposit Equipment		
- ¾"	\$465.15	
- 1" and Larger	Cost + 10%	
Water Shutoff/Disconnect	\$35	
7:00 a.m.—3:00 p.m.,	\$35	
Water Reconnect	The Disconnect and Reconnect fee for water shall be	
7:00 a.m.—3:00 p.m.	waived if a resident leaves for two consecutive	
	months during the time from October to March.	
Meter Repair (not removal or installation)	Time and Materials/\$50 minimum	
Curb Stop		
- Locate		
º Summer	\$25 minimum	
º Winter	\$50 minimum	
- Driveway Cover	Cost	
- Repair	Time and Materials with \$50 minimum	
- Box	Cost	
Hydrant and Gate Valve Repair	Time and Materials with \$50 minimum	
Hydrant Meter Deposit	\$800	
Non-Response to Tagging Notice	\$250/Month until resolved	
Unmetered Use of City Water	\$200/per occurrence	
Wells and Well based Irrigations	\$20	

SEWER RATES		
Monthly Base Fee	<del>\$21.2</del> 4 <u>\$21.66</u>	
Charge per 1,000 Gallons Used	<del>\$8.32</del>	
Sewer Users Only	Sewer Base Rate + 6,000 Gallons @ Water Rate	

• Winter residential sewer rates (November through April billings) are based on actual water consumption used for the month billed.

• Summer residential sewer rate (May through October billings) are based on the average of water consumption used for January, February, and March billings. If the winter water usage average is 3,000 gallons or less, the

consumption billed will be the actual usage up to a maximum of 3,000 gallons. Any average usage greater than the 3,000 gallons will be billed the actual usage up to the minimum average calculated.

• Note: Consumption amounts are not billed greater than actual usage.

STORMWATER	
Stormwater Rate	\$ <u>6</u> 5.00/Month per Parcel (\$ <del>60</del> 72/Year)
	\$10.00 Late fee, applied July 1 <sup>st</sup>
Grading/ESC Escrow	\$2,000 per gross acre or \$750 per SF or Twin family
	home. Whichever is greater.

WATER RATES	
Monthly Base Fee	<del>\$15.28</del> <u>\$16.04</u>
- MN State Test Fee	\$0.81
Charge per 1,000 Gallons Used per Equivalent	
Connection	
- 0—14,999	<del>\$4.73</del>
- 15,000—29,999	<del>\$4.96</del>
- 30,000—44,999	<del>\$5.72</del> <u>\$6.10</u> equivalent conn
- 45,000+	<del>\$6.81</del>
Bulk Water	
- System Access Charge	\$50
<ul> <li>Charge per 1,000 Gallons Used</li> </ul>	\$6.84

(Ord. 196, SS, 7-21-2014, eff. 8-24-2014; Ord. 201, SS, 6-05-2015, eff. 7-06-2015; Ord. 226, SS, 12-05-2016, eff. 1-09-2017; Ord. 230, SS, 9-5-2017; Ord. 235, SS, 12-4-2017; Ord. 241, § 1, 7-2-2018; Ord. 244, SS, 12-17-2018, eff. 1-16-2019; Ord. 248, SS, § 1(Exh. A), 5-20-2019; Ord. 256, SS, § 1(Exh. A), 12-2-2019; Ord. No. 267, SS, § 1(Exh. A), 12-7-2020, eff. 1-11-2021; Ord. 286, SS, 12-20-2021; Ord. No. 302, SS, § 1(Exh. A), 12-5-2022)



### CITY COUNCIL AGENDA REPORT

TO: Mayor and Council
FROM: Kate Thunstrom, City Administrator
SUBJECT: 2023 COLA
DATE: November 6, 2023

#### **OVERVIEW:**

At the Work Session on June 27, 2023, Council discussed the 2024 non-union cost of living increase. The work session packet included the following data;

#### COLA for 2024 for non-union employees

Several pieces of data are used to set the non-union rate. This includes reviewing the Governors salary cap, transitory inflation and consumer price index. It has been compared to bargaining units in the past, however that is difficult as those contracts provide other benefits that non-union staff do not receive beyond the COLA.

Here is what we know:

	Consumer Index	Transitionary	Governor	SF COLA
			Salary Cap	awarded
2021	4.7%	3.92%	1.2%	2.75
2022	8.0%	5.89%	6.2%	3.0
2023	5.8%	5.6%	7.7%	3.0
2024	Predi	ictions indicate 3.6% to 4	1.3%	

An issue that comes with not keeping up with general inflation is that our salary scales will fall behind and decrease our ability to be competitive when hiring. Several cities are in the process of conducting wage studies to ensure they are in a competitive market. St. Francis has not completed a wage study since 2007.

At that time, it was decided that a 3% COLA salary adjustment for non-union staff would be considered for the 2024 calendar year.

For disclosure, the City Administrator is considered part of the non-union staff.

#### ACTION TO BE CONSIDERED:

Motion to approve a 3% cost of living adjustment for non-union staff.



### CITY COUNCIL AGENDA REPORT

TO: Mayor and CouncilFROM: Kate Thunstrom, City AdministratorSUBJECT: Administrative Captain Hybrid PositionDATE: November 6, 2023

#### **OVERVIEW:**

Position was discussed throughout the financial planning process and within several work sessions. This position is a hybrid created to meet the needs of City Administration as well as the Fire Department.

#### As discussed on October 30<sup>th</sup>:

- Hire a shared Administrative Captain FTE position that would work to fill the needs of City Hall Administration and Fire.
- Position would be hired at a Grade 10, \$31.52 an hour, Exempt position (does not qualify for overtime pay)
- Budget considerations could be:
  - $\circ$  2024 seasonal position, funds from vacant PT assistant chief, Nowthen contract
  - 2025 seasonal position, funds from vacant PT assistant chief, Bethel contract, PS funds
- This position would be posted internally first, and if no response or qualified applicants it would be opened to public.
- This position will work a Tuesday through Friday, 10-hour day schedule.

#### ACTION TO BE CONSIDERED:

Council to approve the Position Description and authorize staff to release the position for hire.

#### Attachments:

• Position Description

#### City of ST. FRANCIS

#### **POSITION PROFILE**

<b>Effective Date:</b>	January 2024		
Position Title:	Administrative Captain	<u>Status:</u>	Exempt
Department:	Fire Department/Administration	<u>Approved:</u>	
Accountable to:	Fire Chief /Deputy Administrator-City Clerk		

#### **Primary Objectives**

This position serves as a supervisor for firefighters and general administrative support for both the fire department and city hall, under the direction of the Fire Chief and the Deputy Administrator-City Clerk. This position is responsible for supervision of personnel, apparatus, and equipment; coordinates fire department activities; provides supervision to firefighters; participates as a member of the management team; participates in Departmental training including instruction; responds to emergency incidents and assumes a leadership role, and carries out the duties of the Fire Chief in his/her absence as assigned.

#### **Supervision Received**

Works under the general and/or technical supervision of the Fire Chief and the Deputy Administrator-City Clerk.

#### **Supervision Exercised**

Performs varying forms of supervision and work direction for firefighters; as well as firefighters at the scene of an emergency.

#### **ESSENTIAL JOB FUNCTIONS:**

- Responds to phone and in-person inquiries; directs calls, takes messages, provides information and assistance or refers to another staff member as appropriate
- Community based communication facilitator for City Hall and Fire Department.
- Performs administrative support work including: typing letters and memos and council resolutions, scanning, copying, printing, faxing, and retrieving data or documents as needed.
- Responds to emergency incidents and serves in a command or supervisory role at the scene until relieved by a superior officer.
- Responds to all alarms, when necessary, assigned to his/her shift while on duty.
- Responds to emergency calls off duty in accordance with performance requirements.
- Assists with the management and administration of his/her assigned personnel, facilities, apparatus and equipment as assigned by the Fire Chief.
- Processes burn permits.

- Plans and assigns duties to employees under his/her command.
- Ensures adequate staffing and scheduling in accordance with Department policy and procedures, standard operating guidelines and orders of the Fire Chief.
- Prepares personnel, payroll, and activity reports for the Fire Chief.
- Plans, conducts and documents firefighter training as directed by the Fire Chief.
- Makes recommendations relating to hiring, transfer, suspension, promotion, discharge, assignments, rewards or discipline of subordinates.
- Maintains discipline.
- Establishes effective working relationship with others.
- Attends regular and assigned training as determined by superiors.
- Represents the Fire Department at local meetings, conferences and schools, as assigned.
- Performs other duties, as assigned or apparent, including firefighter duties as outlined in the Firefighter position description.
- Effective and respectful communication and interactions with other employees, supervisors, individuals from other organizations, and citizens.
- Carries out duties in conformance with Federal, State, County and City laws and ordinances.
- Assists Deputy Administrator-City Clerk and Deputy Clerk with elections and acts as an elections judge.
- Safety Committee representative for City Hall and Fire Department
- Assists in administrative projects from Department Heads at City Hall
- Assists with the City Newsletter

#### KNOWLEDGE, SKILLS, AND ABILITIES

- Considerable knowledge of standard office procedures, tools, equipment and practices.
- > Considerable ability to read, understand and follow policies and procedures.
- Considerable ability to operate standard office equipment, including a personal computer with word processing and spreadsheet software.
- Considerable ability to promote and provide excellent customer service, to communicate effectively and tactfully and to maintain effective working relationships with City staff, contacts from outside agencies and the public.
- > Considerable ability to organize and prioritize work
- > Considerable ability to prepare or generate accurate reports.
- Working ability to perform work that requires bending, crouching, lifting and carrying of files and pushing/pulling to retrieve documents and sitting to perform data entry for long periods of time.
- Ability to be assertive, but not demanding
- Train and evaluate firefighters
- General knowledge of building construction
- Principles of public education
- > Principles of emergency scene management including the MN Incident Management System.
- Principles, practices, and methods of fire prevention, comprehensive fire suppression, rescue, emergency medical and hazardous material services.
- Principles of supervision, management and administration including carrying out performance evaluations and scheduling.
- ▶ Pertinent Federal, State and local laws, codes, regulations, and ordinances.

- St. Francis Fire Department policies and procedures, and the City of St. Francis Emergency Management Procedure.
- > St. Francis Fire department training programs.
- City personnel policies and procedures.

#### **MINIMUM QUALIFICATIONS**

Meets all qualifications of Firefighter. Three (3) years of experience on the St. Francis Fire Department or equivalent experience approved by the Fire Chief. Current Minnesota Fire Service Certification Board. Firefighter I, Firefighter II, Current Minnesota EMSRB Certified Emergency Medical Technician. NFPA 472 Haz Mat Operations, Fire Instructor I, Associates Degree in a related field.



### CITY COUNCIL AGENDA REPORT

TO:	Mayor and Council
FROM:	Kate Thunstrom, City Administrator
SUBJECT:	City Hall Public Business Hours - Update
DATE:	November 6, 2023

#### **OVERVIEW:**

Discussion of updating City Hall hours in which we are open to the public occurred at the Work Session on October 30<sup>th</sup>

Council had a majority consensus to update the City Hall hours to include Friday for hours open to the public from 7 am to 11am beginning on January 2, 2024

#### City Hall public business hours will be as follows:

Monday through Thursday - 7 am to 5:30 pm

Friday 7 am to 11 am

- Fridays will have limited staff with the ability to receive documentation and transfer technical needs to the appropriate person to be managed on Monday
- The Building Official currently works on Friday mornings for field inspections and limited office time.
- Two existing staff have identified that they are interested in an updated schedule of Monday – Thursday 7 am to 4:30 pm and Friday 7 am to 11 am.
- Additional staff may have an opportunity to change schedule, and will be reviewed on a case-by-case basis to ensure there is adequate staff to meet the full Monday through Thursday operation hours.

#### ACTION TO BE CONSIDERED:

Council to update the public City Hall hours to include Friday.