CITY OF SOUTH JORDAN PLANNING COMMISSION MEETING AGENDA

CITY COUNCIL CHAMBERS





Notice is hereby given that the South Jordan City Planning Commission will hold a Planning Commission Meeting on Tuesday, February 27, 2024, in the City Council Chambers, located at 1600 W. Towne Center Drive, South Jordan, Utah with an electronic option via Zoom phone and video conferencing. Persons with disabilities who may need assistance should contact the City Recorder at least 24 hours prior to this meeting.

In addition to in-person attendance, individuals may join via phone or video, using Zoom. Note, attendees joining virtually may make public comments through video conferencing, and participant must have their video on and working to speak. Attendees who wish to present photos or documents to the Planning Commission must attend in person. Those who join via phone may listen, but not comment.

In the event the electronic portion of the meeting is disrupted in any way that the City in its sole discretion deems inappropriate, the City reserves the right to immediately remove the individual(s) from the meeting and, if needed, end virtual access to the meeting. Reasons for removing an individual or ending virtual access to the meeting include but are not limited to the posting of offensive pictures, remarks, or making offensive statements, disrespectful statements, or actions, and other any action deemed inappropriate.

Ability to participate virtually is dependent on an individual's internet connection. To ensure comments are received regardless of technical issues, please have them submitted in writing to City Planner, Greg Schindler, at gschindler@sjc.utah.gov by 3:00 p.m. on the day of the meeting.

Instructions on how to join the meeting virtually are below.

Join South Jordan Planning Commission Electronic Meeting February 27, 2024 at 6:30 p.m.

- Join on any device that has internet capability.
- Zoom link, Meeting ID and Meeting Password will be provided 24 hours prior to meeting start time.
- Zoom instructions are posted https://www.sjc.utah.gov/254/Planning-Commission

THE MEETING WILL BEGIN AT 6:30 P.M. AND THE AGENDA IS AS FOLLOWS:

- A. WELCOME AND ROLL CALL Commission Chair Michele Hollist
- B. MOTION TO APPROVE AGENDA
- C. APPROVAL OF THE MINUTES
 - C.1. February 13, 2023 Planning Commission Meeting Minutes
- D. STAFF BUSINESS
- E. COMMENTS FROM PLANNING COMMISSION MEMBERS
- F. SUMMARY ACTION
- G. ACTION

H. ADMINISTRATIVE PUBLIC HEARINGS

H.1. DAYBREAK NORTH STATION MULTI-FAMILY #1 SUBDIVISION 2ND AMENDMENT

Address: Lots 138 through 156 and Lots 166 & 177

File No: PLPLA202300217 Applicant: LHM Real Estate

H.2. DAYBREAK VILLAGE 15 PLAT 1 PRELIMINARY SUBDIVISION

Address: 6652 W Lake Avenue File No: PLPP202300191

Applicant: Perigee Consulting on behalf of Miller Family Real Estate

H.3. HARVEST POINTE WEST PRELIMINARY SUBDIVISION

Address: 3773 W South Jordan Parkway

File No: PLPP202300141 Applicant: Jeff Seaman

H.4. HARVEST POINTE WEST TOWNHOMES SITE PLAN APPLICATION

Address: 3773 W South Jordan Parkway

File No: PLSPR202300053 Applicant: Jeff Seaman

I. LEGISLATIVE PUBLIC HEARINGS

I.1. WALMER REZONE

Address: 10593 S 3200 W File No: PLZBA202400014

Applicant: High Country Homes & Development, Inc.

J. OTHER BUSINESS

ADJOURNMENT

CERTIFICATE OF POSTING

STATE OF UTAH)

: §

COUNTY OF SALT LAKE)

I, Cindy Valdez, certify that I am the duly appointed City Deputy Recorder of South Jordan City, State of Utah, and that the foregoing Planning Commission Agenda was faxed or emailed to the media at least 24 hours prior to such meeting, specifically the Deseret News, Salt Lake Tribune and the South Valley Journal. The Agenda was also posted at City Hall, on the City's website www.sjc.utah.gov and on the Utah Public Notice Website www.pmn.utah.gov.

Dated this 22nd day of February, 2024. Cindy Valdez South Jordan City Deputy Recorder

CITY OF SOUTH JORDAN ELECTRONIC PLANNING COMMISSION MEETING COUNCIL CHAMBERS February 13, 2024

Present: Chair Michele Hollist, Commissioner Nathan Gedge, Commissioner Steven

Catmull, Commissioner Laurel Bevans, Commissioner Ray Wimmer,

Commissioner Sam Bishop, Assistant City Attorney Greg Simonsen, City Planner Greg Schindler, Deputy City Recorder Cindy Valdez, GIS Coordinator Matt Jarman, IT Director Jon Day, Meeting Transcriptionist Diana Baun, Council

Member Kathie Johnson

Others:

Absent:

6:30P.M.

REGULAR MEETING

A. WELCOME AND ROLL CALL - Chair Michele Hollist

Chair Hollist welcomed everyone to the Electronic Planning Commission Meeting and shared that Commissioners Sam Bishop and Ray Wimmer were given their Oaths of Office just prior to the meeting tonight by the Deputy City Recorder, Cindy Valdez.

B. PLANNING COMMISSION TRAINING

B.1. Planning Commission Training – Powers and Duties of the Planning Commission

City Planner Greg Schindler reviewed his prepared presentation and training (Attachment A).

Assistant City Attorney Greg Simonsen shared his part of the training presentation.

C. MOTION TO APPROVE AGENDA

Commissioner Gedge motioned to amend tonight's agenda to switch the order of Items B and C, to allow the approval of tonight's agenda prior to training. Chair Hollist seconded the motion; vote was unanimous in favor.

Commissioner Bevans motioned to approve tonight's agenda as amended above. Chair Hollist seconded the motion; vote was unanimous in favor.

D. APPROVAL OF THE MINUTES

D.1. January 23, 2024 - Planning Commission Meeting Minutes

Commissioner Bevans motioned to approve the January 23, 2024 Planning Commission Meeting Minutes as published. Chair Hollist seconded the motion; vote was unanimous in favor.

E. PLANNING COMMISSION BUSINESS

E.1. Elect Planning Commission Chair and Vice Chair for 2024

Commissioner Bevans nominated Commissioner Hollist as Chair for 2024. Commissioner Gedge seconded the motion; vote was unanimous in favor.

Commissioner Catmull nominated Commissioner Bevans as Vice Chair for 2024. Chair Hollist seconded the motion; vote was unanimous in favor.

E.2. Choose Planning Commission Representative for Architectural Review Committee

Commissioners discussed the duties and meeting times, with Commissioner Wimmer volunteering to fill the role.

Commissioner Bevans nominated Commissioner Wimmer as the representative for the Architectural Review Committee. Chair Hollist seconded the motion; vote was unanimous in favor.

F. STAFF BUSINESS

City Planner Greg Schindler shared there might be two items for the next meeting.

G. COMMENTS FROM PLANNING COMMISSION MEMBERS

Chair Hollist gave a brief review of the City Council Work Session on February 6, 2024, and Commissioner Bevans gave a brief review of the City Council Meeting from the same night.

Commissioner Gedge shared he will gone the first week of March, and both Chair Hollist and Commissioner Bevans will be out of town during Spring Break.

H. SUMMARY ACTION – None

I. ACTION – None

J. ADMINISTRATIVE PUBLIC HEARINGS – None

K. LEGISLATIVE PUBLIC HEARINGS – *None*

L. OTHER BUSINESS - None

ADJOURNMENT

Chair Hollist motioned to adjourn the February 13, 2024 Planning Commission Meeting. Commissioner Gedge seconded the motion; vote was unanimous in favor.

The February 13, 2024 Planning Commission Meeting adjourned at 7:53 p.m.

Meeting Date: 02-27-2024

SOUTH JORDAN CITY PLANNING COMMISSION REPORT

Issue: DAYBREAK NORTH STATION MULTI-FAMILY #1 SUBDIVISION 2nd AMENDMENT

Address: Lots 138 through 156 and Lots 166 & 177

File No: PLPLA202300217
Applicant: LHM Real Estate

Submitted By: Greg Schindler, City Planner

Chris Clinger, Senior Engineer

Staff Recommendation (Motion Ready): Approve File No. PLPLA202300217

BACKGROUND

ACREAGE 1.345 Acres

CURRENT LU DESIGNATION Stable Neighborhood (SN)

CURRENT ZONING PC
CURRENT USE Vacant

STANDARDS FOR SUBDIVISION AMENDMENT REVIEW

The Planning Commission shall receive comment at a public hearing regarding the proposed subdivision amendment. The Planning Commission may approve the amendment if it finds good cause to amend the subdivision, and the amendment complies with City Code Chapter 16.14, other City ordinances, and sanitary sewer and culinary water requirements. The Planning Commission may only deny the amendment if there is no good cause for amending the subdivision and the proposed amendment does not meet all provisions of City Code Chapter 16.14, other City ordinances, and sanitary sewer and culinary water requirements.

ANALYSIS

Larry H. Miller Real Estate has filed an application to amend the Daybreak North Station Multi-Family #1 Subdivision which was originally recorded at the Salt Lake County Recorder's Office on August 4, 2021. This subdivision was amended for the first time in June of 2022. This proposed amendment, if approved, will accomplish the following:

1. Make minor adjustments to interior property lines of lots 138 through 156 and lots 166 through 177 in order to match the dimensions of the townhome product that will be constructed on these lots.

There will be no increase or decrease to the number of lots in the subdivision.

STAFF FINDINGS, CONCLUSIONS & RECOMMENDATIONS:

Findings:

- Good cause exists for the amendment since the lot dimensions must be able to accommodate the footprint of the future structures and their minimum setback requirements.
- The proposed amendment meets all of the provisions of South Jordan Municipal Code Section 16.14 in regards to amendments to subdivisions.
- The proposed amendment is consistent with the PC zone and Kennecott Master Subdivision requirements.
- All State subdivision amendment review requirements have been followed.

Conclusions:

 The proposed amended subdivision remains consistent with both the Community Structure Plan and Daybreak Development Plan.

Recommendation:

 Based on the Findings and Conclusion listed above, Staff recommends that the Planning Commission take comments at the public hearing and approve the subdivision amendment, unless, during the hearing, facts are presented that contradict these findings or new facts are presented, either of which would warrant further investigation by staff.

FISCAL IMPACT:

None.

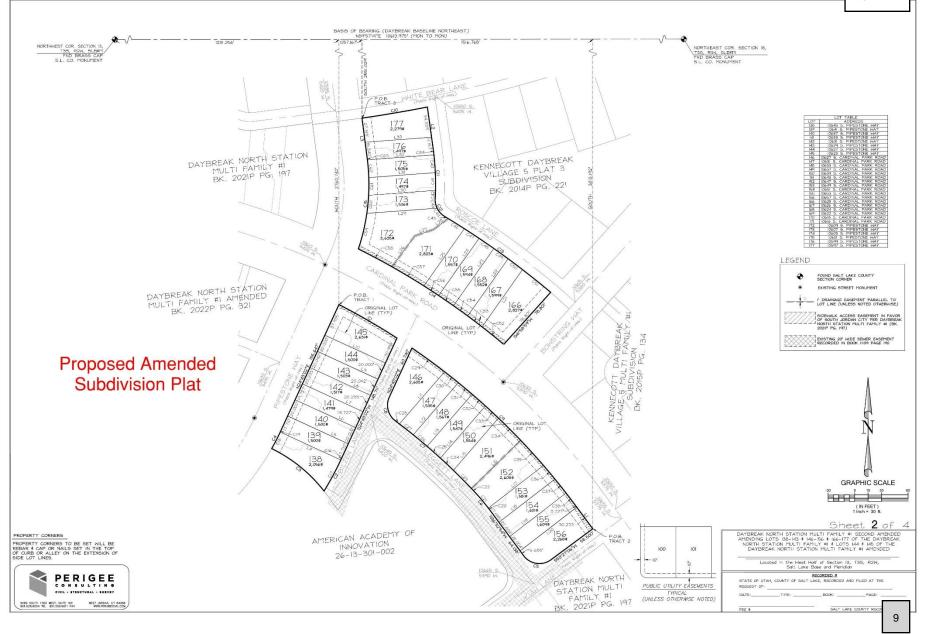
ALTERNATIVES:

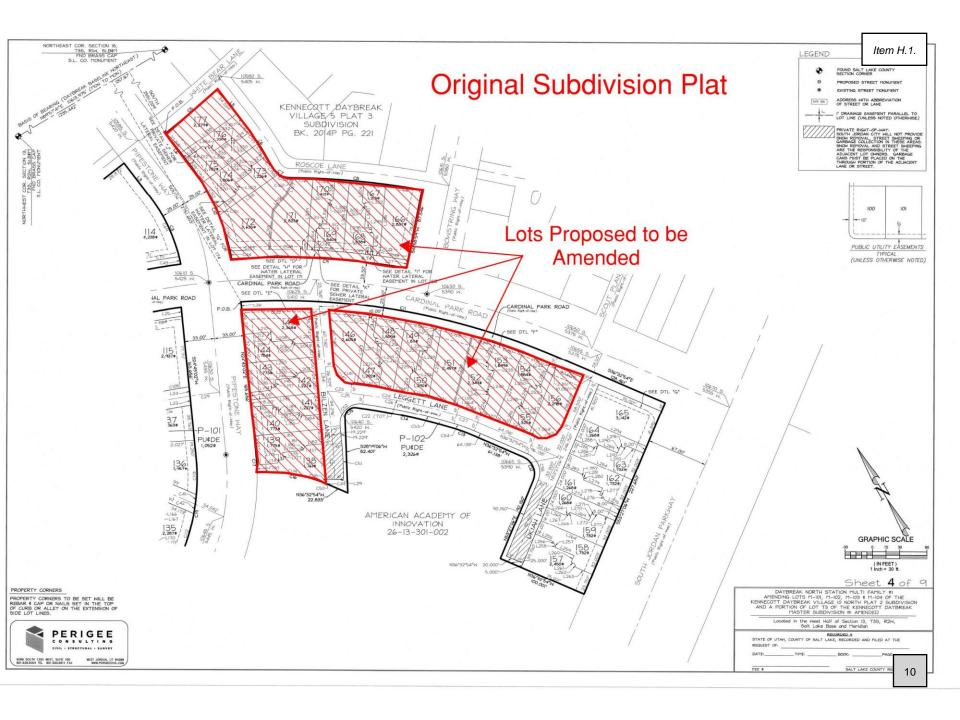
- Approve the subdivision amendment.
- Deny the subdivision amendment.
- Schedule the application for a decision at some future date.

SUPPORT MATERIALS:

- Aerial Map
- Original Recorded Plat
- Proposed Amended Plat







SOUTH JORDAN CITY PLANNING COMMISSION REPORT

Issue: DAYBREAK VILLAGE 15 PLAT 1

PRELIMINARY SUBDIVISION

Location: Approximately 6650 West 11540 South, bounded by Lake Avenue to the north,

Meadow Grass Drive to the south, Watercourse Road to the west and Flying Fish

Meeting Date: 02-27-2024

Drive to the east.

Project No: PLPP202300191

Applicant: Perigee Consulting on behalf of Miller Family Real Estate

Submitted By: Greg Schindler, City Planner

Chris Clinger, Senior Engineer

Staff Recommendation (Motion Ready): Approve Project No. PLPP202300191 subject to the following:

1. That all South Jordan City requirements are met prior to recording the plat.

STANDARDS FOR SUBDIVISION REVIEW

The Planning Commission shall receive public comment at a public hearing regarding the proposed subdivision. The Planning Commission may approve, approve with conditions or if the proposed subdivision does not meet City ordinances or sanitary sewer or culinary water requirements, deny the preliminary subdivision plat application.

BACKGROUND

ACREAGE 17.119 Acres

CURRENT ZONING Planned Community (PC)

CURRENT USE Vacant

Perigee Consulting on behalf of Miller Family Real Estate, has filed an application for preliminary subdivision Daybreak Village 15 Plat 1. The applicant is requesting the South Jordan Planning Commission review and approve the 17.119 acres subdivision containing 20 residential lots, 1 park lots (P-Lot), 1 civic lot (C-Lot) and associated public and private rights-of-way.

The residential density of this proposal is 1.1 units per acre (gross density) and 9.7 units per acre (net density), which is consistent with the P-C zone and adopted Community Structure Plan for Daybreak. The proposed lot sizes range from 1,841 sq. ft. to 10,949 sq. ft. with an average lot size of 4,469 sq. ft. The proposed subdivision proposes a variety of lot types, including townhomes, twin homes and single family detached.

Lot C-101 will be the site of a new elementary school already under review by the City.

STAFF FINDINGS, CONCLUSIONS & RECOMMENDATIONS:

Findings:

- The Daybreak Community Structure Plan designates this area as Village.
- Section 17.72.020 describes the Village Land Use Designation as follows: "This
 category is designed for medium density mixed use development that includes
 residential (single and multi-family), office, commercial, industrial, public/semipublic
 and recreation/open space uses, without a predetermined emphasis on any single use.
 This category may accommodate gross residential density of twenty five (25) units per
 acre."
- All PC zone and Kennecott Master Subdivision requirements will be met regarding the preliminary subdivision plat.
- All State and Local subdivision review requirements have been followed.
- The proposal meets all City ordinances and complies with the General Plan.
- All lots in the proposed subdivision will have culinary water (South Jordan City) and sanitary sewer available (South Valley Sewer District).

Conclusions:

The proposed subdivision is consistent with both the Daybreak Community Structure
 Plan the South Jordan General Plan and meets the standards of review for subdivisions in the P-C zone.

Recommendation:

 Based on the Findings and Conclusion listed above, Staff recommends that the Planning Commission take comments at the public hearing and approve the Subdivision, unless, during the hearing, facts are presented that contradict these findings or new facts are presented, either of which would warrant further investigation by staff.

FISCAL IMPACT:

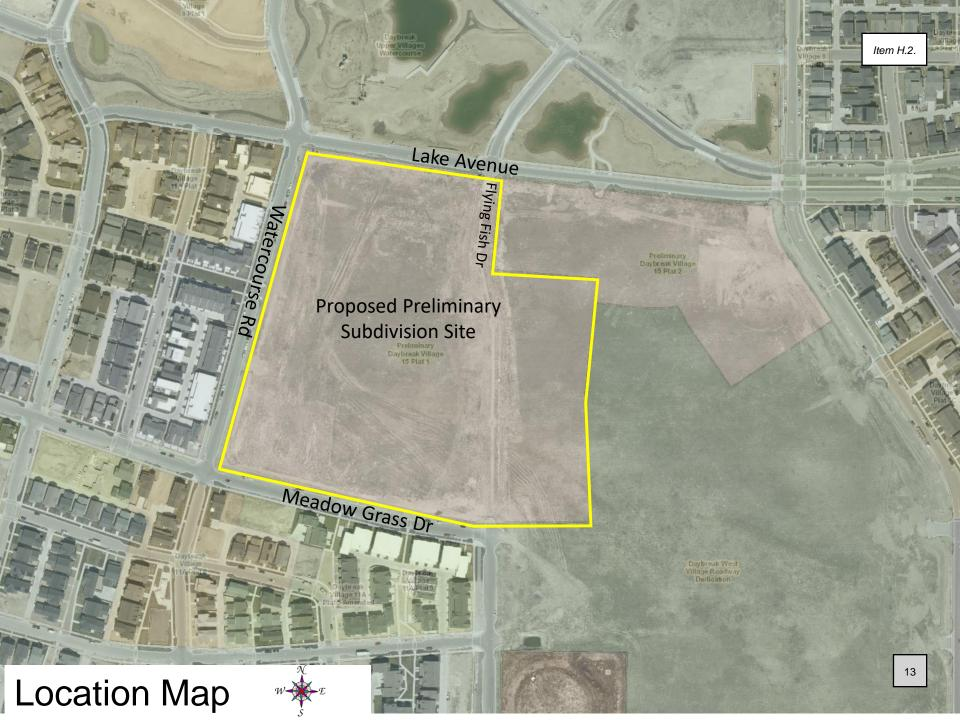
Minimal.

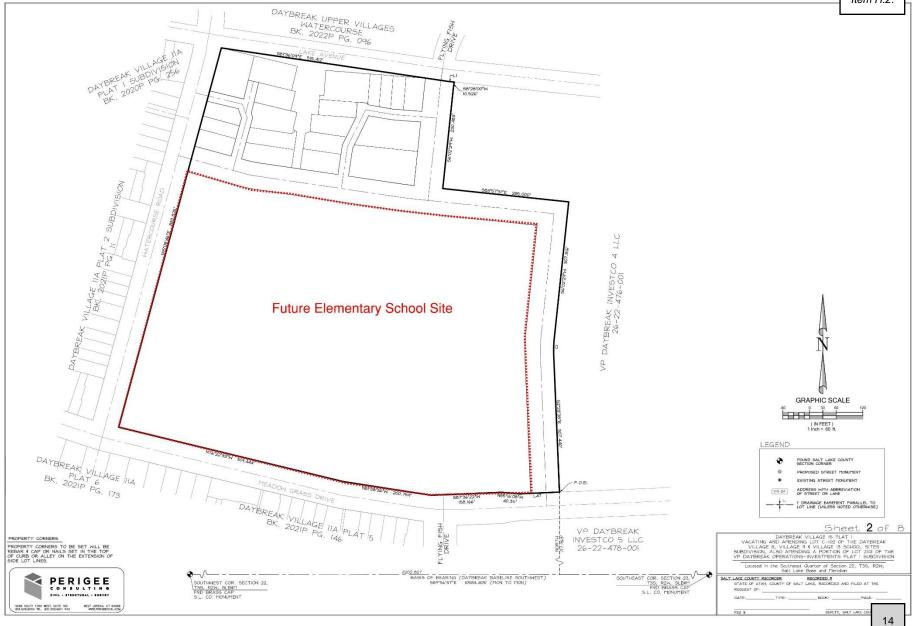
ALTERNATIVES:

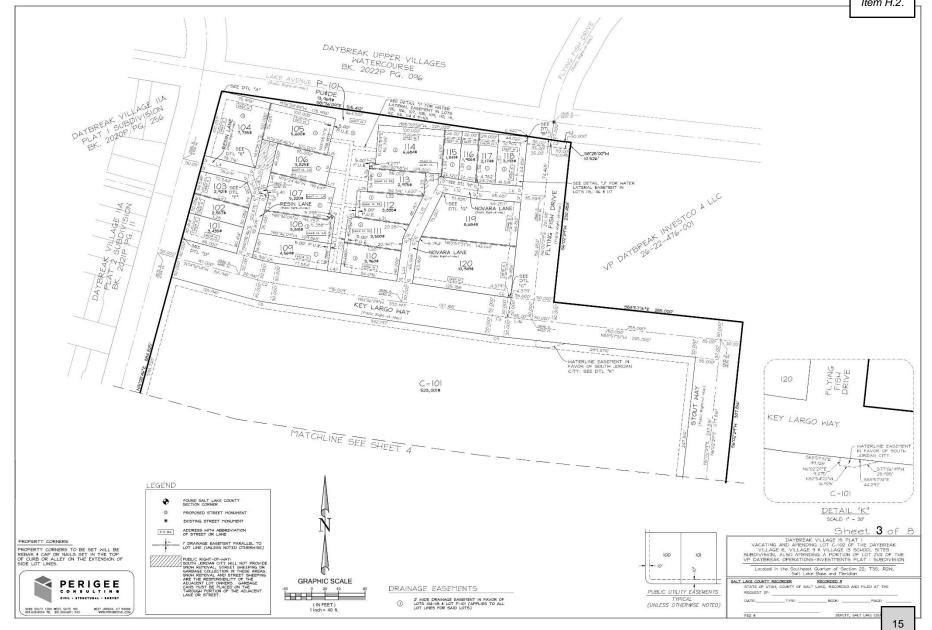
- Approve the preliminary subdivision.
- Deny the preliminary subdivision.
- Schedule the application for a decision at some future date.

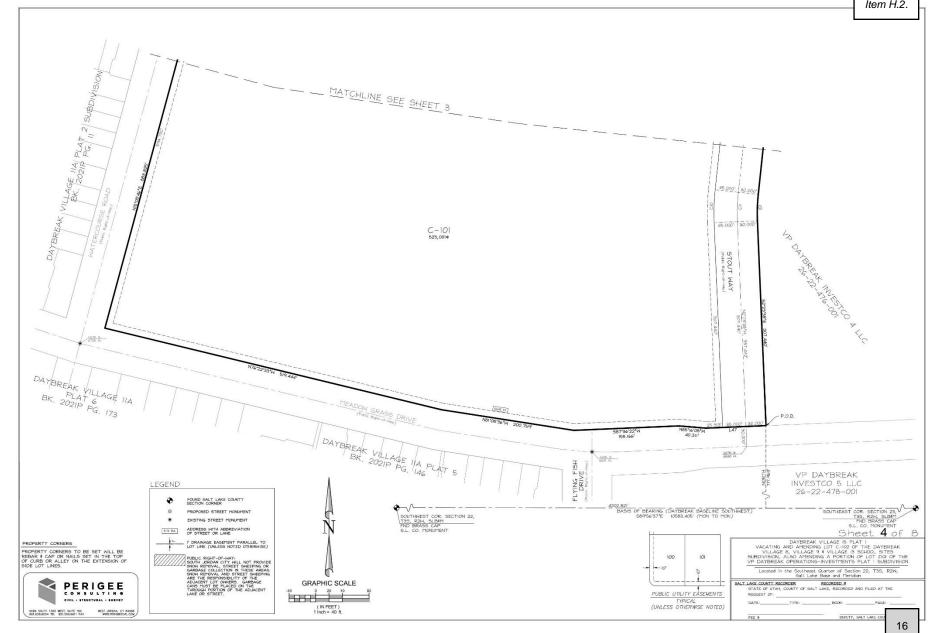
SUPPORT MATERIALS:

- Aerial Map
- Proposed Subdivision Plat









Meeting Date: 02/27/2024

SOUTH JORDAN CITY PLANNING COMMISSION REPORT

Issue: Harvest Pointe West

PRELIMINARY SUBDIVISION

Address: 3773 W South Jordan Pkwy

File No: PLPP202300141
Applicant: Jeff Seaman

Submitted by: Miguel Aguilera, Planner I

Jared Francis, Senior Engineer

Staff Recommendation (Motion Ready): I move that the Planning Commission approve File

No. PLPP202300141.

ACREAGE: 3.16 Acres

CURRENT ZONE: Residential Multi-Family with Planned

Development Floating Zone (R-M(PD))

CURRENT USE: Vacant/ Parking lot **FUTURE LAND USE PLAN:** Mixed-Use (MU)

NEIGHBORING ZONES/USES: North – Community Commercial

South – R-M-8 Neighborhood Residences

West – Harvest Pointe Drive East – Community Commercial

STANDARD OF APPROVAL:

The Planning Commission shall receive comment at a public hearing regarding the proposed subdivision amendment. The Planning Commission may approve the amendment if it finds good cause to amend the subdivision, and the amendment complies with City Code Chapter 16.14, other City ordinances, and sanitary sewer and culinary water requirements. The Planning Commission may only deny the amendment if there is no good cause for amending the subdivision and the proposed amendment does not meet all provisions of City Code Chapter 16.14, other City ordinances, and sanitary sewer and culinary water requirements.

City Code § 16.14.020

BACKGROUND:

The applicant is requesting that the Planning Commission approve a preliminary subdivision plat for the property located at 3773 W South Jordan Parkway. The proposed subdivision will vacate and amend part of Lot 6 of the Albertsons Subdivision. The north section of Lot 6 will remain

within the existing subdivision. The south section of Lot 6 will become the Harvest Pointe West Townhomes Subdivision.

STAFF FINDINGS, CONCLUSIONS & RECOMMENDATION:

Findings:

- The preliminary subdivision plat complies with the guidelines set in the Harvest Pointe West Development Agreement.
- The subject property's current zoning is the only R-M (PD) zone in the Albertsons Subdivision.
- Once the final subdivision is complete, the new parcels will become the Harvest Pointe Townhomes Subdivision.
- The section of the lot to become the Harvest Pointe West Subdivision is currently vacant.
- Applicant submitted a site plan application for the townhome development.

Conclusion:

• The proposed preliminary subdivision application meets the City Code requirements and as such should be approved.

Recommendation:

• Based on the Findings and Conclusions listed above, Staff recommends that the Planning Commission take comments at the public hearing and **approve** the Application, unless during the hearing facts are presented that contradict these findings or new facts are presented, either of which would warrant further investigation by Staff.

ALTERNATIVES:

- Approve an amended Application.
- Deny the proposed Application.
- Schedule the Application for a decision at some future date.

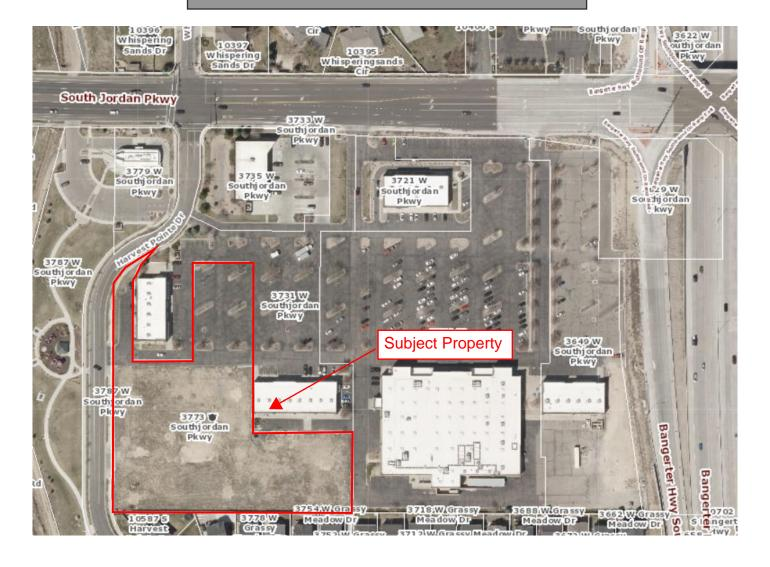
SUPPORT MATERIALS:

- Location Map
- Current Zoning Map
- Future Land Use Map
- Proposed Subdivision Amendment Plat

Miguel Aguilera

Miguel Aguilera Planner I, Planning Department

Location Map Harvest Pointe Townhomes South Jordan City



Zoning Map Harvest Pointe Townhomes South Jordan City



Land Use Map Harvest Pointe Townhomes South Jordan City



HARVEST POINTE WEST TOWNHOMES LEGEND AMENDMENT PLAT **GRAPHIC SCALE** — — — SECTION LINE VACATING AND AMENDING PART OF LOT 6 OF ALBERTON'S 10400 RIGHT-OF-WAY LINE S JORDAN PARKWAY — CENTERLINE LOCATED IN THE NW 1/4 OF SECTION 17, T3S, R1W, — — BUILDING SETBACK EXISTING PROPERTY LINE SALT LAKE BASE & MERIDIAN SOUTH JORDAN CITY, SALT LAKE COUNTY, UTAH SECTION MONUMENT (FOUND) STREET MONUMENT (TO BE SET) 6. MANY AREAS IN THE CITY OF SOUTH JORDAN HAVE 1. #5 X 24" REBAR & CAP (FOCUS ENG) TO BE SET AT ALL REAR GROUNDWATER PROBLEMS DUE TO A HIGH OR BOUNDARY MARKERS LOT CORNERS. NAILS OR PLUGS TO BE SET IN TOP BACK OF FLUCTUATING WATER TABLE. CITY APPROVAL OF THIS PRIVATE AREA CURB AT EXTENSION OF SIDE LOT LINES, IN LIEU OF REBAR PLAT DOES NOT CONSTITUTE REPRESENTATION BY THE AND CAPS AT FRONT LOT CORNERS. CITY THAT BUILDING AT ANY SPECIFIED ELEVATION WILL 2. PARCELS A, B, AND C ARE HEREBY DEDICATED AS COMMON SOLVE GROUNDWATER PROBLEMS. IF ANY. LIMITED COMMON 7. APPROVAL OF THIS PLAT BY SOUTH JORDAN CITY DOES AREA AND TO BE MAINTAINED BY THE HARVEST POINTE TOWNHOMES OWNERS ASSOCIATION, A UTAH NONPROFIT NOT MEAN THAT INDIVIDUAL LOT DRAINAGE TO A ROAD CORPORATION, WITH A REGISTERED ADDRESS OF 225 S 200 OR RETENTION FACILITY IS ASSURED. DEVELOPMENT AND COMMON AREA DETAIL A E #200, SALT LAKE CITY, UTAH GRADING MAY NECESSITATE SWALES AND OTHER LENGTH | CHORD DIRECTION | DELTA 3. ALL COMMON AREAS AND PRIVATE ROADS ARE TO SERVE DRAINAGE FACILITIES TO PROTECT INDIVIDUAL AS A PUBLIC UTILITY AND DRAINAGE EASEMENTS. PROPERTIES. APPROVAL OF THIS PLAT DOES NOT 4. ALL UNITS BUILDING WALLS ARE PARALLEL WITH, CONSTITUTE REPRESENTATION BY THE CITY THAT SWALES PERPENDICULAR TO, OR AT 45° ANGLE TO REFERENCE AND OTHER DRAINAGE FACILITIES ARE APPROPRIATE AND 90°03'50" BEARING SHOWN ON BUILDING MAINTAINED NOR THAT DRAINAGE FROM ADJACENT 28.00 25°15'26" 5. OWNERS AND POTENTIAL PURCHASERS OF PROPERTY PROPERTIES IS PREVENTED. 8. THE OWNER CERTIFIES THAT THE TITLE REPORT LEGALLY DESCRIBED BY THIS PLAT (THE "PROPERTY") 28.00 25°16'43" VICINITY MAP SHOULD FAMILIARIZE THEMSELVES WITH ALL NOTES, LOT WHICH WAS PREPARED BY WAS PROVIDED TO OWNER'S SURVEYOR AND THAT THE 9.50 89°47'00" INFORMATION, EASEMENTS, AND OTHER PERTINENT INFORMATION CONTAINED WITH THIS PLAT AND ALSO PLAT SHOWS ALL EASEMENTS AND ENCUMBRANCES 4.50 89°56'01" LISTED IN SAID TITLE REPORT. 9. THIS PLAT IS SUBJECT TO THAT CERTAIN DEVELOPMENT (CC&RS) DOCUMENTS THAT MAY BE RECORDED AGAINST THE PROPERTY, OWNERS AND POTENTIAL PURCHASERS OF 9.50 90°04'17" THE CITY OF SOUTH JORDAN AND HARVEST POINTE LLC THE PROPERTY MUST COMPLY WITH ALL NOTES, EASEMENTS, CC&RS, AND OTHER RECORDED DOCUMENTS INCLUDING ALL PROVISIONS, COVENANTS, CONDITIONS, 90°00'00' DETAIL A RESTRICTIONS, EASEMENTS, CHARGES, ASSESSMENTS, INFORMATION, EASEMENTS, CC&RS, OR OTHER RECORDED LIENS OR RIGHTS, IF ANY, CREATED THEREIN AND 9.50 89°55'43" DOCUMENTS RELATED TO THIS PLAT. AS CURRENTLLY RECORDED ON JANUARY 30, 2023 AS ENTRY NO. 14067211, IN BOOK 11398, AT PAGE 2762 OF THE OFFICIAL RECORDS OF AND/OR AMENDED. FAILURE TO ADHERE TO THE NOTES. LOT INFORMATION, EASEMENTS, CC&R'S, OR OTHER EAST 93.31' DOCUMENTS RECORDED AGAINST THE PROPERTY COULD RESULT IN FINANCIAL LOSS OR CHANGES IN EXPECTED 9.50 90°04'17" 2.50 90°00'00" 90°00'00" (RECORD ARP: N89°57'00"W 2646.93') /0.02 acres/ 89°55'43" 848 sqft N90°00'00"W LOT102回 9.50 90°04'17" NORTHWEST CORNER OF \$17, T3S, R1W, SLB&M 0.02 acres NORTH 1/4 CORNER OF S17, T3S, R1W, SLB&M 4.50 830 sqft ∕ 🖺 **FOUND 4" FTB 2020 FOUND 2.5" FTB (NO DATE FOUND)** N90°00'00"W SALT LAKE COUNTY MONUMENT 46°52'05' SALT LAKE COUNTY MONUMENT LÓT103网 0.02 acres 830 sqft 9.50 | 89°56'10" | S90°00'00"E - LOT 6 ALBERTSON'S 10400 -18.20 23°04'19" SOUTH STREET SUBDIVISION LOT104 7 ADJUSTED C26 166°58'00" 0.02 acres HARVEST POINTE LLC 830 sqft ☐ ENTRY: 9924316 3°56'15" N90°00'00"W 14.50 4°16'59" LOT105回 PARCEL C-ENTRY: 8343187 4.50 42°47'22" S89°55'43"E 353.47' 4.50 46°00'37" S89°55'43"E 338.04' ROAD A (PRIVATE - 27' WIDE) N0°04'17"E-6.00' S89°55'43"E 116.00' S89°55'43"E 116.00' 6.00' N90°00'00"E 136.18' LOT 118 0.02 acres 858 sqft 10.0' RIGHT-OF-WAY AND LOT106🛛 . LOT115 0.02 acres 网LOT109 EASEMENT GRANT 0.02 acres 0.02 acres 5 0.02 acres ENTRY: 12113091 858 sqft 858 sqft 858 sqft ∕ 🚊 N90°00'00"E N90°00'00"W 36.18' 36.18' LOT 119 0.02 acres 832 sqft √M_OT110 LOT113 🔼 🖻 (0.02 acres) \mathcal{S} 0.02 acres 0.02 acres ∕832 sqft 🖺 ₹ 832 sqft /832 sqft 🚊 N90°00'00"E N90°00'00"W N90°00'00"W N90°00'00"W LOT120 四LOT111/ 0.02 acres 0.02 acres 858 sqft 858 sqft 55.67' L97 N89°57'00"W S0°00'00"E POINT OF 23.50' PARCEL B **BEGINNING** 0.63 acres V0°00'00"E 27463 sqft 862.47' (TIE) N89°57'00"W 461.67' CENTER 1/4 CORNER OF S17, T3S, R1W, SLB&M FOUND 2.5' FTB (NO DATE FOUND) - RUSHTON MEADOWS PH 1-SALT LAKE COUNTY MONUMENT ENTRY:11861022 - RUSHTON MEADOWS PH 4 — ENTRY:11948011 EASEMENT APPROVAL CENTURYLINK SALT LAKE COUNTY FLOOD CONTROL **ROCKY MOUNTAIN POWER** OWNER/DEVELOPER APPROVED AS TO FORM THIS _____ DAY OF _ PETERSON DEVELOPMENT 225 S 200 E #200 QUESTAR GAS CO. SALT LAKE CITY, UT (801) 532-2233 CONTACT: JEFF SEAMAN COMCAST CABLE CO. SHEET 1 of 1 SALT LAKE COUNTY FLOOD CONTROL RLAT PREPARED BY SALT LAKE VALLEY HEALTH DEPARTMENT SOUTH VALLEY SEWER DISTRICT SOUTH JORDAN CITY PLANNNER SOUTH JORDAN CITY ENGINEER OFFICE OF THE CITY ATTORNEY SOUTH JORDAN CITY MAYOR APPROVED AS TO FORM THIS DAY OF APPROVED AS TO FORM THIS DAY OF I HEREBY CERTIFY THAT THIS OFFICE HAS EXAMINED THIS PLAT APPROVED AS TO FORM THIS DAY OF APPROVED AS TO FORM THIS DAY OF

20____ BY THE SOUTH JORDAN CITY PLANNER.

CITY PLANNER

_____, A.D., 20__

GENERAL MANAGER

SALT LAKE VALLEY HEALTH DEPARTMENT

MIDVALE, UT 84047 PH: (801) 352-0075

AND IT IS CORRECT IN ACCORDANCE WITH INFORMATION ON FILE

SOUTH JORDAN CITY ENGINEER

ATTORNEY FOR SOUTH JORDAN CITY

SURVEYOR'S CERTIFICATE

, JUSTIN LUNDBERG, DO HEREBY CERTIFY THAT I AM A PROFESSIONAL LAND SURVEYOR, AND THAT I HOLD LICENSE NUMBER 12554439 AS PRESCRIBED UNDER THE LAWS OF THE STATE OF UTAH. I FURTHER CERTIFY THAT BY THE AUTHORITY OF THE OWNERS, I HAVE MADE A SURVEY OF THE TRACT OF LAND SHOWN ON THIS PLAT AND DESCRIBED BELOW, AND HAVE SUBDIVIDED SAID TRACT OF LAND INTO LOTS, STREETS, AND PARCELS, HEREAFTER TO BE

HARVEST POINTE WEST TOWNHOMES AMENDMENT PLAT

AND THAT THE SAME HAS BEEN CORRECTLY SURVEYED AND STAKED ON THE GROUND AS SHOWN ON THIS PLAT.

FOR REVIEW

JUSTIN LUNDBERG Professional Land Surveyor License No. 12554439

13.41

13.44

12.24

12.25

13.41

6.36

6.36

13.44

3.54

13.43

3.54

6.37

6.36

13.44

3.54

3.54

13.43

6.37

13.44

6.36

2.80

2.05

11.37

13.43

7.28

1.99

8.46

1.08

3.61

3.28

3.37

3.70

STATE OF UTAH

(IN FEET)

1 inch = 30 ft.

Curve Table

N45°02'31"E

S77°18'00"E

N77°25'56"E

S44°54'13"E

S44°59'00"W

N44°58'30"W

N45°02'09"E

S44°55'43"E

S44°57'51"E

N45°04'17"E

S45°01'30"W

N44°58'30"W

N45°02'09"E

S44°55'43"E

N45°04'17"E

S44°57'51"E

S45°01'30"W

N45°02'09"E

S44°57'51"E

N59°54'14"E

N12°59'22"E

N51°19'55"W

S44°57'29"E

S09°27'39"E

S62°35'43"W

N16°57'10"W

N36°03'47"W

S66°25'11"W

S21°23'41"W

N21°58'12"W

N65°47'22"E

Line Table

LINE | DIRECTION | LENGTH

5.50

DATE

DATE

DATE

L1 N89°57'00"W

L2 N89°57'00"W

L3 N89°57'00"W

L4 S89°55'43"E

L5 S89°55'43"E

L6 S89°55'43"E 0.68

L7 N00°00'00"E 2.00

L8 S89°55'43"E 0.68

L9 S00°00'00"E

CITY CLERK

14.91

BOUNDARY DESCRIPTION

AS SURVEY DESCRIPTIONS

A part of Lot 6 of ALBERTSON'S 10400 SOUTH STREET SUBDIVISION according to the official plat thereof recorded September 15, 2002 as Entry No. 8343187 in Book 2002P at Page 243 in the Salt Lake County Recorder's Office, Being a part of the Northwest Quarter of Section 17, Township 3 South, Range 1 West, Salt Lake Base and Meridian (Basis of Bearing: N89°57'00"W between the Northwest Corner and the North Quarter 1/4 of Section 17), located in South Jordan City, Salt Lake County, Utah, being more particularly described as follows:

Beginning at a point located on the south boundary line of Albertson's 10400 South Street Subdivision, said point being N0°02'01"W 363.18 feet along the 1/4 section line and S89°57'59"W 862.47 feet from the Center Quarter Corner of Section 17, Township 3 South, Range 1 West, Salt Lake Base and Meridian; thence along said subdivision the following two (2) courses: (1) N89°57'00"W 461.67 feet; thence (2) N00°02'34"W 278.38 feet; thence Easterly along the arc of a non-tangent curve to the right having a radius of 28.00 feet (radius bears: \$25°24'41"E) a distance of 12.42 feet through a central angle of 25°24'41" Chord: N77°17'40"E 12.32 feet; thence East 93.31 feet; thence Southerly along the arc of a non-tangent curve to the right having a radius of 14.50 feet (radius bears: S51°47'44"W) a distance of 9.67 feet through a central angle of 38°13'14" Chord: S19°05'39"E 9.49 feet; thence S00°00'58"W 123.41 feet; thence S89°55'43"E 353.47 feet; thence S00°00'04"E 148.68 feet to the point of beginning.

Containing 1.91 acres +/-20 Lots and 2 Parcels

OWNER'S DEDICATION

KNOWN ALL BY THESE PRESENT THAT WE, THE UNDERSIGNED OWNERS OF THE DESCRIBED TRACT OF LAND ABOVE, HAVING CAUSED THE SAME TO BE SUBDIVIDED INTO LOTS AND STREETS TO HEREAFTER BE KNOWN AS

HARVEST POINTE WEST TOWNHOMES AMENDMENT PLAT

DO HEREBY DEDICATE FOR THE PERPETUAL USE OF THE PUBLIC ALL PARCELS OF LAND SHOWN ON THIS PLAT AS INTENDED FOR PUBLIC USE, AND WARRANT, DEFEND, AND SAVE THE CITY HARMLESS AGAINST ANY EASEMENTS OR OTHER ENCUMBRANCES ON THE DEDICATED STREETS WHICH WILL INTERFERE WITH THE CITY'S USE, OPERATION, AND MAINTENANCE OF THE STREETS AND DO FURTHER DEDICATE THE EASEMENTS AS SHOWN FOR THE USE BY ALL SUPPLIERS OF UTILITY R OTHER NECESSARY SERVICES. PURSUANT TO UTAH CODE 10-9A-604(1)(D) THE OWNER HEREBY CONVEYS ANY OPEN SPACE, AS INDICATED HEREON, TO HARVEST POINTE TOWNHOMES HOMEOWNERS ASSOCIATION INC., WITH A REGISTERED ADDRESS OF 225 S 200 E #200, SALT LAKE CITY, UTAH

VIINESS WHEREOF, WE H	AVE HEREUNTO SET	OUR HANDS THIS	DAY OF
A.D. 20			

LIMITED LIABILITY ACKNOWLEDGMENT

NTY OF	F					
ΉE	DAY OF		A.D. 20	PERSONALLY A	PPEARE	D BEI
THE U	NDERSIGN	ED NOTARY PUBLIC,	IN AND FO	OR THE COUNTY O)F	
	,]	IN SAID STATE OF UT	AH,			, V
ER BEIN	NG DULY S	SWORN, ACKNOWLED	GED TO M	E THAT HE/SHE IS	S THE	
		OF		LLC AUTA	HLLC	AND

E/SHE SIGNED THE OWNER'S DEDICATION FREELY AND VOLUNTARILY FOR AND IN BEHALF OF SAID LIMITED LIABILITY COMPANY FOR THE PURPOSES THEREIN MENTIONED.

IISSION EXPIRES:		
	A NOTARY PUBLIC COMMI	SSIONED IN
	UTAH RESIDING IN	COUNTY

MY COMMISSION No. PRINTED FULL NAME OF NOTARY

HARVEST POINTE WEST TOWNHOMES AMENDMENT PLAT

VACATING AND AMENDING PART OF LOT 6 OF ALBERTON'S 10400

LOCATED IN THE NW 1/4 OF SECTION 17, T3S, R1W, SALT LAKE BASE & MERIDIAN SOUTH JORDAN CITY, SALT LAKE COUNTY, UTAH

SALT LAKE COUNTY RECORDER

ECORDE		E, RECORDED AND FILED A	T THE REQUEST OF:	
ATE:	TIME:	BOOK:	PAGE:	
ŒE		SALT LAK	E COUNTY DEPUTY RECORI	DER

Meeting Date: 02/27/2024

SOUTH JORDAN CITY PLANNING COMMISSION REPORT

Issue: Harvest Pointe West Townhomes

SITE PLAN APPLICATION

Address: 3773 W South Jordan Parkway, South Jordan, UT 84095

File No: PLSPR202300053

Applicant: Jeff Seaman

Submitted by: Miguel Aguilera, Planner I

Jared Francis, Senior Engineer

Staff Recommendation (Motion Ready): I move that the Planning Commission **approve** the Site Plan application, file number **PLSPR202300053**, to allow for construction of townhome residences at 3773 W South Jordan Pkwy.

ACREAGE: 3.16 acres

CURRENT ZONE: Residential Multi-Family with Planned Development

Floating Zone (R-M(PD))

CURRENT USE: Vacant Land FUTURE LAND USE PLAN: Mixed-Use (MU)

NEIGHBORING ZONES/USES: North – Community Commercial (Albertsons

Subdivision)

South – R-M-8 Residential Multi-Family

West - Harvest Pointe Drive

East – Community Commercial (Albertsons

Subdivision)

STANDARD OF REVIEW:

All proposed commercial, office, industrial, multi-family dwelling or institutional developments and alterations to existing developments shall meet the site plan review requirements outlined in Chapter 16.24 and the requirements of the individual zone in which a development is proposed. All provisions of Title 16 & 17 of South Jordan City Code, and other City requirements shall be met in preparing site plan applications and in designing and constructing the development. The Planning Commission shall receive public comment regarding the site plan and shall approve, approve with conditions, or deny the site plan.

BACKGROUND:

Harvest Pointe Townhomes development is located on the vacant lot of the proposed Harvest Pointe West Subdivision near 11400 S. It is bordered by commercial parking of the Alberstons Subdivision to the north, the Rushton Meadows 4 residences to the south, the VASA Fitness center to the east, and Harvest Pointe Drive to the west.

The development will consist of six multi-family residential buildings. Each building will have 3-stories. Five of the buildings will have three attached dwellings, one building will have five attached dwellings. Elevations of the buildings show a height of 33 feet and 9 inches to the highest point. The height to the flat roof is 29 feet and 7 inches. Front elevations show balconies on the second stories.

The internal road network is designed in a grid layout. The three dead end streets will have a hammerhead turnaround for emergency vehicles. Each residence of each building will have a driveway connected to the new interior streets leading to Harvest Pointe Drive or the adjacent commercial area.

Landscaping will consist of trees, shrubs, grasses, perennial plants, and river cobble rock cover. All areas which are not road asphalt, paved walkways, and driveways will have landscape covering. Turf grass will cover 28% of the landscape area while shrub beds and rock mulch will cover 72%. There will be 42 trees planted throughout the project site, mostly along the sidewalks in the perimeter areas.

STAFF FINDINGS, CONCLUSIONS & RECOMMENDATION:

Findings:

- The project's plans comply with the Harvest Pointe West Development Agreement.
- The project will create 20 new residences

Conclusion:

• The proposed project meets the requirements of the Subdivision and Development (Title 16) and the Planning and Zoning (Title 17) Codes and thus should be approved.

Recommendation:

• Based on the Findings and Conclusions listed above, Staff recommends that the Planning Commission take comments at the public hearing and **approve** the Application, unless, during the hearing, facts are presented that contradict these findings or new facts are presented, either of which would warrant further investigation by Staff.

ALTERNATIVES:

- Approve an amended Application.
- Deny the Application.
- Schedule the Application for a decision at some future date.

SUPPORT MATERIALS:

- Location Map
- Zoning Map
- Site Plan
- Grading Plan
- Landscape Plan
- Building Elevations


Miguel Aguilera

Miguel Aguilera (Feb 21, 2024 15:49 MST)

Miguel Aguilera Planner I, Planning Department Brad Klavano
Brad Klavano (Feb 21, 2024 18:55 MST)

Brad Klavano, P.E. City Engineer

Location Map Harvest Pointe Townhomes South Jordan City

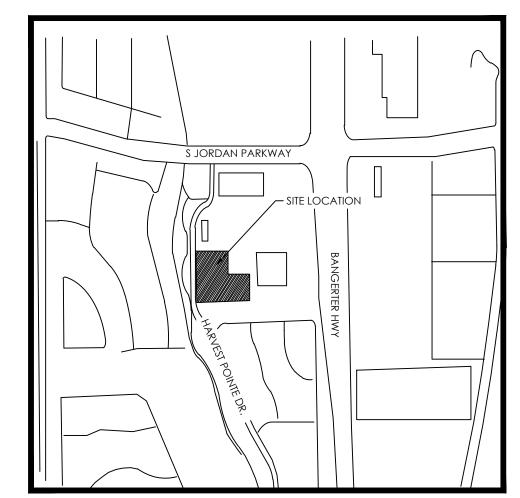


Zoning Map Harvest Pointe Townhomes South Jordan City

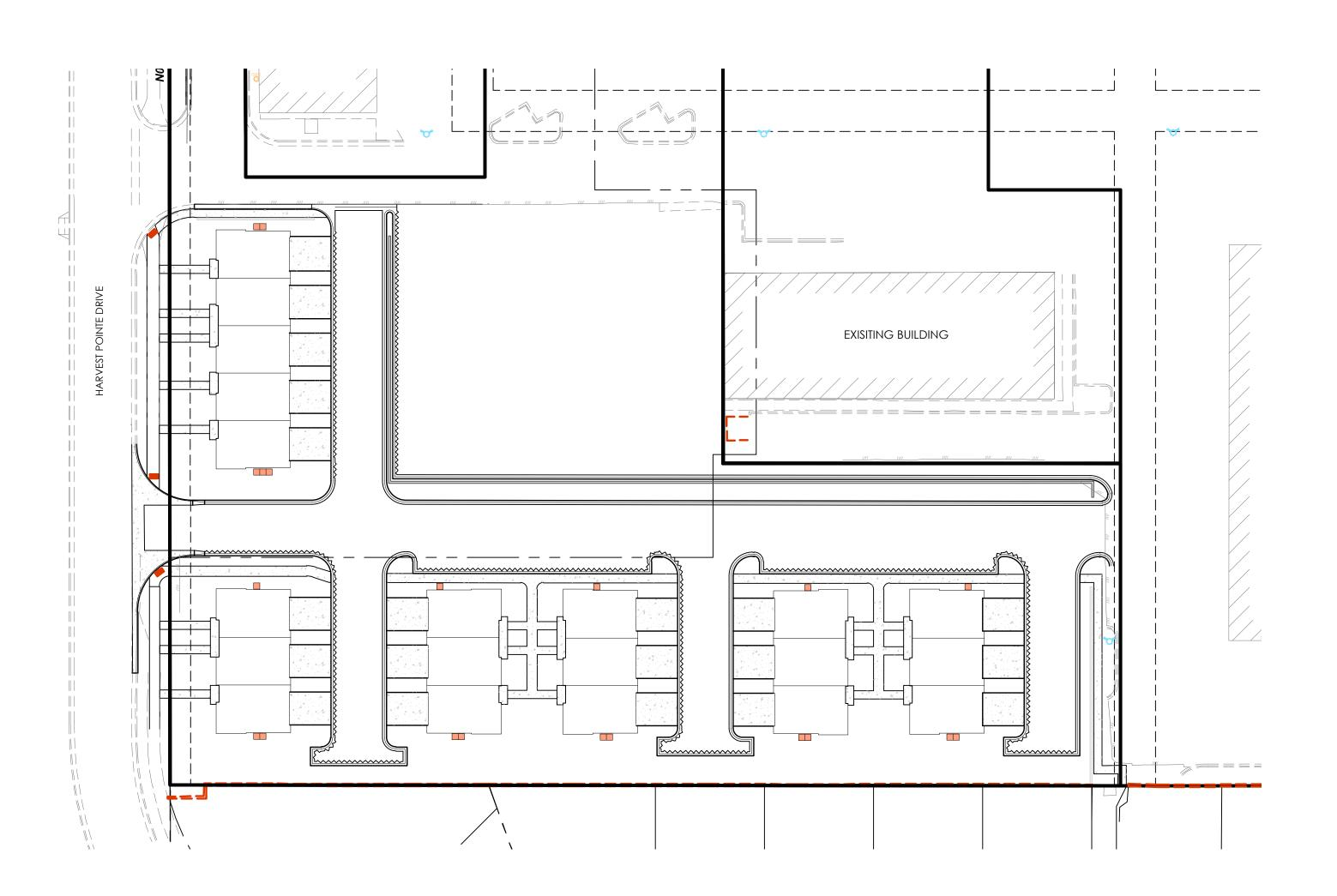


Land Use Map Harvest Pointe Townhomes South Jordan City









SITE MAP

GENERAL NOTES

- 1. CONTRACTOR TO FIELD VERIFY HORIZONTAL AND VERTICAL LOCATIONS OF ALL EXISTING UTILITIES PRIOR TO COMMENCEMENT OF CONSTRUCTION, AND REPORT ANY DISCREPANCIES TO THE ENGINEER.
- 2. ANY AND ALL DISCREPANCIES IN THESE PLANS ARE TO BE BROUGHT TO THE ENGINEER'S ATTENTION PRIOR TO COMMENCEMENT OF CONSTRUCTION.
- 3. ALL CONSTRUCTION SHALL ADHERE TO SOUTH JORDAN STANDARD PLANS AND SPECIFICATIONS.
- 4. ALL UTILITIES AND ROAD IMPROVEMENTS SHOWN ON THE PLANS HEREIN SHALL BE CONSTRUCTED USING REFERENCE TO SURVEY CONSTRUCTION STAKES PLACED UNDER THE SUPERVISION OF A PROFESSIONAL LICENSED SURVEYOR WITH A CURRENT LICENSE ISSUED BY THE STATE OF UTAH. ANY IMPROVEMENTS INSTALLED BY ANY OTHER VERTICAL OR HORIZONTAL REFERENCE WILL NOT BE ACCEPTED OR CERTIFIED BY THE ENGINEER OF RECORD.
- 5. THIS DRAWING SET IS SCALED TO BE PRINTED ON A 24" X 36" SIZE OF PAPER (ARCH. D). IF PRINTED ON A SMALLER PAPER SIZE, THE DRAWING WILL NOT BE TO SCALE AND SHOULD NOT BE USED TO SCALE MEASUREMENTS FROM THE PAPER DRAWING. ALSO USE CAUTION, AS THERE MAY BE TEXT OR DETAIL THAT MAY BE OVERLOOKED DUE TO THE SMALL SIZE OF THE DRAWING.

NOTICE

BEFORE PROCEEDING WITH THIS WORK, THE CONTRACTOR SHALL CAREFULLY CHECK AND VERIFY ALL CONDITIONS, QUANTITIES, DIMENSIONS, AND GRADE ELEVATIONS, AND SHALL REPORT ALL DISCREPANCIES TO THE ENGINEER.

ENGINEER'S NOTES TO CONTRACTOR

- 1. THE EXISTENCE AND LOCATION OF ANY UNDERGROUND UTILITY PIPES, CONDUITS OR STRUCTURES SHOWN ON THESE PLANS WERE OBTAINED BY A SEARCH OF THE AVAILABLE RECORDS, TO THE BEST OF OUR KNOWLEDGE, THERE ARE NO EXISTING UTILITIES EXCEPT AS SHOWN ON THESE PLANS. THE CONTRACTOR IS REQUIRED TO TAKE DUE PRECAUTIONARY MEASURES TO PROTECT THE UTILITY LINES SHOWN ON THESE DRAWINGS. THE CONTRACTOR FURTHER ASSUMES ALL LIABILITY AND RESPONSIBILITY FOR THE UTILITY PIPES, CONDUITS OR STRUCTURES SHOWN OR NOT SHOWN ON THESE DRAWINGS. IF UTILITY LINES ARE ENCOUNTERED DURING CONSTRUCTION THAT ARE NOT IDENTIFIED BY THESE PLANS, CONTRACTOR SHALL NOTIFY ENGINEER IMMEDIATELY.
- 2. CONTRACTOR AGREES THAT HE SHALL ASSUME SOLE AND COMPLETE RESPONSIBILITY FOR JOB SITE CONDITIONS DURING THE COURSE OF CONSTRUCTION OF THIS PROJECT, INCLUDING SAFETY OF ALL PERSONS AND PROPERTY; THAT THIS REQUIREMENT SHALL APPLY CONTINUOUSLY AND NOT BE LIMITED TO NORMAL WORKING HOURS; AND THAT THE CONTRACTOR SHALL DEFEND, INDEMNIFY AND HOLD THE CITY, THE OWNER, AND THE ENGINEER HARMLESS FROM ANY AND ALL LIABILITY, REAL OR ALLEGED, IN CONNECTION WITH THE PERFORMANCE OF WORK ON THIS PROJECT, EXCEPTING FOR LIABILITY ARISING FROM THE SOLE NEGLIGENCE OF THE OWNER OR THE ENGINEER.
- 3. UNAUTHORIZED CHANGES & USES: THE ENGINEER PREPARING THESE PLANS WILL NOT BE RESPONSIBLE FOR, OR LIABLE FOR, UNAUTHORIZED CHANGES TO OR USES OF THESE PLANS. ALL CHANGES TO THE PLANS MUST BE IN WRITING AND MUST BE APPROVED BY THE PREPARER OF THESE PLANS.
- 4. ALL CONTOUR LINES SHOWN ON THE PLANS ARE AN INTERPRETATION BY CAD SOFTWARE OF FIELD SURVEY WORK PERFORMED BY A LICENSED SURVEYOR. DUE TO THE POTENTIAL DIFFERENCES IN INTERPRETATION OF CONTOURS BY VARIOUS TYPES OF GRADING SOFTWARE BY OTHER ENGINEERS OR CONTRACTORS, FOCUS DOES NOT GUARANTEE OR WARRANTY THE ACCURACY OF SUCH LINEWORK. FOR THIS REASON, FOCUS WILL NOT PROVIDE ANY GRADING CONTOURS IN CAD FOR ANY TYPE OF USE BY THE CONTRACTOR. SPOT ELEVATIONS AND PROFILE ELEVATIONS SHOWN IN THE DESIGN DRAWINGS GOVERN ALL DESIGN INFORMATION ILLUSTRATED ON THE APPROVED CONSTRUCTION SET. CONSTRUCTION EXPERTISE AND JUDGMENT BY THE CONTRACTOR IS ANTICIPATED BY THE ENGINEER TO COMPLETE BUILD-OUT OF THE INTENDED IMPROVEMENTS.

CONTACTS

ENGINEER & SURVEYOR

FOCUS ENGINEERING & SURVEYING, LLC 6949 S. HIGH TECH DRIVE SUITE 200 MIDVALE, UTAH 84047 (801) 352-0075

PROJECT MANAGER: PARK SORENSON SURVEY MANAGER: JUSTIN LUNDBERG

OWNER/DEVELOPER

CONTACT: JEFF SEAMAN

PETERSON DEVELOPMENT
225 SOUTH 200 EAST #300 SALT LAKE CITY, UTAH 84111
(801) 870-1494

S

Sheet List Table

Sheet Number

C1.0

C1.1

C2.0

C2.1

C3.0

C3.1

C3.2

C4.0

C4.1

C4.2

C4.3

C4.4

C4.6

C5.0

C5.1

C6.0

PP1.0

PP1.1

PP2.0

D1.0

D2.0

D3.0

D4.0

L1.0

L1.1

L1.2

L2.0

L2.1

L2.2

L2.3

Sheet Title

COVER SHEET

SOUTH JORDAN CITY STANDARD NOTES

PRELIMINARY PLAT

DEMO PLAN

SITE PLAN

HARDSCAPE PLAN

GARBAGE ROUTE PLAN

OVERALL GRADING & DRAINAGE PLAN

GRADING & DRAINAGE PLAN

GRADING & DRAINAGE PLAN

GRADING & DRAINAGE PLAN

GRADING & DRAINAGE PLAN

DRAINAGE BASINS PLAN

SEWER PLAN

WATER PLAN

EROSION CONTROL PLAN

ROAD A PROFILE PLAN

ROAD A PROFILE PLAN

ROAD B PROFILE PLAN

ROAD C PROFILE PLAN

ROAD D PROFILE PLAN

DETAILS

DETAILS

DETAILS

DETAILS

OVERALL LANDSCAPE PLAN

LANDSCAPE PLAN

LANDSCAPE PLAN

OVERALL IRRIGATION PLAN

IRRIGATION PLAN

IRRIGATION PLAN

IRRIGATION DETAILS

BENCHMARK


NORTH WEST CORNER OF SECTION 17 TOWNSHIP 03 SOUTH, RANGE 01 WEST SALT LAKE BASE AND MERIDIAN

ELEV: 4692.36

DATUM: NAVD 88

GRAPHIC SCALE

(IN FEET) 1 inch = 40 ft. ENGINEERING AND SURVEYING, 6949 S. HIGH TECH DRIVE SUITE 200 MIDVALE, UTAH 84047 PH: (801) 352-007; www.focusutah.com



ORDAN PKWY, SOUTH JORDAN, UT COVER SHEET

DESCRIPTION

COVER SHEET

Scale: 1"=40' Drawn: CO

Date: 02/13/24 Job #: 22-0403

Sheet:

Sheet: C1.

- 1.1 South Jordan City General Notes 1. All work done or improvements installed within South Jordan City including but not limited to excavation, construction, roadwork and utilities shall conform to the South Jordan City Construction Standards and Specifications, City Municipal
- Code, the latest edition of the APWA Manual of Standard Specifications and Manual of Standard Plans, the latest edition of the Manual on Uniform Traffic Control Devices (MUTCD) and any state or federal regulations and permit requirements of various governing bodies. The contractor is responsible to have a copy of these specifications and to know and conform to the appropriate codes, regulations, drawings, standards and specifications.
- 2. The existence and location of any overhead or underground utility lines, pipes, or structures shown on these plans are obtained by a research of the available records. Existing utilities are located on plans only for the convenience of the Contractor. The contractor shall bear full responsibility for the protection of utilities and the engineer bears no responsibility for utilities not shown on the plans or not in the location shown on the plans. This includes all service laterals of any kind. The Contractor shall, at his own expense, locate all underground and overhead interferences, which may affect his operation during construction and shall take all necessary precautions to avoid damage to same. The Contractor shall use extreme caution when working near overhead utilities so as to safely protect all personnel and equipment, and shall be responsible for all cost
- 3. The Contractor shall take all precautionary measures necessary to protect existing utility lines, structures, survey monuments and street improvements which are to remain in place, from damage, and all such improvements or structures damaged by the Contractor's operations shall be repaired or replaced satisfactory to the City Engineer and owning utility company at the expense of the Contractor.

and liability in connection therewith.

- 4. All construction shall be as shown on these plans, any revisions shall have the prior written approval of the City Engineer.
- 5. Permits are required for any work in the public way. The Contractor shall secure all permits and inspections required for this construction.
- 6. Curb, gutter, and sidewalk, found to be unacceptable per City Standards and APWA shall be removed and replaced.
- 7. Contractor shall provide all necessary horizontal and vertical transitions between new construction and existing surfaces to provide for proper drainage and for ingress and egress to new construction. The extent of transitions to be as shown on plans.
- 8. Any survey monuments disturbed shall be replaced and adjusted per Salt Lake County Surveyors requirements.
- 9. All privacy walls, new or existing, are only shown on civil plans for the purpose of reviewing grading relationships; flood control and sight distance at intersections. All walls shall have a minimum 2 ft x 2 ft x 30 inch deep spot footings. Bottom of all footings on all walls shall be a minimum of 30 inches below finished grade. Walls greater than 6 feet require a separate permit and inspection by the Building
- 10. All construction materials per APWA must be submitted and approved by the City Engineer prior to the placement of asphalt within City Right of Way. 11. Request for inspection by the City of South Jordan engineering dept. shall be made by the contractor at least 48 hours before the inspection services will be required, except in an emergency as defined by the South Jordan City Municipal
- Code § 12.08.010. 12. Work in public way, once begun, shall be prosecuted to completion without delay as to provide minimum inconvenience to adjacent property owners and to the traveling public.
- 13. The contractor shall take all necessary and proper precautions to protect adjacent properties from any and all damage that may occur from storm water runoff and/or deposition of debris resulting from any and all work in connection
- 14. Power poles and/or other existing facilities not in proper location based on proposed improvements shown hereon will be relocated at no expense to the City of South Jordan. Power lines and all other aerial utilities are to be buried and poles removed as determined by the City Engineer.
- 15. Curb and gutter with a grade of less than four-tenths of one percent shall be constructed by forming. Each joint shall be checked for a grade prior to
- construction and water tested as soon as possible after construction. 16. Contractor to follow Salt Lake County Noise Ordinance Standards.
- 17. Contractors are responsible for all OSHA requirements on the project site. 18. A UPDES (Utah Pollutant Discharge Elimination System) permit is required for all construction activities as per state law as well as providing a Storm Water
- Pollution Prevention Plan to the City. 19. Developer is responsible for locating and repairing all underground streetlight wires, water lines, storm drain lines and irrigation lines until 90% of the bond has
- 20. All City maintained utilities including; waterline, fire hydrants, streetlight wiring, and storm drain must be in public right of way or in recorded easements. 21. Contractor shall work South Jordan City regular working hours of Monday through Friday 7:00 am to 4:00 pm. If Contractor permits overtime work or work on a Saturday, Sunday or any legal holiday, Contractor shall receive prior approval by City Engineer. Contractor shall obtain all permits and pay Overtime Inspection Fee's to The City of South Jordan on the Thursday prior to the Saturday, Sunday or legal holiday requested. This applies to all work within the

public right of way including traffic control and access.

- 22. Prior to 90% bond release, a legible as-built drawing must be submitted to the City of South Jordan stamped and signed by a professional engineer. As-builts must show all changes and actual field locations of storm drainage, waterlines, irrigation, street lighting, and power. As-builts will be held to the same standard as approved design drawings, no "redlined plans" allowed. In the absence of changes, copies of the approved drawings will be required stating "installed as per drawings". As-built drawings for new developments shall be submitted to the City in the following formats and quantities prior to the 90% bond release: 1 .dxf
- copy, 1 .pdf copy. 23. Filter fabric wrapped around an inlet grate is not an acceptable inlet sediment barrier. See Chapter 9 of South Jordan City Construction Standards and Specifications for details of approved storm water BMPs.
- 24. Asphalt paving between October 15 and April 15 is not allowed without a written exception from the Engineering Department.
- 25. To ensure proper planting, protection and irrigation of trees, mitigating risk of tree failure or future damage to infrastructure, contractors are required to follow the standards and specifications of the ISA – International Society of Arboriculture.
- 26. All small cell construction must follow the South Jordan City Small Cell Infrastructure Design Guidelines.
- 27. All construction of Low Impact Development (LID) must follow the South Jordan City Low Impact Development Handbook 2020. With the development of any residential subdivision that proposes LID in public park strips, the developer must construct/install such to completeness, including but not limited to vegetation and landscape irrigation. The developer is responsible to maintain the LID (including landscape) until such time the developer connects any LID landscape irrigation to owner's irrigation of the respective building lot.

- Developer's LID maintenance responsibilities include but not limited to cleaning, repairing, protecting and clear of any debris. The building lot owner shall maintain in perpetuity any LID constructed anywhere on the building lot, including the park strip area within public right of way.
- 28. When a proposed development borders a collector, minor collector or arterial street and is required to construct collector street fencing along the back of sidewalk, the development shall also be required put in a concrete mow strip from the back of sidewalk to underneath the fence panels. Concrete mow strips shall also be required between the sidewalk and fencing along the rear of double
- 29. One-way valves are required on residential land drain lines that go from a foundation drain on a home to a public storm drain system. 1.2 City of South Jordan Traffic Notes
- 1. When a designated "Safe Route To School" is encroached upon by a construction work zone the safe route shall be maintained in a manner acceptable to South Jordan City and the Jordan School District.
- 2. If the improvements necessitate the obliteration, temporary obstruction, temporary removal or relocation of any existing traffic pavement marking, such pavement marking shall be restored or replaced with like materials to the satisfaction of the City Engineer, Public Works Director or designee.
- 3. The street Sign Contractor shall obtain street names and block numbering from the Planning Department prior to construction.
- 4. The Contractor shall be responsible for providing and installing all permanent signs shown on the plans. Street name signs shall conform in their entirety to current City Standards. All other signs shall be standard size unless otherwise specified on the plans. All sign posts shall be installed in accordance with the
- current City Standards. 5. All permanent traffic control devices called for hereon shall be in place and in final position prior to allowing any public traffic onto the portions of the road(s) being improved hereunder, regardless of the status of completion of paving or other off-site improvements called for per approved construction drawings unless
- approved by the City Engineer. 6. The Contractor shall be responsible for notifying Utah Transit Authority (UTA) if the construction interrupts or relocates a bus stop or has an adverse effect on bus service on that street to arrange for temporary relocation of stop.
- 7. Before any work is started in the right-of-way, the contractor shall install all advance warning signs for the construction zone. The contractor shall install temporary stop signs at all new street encroachments into existing public streets. All construction signing, barricading, and traffic delineation shall conform to the Manual of Uniform Traffic Control Devices (MUTCD) per the current edition adopted by UDOT and be approved by the City of South Jordan before construction begins.
- 8. All signs larger than 36" X 36" or 1296 square inches per sign pole shall be mounted on a Slip Base system per UDOT standard drawing SN 10B (detail drawing attached to standard drawings) with a "Z" bar backing. Signs of this size are not allowed to be mounted on a yielding pole.
- 9. Sign components such as sheeting, EC film, inks, letters and borders are all required to be from the same manufacturer. Only EC film may be used to achieve color. Vinyl EC film is not accepted.
- 10. All new roundabouts, crosswalks, stop bars and legends shall be installed with 90 mil preformed thermo plastic.
- 11. Paving asphalt binder grade shall be PG 58-28 unless otherwise approved by the City Engineer. Asphalt aggregate size shall be ½ inch for residential and collector roads. No more than 15% RAP (reclaimed asphalt pavement) by weight will be allowed in the asphalt mix design for the paving of public and private streets. Up to the 15 percent will be allowed with no change in the specific binder
- grade. The asphalt mix design shall have no more than 3½ % air voids. 12. Potholing: All potholes must be saw cut square and have a minimum size of 1 square foot. When repairing a pothole, sand or pea gravel meeting South Jordan City standards shall be placed over the exposed utility to a depth of 6
- inches. Following the pea gravel will be flowable fill up to 1 inch below the bottom edge of the existing asphalt. The remaining portion of the hole shall be filled with asphalt, which will have an overall thickness of the existing asphalt plus 1 inch.
- 13. All fill within the public right of way shall be A-1-A to A-3, with the exception of top soil in the park strip for landscaping and trench backfill. Trench backfill material under pavements or surface improvements shall be clean, nonclumping, granular and flowable, 2" minus, A-1-a to A-2-7 soils according to AASHTO 145 soil Classification System. Lime treated flowable fills, if approved, shall have a 28-day strength of 65 PSI.
- 14. All traffic road closures involving 1 or more lanes of traffic must receive prior approval from the City Engineer or his/her representative. VMS PCMS boards must be placed a minimum of 7 days in advance of any lane closure on collector, minor collector or arterial street. VMS PCMS boards must also be placed in advance of any lane closures on a subdivision street per the City Engineer's
- 15. Roundabouts, including their ingress and egress, shall be constructed with concrete pavement. Engineer shall design cross section and submit to the City for review and approval.
- 16. Alleyways and Lanes are to have 6 feet maximum spacing for control joints in straight sections and are to have an expansion joint every 60 feet and at all pc's and pt's.
- 17. Construction of any public street requires a sign off checklist prior to the road being opened to traffic for use by the general public. The checklist must be requested by the Developer. The city's assigned project engineer will prepare the checklist and provide it to the developer/contractor.
- 18. Trees are not allowed to be planted within 30' of a stop sign. 1.3 City of South Jordan Street Light Notes
- All work shall be installed in accordance with the most current South Jordan City Standards and N.E.C. (National Electric Code). A street light plan showing wiring location, wiring type, voltage, power source location, conduit size and location shall be submitted to the City of South Jordan and be approved prior to construction. No deviation of streetlight, pull boxes, conduits, etc. locations shall be permitted without prior WRITTEN APPROVAL from the City Engineer or
- An electronic copy of the street light redlines, showing the same items listed above for the street light plan, shall be submitted to the South Jordan City Engineering Department after the street lights have been installed but prior to them being connected by Rocky Mountain Power.
- Location of the Street light pole. a. Shall not be installed within 5 feet of a fire hydrant. The location shall be such that it does not hinder the operation of the fire hydrant and water line
- b. Shall be a minimum of 5 feet from any tree, unless written approval is received from the City Engineer. Branches may need to be pruned as determined by the Engineering Inspector in the field at the time of
- c. Shall not be installed within 5 feet from the edge of any driveway.
- 2. Anti-seize lubricant shall be used on all cover bolts and ground box bolts.

- 3. All existing street lighting shall remain operational during construction. 4. Any structure such as block walls, chain link fences, retaining walls, etc. shall leave a minimum of eighteen (18) inches to the face of the street light pole on all
- 5. All service point(s) shall be coordinated with Rocky Mountain Power and whenever possible be located near the center of the circuit. Service point(s) shall be shown on the plans with a schematic from Rocky Mountain Power. Pole locations as shown on the approved plans may be adjusted in the field by the Engineering Inspector at time of installation at no additional cost to the City. 6. It shall be required that in the absence of an existing workable circuit to attach to,
- that all installations shall require a new service for operation of the circuits in this case developer and or his engineer shall contact Rocky Mountain Power. 7. Wherever there is an overhead utility that may conflict with the installation of the street light circuits and/or streetlight poles, those conflicts must be resolved
- between the developer and the utilities involved before the street light bases are constructed at no expense to the City of South Jordan or Rocky Mountain Power. The resolution must be approved by the City of South Jordan and Rocky Mountain Power.
- 8. The contractor shall furnish a complete service to the transformers and control systems if required on the plans and/or is deemed necessary by Rocky Mountain Power and/or South Jordan City.
- 9. A street light plan showing wiring location, wiring type, voltage, power source location, conduit size and location shall be submitted to the City of South Jordan and be approved prior to construction.
- 10. The contractor shall be required to perform a 10 day burn test of the street lights after they are connected and energized by Rocky Mountain Power. This test shall be coordinated and witnessed by a South Jordan Engineering Inspector.
- 11. Each streetlight pole shall have its own photo cell independent of a master control. On double head fixtures a single photo cell shall be installed on the north most facing head and be wired to energize both heads. 1.4 City of South Jordan Grading Notes
- 1. In the event that any unforeseen conditions not covered by these notes are encountered during grading operations, the Owner and City Engineer shall be immediately notified for direction.
- 2. It shall be the responsibility of the Contractor to perform all necessary cuts and fills within the limits of this project and the related off-site work, so as to generate the desired subgrade, finish grades and slopes shown.
- 3. Contractor shall take full responsibility for all excavation. Adequate shoring shall be designed and provided by the Contractor to prevent undermining of any adjacent features or facilities and/or caving of the excavation.
- 4. The Contractor is warned that an earthwork balance was not necessarily the intent of this project. Any additional material required or leftover material following earthwork operations becomes the responsibility of the Contractor.
- 5. Contractor shall grade to the lines and elevations shown on the plans within the following horizontal and vertical tolerances and degrees of compaction, in the
- Horizontal Vertical Compaction
- a. Pavement Area Subgrade 0.1'+ +0.0' to -0.1' See soils Report
- b. Engineered Fill 0.5'+ +0.1' to -0.1' See Soils Report
- Compaction Testing will be performed by the developer or his representative. 6. All cut and fill slopes shall be protected until effective erosion control has been
- 7. The use of potable water without a special permit for building or construction purposes including consolidation of backfill or dust control is prohibited. The Contractor shall obtain all necessary permits for construction water trom the Public Works Department.
- 8. The Contractor shall maintain the streets, sidewalks and all other public right-ofway in a clean, safe and usable condition. All spills of soil, rock or construction debris shall be promptly removed from the publicly owned property during
- construction and upon completion of the project. All adjacent property, private or public shall be maintained in a clean, safe and usable condition. 9. In the event that any temporary construction item is required that is not shown on
- these drawings, the Developer agrees to provide and install such item at his own expense and at the direction of the City Engineer. Temporary construction includes ditches, berms, road signs and barricades, etc.
- 10. All grading work shall conform to the soils report as prepared by the Soils Engineer and approved by the City Engineer, and as shown on these plans. 1.5 City of South Jordan Fire Department Notes 1. On any new home or building installation, accessible fire hydrants shall be
- installed before combustible construction commences and said fire hydrants shall be in good working order with an adequate water supply. 2. Contractor shall call the Public Works Department and Engineering Inspector for
- underground inspection, pressure and flush verification of all fire hydrants and fire lines before back filling. 3. Painting of the curbs and hydrant and any work necessary for protection of hydrants from physical damage shall be approved before being constructed.
- 4. A flow test must be witnessed by the Fire Department prior to occupancy for verification of required on-site water supply. All on-site fire main materials must be U.L. listed and A.W.W.A. approved. 6. The turning radius for any fire apparatus access road and/or fire lane, public or

private, shall be not less than forty-five feet (45') outside radius and twenty-two

- feet (22') inside radius and shall be paved. 7. A fire apparatus road shall be required when any portion of an exterior wall of the first story is located more than one-hundred fifty feet (150') from Fire Department vehicle access roads and/or fire lanes, public or private, in excess of onehundred fifty feet (150') in length shall be provided with an approved turn around
- 8. Access roads shall be marked by placing approved signs at the start of the designated fire lane, one sign at the end of the fire lane and width signs at intervals of one-hundred feet (100') along all designated fire lanes. Signs to be placed on both sides of an access roadway if needed to prevent parking on either side. Signs shall be installed at least 5', measured from the bottom edge of the sign to the near edge of pavement. Where parking or pedestrian movements occur, the clearance to the bottom of the sign shall be at least 7'. The curb along or on the pavement or cement if curb is not present, shall be painted with red
- weather resistant paint in addition to the signs. 9. Electrically controlled access gates shall be provided with an approved emergency vehicle detector/receiver system. Said system shall be installed in accordance with the South Jordan City F.D. approval. Gates are only allowed with prior approval.
- 10. All underground fire lines that service automatic fire sprinkler systems shall be no smaller than six (6) inches in diameter and have a PIV between the water main and the building. If a PIV isn't feasible due to site constraints, a WIV may be used with the approval of the City Engineer or Fire Code Official. For a WIV to be allowed, another valve must be installed on the fire service line back at the connection to the water main, which will be maintained by the City as part of it's culinary water system. All fire lines material shall be Ductile Iron. (Ductile Iron from the PIV to the building shall be permitted or Ductile Iron from the main water line to the WIV).

- 11. Post Indicator Valves (PIV) shall be between 6 and 40 feet from buildings not exceeding three stories or equivalent in height and between 30 and 40 feet on buildings in excess of three or more stories in height or equivalent. 12. Roads and accesses shall be designed and maintained to support the imposed loads of fire apparatus. Surface shall be paved before the application of combustible material.
- 13. All new buildings equipped with a Fire Department Connection (FDC) must have inlets secured with Knox brand locking FDC cap(s) with a swivel collar. All new buildings are also required to have a Knox brand key lock box mounted on the exterior building, such that Fire Department personnel may gain access in case of an emergency. 1.6 South Jordan City Water Notes
- 1. The following South Jordan City Water Notes are intended for general water standards only and are not all inclusive. The City has included the Culinary Water Design and Construction Standards within the City Construction Standards and
- 2. No work shall begin until the water plans have been released for construction by the Engineering Department. Following water plan approval, forty-eight (48) hour notice shall be given to the Engineering Inspector and the Public Works Department (253- 5230) prior to the start of construction. Notice must be given by 2:00 P.M. the business day prior to an inspection.
- 3. All work within South Jordan City shall conform to South Jordan City Standards and Specifications, AWWA and APWA.
- 4. For Residential Developments The developer shall purchase and install meter boxes and setters according to City Standards on newly developed lots and real property at the time of water main installation. Water meters will be supplied and installed by the South Jordan Public Works Department (at Developer's expense). The developer shall also provide the site address, lot number, meter size and pay meter fees prior to building permit approval.
- 5. For Commercial and Condominium Developments The developer shall purchase and install meter boxes and setters according to City Standards. Water meters will be supplied by South Jordan Public Works Department (at Developer's expense) and installed by Developer.
- 6. All water facilities shall be filled, disinfected, pressure tested, flushed, filled and an acceptable water sample obtained prior to commissioning the new water line to the South Jordan City Culinary Water Distribution System.
- 7. South Jordan Public Works Department must approve water shut down which may require evening and weekend shut down as deemed necessary, requiring the contractor to be billed for overtime. 48 hour notice is required. 8. Water stub-out installations will not be construed as a commitment for water
- 9. Conditional Approval of Valved Outlet (6" and Larger): In the event the water plans show one or more valved outlets extending out of paved areas, installations of these outlets is acceptable, however, if the outlets are incorrectly located or not used for any reason when the property is developed, the developer shall abandon the outlets at the connection to the
- All lines to be pressure tested according to South Jordan City and AWWA standards and chlorinated prior to use and final acceptance.

active main in accordance with the city standards and at the developer's

- 11. All fittings to be coated with poly fm grease and wrapped with 8-mil thick 12. No other utility lines may be placed in the same trench with water line unless
- approved by the City Engineer. 13. Any conflict with existing utilities shall be immediately called to the attention of
- 14. All water vaults will be constructed per City of South Jordan standard drawings and specifications. No vaults are allowed in traffic areas without prior approval of
- 15. Landscaping and irrigation adjacent to vaults shall drain away from vaults. 16. Once the waterline has been tested, approved and city water is flowing through the pipe, only City personnel are authorized to shut down and charge the
- 17. Megalug following ring or an approved equivalent shall be used on all fittings. 18. APWA plan 562, City requires stainless steel tie-down restraints with turnbuckles only. 5/8" rebar is not acceptable. Megalug followers required on all fittings and all dimensions of thrust blocking still apply. Thrust blocks may be eliminated if horizontal tie down restraints have been pre-engineered and receive prior City
- 19. Water mains will be hot tapped as called out on the approved plans. Under special circumstances, when a contractor submits a request for a shutdown contrary to the approved plans and the request is approved at the discretion of the City Engineer or designee, the contractor must provide 48-hour notice to neighbors and those affected. If businesses are impacted by the shutdown it will be done after hours and all overtime fees for City personnel, equipment and vehicles must be paid in advance. 20. Contractors are required to write the lot number with a black permanent marker

on the inside of the water meter barrels as they are installed.

Know what's **below**.

Call 811 before you dig

SOUTH JORDAN CITY **STANDARD** NOTES

02/13/24 | Job #: 22-0403

Item H.4.

LOCATION

VICINITY MAP

LEGEND — — BUILDING SETBACK EXISTING PROPERTY LINE SECTION MONUMENT (FOUND) BOUNDARY MARKERS PRIVATE AREA

- OR PLUGS TO BE SET IN TOP BACK OF CURB AT EXTENSION OF SIDE LOT LINES, IN
- MAINTAINED BY THE HARVEST POINTE TOWNHOMES OWNERS ASSOCIATION. A UTAH NONPROFIT CORPORATION, WITH A REGISTERED ADDRESS OF 225 S 200 E #200 SALTLAKE CITY UTAH
- ANGLE TO REFERENCE BEARING SHOWN ON BUILDING
- PROPERTY USE.
- DUE TO A HIGH OR FLUCTUATING WATER TABLE. CITY APPROVAL OF THIS PLAT DOES NOT CONSTITUTE REPRESENTATION BY THE CITY THAT BUILDING AT ANY SPECIFIED ELEVATION WILL SOLVE GROUNDWATER PROBLEMS. IF ANY.
- IN BOOK 11398, AT PAGE 2762 OF THE OFFICIAL RECORDS OF SALT LAKE COUNTY.
- BACK OF CURB ELEVATION ACROSS THE FRONTAGE OF THE LOT. 11. PARCEL D CONVEYED AS PRIVATE RIGHT-OF-WAY TO BE OWNED AND

- - STREET MONUMENT (TO BE SET)
 - LIMITED COMMON COMMON AREA

- 1. #5 X 24" REBAR & CAP (FOCUS ENG) TO BE SET AT ALL REAR LOT CORNERS. NAILS LIEU OF REBAR AND CAPS AT FRONT LOT CORNERS.
- 2. PARCELS A, B, AND C ARE HEREBY DEDICATED AS COMMON AREA AND TO BE
- 3. ALL COMMON AREAS, LIMITED COMMON AREAS AND PRIVATE ROADS ARE TO SERVE AS A PUBLIC UTILITY AND DRAINAGE EASEMENTS.
- 4. ALL UNITS BUILDING WALLS ARE PARALLEL WITH, PERPENDICULAR TO, OR AT 45°
- 5. OWNERS AND POTENTIAL PURCHASERS OF PROPERTY LEGALLY DESCRIBED BY THIS PLAT (THE "PROPERTY") SHOULD FAMILIARIZE THEMSELVES WITH ALL NOTES, LOT INFORMATION, EASEMENTS, AND OTHER PERTINENT INFORMATION CONTAINED WITH THIS PLAT AND ALSO WITH ANY CONDITIONS, COVENANTS, AND RESTRICTIONS (CC&RS) DOCUMENTS THAT MAY BE RECORDED AGAINST THE PROPERTY. OWNERS AND POTENTIAL PURCHASERS OF THE PROPERTY MUST COMPLY WITH ALL NOTES, EASEMENTS, CC&RS, AND OTHER RECORDED DOCUMENTS RELATED TO HIS PLAT, TO ADHERE TO THE NOTES, LOT INFORMATION, EASEMENTS, CC&RS, OR OTHER RECORDED DOCUMENTS RELATED TO THIS PLAT, AS CURRENTLLY EXISTING OR AS MAY FROM TIME TO TIME BE CHANGED AND/OR AMENDED. FAILURE TO ADHERE TO THE NOTES, LOT INFORMATION, EASEMENTS, CC&R'S, OR OTHER DOCUMENTS RECORDED AGAINST THE PROPERTY COULD RESULT IN FINANCIAL LOSS OR CHANGES IN EXPECTED
- 6. MANY AREAS IN THE CITY OF SOUTH JORDAN HAVE GROUNDWATER PROBLEMS APPROVAL OF THIS PLAT BY SOUTH JORDAN CITY DOES NOT MEAN THAT
- INDIVIDUAL LOT DRAINAGE TO A ROAD OR RETENTION FACILITY IS ASSURED DEVELOPMENT AND GRADING MAY NECESSITATE SWALES AND OTHER DRAINAGE FACILITIES TO PROTECT INDIVIDUAL PROPERTIES. APPROVAL OF THIS PLAT DOES NOT CONSTITUTE REPRESENTATION BY THE CITY THAT SWALES AND OTHER DRAINAGE FACILITIES ARE APPROPRIATE AND MAINTAINED NOR THAT DRAINAGE FROM ADJACENT PROPERTIES IS PREVENTED
- 8. THE OWNER CERTIFIES THAT THE TITLE REPORT DATED , WAS PROVIDED TO OWNER'S SURVEYOR AND THAT THE PLAT SHOWS ALL EASEMENTS AND ENCUMBRANCES LISTED IN SAID TITLE
- 9. THIS PLAT IS SUBJECT TO THAT CERTAIN DEVELOPMENT AGREEMENT DATED JANUARY 30, 2023, BY AND BETWEEN THE CITY OF SOUTH JORDAN AND HARVEST POINTE LLC, INCLUDING ALL PROVISIONS, COVENANTS, CONDITIONS, RESTRICTIONS, EASEMENTS, CHARGES, ASSESSMENTS, LIENS OR RIGHTS, IF ANY CREATED THEREIN AND RECORDED ON JANUARY 30, 2023 AS ENTRY NO. 14067211. 10. THE FINISH FLOOR ELEVATION ON EACH LOT WILL NOT EXCEED 4' ABOVE THE TOP
- MAINTAINED BY THE HOA.

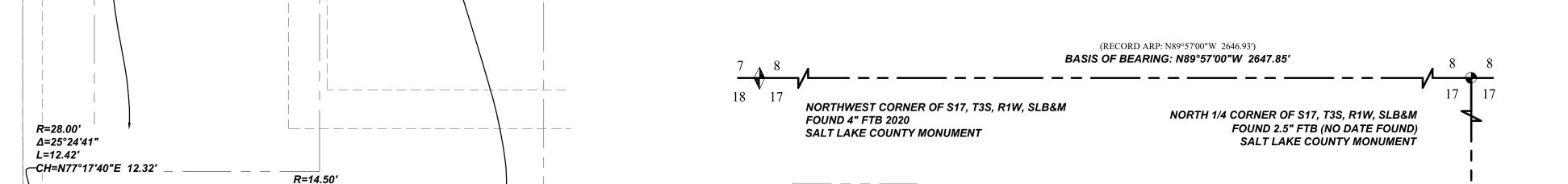
HARVEST POINTE WEST TOWNHOMES

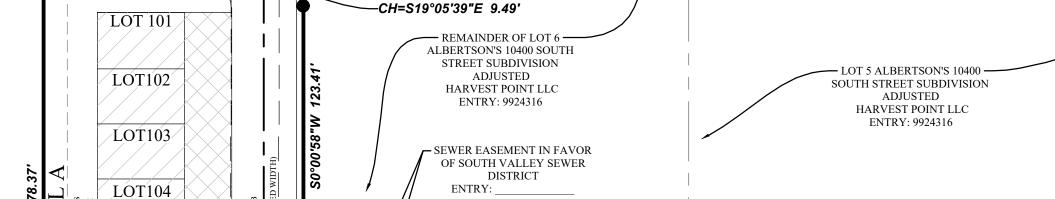
AMENDMENT PLAT

VACATING AND AMENDING PART OF ADJUSTED LOT 6 OF ALBERTSON'S 10400 SOUTH STREET SUBDIVISION

LOCATED IN THE NW 1/4 OF SECTION 17, T3S, R1W, SALT LAKE BASE & MERIDIAN SOUTH JORDAN CITY, SALT LAKE COUNTY, UTAH









LOT 112 LOT106 LOT107 LOT110 /LOT113/

Δ=38°13'14"

L=9.67'

LOT111 LOT114

PARCEL B N89°57'00"W 461.67

LOT120

OWNER/DEVELOPER

SALT LAKE CITY, UT

225 S 200 E #200

(801) 532-2233

PETERSON DEVELOPMENT

CONTACT: JEFF SEAMAN

 RUSHTON MEADOWS PH 4 — ENTRY:11948011 CENTER 1/4 CORNER OF S17, T3S, R1W, SLB&M FOUND 2.5' FTB (NO DATE FOUND) 17 SALT LAKE COUNTY MONUMENT

APPROVED AS TO FORM THIS _____ DAY OF _

SALT LAKE COUNTY FLOOD CONTROL

-POINT OF

BEGINNING

- LOT 2 ALBERTSON'S 10400 -

SOUTH STREET SUBDIVISION

JORDAN PARKWAY

MEMBERS, LLC

ENTRY: 11415887

CENTURYLINK DATE SALT LAKE COUNTY FLOOD CONTROL DATE **ROCKY MOUNTAIN POWER** QUESTAR GAS CO. DATE COMCAST CABLE CO. OFFICE OF THE CITY ATTORNEY SOUTH JORDAN CITY MAYOR

862.47' (TIE)

GRAPHIC SCALE

1 inch = 40 ft.

SURVEYOR'S CERTIFICATE

, JUSTIN LUNDBERG, DO HEREBY CERTIFY THAT I AM A PROFESSIONAL LAND SURVEYOR, AND THAT I HOLD LICENSE NUMBER 12554439 AS PRESCRIBED UNDER THE LAWS OF THE STATE OF UTAH. I FURTHER CERTIFY THAT BY THE AUTHORITY OF THE OWNERS, I HAVE MADE A SURVEY OF THE TRACT OF LAND SHOWN ON THIS PLAT AND DESCRIBED BELOW, AND HAVE SUBDIVIDED SAID TRACT OF LAND INTO LOTS, STREETS, AND PARCELS, HEREAFTER TO BE

HARVEST POINTE WEST TOWNHOMES AMENDMENT PLAT

AND THAT THE SAME HAS BEEN CORRECTLY SURVEYED AND STAKED ON THE GROUND AS SHOWN ON THIS PLAT.

FOR REVIEW

JUSTIN LUNDBERG Professional Land Surveyor License No. 12554439

BOUNDARY DESCRIPTION

A part of Lot 6 of ALBERTSON'S 10400 SOUTH STREET SUBDIVISION according to the official plat thereof recorded September 15, 2002 as Entry No. 8343187 in Book 2002P at Page 243 in the Salt Lake County Recorder's Office, Being a part of the Northwest Quarter of Section 17, Township 3 South, Range 1 West, Salt Lake Base and Meridian (Basis of Bearing: N89°57'00"W between the Northwest Corner and the North Quarter 1/4 of Section 17), located in South Jordan City, Salt Lake County, Utah, being more particularly described as follows:

Beginning at a point located on the south boundary line of Albertson's 10400 South Street Subdivision, said point being N0°02'01"W 363.18 feet along the 1/4 section line and S89°57'59"W 862.47 feet from the Center Quarter Corner of Section 17, Township 3 South, Range 1 West, Salt Lake Base and Meridian; thence along said subdivision the following two (2) courses: (1) N89°57'00"W 461.67 feet; thence (2) N00°02'34"W 278.37 feet; thence Easterly along the arc of a non-tangent curve to the right having a radius of 28.00 feet (radius bears: \$25°24'41"E) a distance of 12.42 feet through a central angle of 25°24'41" Chord: N77°17'40"E 12.32 feet; thence East 93.31 feet; thence Southerly along the arc of a non-tangent curve to the right having a radius of 14.50 feet (radius bears: S51°47'44"W) a distance of 9.67 feet through a central angle of 38°13'14" Chord: S19°05'39"E 9.49 feet; thence S00°00'58"W 123.41 feet; thence S89°55'43"E 353.47 feet; thence South 148.66 feet to the point of beginning.

Containing 1.91 acres +/-20 Lots and 4 Parcels

OWNER'S DEDICATION

KNOWN ALL BY THESE PRESENT THAT WE, THE UNDERSIGNED OWNERS OF THE DESCRIBED TRACT OF LAND ABOVE, HAVING CAUSED THE SAME TO BE SUBDIVIDED INTO LOTS AND STREETS TO HEREAFTER BE KNOWN AS

HARVEST POINTE WEST TOWNHOMES AMENDMENT PLAT

DO HEREBY DEDICATE FOR THE PERPETUAL USE OF THE PUBLIC ALL PARCELS OF LAND SHOWN ON THIS PLAT AS INTENDED FOR PUBLIC USE, AND WARRANT, DEFEND, AND SAVE THE CITY HARMLESS AGAINST ANY EASEMENTS OR OTHER ENCUMBRANCES ON THE DEDICATED STREETS WHICH WILL INTERFERE WITH THE CITY'S USE, OPERATION, AND MAINTENANCE OF THE STREETS AND DO FURTHER DEDICATE THE EASEMENTS AS SHOWN FOR THE USE BY ALL SUPPLIERS OF UTILITY OR OTHER NECESSARY SERVICES. PURSUANT TO UTAH CODE 10-9A-604(1)(D) THE OWNER HEREBY CONVEYS PRIVATE STREETS, PARCELS A, B, C, AND E, AS INDICATED HEREON, TO HARVEST POINTE TOWNHOMES HOMEOWNERS ASSOCIATION INC., WITH A REGISTERED ADDRESS OF 225 S 200 E #200, SALT LAKE CITY, UTAH

IN WITNESS WHEREOF, WE HAVE HEREUNTO SET OUR HANDS THIS	DAY OF
A.D. 20	

LIMITED LIABILITY ACKNOWLEDGMENT

STATE OF UTAH

OUNTY OF			
ON THE DAY OF	A.D. 20	PERSONALLY APPEARE	D BEFOR
IE , THE UNDERSIGNED NOTARY PUBL	IC, IN AND FO	OR THE COUNTY OF	
, IN SAID STATE OF	UTAH,		, WHO
FTER BEING DULY SWORN ACKNOWL	EDGED TO M	ME THAT HE/SHE IS THE	

L.L.C., A UTAH L.L.C. AND THAT HE/SHE SIGNED THE OWNER'S DEDICATION FREELY AND VOLUNTARILY FOR AND IN BEHALF OF SAID LIMITED LIABILITY COMPANY FOR THE PURPOSES THEREIN MENTIONED.

OMMISSION EXPIRES:		
	A NOTARY PUBLIC COMMIS	SSIONED IN
	UTAH RESIDING IN	COUNTY

MY COMMISSION No. PRINTED FULL NAME OF NOTARY

HARVEST POINTE WEST TOWNHOMES AMENDMENT PLAT

VACATING AND AMENDING PART OF LOT 6 OF ALBERTON'S 10400

LOCATED IN THE NW 1/4 OF SECTION 17, T3S, R1W, SALT LAKE BASE & MERIDIAN SOUTH JORDAN CITY, SALT LAKE COUNTY, UTAH

SALT LAKE COUNTY RECORDER

RECORDED #
TATE OF UTAH, COUNTY OF SALT LAKE, RECORDED AND FILED AT THE REQUEST OF:

	CALTELAGE COLDITY DEDITY DECOD

MIDVALE, UT 84047 PH: (801) 352-0075

LAT PREPARED BY 6949 SOUTH HIGH TECH DRIVE SUITE 200

SHEET 1 of 2

SALT LAKE VALLEY HEALTH DEPARTMENT APPROVED AS TO FORM THIS DAY OF _____, A.D., 20__

SALT LAKE VALLEY HEALTH DEPARTMENT

APPROVED AS TO FORM THIS ____ DAY OF

GENERAL MANAGER

SOUTH VALLEY SEWER DISTRICT

RUSHTON MEADOWS PH 1

ENTRY:11861022

NORTH 93.31'

LOT108

APPROVED AS TO FORM THIS DAY OF 20____ BY THE SOUTH JORDAN CITY PLANNER.

CITY PLANNER

SOUTH JORDAN CITY PLANNNER

I HEREBY CERTIFY THAT THIS OFFICE HAS EXAMINED THIS PLAT AND IT IS CORRECT IN ACCORDANCE WITH INFORMATION ON FILE

SOUTH JORDAN CITY ENGINEER

SOUTH JORDAN CITY ENGINEER

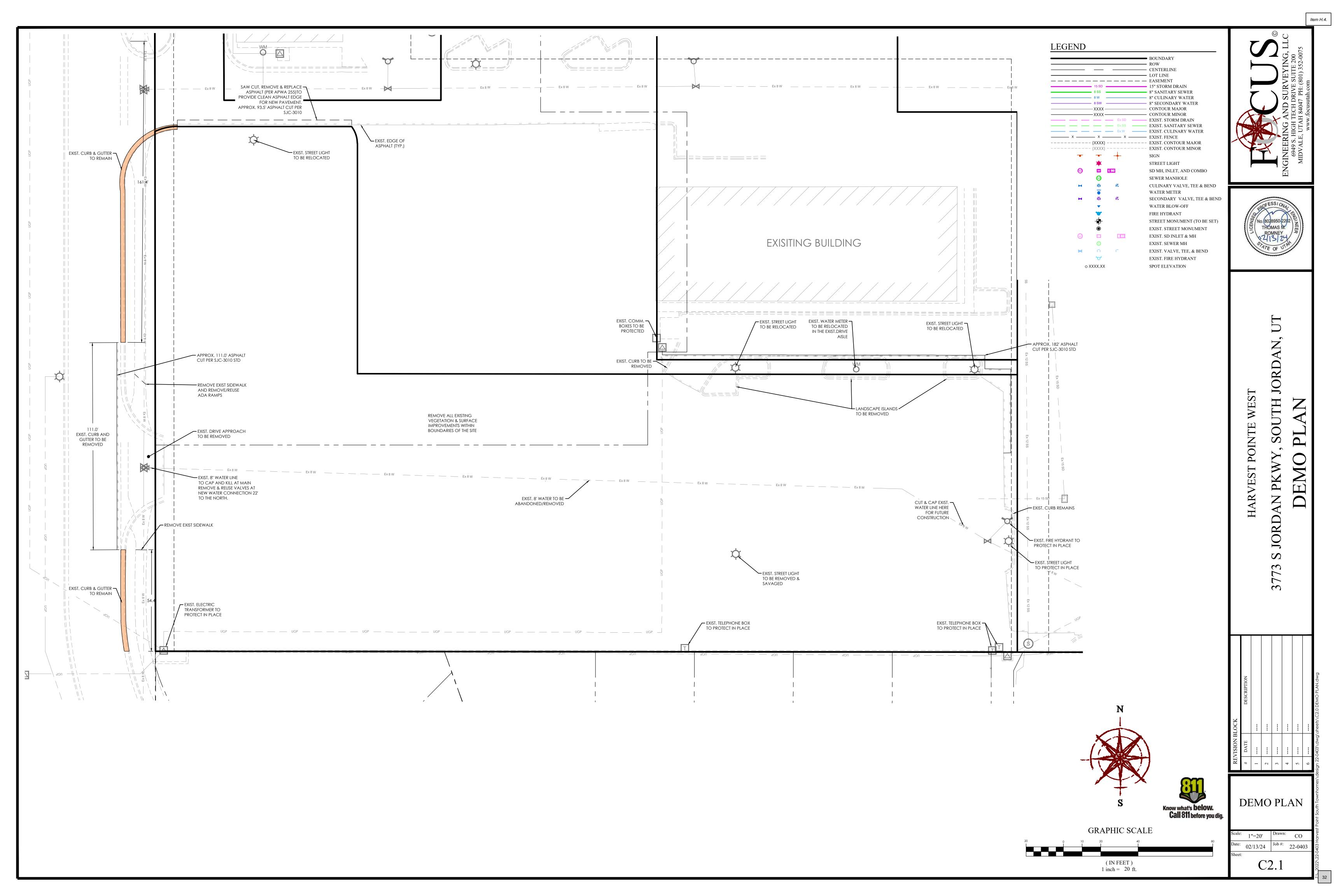
ATTORNEY FOR SOUTH JORDAN CITY

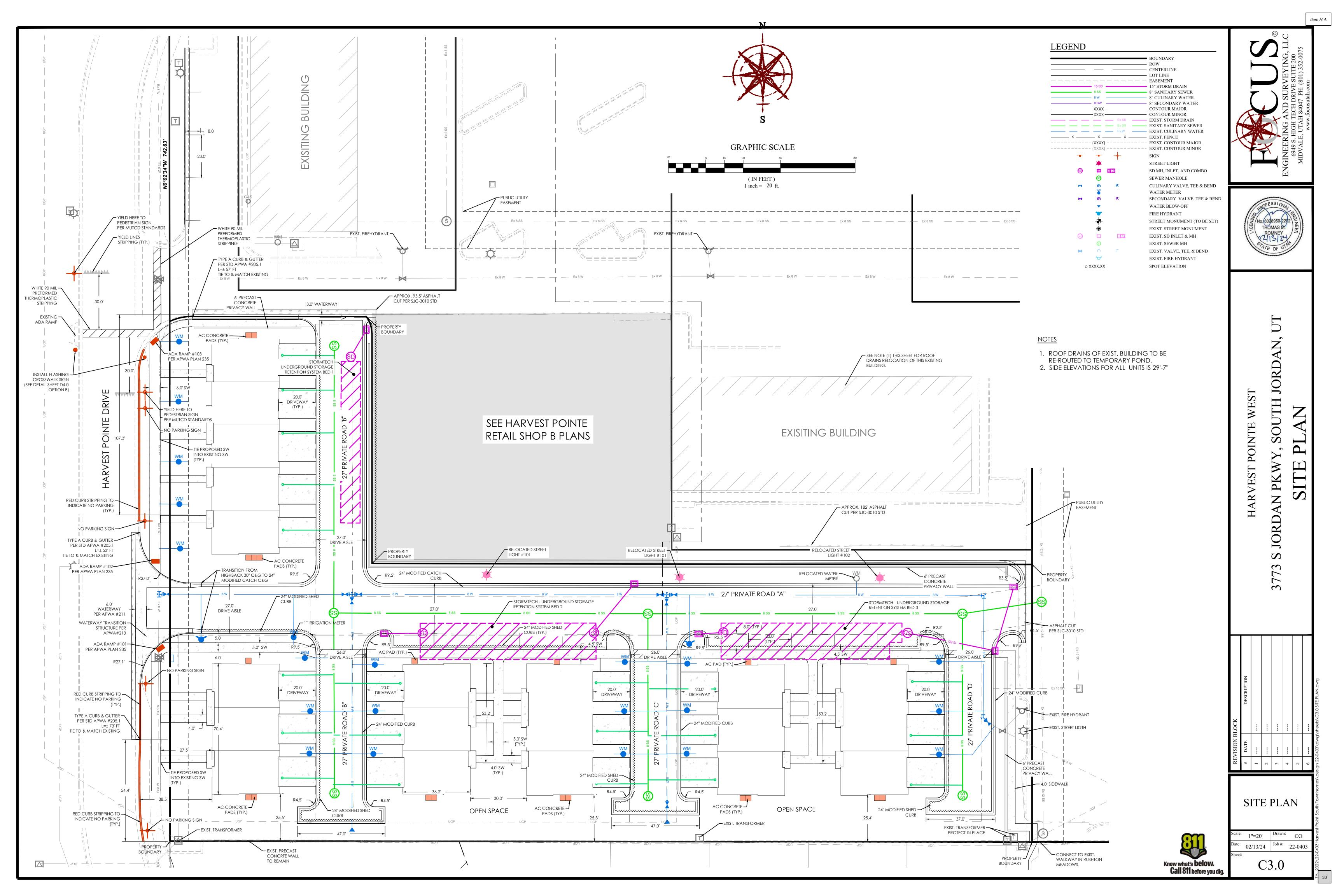
CITY CLERK

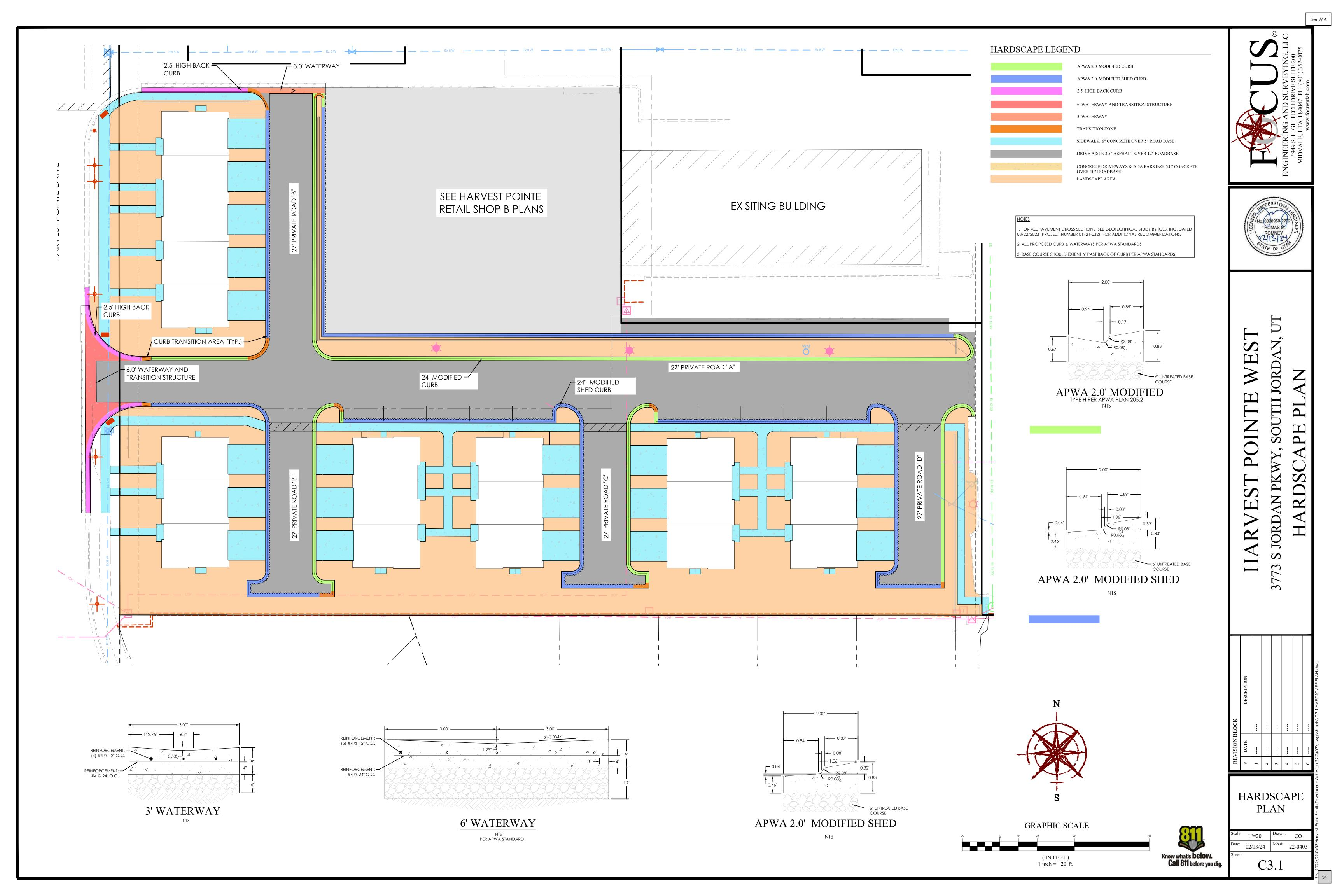
APPROVED AS TO FORM THIS DAY OF

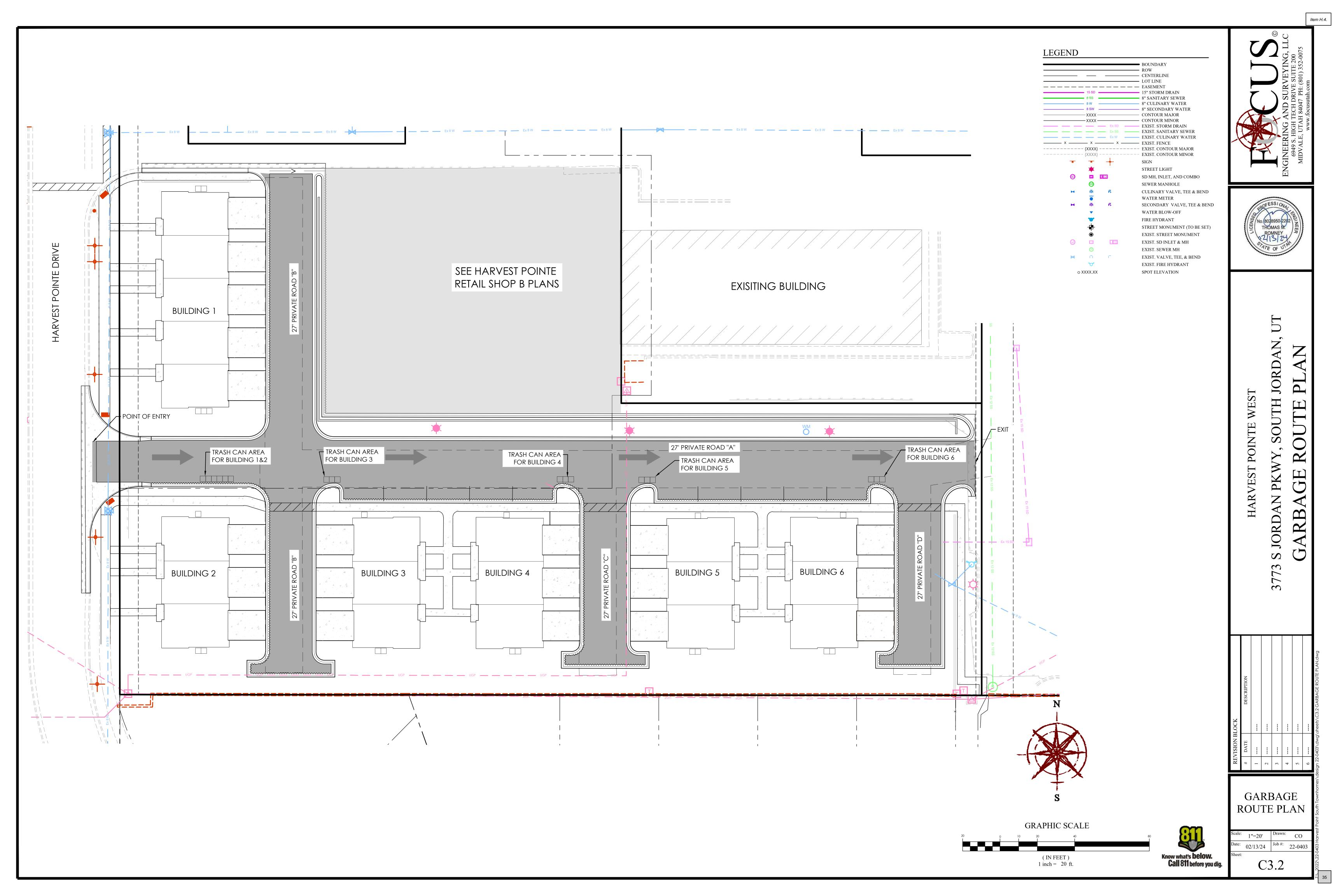
EASEMENT APPROVAL

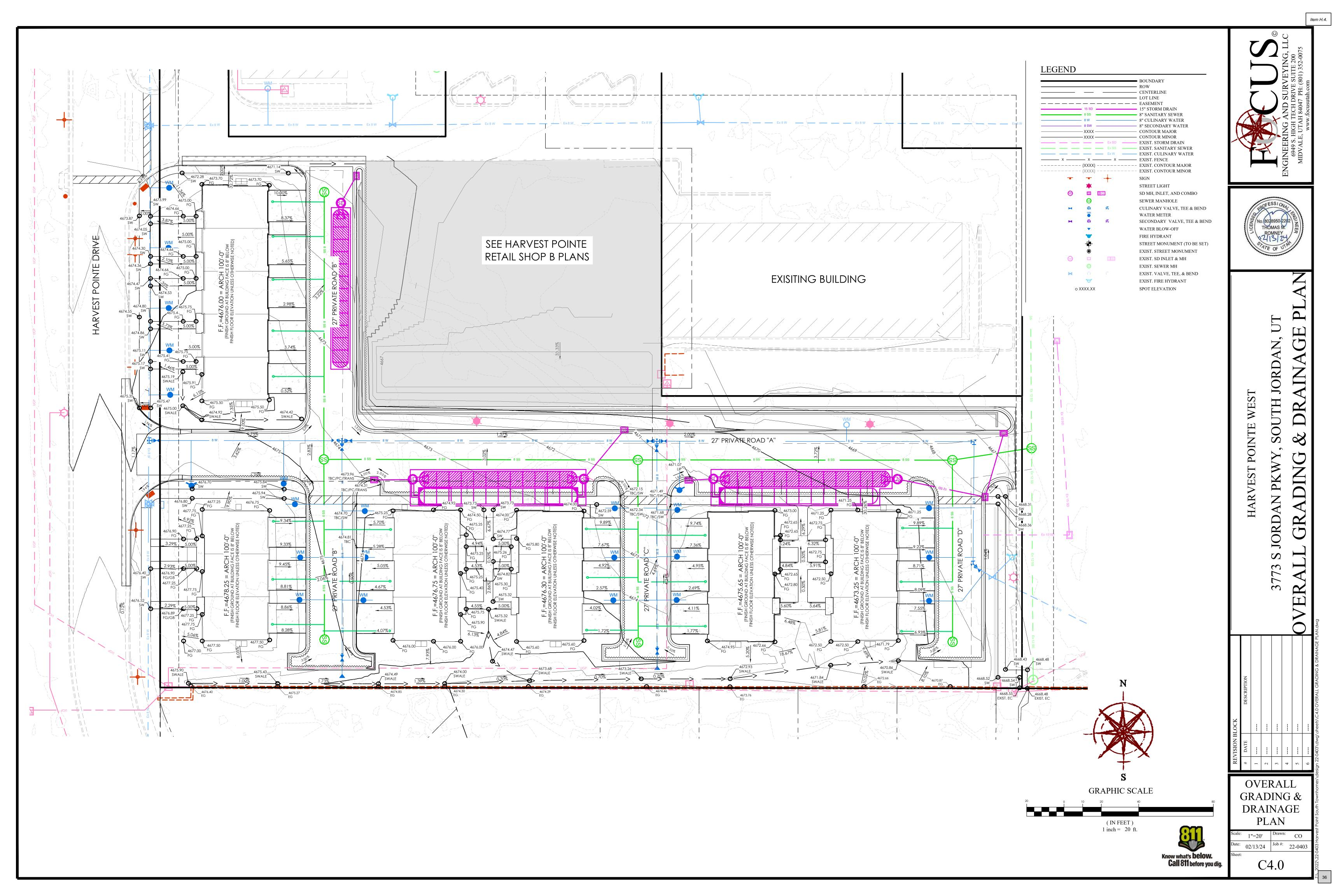
SALT LAKE COUNTY DEPUTY RECORDER

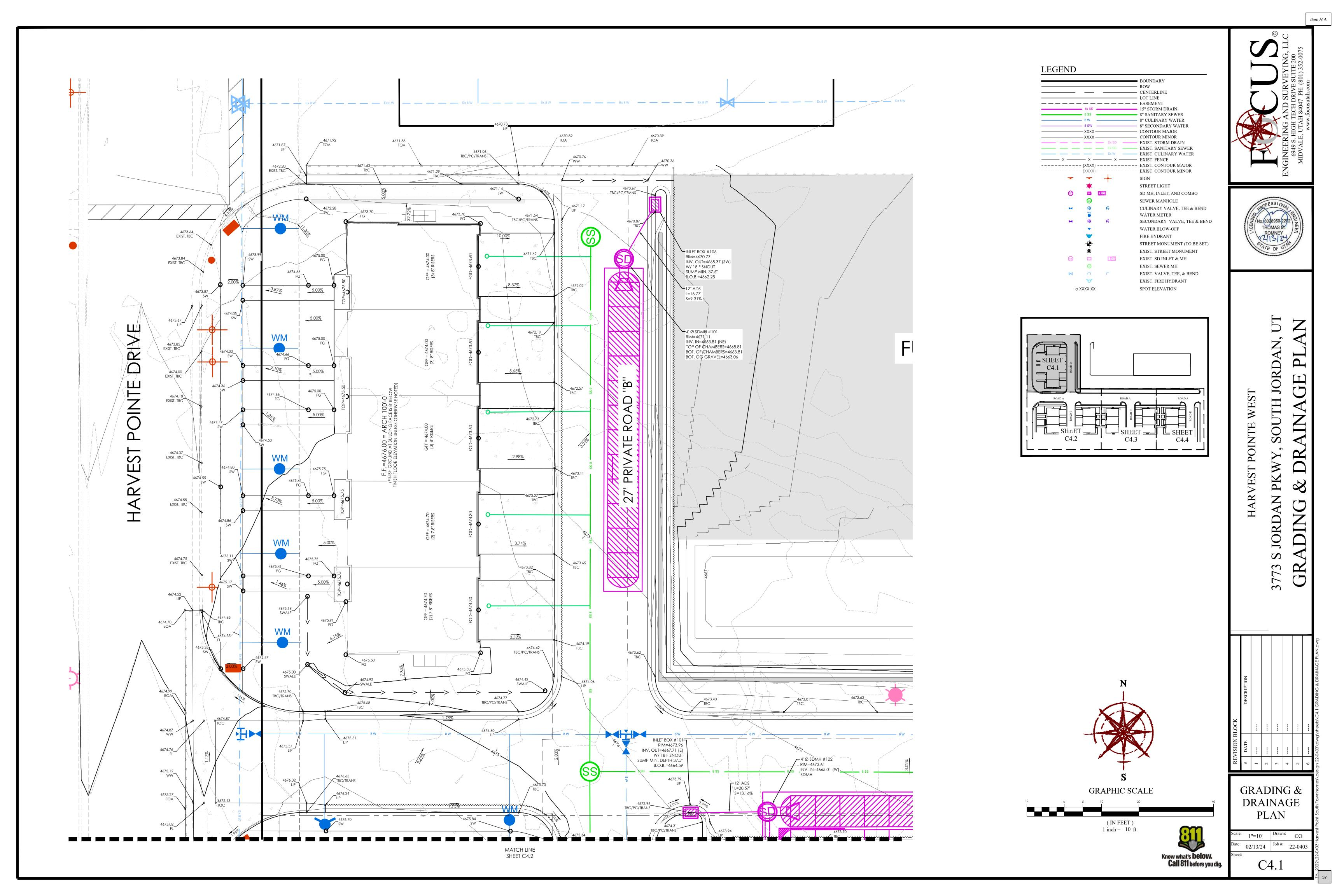





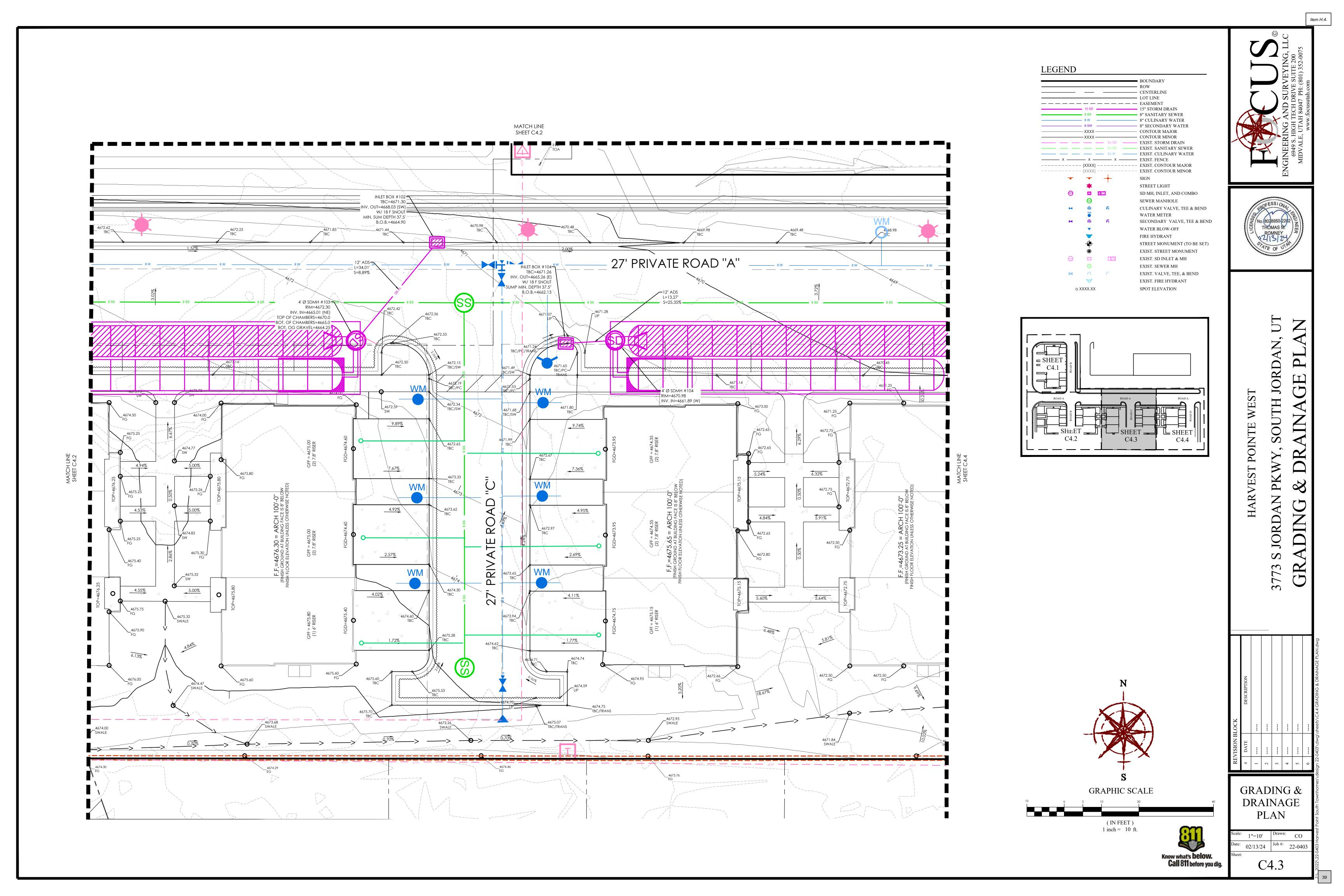


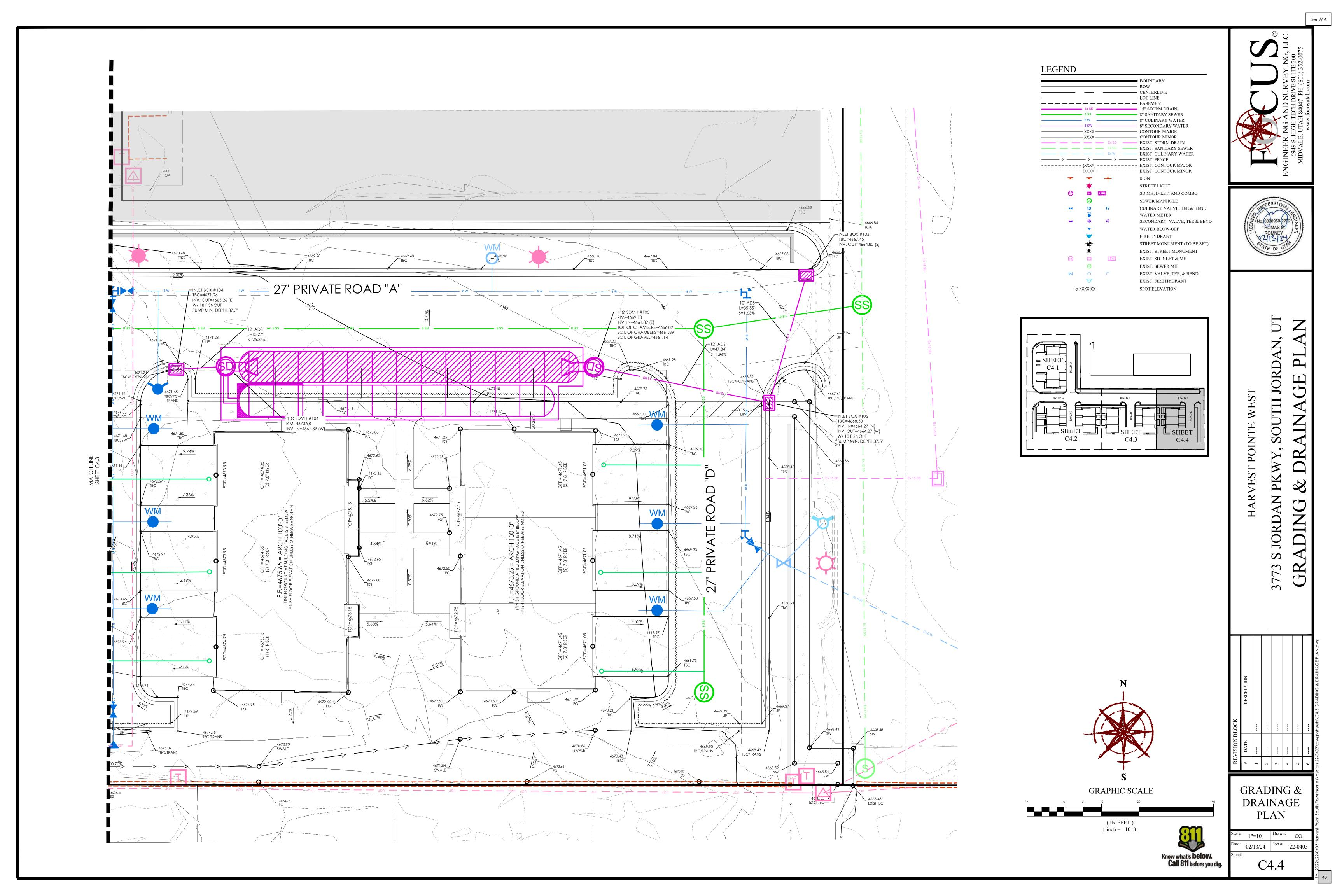


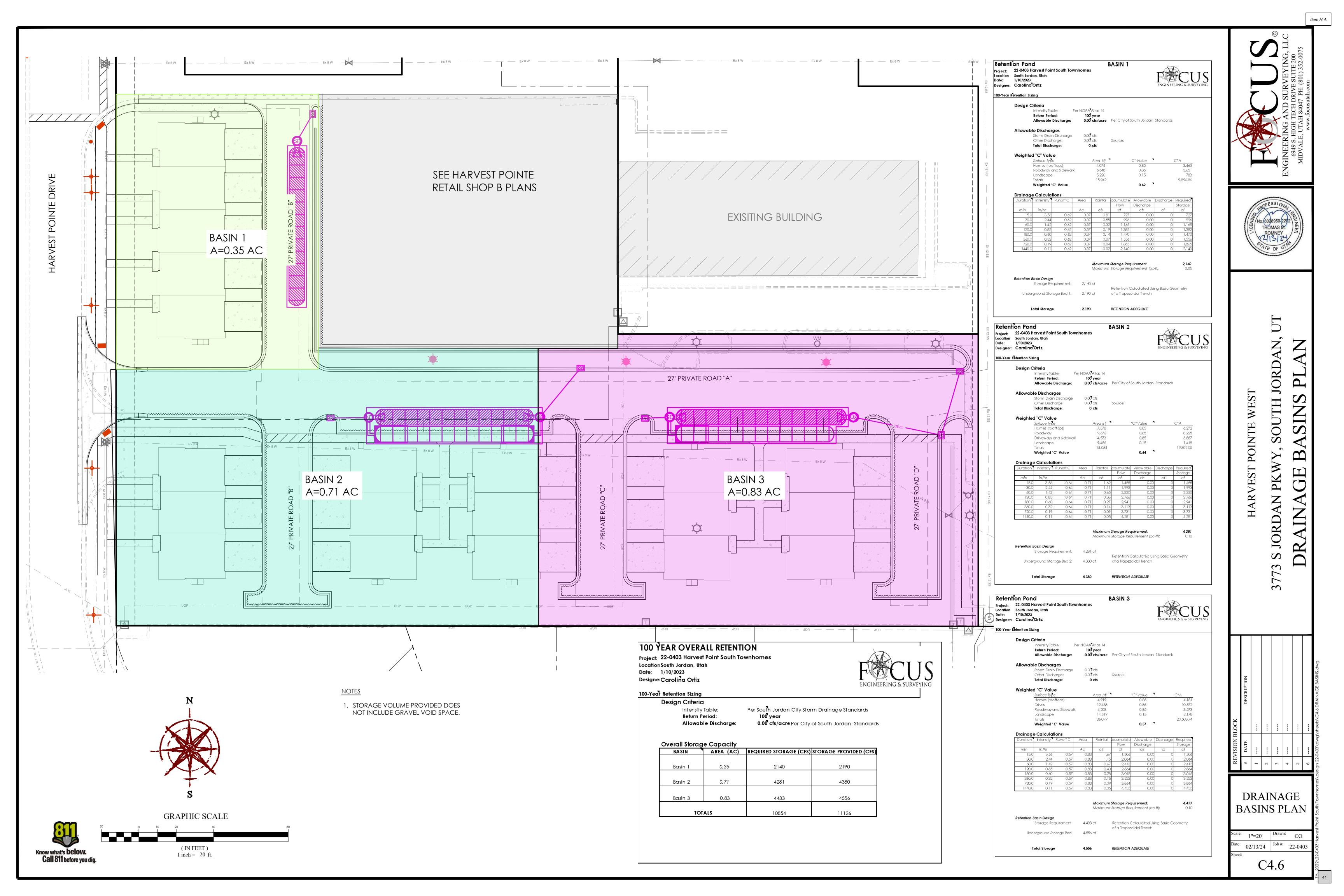


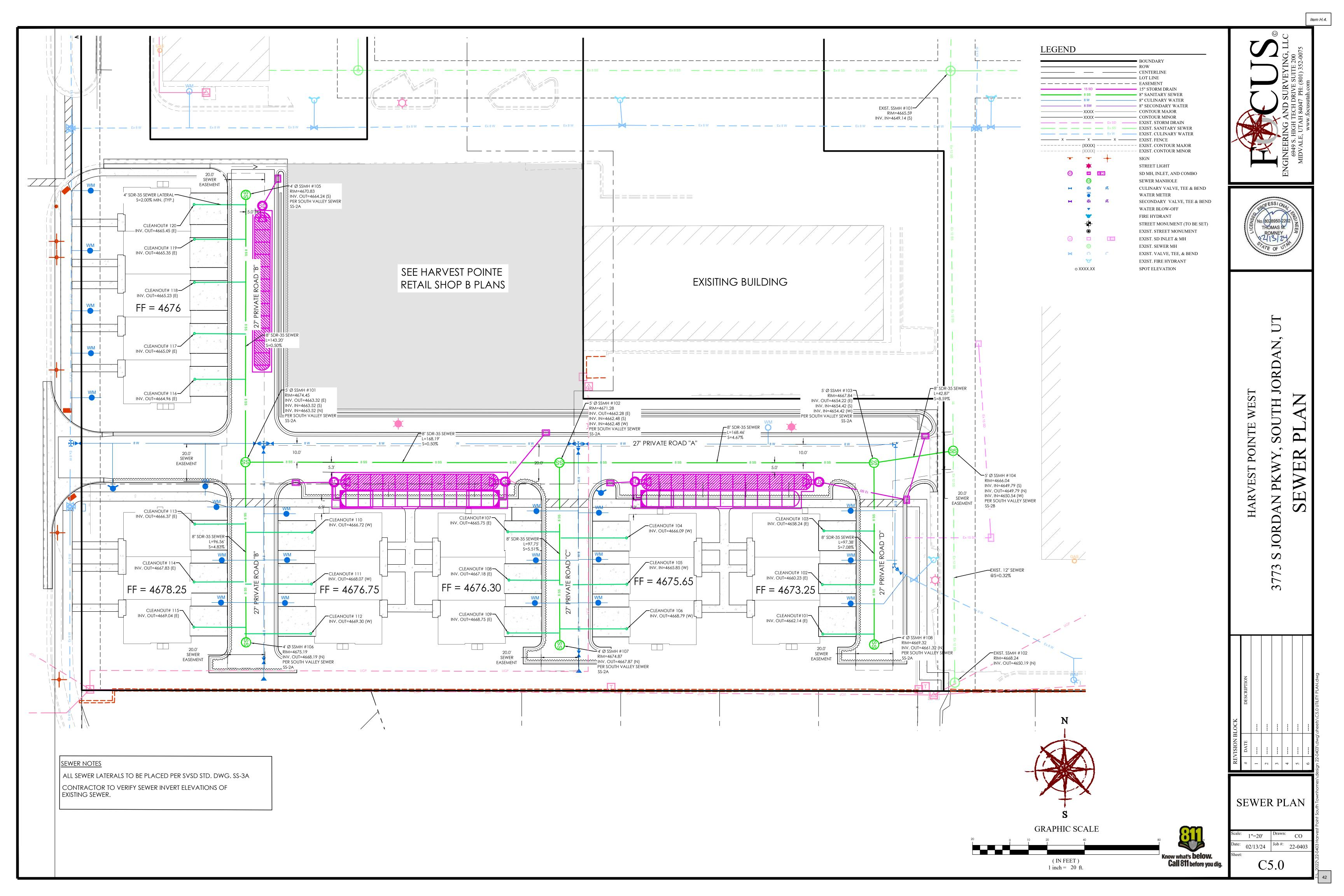


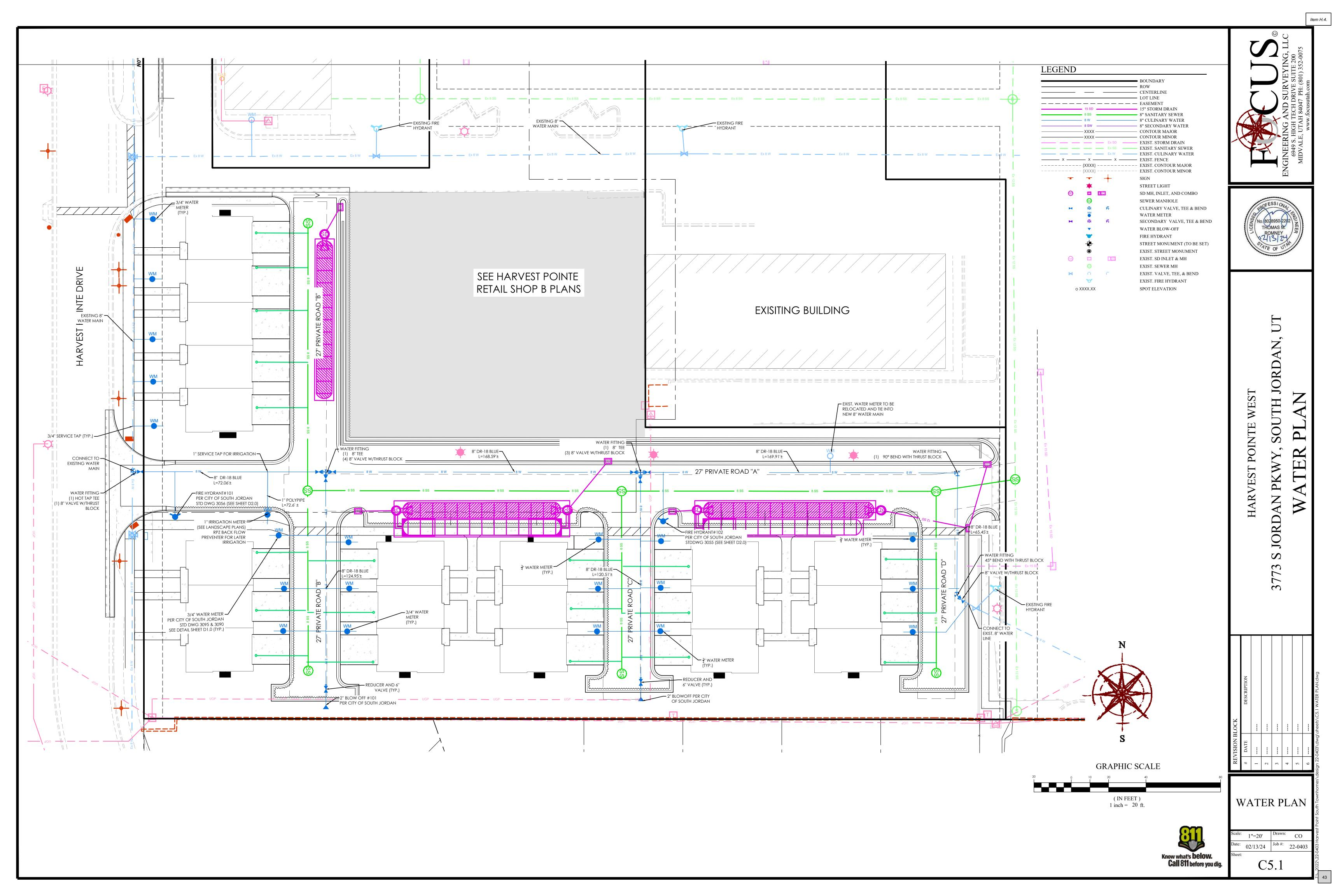


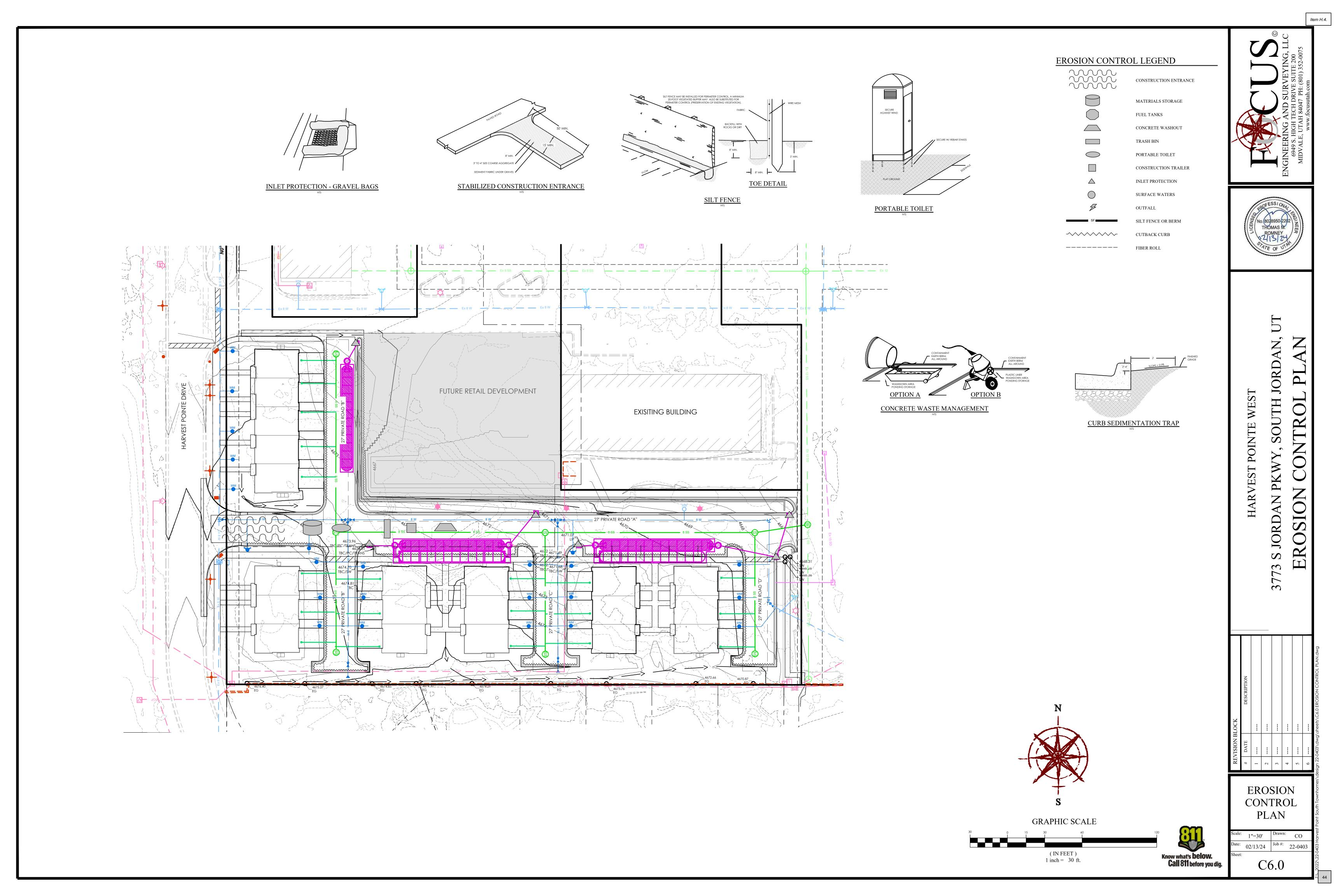




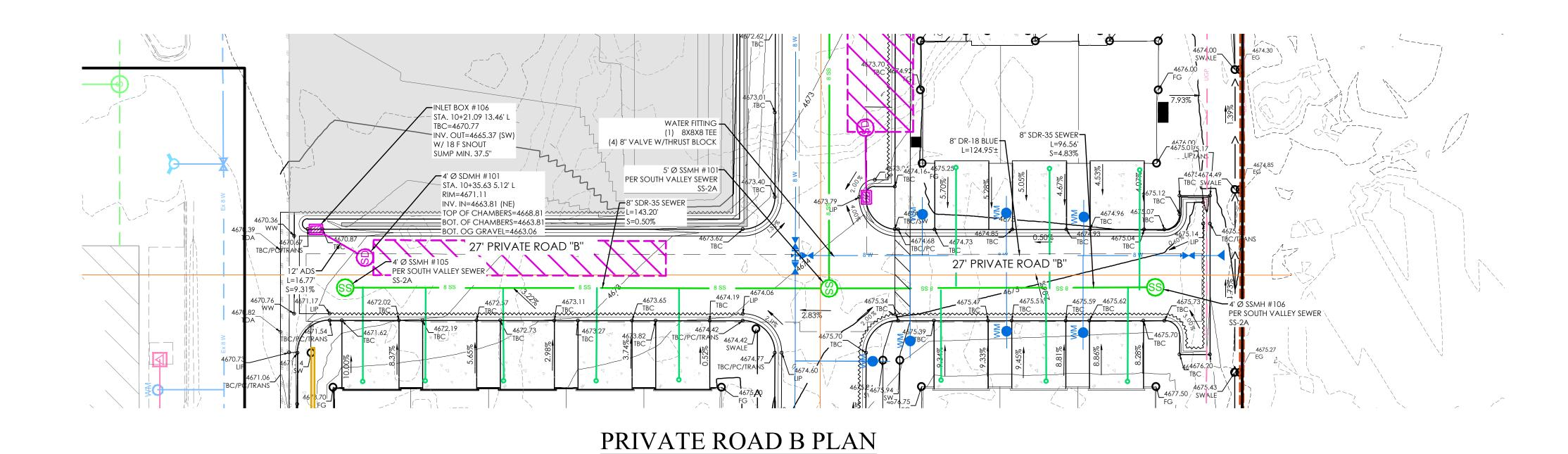


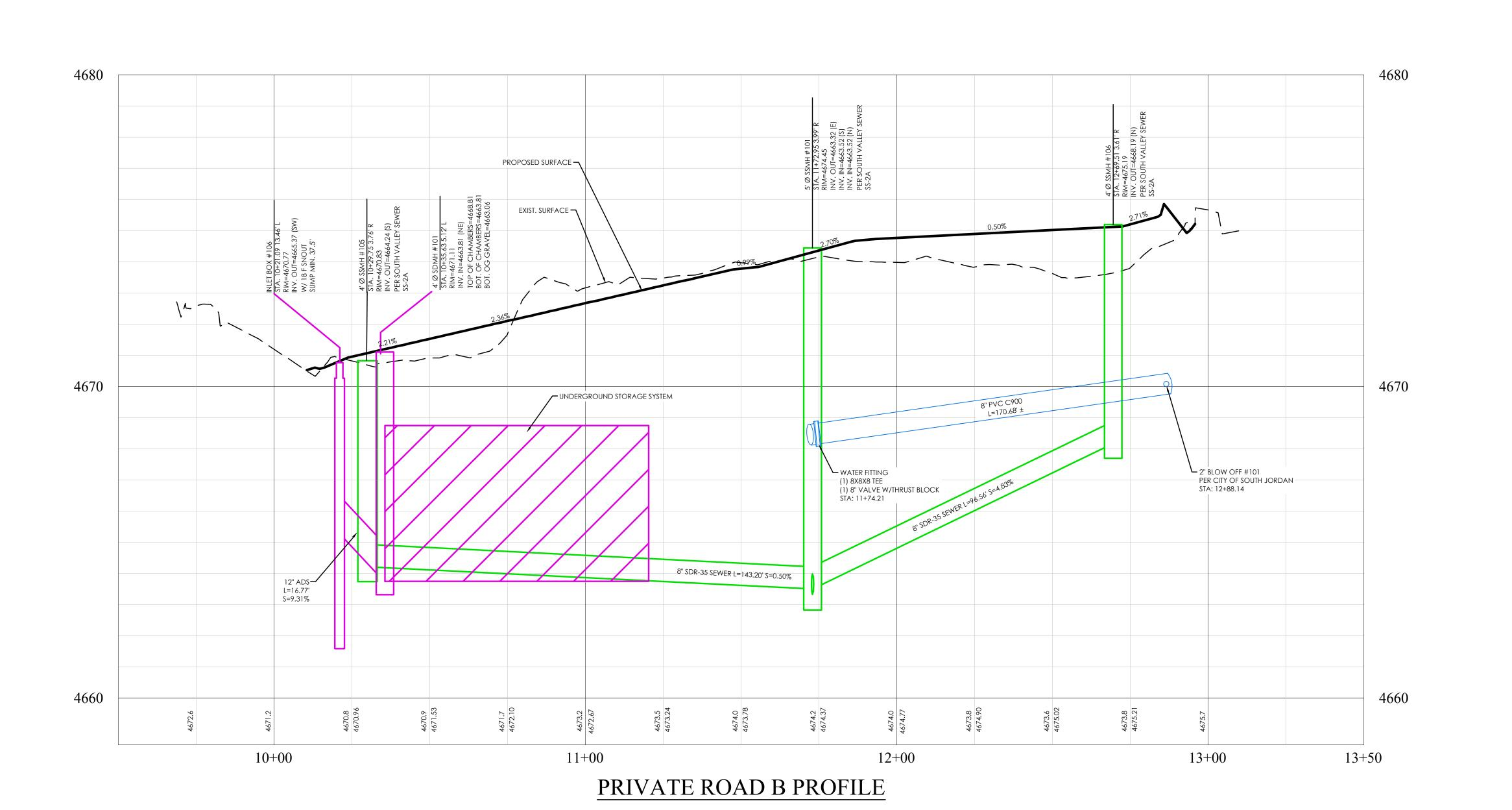













LEGEND 15" STORM DRAIN 8" SANITARY SEWER - 8" CULINARY WATER - 8" SECONDARY WATER CONTOUR MAJOR CONTOUR MINOR EXIST. STORM DRAIN - EXIST. SANITARY SEWER EXIST. CULINARY WATER X — X EXIST. FENCE ----- (XXXX) ----- EXIST. CONTOUR MAJOR EXIST. CONTOUR MINOR STREET LIGHT SD MH, INLET, AND COMBO SEWER MANHOLE CULINARY VALVE, TEE & BEND WATER METER SECONDARY VALVE, TEE & BEND WATER BLOW-OFF FIRE HYDRANT STREET MONUMENT (TO BE SET) EXIST. STREET MONUMENT EXIST. SD INLET & MH EXIST. SEWER MH

EXIST. VALVE, TEE, & BEND EXIST. FIRE HYDRANT

SPOT ELEVATION



o XXXX.XX

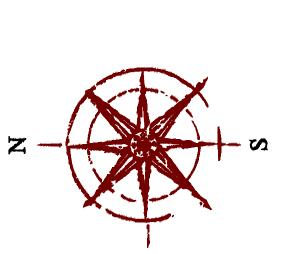
 $\frac{KEY\ MAP}{\text{N.T.S}}$

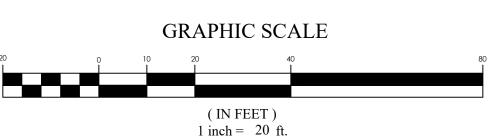
SOUTH VALLEY SEWER DISTRICT NOTES:

1. ALL SEWER CONSTRUCTION SHALL COMPLY WITH SOUTH VALLEY SEWER DISTRICT'S DESIGN STANDARDS AND SPECIFICATIONS. 2. CONTRACTOR SHALL FIELD VERIFY LOCATIONS AND INVERT ELEVATIONS OF EXISTING MANHOLES AND OTHER UTILITIES BEFORE STAKING OR CONSTRUCTING ANY NEW SEWER LINES.

3. FOUR FEET MIN. OF COVER IS REQUIRED OVER ALL SEWER LINES. 4. SHALLOW SEWER DEPTHS! CONTRACTOR SHALL VERIFY SEWER LATERAL DEPTH AND SET FOUNDATION ELEVATION TO PROVIDE ADEQUATE FALL INTO SEWER LATERAL. BUILDINGS WITH A BASEMENT MAY NOT HAVE SEWER SERVICE AVAILABLE FOR BASEMENT.

> **BENCHMARK** NORTH WEST CORNER OF SECTION 17 TOWNSHIP 03 SOUTH, RANGE 01 WEST SALT LAKE BASE AND MERIDIAN ELEV: 4692.36 DATUM: NAVD 88







ROAD B PROFILE PLAN

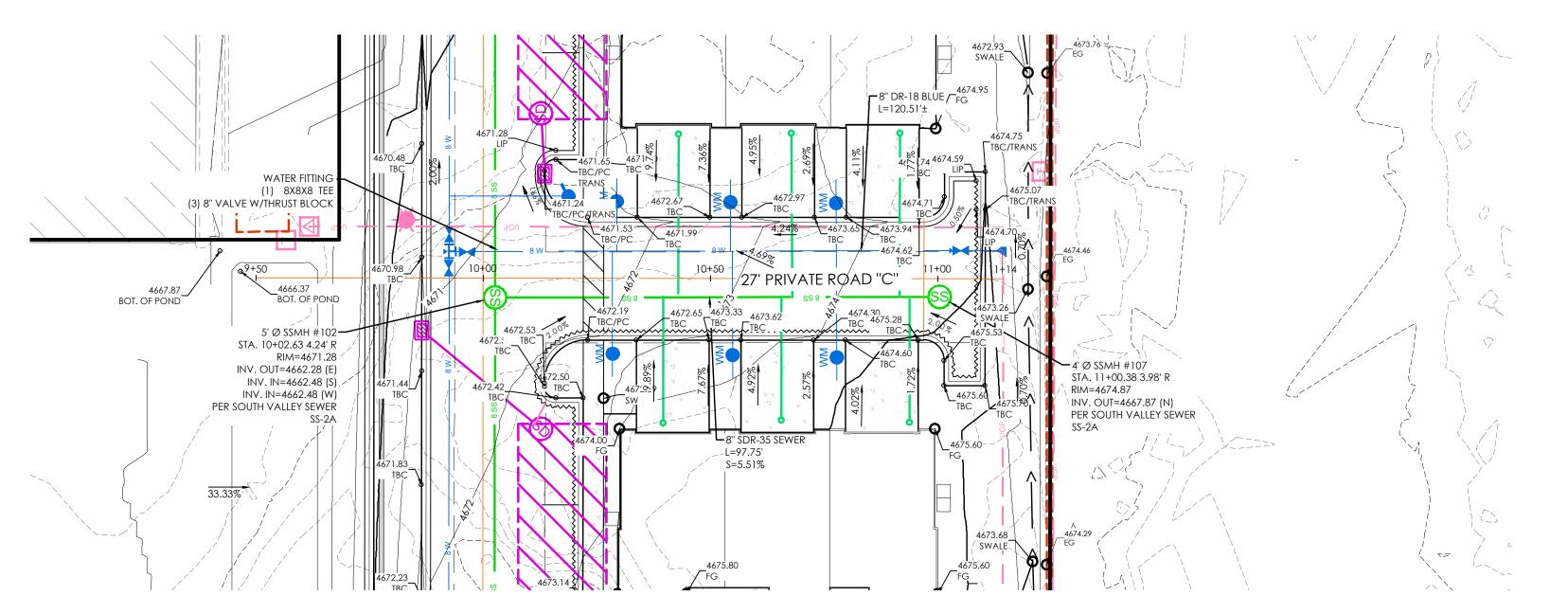
JORDAN PKV

3

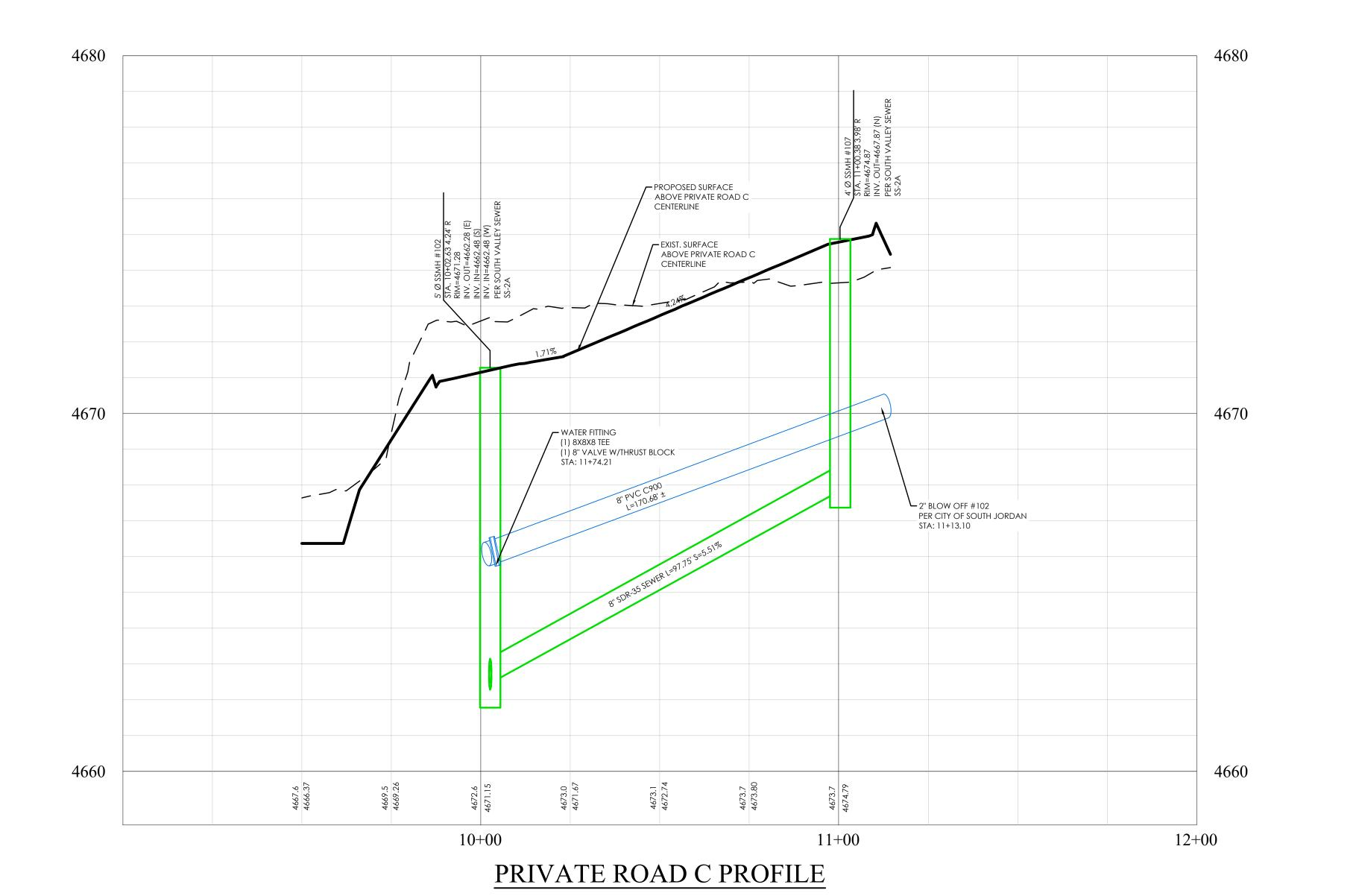
377.

HARVEST

1"=20' 02/13/24 Job #: 22-0403 PP2.0



PRIVATE ROAD C PLAN



LEGEND

LOT LINE ■ 15" STORM DRAIN 8" SANITARY SEWER - 8" CULINARY WATER - 8" SECONDARY WATER CONTOUR MAJOR CONTOUR MINOR EXIST. STORM DRAIN EXIST. SANITARY SEWER EXIST. CULINARY WATER X — X — X — EXIST. FENCE ----- (XXXX) ----- EXIST. CONTOUR MAJOR - EXIST. CONTOUR MINOR STREET LIGHT SD MH, INLET, AND COMBO SEWER MANHOLE WATER METER





SOUTH JORD

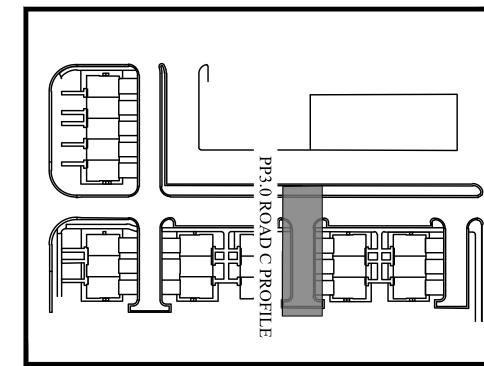
PKW

JORDAN

3

377.

HARVEST



o XXXX.XX

KEY MAP

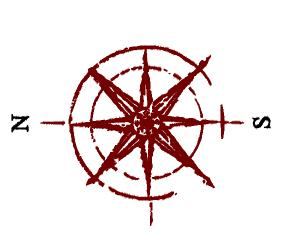
SOUTH VALLEY SEWER DISTRICT NOTES:

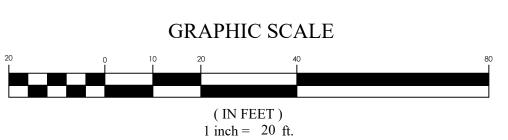
1. ALL SEWER CONSTRUCTION SHALL COMPLY WITH SOUTH VALLEY SEWER DISTRICT'S DESIGN STANDARDS AND SPECIFICATIONS. 2. CONTRACTOR SHALL FIELD VERIFY LOCATIONS AND INVERT ELEVATIONS OF EXISTING MANHOLES AND OTHER UTILITIES BEFORE STAKING OR CONSTRUCTING ANY NEW SEWER LINES.

3. FOUR FEET MIN. OF COVER IS REQUIRED OVER ALL SEWER LINES. 4. SHALLOW SEWER DEPTHS! CONTRACTOR SHALL VERIFY SEWER LATERAL DEPTH AND SET FOUNDATION ELEVATION TO PROVIDE ADEQUATE FALL INTO SEWER LATERAL. BUILDINGS WITH A BASEMENT MAY NOT HAVE SEWER SERVICE AVAILABLE FOR BASEMENT.

BENCHMARK

NORTH WEST CORNER OF SECTION 17 TOWNSHIP 03 SOUTH, RANGE 01 WEST SALT LAKE BASE AND MERIDIAN ELEV: 4692.36 DATUM: NAVD 88

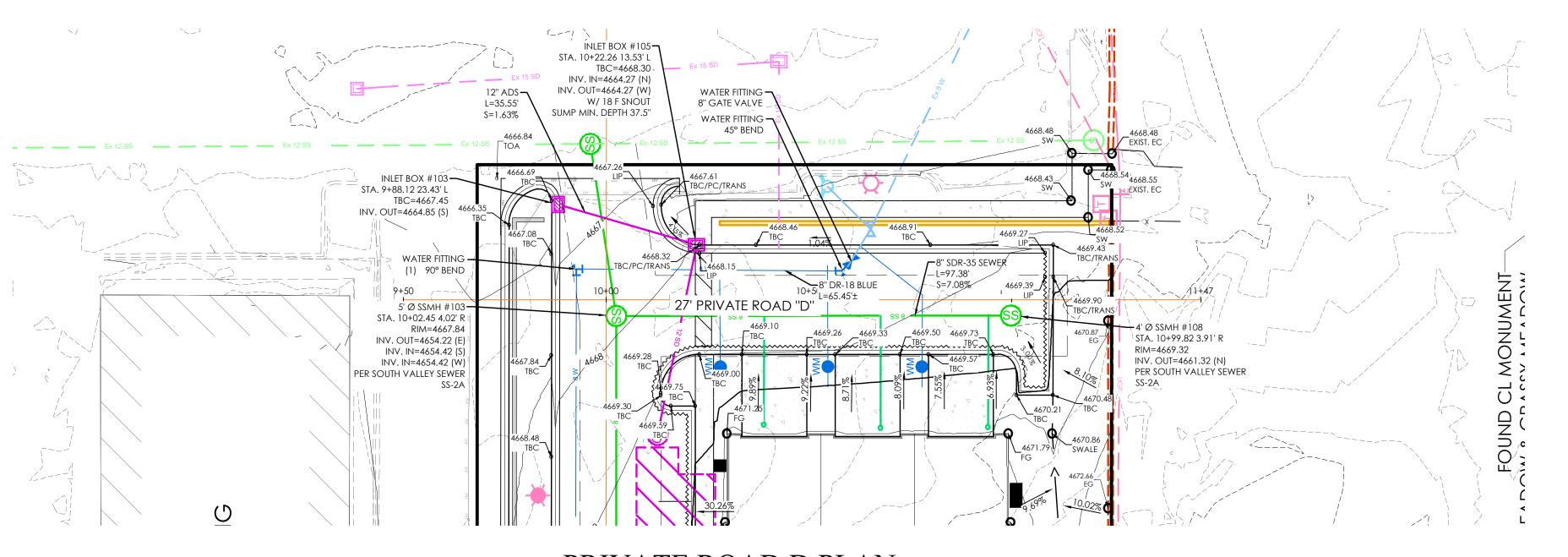




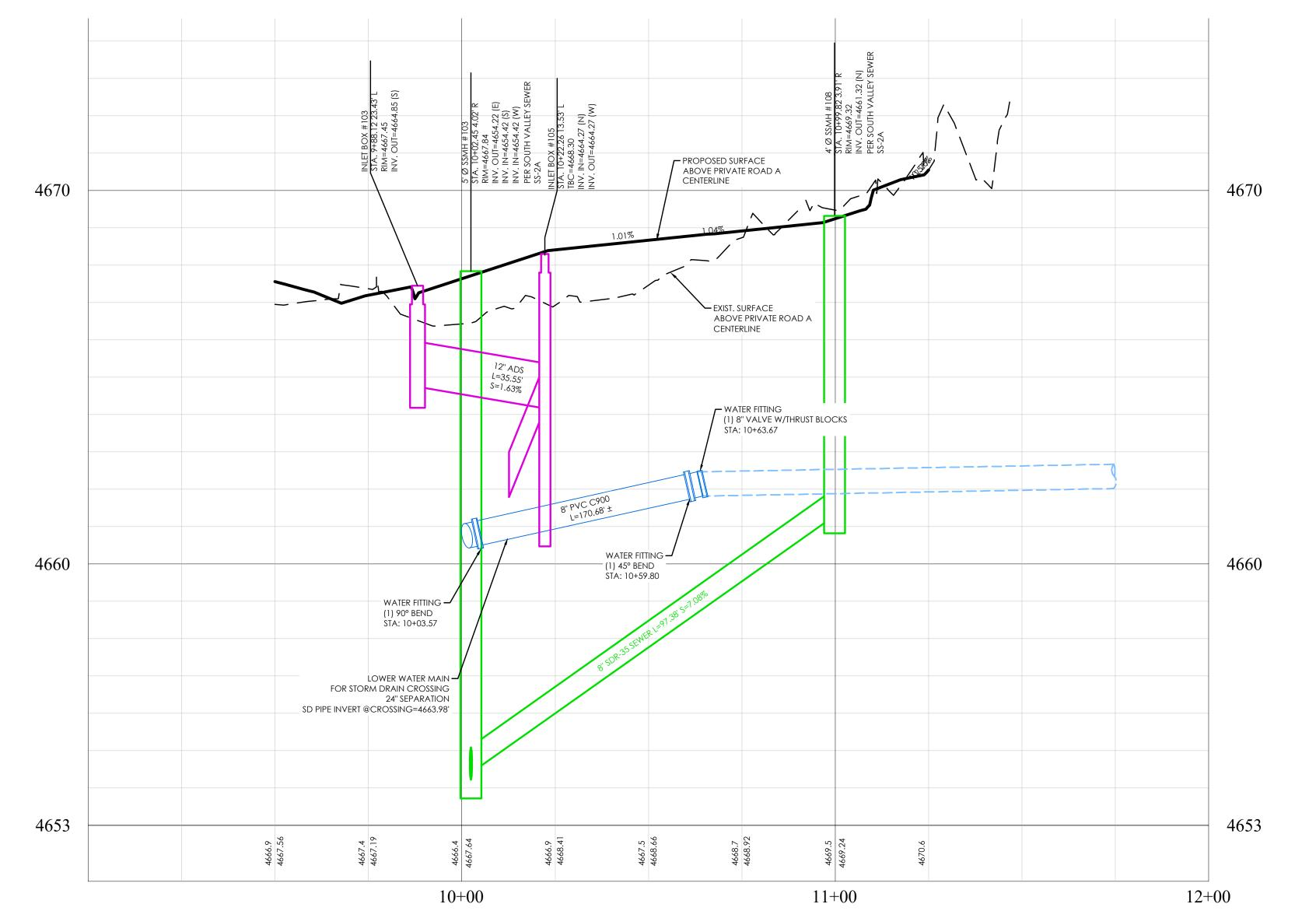





1"=20' 02/13/24 Job #: 22-0403 PP3.0









PRIVATE ROAD D PROFILE










JOR SOUTH

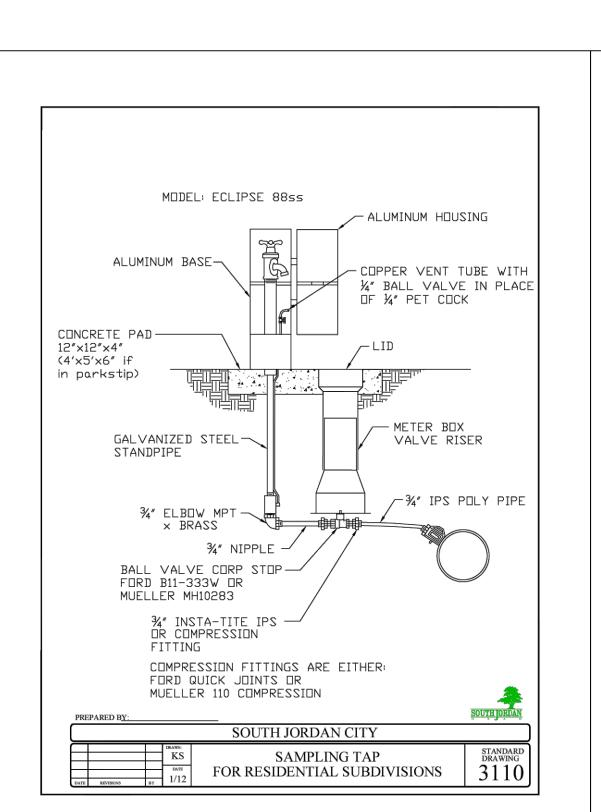


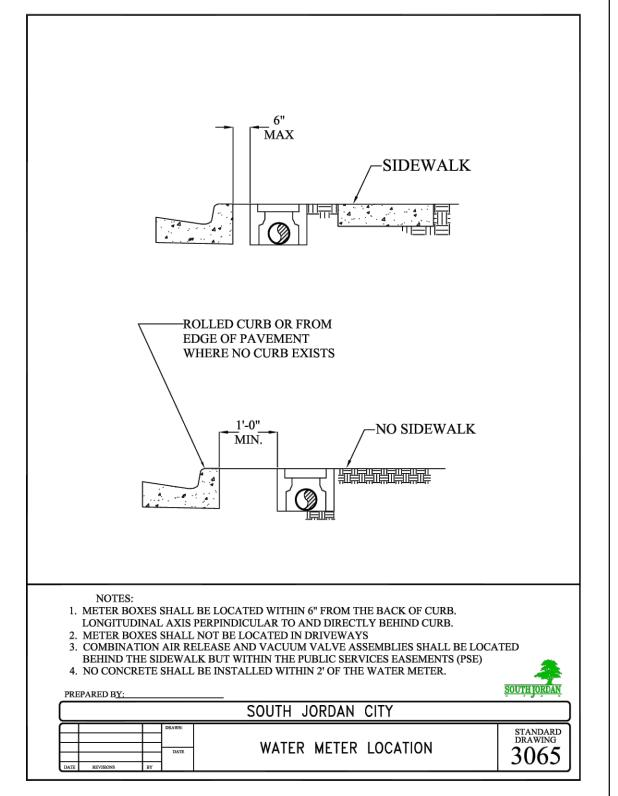


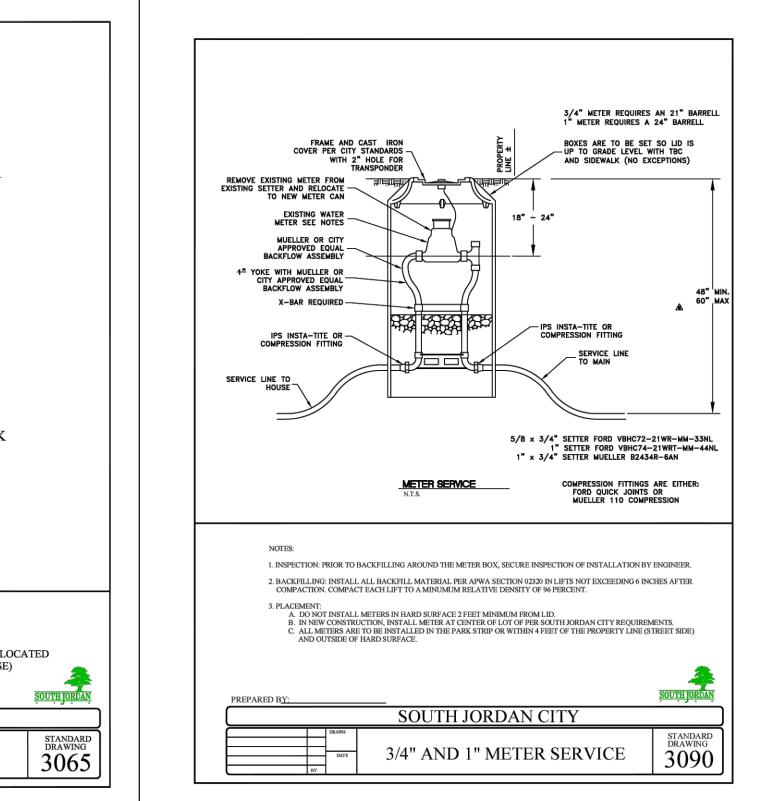


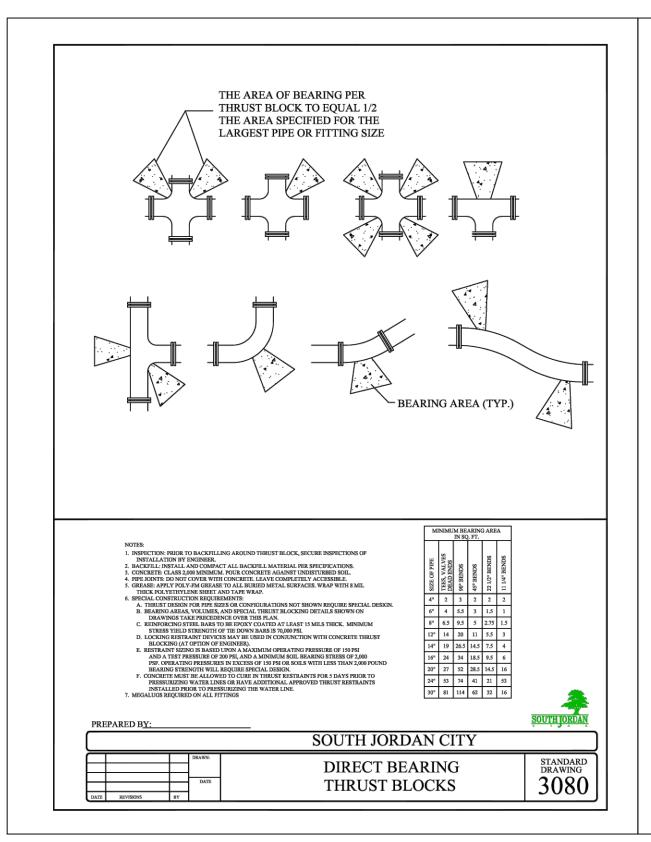


1''=XX'02/13/24 Job #: 22-0403









STAINLESS STEEL TAPPING SLEEVE WITH FLG

1. REFER TO SECTION 3.3.8 'MAIN LINE VALVES' FOR TAPPING SLEEVE AND VALVE REQUIREMENTS, AND SECTION 3.7.9 'HOT TAPPING' FOR

2. SEE SECTION 3.3.4 'MAIN LINE FITTING' AND SECTION 3.7.11 'INSTALLATION OF VALVES AND FITTINGS' FOR INSTALLATION AND

RECOMMENDED MATERIALS - STAINLESS STEEL TAPPING SLEEVE WITH FLG

SOUTH JORDAN CITY

MECHANICAL JOINT

TAPPING SLEEVE

SOUTH JORDAN

3045

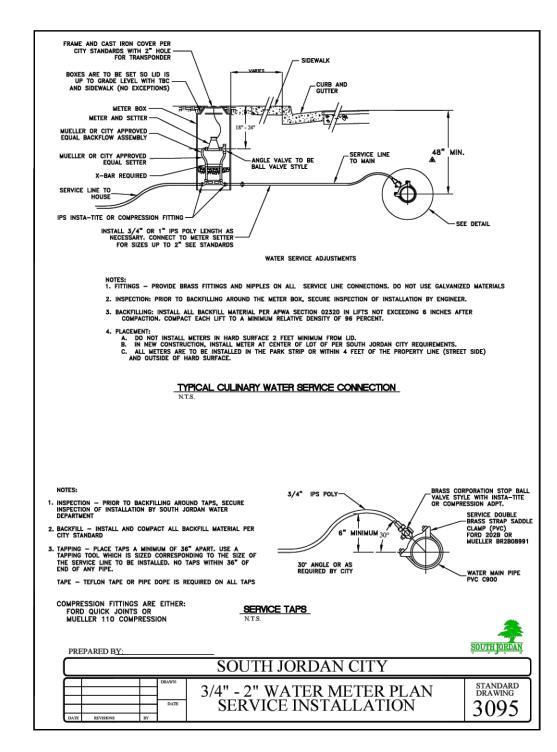
INSTALLATION INSTRUCTIONS

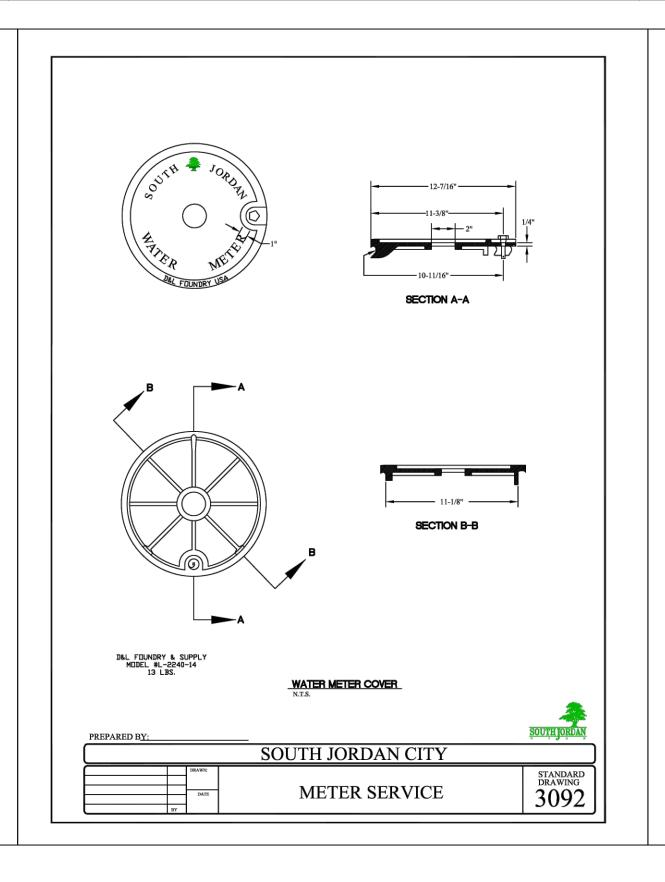
THRUST BLOCK DETAILS.

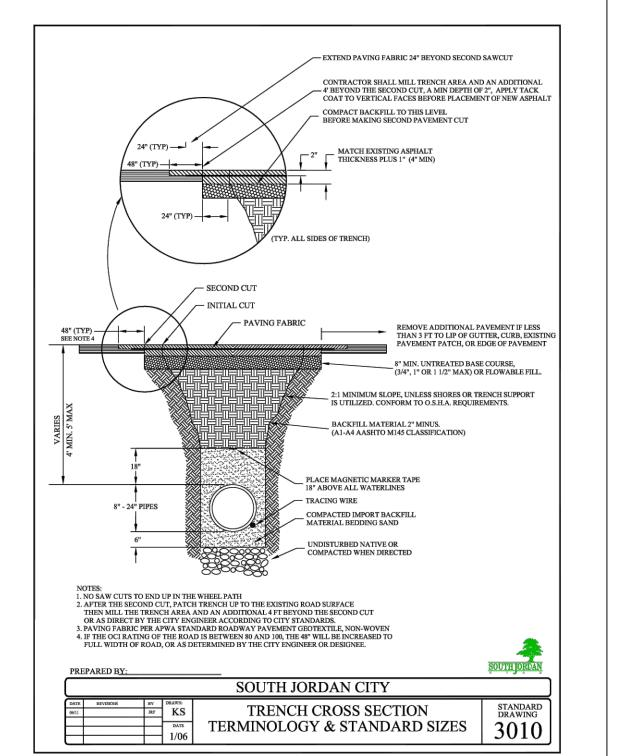
MANUFACTURER TO BE AWWA APPROVED.

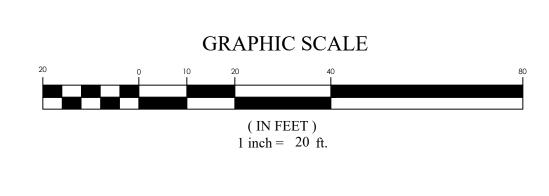
INTERSECTIONS MAY BE OMITTED.

WRAPPING FOR BOLTED CONNECTIONS












Know what's **below. Call 811** before you dig.

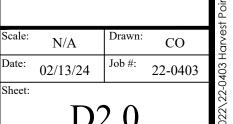







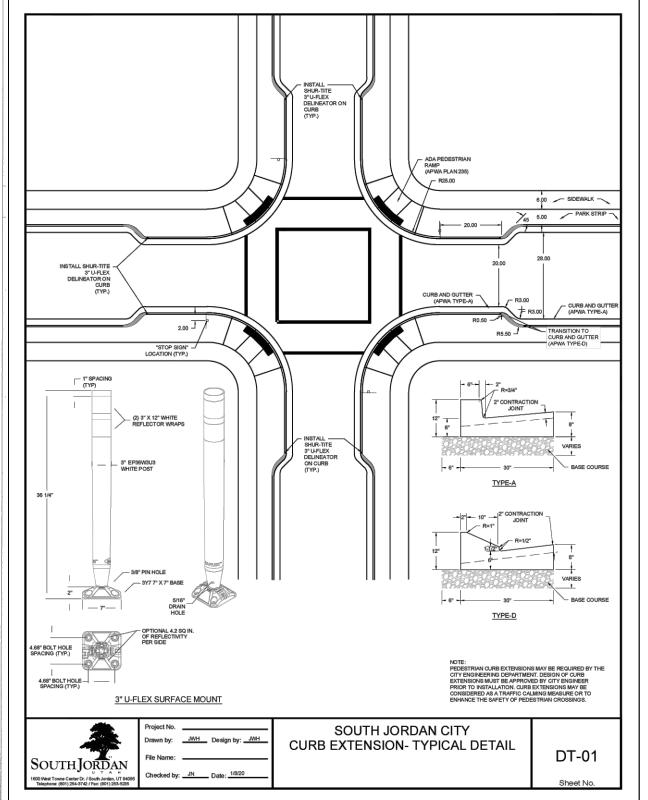


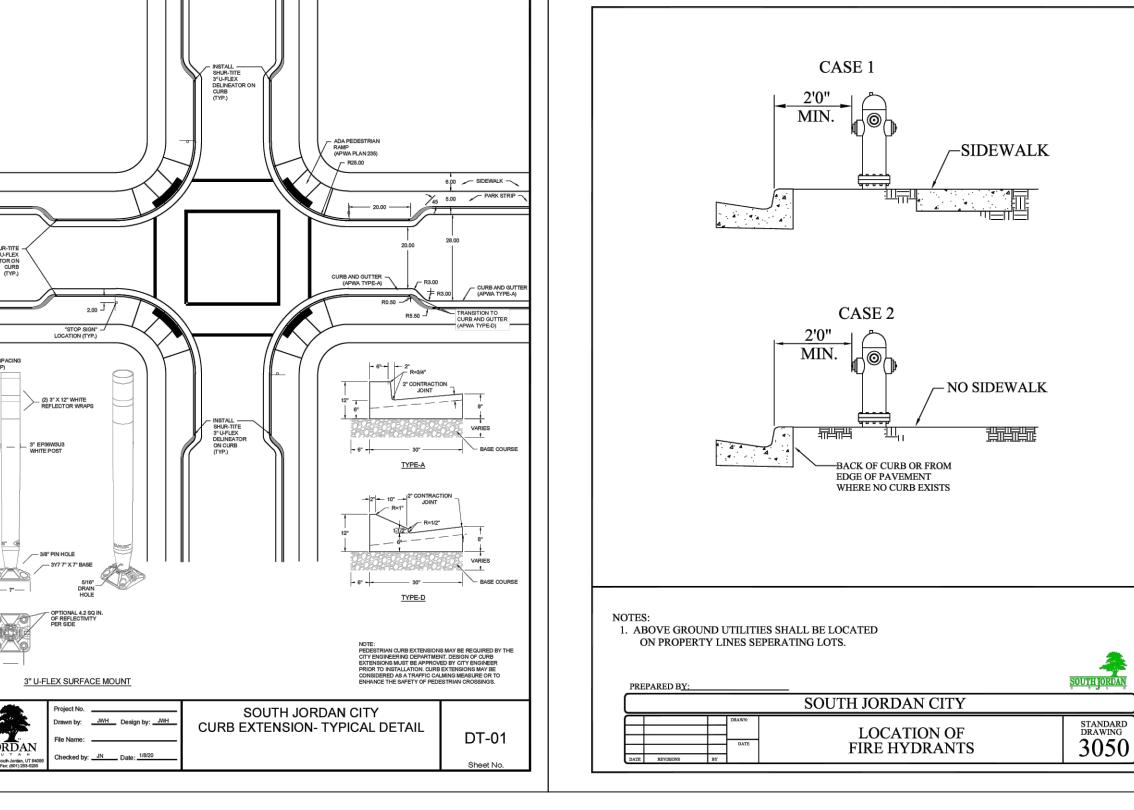


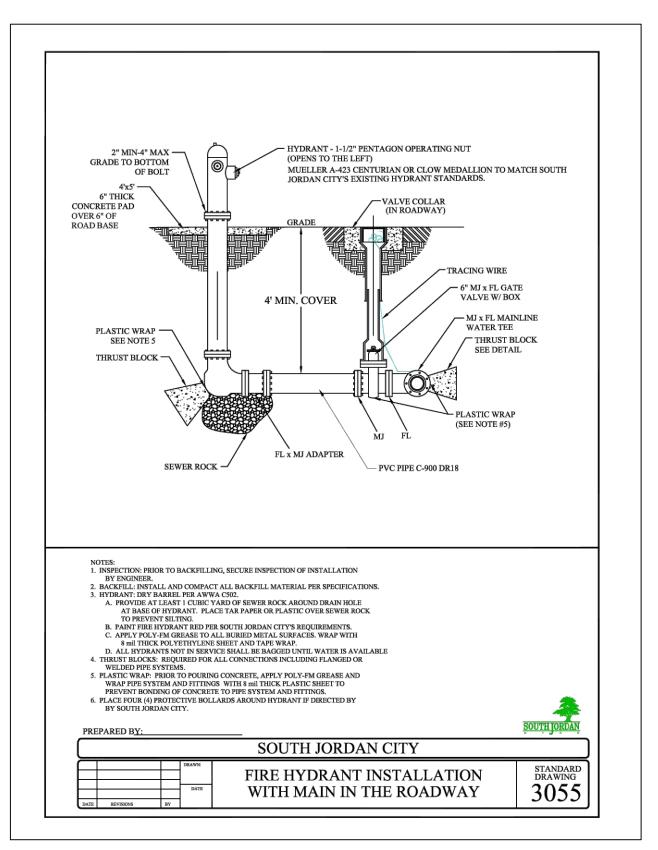


DETAILS









ALLOW 2' EXCESS OF TRACING WIRE ____

VALVE COLLAR (IN ROADWAY) \

TWO PIECE CAST IRON_ VALVE BOX

NOTES: 1. 14 GAUGE COPPER WIRE SHALL BE PLACED OUTSIDE OF BOTTOM OF BOX AND

2. VALVE OPERATING NUTS SHALL BE WITHIN 3' TO

SHALL BE PROVIDED WHERE DEPTHS EXCEED 4'.

THE FINISHED SURFACE, EXTENTIONS STEMS WITH ROCK SHIELDS

INSIDE TOP OF BOX

(OUTSIDE ROADWAY)

VALVE WITH BOX

---TRACING WIRE

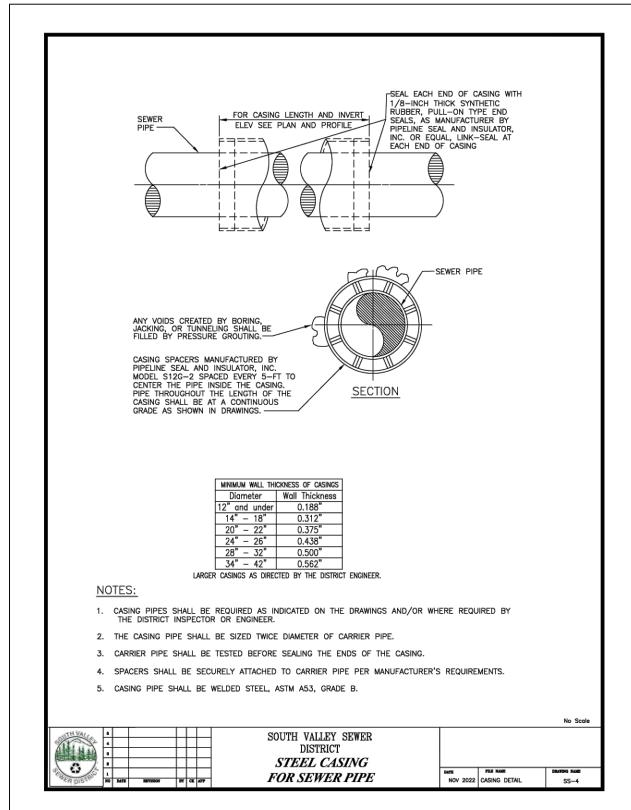
AROUND BOTTOM OF

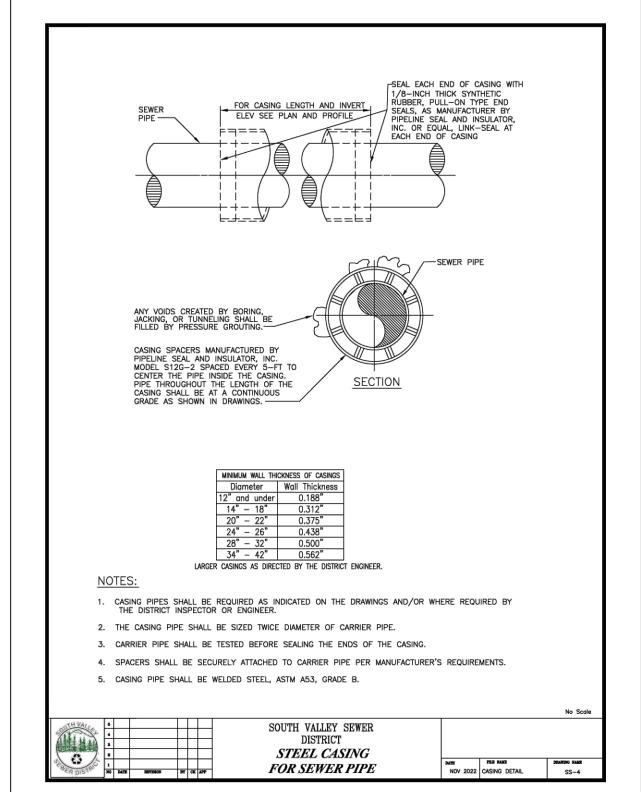
SOUTH JORDAN CITY

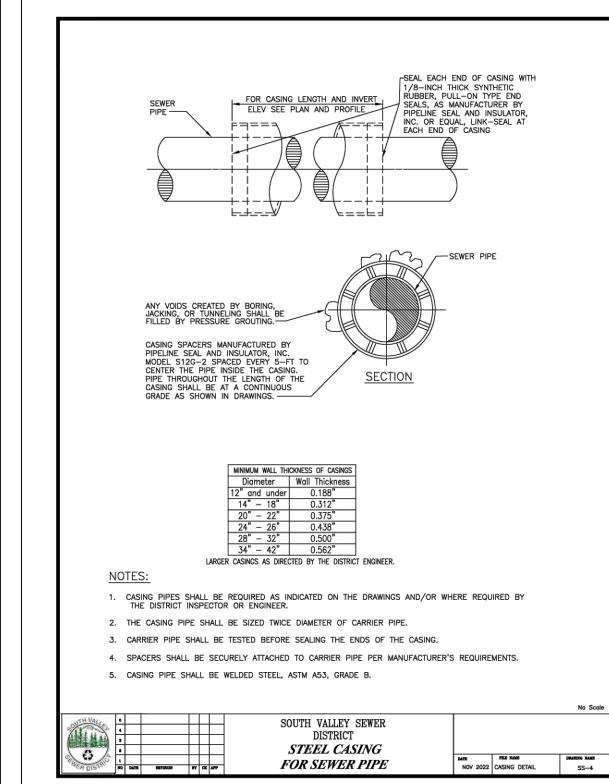
VALVE BOX INSTALLATION

SOUTH JORDAN

3040









HARVEST POINT TOWNHOMES COPY

SOUTH JORDAN, UT, USA

MC-7200 STORMTECH CHAMBER SPECIFICATIONS CHAMBERS SHALL BE STORMTECH MC-7200.

- CHAMBERS SHALL BE ARCH-SHAPED AND SHALL BE MANUFACTURED FROM VIRGIN, IMPACT-MODIFIED POLYPROPYLENE COPOLYMERS.
- CHAMBERS SHALL MEET THE REQUIREMENTS OF ASTM F2418, "STANDARD SPECIFICATION FOR POLYPROPYLENE (PP) CORRUGATED WALL STORMWATER COLLECTION CHAMBERS" CHAMBER CLASSIFICATION 60x101. CHAMBER ROWS SHALL PROVIDE CONTINUOUS, UNOBSTRUCTED INTERNAL SPACE WITH NO INTERNAL SUPPORTS THAT WOULD IMPEDE FLOW OR LIMIT ACCESS FOR INSPECTION.
- THE STRUCTURAL DESIGN OF THE CHAMBERS, THE STRUCTURAL BACKFILL, AND THE INSTALLATION REQUIREMENTS SHALL ENSURE THAT THE LOAD FACTORS SPECIFIED IN THE AASHTO LRFD BRIDGE DESIGN SPECIFICATIONS, SECTION 12.12, ARE MET FOR: 1) LONG-DURATION DEAD LOADS AND 2) SHORT-DURATION LIVE LOADS, BASED ON THE AASHTO DESIGN TRUCK WITH CONSIDERATION FOR IMPACT AND MULTIPLE VEHICLE PRESENCES.
- CHAMBERS SHALL BE DESIGNED, TESTED AND ALLOWABLE LOAD CONFIGURATIONS DETERMINED IN ACCORDANCE WITH ASTM F278
 "STANDARD PRACTICE FOR STRUCTURAL DESIGN OF THERMOPLASTIC CORRUGATED WALL STOWMATER COLLECTION CHAMBERS
 LOAD CONFIGURATIONS SHALL INCLUDE: 1) INSTANTANEOUS (41 MIN) ASHTO DESIGN TRUCK LIVE LOND ON MINIMUM COVER 2)
 MAXIMUM PERMANENT (75-YR) COVER LOAD AND 3) ALLOWABLE COVER WITH PARKED (1-WEEK) AASHTO DESIGN TRUCK.
- REQUIREMENTS FOR HANDLING AND INSTALLATION:

 TO MAINTAIN THE WIDTH OF CHAMBERS DURING SHIPPING AND HANDLING, CHAMBERS SHALL HAVE INTEGRAL, INTERLOCKING
- TO MAINTAIN THE WIDTH OF CHAMBERS DURING SHIFFIELD AND TRANSLED, THE CHAMBER JOINT SHALL NOT BE LESS STACKING LUGS.

 TO ENSURE A SECURE JOINT DURING INSTALLATION AND BACKFILL, THE HEIGHT OF THE CHAMBER JOINT SHALL NOT BE LESS THAN 3°.

 TO ENSURE THE INTEGRITY OF THE ARCH SHAPE DURING INSTALLATION, a) THE ARCH STIFFNESS CONSTANT SHALL BE GREATER THAN OR EQUAL TO 450 LBS/FT/%. THE ASC IS DEFINED IN SECTION 8.2.8 OF ASTM F2418. AND b) TO RESIST CHAMBER DEFORMATION DURING INSTALLATION AT ELEVATED TEMPERATURES (ABOVE 73° F / 23° C), CHAMBERS SHALL BE PRODUCED FROM REFLECTIVE GOLD OR YELLOW COLORS.
- ONLY CHAMBERS THAT ARE APPROVED BY THE SITE DESIGN ENGINEER WILL BE ALLOWED. UPON REQUEST BY THE SITE DESIGN ENGINEER OR OWNER, THE CHAMBER MANUFACTURER SHALL SUBMIT A STRUCTURAL EVALUATION FOR APPROVAL BEFORE DELIVERING CHAMBERS TO THE PROJECT SITE AS FOLLOWS:

 THE STRUCTURAL EVALUATION SHALL DE SEALED BY A REGISTERED PROFESSIONAL ENGINEER.

 THE STRUCTURAL EVALUATION SHALL DEMONSTRATE THAT THE SAFETY FACTORS ARE GREATER THAN OR EQUAL TO 1.95 FOR DEAD LOAD AND 1.75 FOR LIVE LOAD, THE MINIMUM REQUIRED BY ASTM F2787 AND BY SECTIONS 3 AND 12.12 OF THE AASHTO LIKED BRIDGE DESIGN SPECIFICATIONS FOR THERMOPLASTIC PIPE.

 THE TEST DERIVED CREEP MODULUS AS SPECIFIED IN ASTM F2418 SHALL BE USED FOR PERMANENT DEAD LOAD DESIGN EXCEPT THAT IT SHALL BE THE 7S-YEAR MODULUS USED FOR DESIGN.
- CHAMBERS AND END CAPS SHALL BE PRODUCED AT AN ISO 9001 CERTIFIED MANUFACTURING FACILITY.

- IMPORTANT NOTES FOR THE BIDDING AND INSTALLATION OF MC-7200 CHAMBER SYSTEM STORM TECH MC-7200 CHAMBERS SHALL NOT BE INSTALLED UNTIL THE MANUFACTURER'S REPRESENTATIVE HAS COMPLETED A PRE-CONSTRUCTION MEETING WITH THE INSTALLERS.
- 2. STORMTECH MC-7200 CHAMBERS SHALL BE INSTALLED IN ACCORDANCE WITH THE "STORMTECH MC-7200 CONSTRUCTION GUIDE".
- 4. THE FOUNDATION STONE SHALL BE LEVELED AND COMPACTED PRIOR TO PLACING CHAMBERS. 5. JOINTS BETWEEN CHAMBERS SHALL BE PROPERLY SEATED PRIOR TO PLACING STONE.
- MAINTAIN MINIMUM 9" (230 mm) SPACING BETWEEN THE CHAMBER ROWS. INLET AND OUTLET MANIFOLDS MUST BE INSERTED A MINIMUM OF 12" (300 mm) INTO CHAMBER END CAPS. EMBEDMENT STONE SURROUNDING CHAMBERS MUST BE A CLEAN, CRUSHED, ANGULAR STONE MEETING THE AASHTO M43 DESIGNATION OF #3
 OR #4.
- STONE SHALL BE BROUGHT UP EVENLY AROUND CHAMBERS SO AS NOT TO DISTORT THE CHAMBER SHAPE. STONE DEPTHS SHOULD NEVER DIFFER BY MORE THAN 12" (300 mm) BETWEEN ADJACENT CHAMBER ROWS.
- 10. STONE MUST BE PLACED ON THE TOP CENTER OF THE CHAMBER TO ANCHOR THE CHAMBERS IN PLACE AND PRESERVE ROW SPACING. THE CONTRACTOR MUST REPORT ANY DISCREPANCIES WITH CHAMBER FOUNDATION MATERIAL BEARING CAPACITIES TO THE SITE DESIGN ENGINEER.
- ADS RECOMMENDS THE USE OF "FLEXSTORM CATCH IT" INSERTS DURING CONSTRUCTION FOR ALL INLETS TO PROTECT THE SUBSURFACE STORMWATER MANAGEMENT SYSTEM FROM CONSTRUCTION SITE RUNOFF. NOTES FOR CONSTRUCTION EQUIPMENT
- STORMTECH MC-7200 CHAMBERS SHALL BE INSTALLED IN ACCORDANCE WITH THE "STORMTECH MC-7200 CONSTRUCTION GUIDE". THE USE OF EQUIPMENT OVER MC-7200 CHAMBERS IS LIMITED:

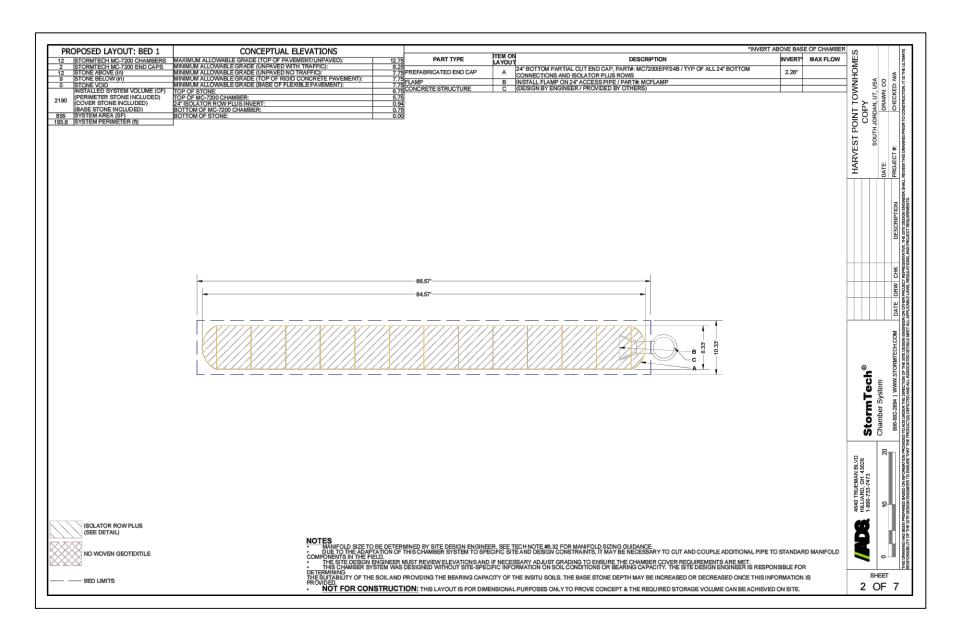
 • NO EQUIPMENT IS ALLOWED ON BARE CHAMBERS.

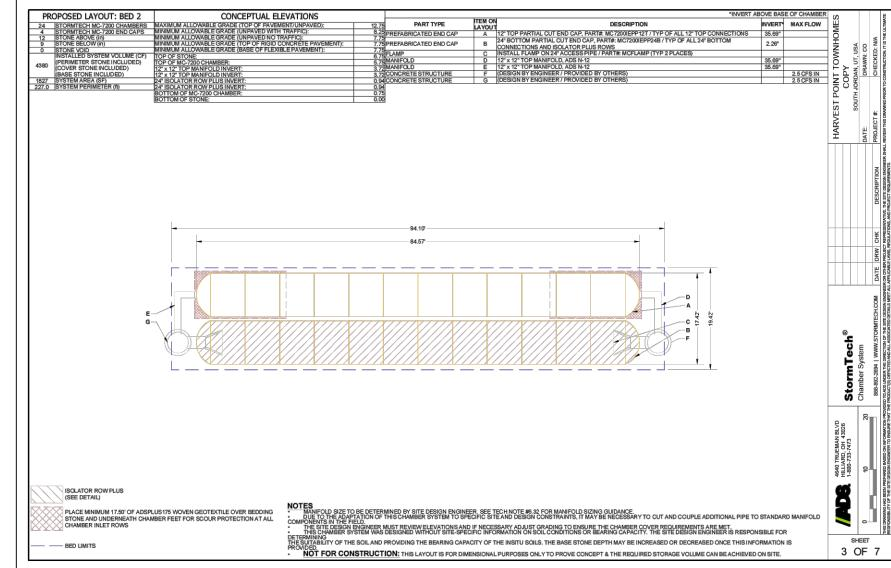
 • NO ROUBER TIRED LOADER, DUMF TRUCK OR EXCAVATORS ARE ALLOWED UNTIL PROPER FILL DEPTHS ARE REACHED IN ACCORDANCE WITH THE "STORMTECH MC-3900MC-7200 CONSTRUCTION GUIDE".


 • WEIGHT LIMITS FOR CONSTRUCTION EQUIPMENT CAN BEFOUND IN THE "STORMTECH MC-7200 CONSTRUCTION GUIDE".
- 3. FULL 36" (900 mm) OF STABILIZED COVER MATERIALS OVER THE CHAMBERS IS REQUIRED FOR DUMP TRUCK TRAVEL OR DUMPING.

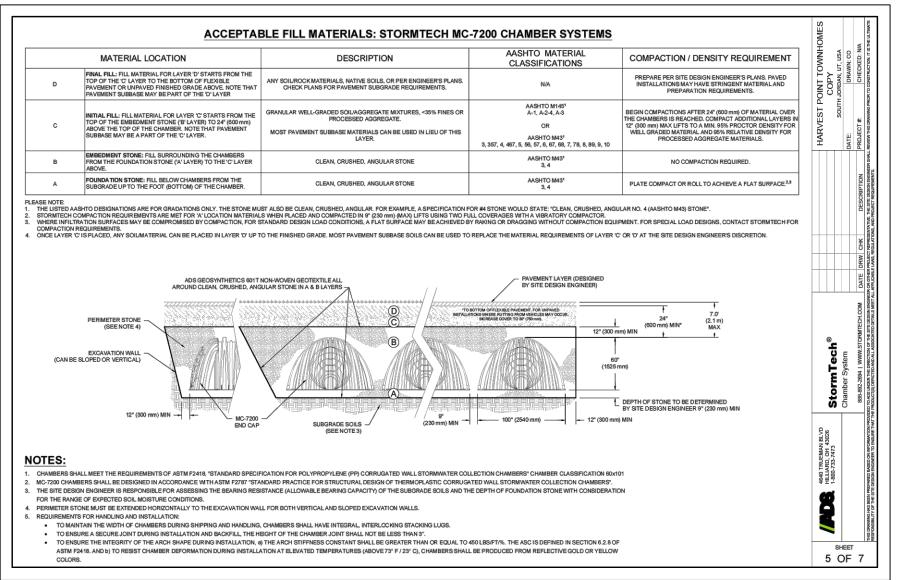
USE OF A DOZER TO PUSH EMBEDMENT STONE BETWEEN THE ROWS OF CHAMBERS MAY CAUSE DAMAGE TO CHAMBERS AND IS NOT AN ACCEPTABLE BACKFILL METHOD. ANY CHAMBERS DAMAGED BY USING THE "DUMP AND PUSH" METHOD ARE NOT COVERED UNDER THE STORMTECH STANDARD WARRANTY.

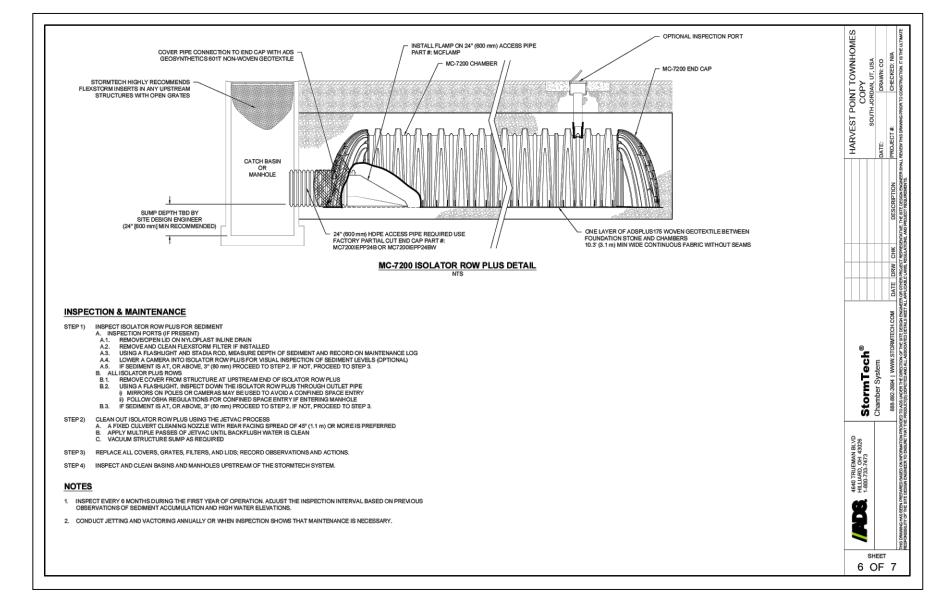
CONTACT STORMTECH AT 1-888-892-2694 WITH ANY QUESTIONS ON INSTALLATION REQUIREMENTS OR WEIGHT LIMITS FOR CONSTRUCTION EQUIPMENT


















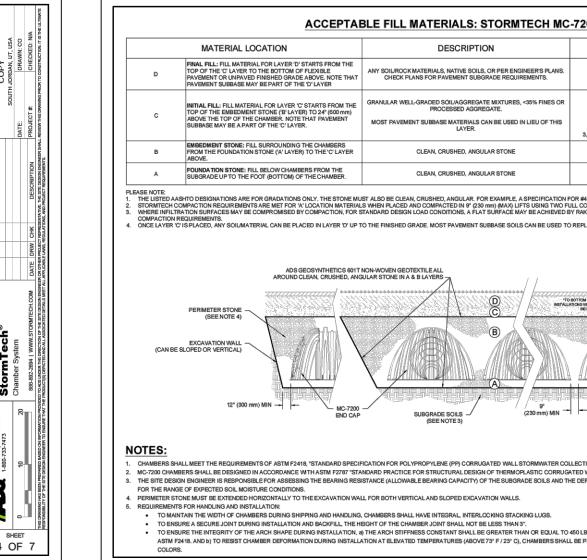
JOR SOUTH PKW Z K 3


HARVEST




1''=XX'02/13/24 Job #: 22-0403

DETAILS







JORDAN PKV

HARVEST

DETAILS

02/13/24 | Job #: 22-0403 D4.0

FLASHING YELLOW
TYPE 0 SIGNAL HEAD
(SEE STD DWG SL 5A
FOR MOUNTING DETAIL) TOP-OF-POLE MOUNTED SOLAR PANEL ASSEMBLY (FOR SOLAR CONTROLLER ASSEMBLY ONLY) CONNECT 2-CONDUCTOR CABLE FROM SOLAR PANEL ASSEMBLY TO CONTROLLER (MAX DISTANCE 14 FT). ORIENT SOLAR PANEL FOR MAXIMUM EXPOSURE. CROSSWALK -FLASHING YELLOW TYPE 0 SIGNAL HEAD INTEGRATED PEDESTRIAN RRFB IN CONJUNCTION WITH THE DC LUMINAIRE AND SHORTING CAP. W16-7PL **FLASHING BEACON DETAIL** W16-7PL CONTROLLER CABINET (AC OR SOLAR POLE MOUNTED PEDESTRIAN FLASHING BEACON CONTROLLER CABINET (SEE SL 18) SEE TABLE 1-- SEE TABLE 1 - RECTANGULAR RAPID FLASHING BEACON (SEE NOTE 2) **OPTION A OPTION B** RRFB DC LUMINAIRE DETAIL **FLASHING BEACON DETAIL** RRFB DETAIL 15-FT TRAFFIC SIGNAL POLE (SEE STD DWG SL 3) 15-FT TRAFFIC SIGNAL POLE / LUMINAIRE POLE 15-FT TRAFFIC SIGNAL POLE / LUMINAIRE POLE (SEE STD DWG SL 3 AND SL 13) - HYBRID BEACON (SEE STD DWG SL 3 AND SL 13) RRFB IN CONJUNCTION WITH THE AC LUMINAIRE AND SHORTING CAP. SEE OPTION A OR B **GUIDELINES FOR PEDESTRIAN PUSH BUTTON SIGNS** (SEE STANDARD DRAWING SL 16) PEDESTRIAN HYBRID BEACON ġ (PHB) DETAIL PROVIDE OBJECT -PEDESTRIAN CROSSING ON APPROACH END SIGNAL R10-3 OF RAISED MEDIAN RRFB R10-25 NO PEDESTRIAN -PHB R10-3A PUSH BUTTON LASHING BEACON R10-25 RRFB AC LUMINAIRE DETAIL SEE NOTE 6 TYPE I SIGNAL HEAD WITH BACK PLATE AND RETROREFLECTIVE TAPE (TYP) 15-FT TRAFFIC SIGNAL POLE **MEDIAN BEACON DETAIL** (SEE STD DWG SL 3) 15-FT TRAFFIC SIGNAL POLE / LUMINAIRE POLE (SEE STD DWG SL 3 AND SL 13) 1. FOR MULTI-LANE SITUATIONS IF A LUMINAIRE POLE IS 7. CENTER HYBRID BEACON IN EACH THRU LANE. USED, USE A 10-FT MOUNTING HEIGHT TO PREVENT VISUAL BLOCKING BY R1-5 SIGN. PROVIDE RS10-23A SIGN CENTERED BETWEEN APPROACHES, CENTER RS10-23A SIGN IN THE **TYPE I SIGNAL HEAD** 2. INSTALL RRFB TO MAST ARM USING THE OPTION B MAST LANE AND SPACE HYBRID BEACONS AT LEAST ARM MOUNT CLAMP ASSEMBLY AS SHOWN ON SL 7. EXTEND TUBE BELOW W11-2 SIGN TO INSTALL RRFB. 8. BACK-TO-BACK CONSISTS OF W11-2 AND W16-7P SIGNS AND FLASHING BEACONS FACING OPPOSITE LOCATE RRFB AND SIGN ON MAST ARM CENTERED OVER THE TRAVEL LANES. PEDESTRIAN SIGNAL HEAD DIRECTIONS MOUNTED ON THE SAME POLE. 3. OBSCURE OR REMOVE INTEGRATED PEDESTRIAN INCLUDE AN RRFB CONTROLLER ON EACH POLE IN THE CROSSING SYSTEM WHERE A DIRECT WIRED CONFIRMATION PILOT LIGHT ON THE END OF THE LED BEACON THAT POINTS AWAY FROM CROSSING FOR RRFB FLASHING YELLOW TYPE 0 SIGNAL HEAD LED BEACONS ON SIGNAL POLE. OBSCURE OR REMOVE PILOT LIGHTS ON BOTH ENDS FOR RRFB LED BEACONS ON CONNECTION CANNOT BE MADE FROM AN RRFB CONTROLLER ON ANOTHER POLE, UP TO A MAXIMUM MAST ARM. AT LEAST ONE INTEGRATED PEDESTRIAN CONFIRMATION PILOT LIGHT ON EACH SIDE OF CROSSING OF FOUR LED BEACONS PER CONTROLLER. INCLUDE THE FEWEST NUMBER OF RRFB CONTROLLERS PER CROSSING SYSTEM. MORE THAN FOUR LED BEACONS PER CONTROLLER REQUIRES APPROVAL FROM THE MUST BE ORIENTED TOWARD CROSSING PEDESTRIANS. FURNISHED POLE MOUNTED 4. REFER TO SL 5A FOR MAST ARM LIGHTING MOUNTING BRACKET DETAIL IF REQUIRED. REGION SIGNAL ENGINEER. INSTALL A 4-CONDUCTOR SIGNAL CABLE FROM THE CONTROLLER TO EACH OF THE APPLICABLE LED BEACONS, ONE CABLE PER FLASHING BEACON FLASHING BEACON : 5. REFER TO SL 18 FOR FLASHING BEACON OPTION WIRING (RRFB) WITH INTEGRATED 10. INTERCONNECT TYPE I SIGNAL AND PEDESTRIAN HYBRID BEACON (PHB) TO UDOT COMMUNICATIONS NETWORK. COORDINATE WITH ADJACENT TRAFFIC CABINET (SEE STD CONFIRMATION LIGHT PROVIDE A SIGNAL HEAD, CENTERED OVER EACH THRU LANE FOR MULTIPLE THRU LANE APPROACHES. PROVIDE W11-2 SIGN CENTERED BETWEEN ALL SIGNAL HEADS. (SEE NOTE 3) CONTROLLER CABINET -FOR RRFB SIGNAL ON BOTH SIDES. OBTAIN WRITTEN - SEE TABLE 1 APPROVAL FROM ITS PROJECT MANAGER TO WAIVE STD. DWG. NO. CENTER W11-2 SIGN IN THE THRU LANE AND PROVIDE TWO THESE REQUIREMENTS. (AC OR SOLAR) SIGNAL HEADS SPACED AT LEAST 8 FT APART FOR SINGLE THRU LANE APPROACHES.

► 12"Ø CONCRETE BASE YIELD HERE TO PEDESTRIAN SIGN DETAIL

0.25'

1'-0" X 1'-6" X 0.080

ALUMINUM NO PARKING

SIGN. SIGN TO READ "NO

PARKING ANY TIME" WITH

IDENTIFICATION SYMBOL

PER MUTCD STANDARDS

— POWDER COATED BLACK SATIN

PROPOSED LANDSCAPING

- 8" LONG ANCHOR BARS EACH WAY

THROUGH TUBING

► 12"Ø CONCRETE BASE

NO PARKING ANY TIME

SIGN DETAIL

0.25'

ROUND POLE PER CITY OF SOUTH JORDAN

R1-5 36"X36"

- POWDER COATED BLACK SATIN

PROPOSED LANDSCAPING

~ 8" LONG ANCHOR BARS EACH WAY

THROUGH TUBING

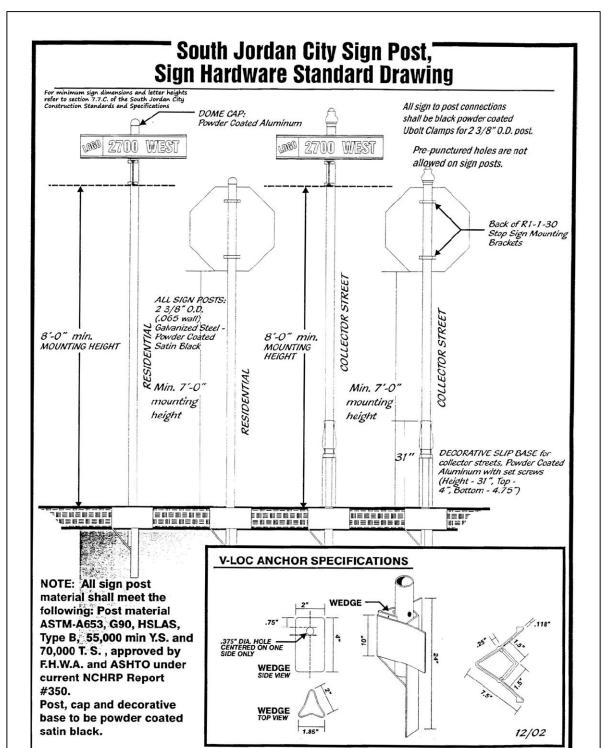
ROUND POLE PER CITY OF SOUTH JORDAN

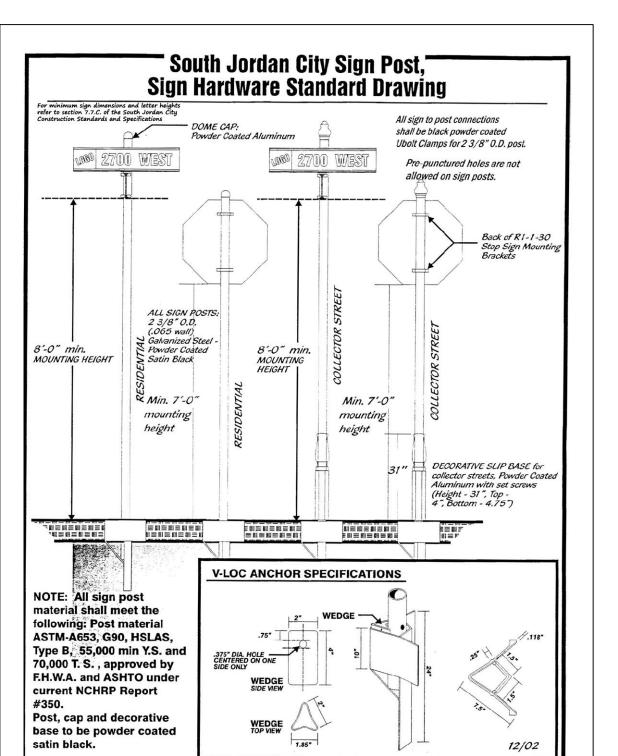
YELD/

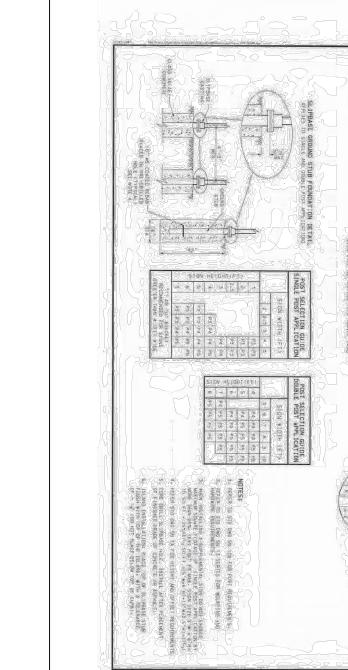
PER MUTCD STANDARDS

NOTES

1. SEE DETAIL FOR FLASHING BEACON OPTION B. SEE CITY OF SOUTH JORDAN STD 92 FOR SIGN POLE SPECIFICATIONS.





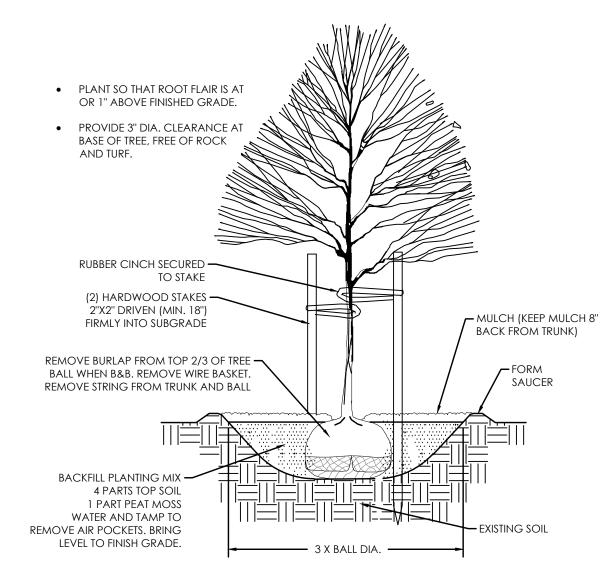




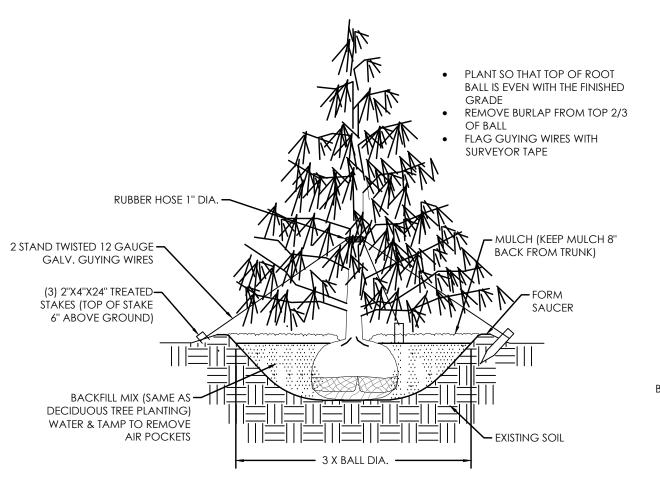
TREES AC3 CP MS PH ZG	BOTANICAL NAME Abies concolor 'Candicans' Crataegus phaenopyrum Malus x 'Spring Snow' Picea pungens 'Hoopsii' Zelkova serrata `Green Vase`	COMMON NAME Candicans White Fir Washington Hawthorn Spring Snow Crabapple Hoopsii Colorado Spruce Green Vase Sawleaf Zelkova	SIZE 7` Ht. 2" Cal. 2" Cal. 7` Ht. 2" Cal.	QTY 3 6 25 4	
SHRUBS AMG BTC CG2 CAB CSK EAC EFC JPM POL PMM PLC SSS SJD VRR	BOTANICAL NAME Aronia melanocarpa `UCONNAMOI2` TM Berberis thunbergii `Concorde` Caragana frutex 'Globosa' Cornus alba `Bailhalo` TM Cornus sericea `Kelseyi` Euonymus alatus 'Grove Compactus' Euonymus fortunei 'Colorata' Juniperus x pfitzeriana 'Monsan' TM Physocarpus opulifolius `Donna May` TM Pinus mugo `Mops` Prunus laurocerasus `Chestnut Hill` Sorbaria sorbifolia `Sem` Spiraea japonica `Double Play Doozie` Viburnum x rhytidophylloides 'Redell' TM	COMMON NAME Ground Hug Black Chokeberry Concorde Japanese Barberry Globe Russian Peashrub Ivory Halo Dogwood Kelsey`s Dwarf Red Twig Dogwood Grove Compact Burning Bush Purple-leaf Winter Creeper Sea of Gold Pfitzer Juniper Little Devil Ninebark Mugo Pine Chestnut Hill English Laurel Sem Ash Leaf Spirea Doozie Spirea Red Balloon Viburnum	SIZE 5 gal.	QTY 2 3 9 3 20 7 26 2 4 2 2 9 4	
ORNAMENTAL GRASSES CAK2 HSS2 PERENNIALS	BOTANICAL NAME Calamagrostis x acutiflora `Karl Foerster` Helictotrichon sempervirens `Sapphire` BOTANICAL NAME	COMMON NAME Karl Foerster Feather Reed Grass Sapphire Blue Oat Grass COMMON NAME	SIZE gal. gal. SIZE	QTY 69 69	
HSO GROUND COVERS	Hemerocallis x `Stella de Oro` CODE	Stella de Oro Daylıly BOTANICAL NAME	COMMON NAME	QTY 49 SIZE	QTY
	PP2	Poa pratensis	Kentucky Bluegrass	sod	8,069 sf

LANDSCAPE TABLE

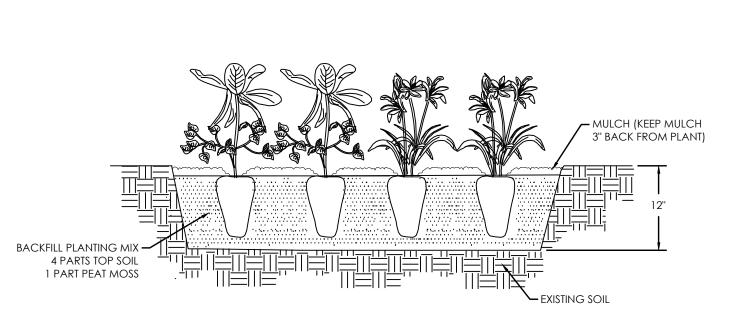
ITEM	AMOUNT	%
TOTAL LANDSCAPE AREA	29,132 SQ.FT.	100
LAWN (TURF GRASS)	8,069 SQ.FT.	28
SHRUB BEDS W/ ROCK MULCH	21,063 SQ.FT.	72











PERENNIAL PLANTING

REMOVE STRING & — BURLAP FROM TOP 2/3

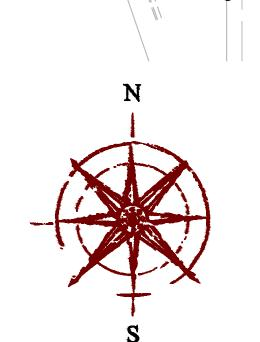
EXISTING SOIL —

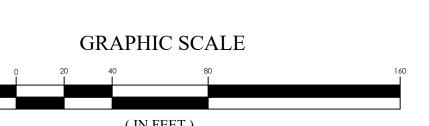
BE 1/2 DEPTH OF

ROOTBALL (6" MIN).

OF BALL WHEN B&B.

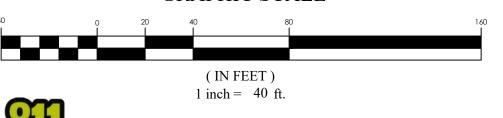
BACKFILL PLANTING MIX — 4 PARTS TOP SOIL 1 PART PEAT MOSS WATER AND TAMP TO REMOVE AIR POCKETS. BRING LEVEL TO FINISH GRADE



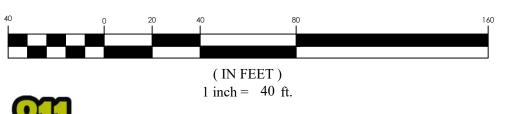


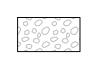


STONE HAVEN



Know what's **below.** Call 811 before you dig.





DESCRIPTION

RIVER COBBLE, 2` VEGAS GRAVEL, FROM ROCK UTAH OR 21,063 sf APPROVED EQUAL.

QTY

REFERENCE NOTES SCHEDULE

MIXED USE OFFICE



STEEL EDGING

LANDSCAPE NOTES

- 1. LAWN AREAS WILL BE SODDED WITH KENTUCKY BLUEGRASS BLEND OVER 4 INCHES GOOD
- GRADE TOPSOIL. 2. TOP DRESS ALL SHRUB BED AREAS AND OTHER AREAS LABELED ROCK MULCH WITH 4" DEPTH OF
- 2" TO 4" ROCK MULCH OVER DEWITT PRO-5 WEED BARRIER FABRIC. FABRIC SHALL BE INSTALLED AFTER PRE-EMERGENT HAS BEEN APPLIED. SEE REF. NOTES FOR SPECIFICATIONS.
- 4. CONTRACTOR TO CONDUCT THEIR OWN QUANTITY TAKE-OFFS IN THE PLAN AND VERIFY ANY DISCREPANCIES WITH THE LANDSCAPE ARCHITECT.


3. INSTALL STEEL EDGING FOR MOW STRIPS BETWEEN LAWN AREAS AND PLANTING BEDS.

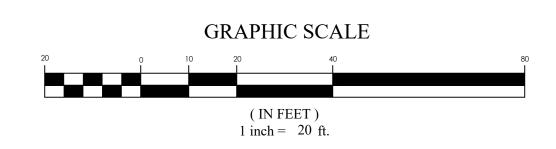


HARVEST

LANDSCAPE PLAN

Scale: 1"=20'	Drawn:	BW
Date: 01/18/2024	Job #:	22-0403
Sheet:		
L1	.1	





PLANT SCHEDULE

TREES	BOTANICAL NAME	COMMON NAME	SIZE	QTY	
AC3	Abies concolor 'Candicans'	Candicans White Fir	7` Ht.	3	
CP	Crataegus phaenopyrum	Washington Hawthorn	2" Cal.	6	
MS	Malus x 'Spring Snow'	Spring Snow Crabapple	2" Cal.	25	
PH	Picea pungens 'Hoopsii'	Hoopsii Colorado Spruce	7` Ht.	4	
ZG	Zelkova serrata `Green Vase`	Green Vase Sawleaf Zelkova	2" Cal.	4	
SHRUBS	BOTANICAL NAME	COMMON NAME	SIZE	QTY	
AMG	Aronia melanocarpa `UCONNAMO I 2` TM	Ground Hug Black Chokeberry	5 gal.	12	
BTC	Berberis thunbergii `Concorde`	Concorde Japanese Barberry	5 gal.	31	
CG2	Caragana frutex 'Ğlobosa'	Globe Russian Peashrub	5 gal.	9	
CAB	Cornus alba `Bailhalo` TM	Ivory Halo Dogwood	5 gal.	13	
CSK	Cornus sericea `Kelseyi`	Kelsey`s Dwarf Red Twig Dogwood	5 gal.	20	
EAC	Euonymus alatus 'Grove Compactus'	Grove Compact Burning Bush	5 gal.	7	
EFC	Euonymus fortunei 'Colorata'	Purple-leaf Winter Creeper	5 gal.	26	
JPM	Juniperus x pfitzeriana 'Monsan' TM	Sea of Gold Pfitzer Juniper	5 gal.	12	
POL	Physocarpus opulifolius `Donna May` TM	Little Devil Ninebark	5 gal.	14	
PMM	Pinus mugo `Mops`	Mugo Pine	5 gal.	12	
PLC	Prunus laurocerasus `Chestnut Hill`	Chestnut Hill English Laurel	5 gal.	12	
555	Sorbarıa sorbifolia `Sem`	Sem Ash Leaf Spirea	5 gal.	9	
SJD	Spiraea japonica `Double Play Doozie`	Doozie Spirea	5 gal.	14	
VRR	Vıburnum x rhytidophylloides 'Redell' TM	Red Balloon Viburnum	5 gal.	9	
ORNAMENTAL GRASSES	BOTANICAL NAME	COMMON NAME	SIZE	QTY	
CAK2	Calamagrostis x acutiflora `Karl Foerster`	Karl Foerster Feather Reed Grass	Ī gal.	69	
HSS2	Helictotrichon sempervirens `Sapphire`	Sapphire Blue Oat Grass	I gal.	69	
PERENNIALS	BOTANICAL NAME	COMMON NAME	SIZE	QTY	
HSO	Hemerocallis x `Stella de Oro`	Stella de Oro Daylıly	I gal.	49	
GROUND COVERS	CODE	BOTANICAL NAME	COMMON NAME	SIZE	QIY
					<u></u>
	PP2	Poa pratensis	Kentucky Bluegrass	sod	8,069 sf

<u>QTY</u>

REFERENCE NOTES SCHEDULE

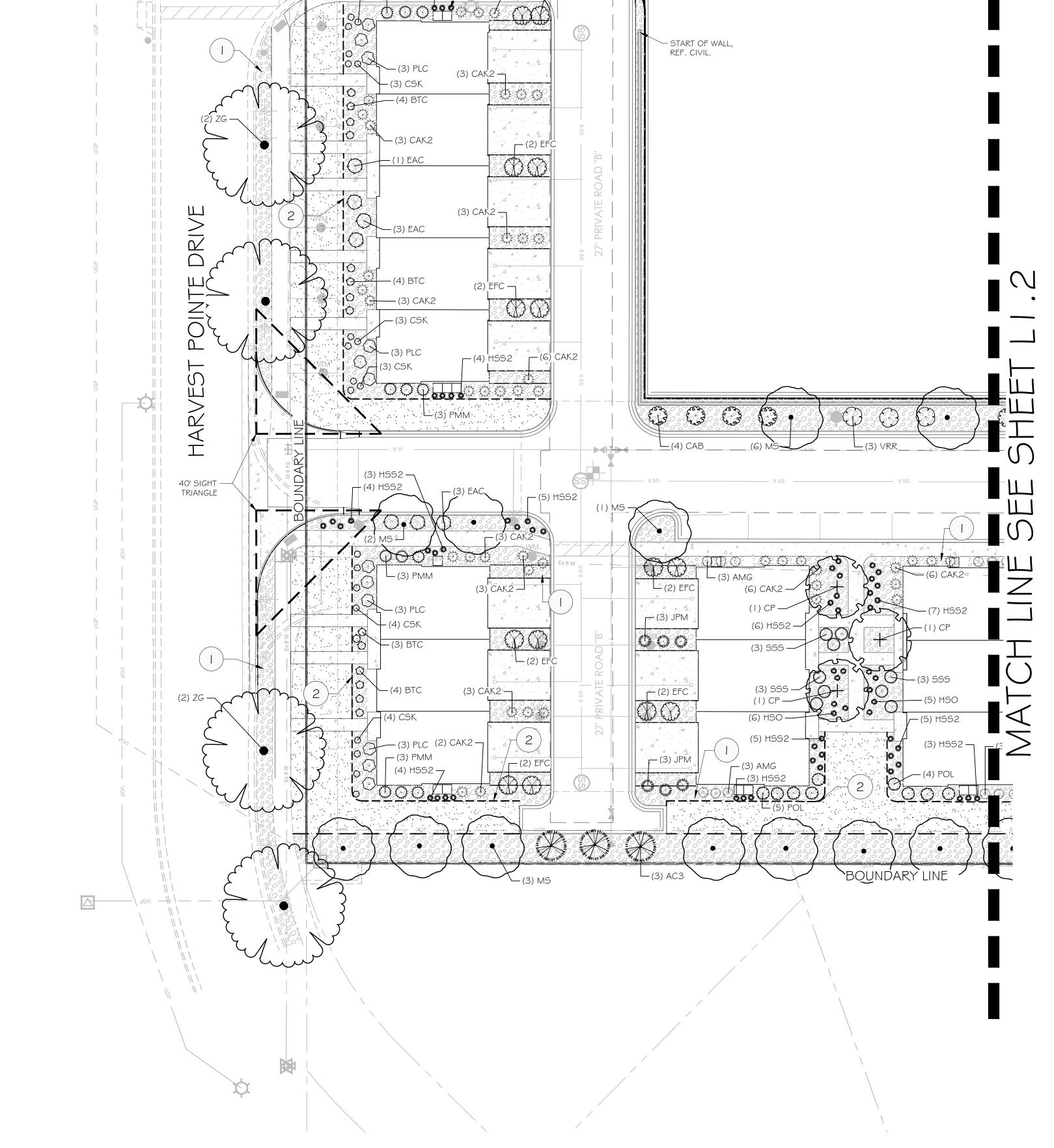
SYMBOL	DESCRIPTION

RIVER COBBLE, 2` VEGAS GRAVEL, FROM ROCK UTAH OR 21,063 sf APPROVED EQUAL.

2 STEEL EDGING

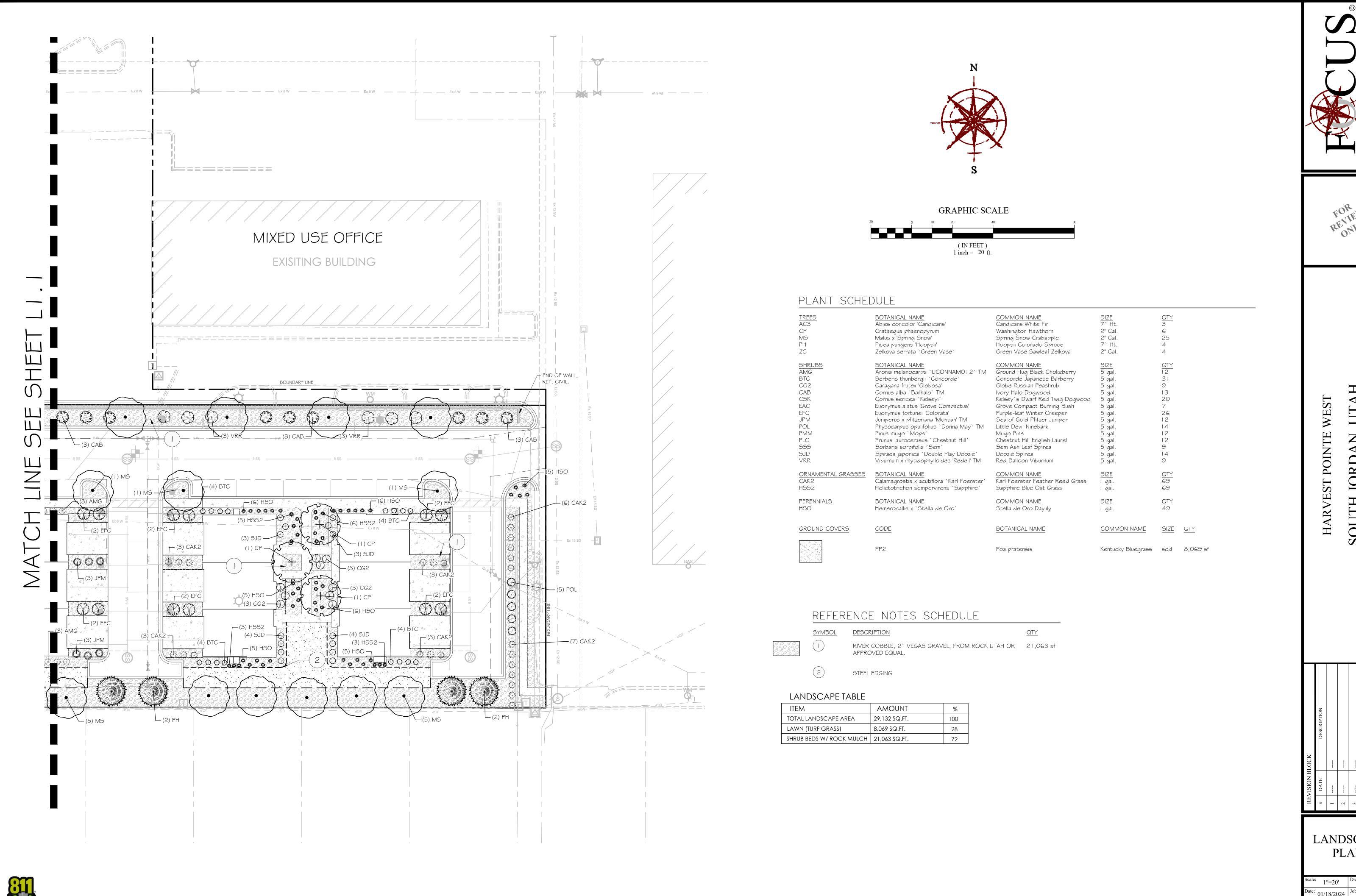
LANDSCAPE TABLE

ITEM	AMOUNT	%
TOTAL LANDSCAPE AREA	29,132 SQ.FT.	100
LAWN (TURF GRASS)	8,069 SQ.FT.	28
SHRUB BEDS W/ ROCK MULCH	21,063 SQ.FT.	72



BOUNDARY LINE






Know what's **below.** Call 811 before you dig.

JORDAN, AP N

SOUTH.



LANDSCAPE **PLAN**

9: 01/18/2024 | Job #: 22-0403

OVERALL IRRIGATION PLAN

1''=40' : 01/18/2024 | Job #: 22-0403

IRRIGATION SCHEDULE

Rain Bird 1804-PRS ADJ Turf Spray 4.0in. Pop-Up Sprinkler with Co-Molded Wiper Seal. 1/2m. NPT Female Threaded Inlet. Pressure Regulating. Rain Bird R-VAN-STRIP 1804-SAM-P45 Shrub Rotary, 5'x15' (LCS and RCS), 5'x30' (SST) Hand Adjustable Multi-Stream Rotary w/ 1800 turf spray body on 4" pop-up, with check valve and 45 psi in-stem pressure regulator. I/2" NPT Female Threaded Inlet.

Turf Rotary, 8'-14' 45-270 degrees and 360 degrees. **A A** Hand Adjustable Multi-Stream Rotary w/1800 turf spray body on 4" pop-up, with check valve and 45 psi in-stem pressure regulator. I/2" NPT Female Threaded Inlet.

> Rain Bird R-VAN18 1804-SAM-P45 Turf Rotary, 13'-18' 45-270 degrees and 360 degrees. Hand Adjustable Multi-Stream Rotary w/ 1800 turf spray body on 4" pop-up, with check valve and 45 psi in-stem

pressure regulator. 1/2" NPT Female Threaded Inlet. MANUFACTURER/MODEL/DESCRIPTION Rain Bird XCZF-100-PRF 1"

Rain Bird XB-6 Six-Outlet, Pressure Compensating, Drip Emitter. Flow rates 39 of 0.5 GPH=blue, 1.0 GPH=black, and 2.0 GPH=red, at

Rain Bird PEB (ZONE VALVE) 1-1/2" In., I-1/2in., 2in. Plastic Industrial Valves. Low Flow Operating Capability, Globe Configuration. Raın Bırd PEB (ZONE VALVE) I"

Operating Capability, Globe Configuration. Rain Bird 44-RC I" I in. Brass Quick-Coupling Valve, with Corrosion-Resistant

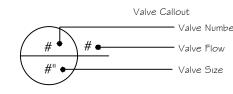
STOP AND WASTE VALVE MUELLER MARK II ORISEAL S&W VALVE MODEL H-10288 Raın Bırd PEB (Master Valve) I" I" Plastic Industrial Valves. Low Flow Operating Capability,

Reduced Pressure Principle Assembly. Size I in

Rain Bird ESPLXME2-LXMM w/ (1) ESPLXMSM | 2 Enclosure, (1) ESPLXMSM12 - 12-Station Expansion Modules. Install in LXMM Powder Coated, Metal Wall-Mounted Cabinet.

Rain Bird WR2-RC Wireless Rain Sensor Combo, includes I receiver and I rain sensor transmitter. To be mounted on eave of building, location as directed by owner.

1,117.51.f. _____ _ _ _ _ Pipe Sleeve: PVC Class 200 SDR 2 I
Sleeve Shall Be Two Sizes Larger Than The Pipe Within 761.91.f.



I " POLY PIPE CONNECTING DRIPLINE SECTIONS 3/4" MANUAL FLUSH VALVE IN 10" ROUND VALVE BOX

IRRIGATION NOTES

=====

MIXED USE OFFICE

STONE HAVEN

DENTAL OFFICE

- I. THIS SYSTEM IS BASED UPON AN AVAILABLE STATIC PRESSURE OF 50 PSI MINIMUM. PRIOR TO CONSTRUCTION, CONTRACTOR SHALL CONFIRM THE STATIC WATER PRESSURE AND THE SIZE OF THE POINT OF CONNECTION (POC).
- 2. COORDINATE AND LOCATE ALL EXISTING UTILITIES ON THE SITE PRIOR TO EXCAVATION. 3. THIS PLAN IS DIAGRAMMATIC. SOME EQUIPMENT MAY BE SHOWN IN PAVED AREAS AND
- BUILDINGS FOR PLAN CLARITY. 4. INSTALL PVC SCHEDULE 40 SLEEVES UNDER ALL PAVED SURFACES WHERE LINES AND CONTROL WIRES CROSS INCLUDING ALL SIDEWALKS. SLEEVE SIZE SHALL BE 2 TIMES LARGER THAN THE LINE. EXTEND 6" BEYOND THE PAVED SURFACE ON EACH SIDE. INSTALL A SEPARATE SLEEVE FOR THE CONTROL WIRES.
- 5. INSTALL MANUAL DRAIN VALVES AT ALL LOW POINTS ALONG IRRIGATION MAIN LINE AND EACH SIDE OF DRIVEWAY WHERE MAIN LINE CROSSES UNDER.
- 6. INSTALL VARIABLE ARC NOZZLES ON SPRINKLER HEADS WHERE ANGLE IS DIFFERENT THAN
- STANDARD NOZZLES.
- 7. ALL PIPE FITTINGS SHALL BE SCHEDULE 80 ON MAIN LINE. 8. XBS TUBING SHALL BE INSTALLED UNDER BARK OR ROCK MULCH.
- 9. INSTALL 3/4" MANUAL FLUSH VALVE IN AN 10" ROUND VALVE BOX AT THE END OF ALL DRIP
- 10. DRIP EMITTERS SHALL BE RAINBIRD XB-20PC (2 GPH)XERI-BUG EMITTER, 1 EMITTER PER PLANT FOR PERENNIALS AND ORNAMENTAL GRASSES AND 2 EMITTERS PER PLANT FOR SHRUBS. II. RAINBIRD MULTI-OUTLET XERI-BUG EMITTER XB-20-6 (I2 GPH) SHALL BE USED ON TREES IN
- PLANTING BEDS WITH DIFFUSER BUG CAP AT ENDS OF TUBING. DISTRIBUTE EMITTERS AROUND ROOTBALL OF TREE. 12. CONTRACTOR TO CONDUCT THEIR OWN QUANTITY TAKE-OFFS IN THE PLAN AND VERIFY ANY
- DISCREPANCIES WITH THE LANDSCAPE ARCHITECT.



MANUFACTURER/MODEL/DESCRIPTION

Rain Bird R-VAN14 1804-SAM-P45

Medium Flow Drip Control Kit. I in. DV Valve with I in. Pressure Regulating Filter at , and MDCF Fitting. 3 GPM-15

each emitter outlet. Comes with Barb Inlet x Barb Outlet.

MANUFACTURER/MODEL/DESCRIPTION

I in., I-1/2in., 2in. Plastic Industrial Valves. Low Flow

Stainless Steel Spring, Thermoplastic Rubber Cover, and 2-Piece Body.

Globe Configuration.

24 Station, Traditionally-Wired, Commercial Controller.(1) ESPLXME2 | 2-Station, Indoor/Outdoor, Plastic Wall-Mount

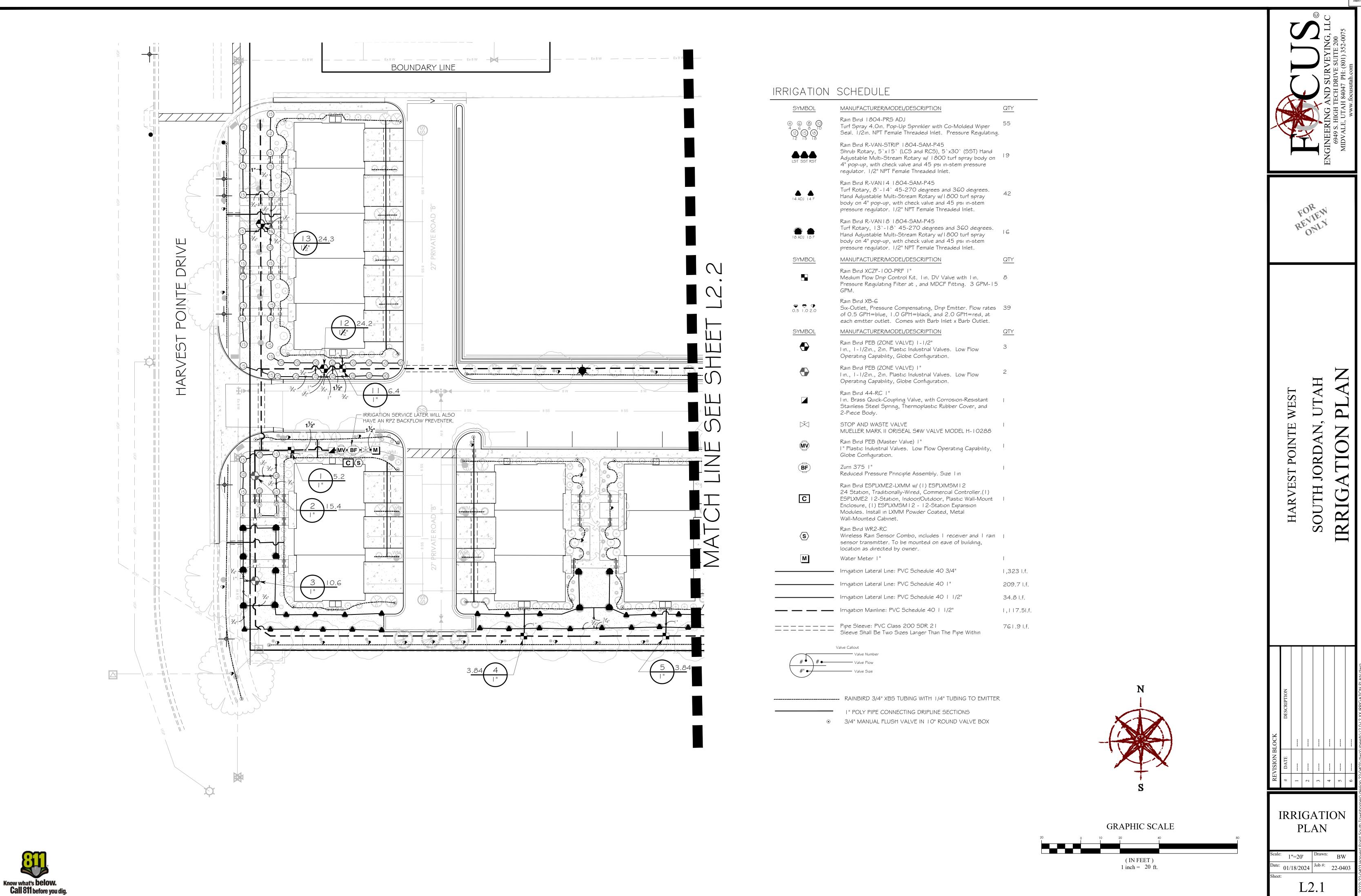
Water Meter I" Irrigation Lateral Line: PVC Schedule 40 3/4" I ,323 I.f. Irrigation Lateral Line: PVC Schedule 40 1" 209.7 l.f. Irrigation Lateral Line: PVC Schedule 40 | 1/2" 34.8 l.f.

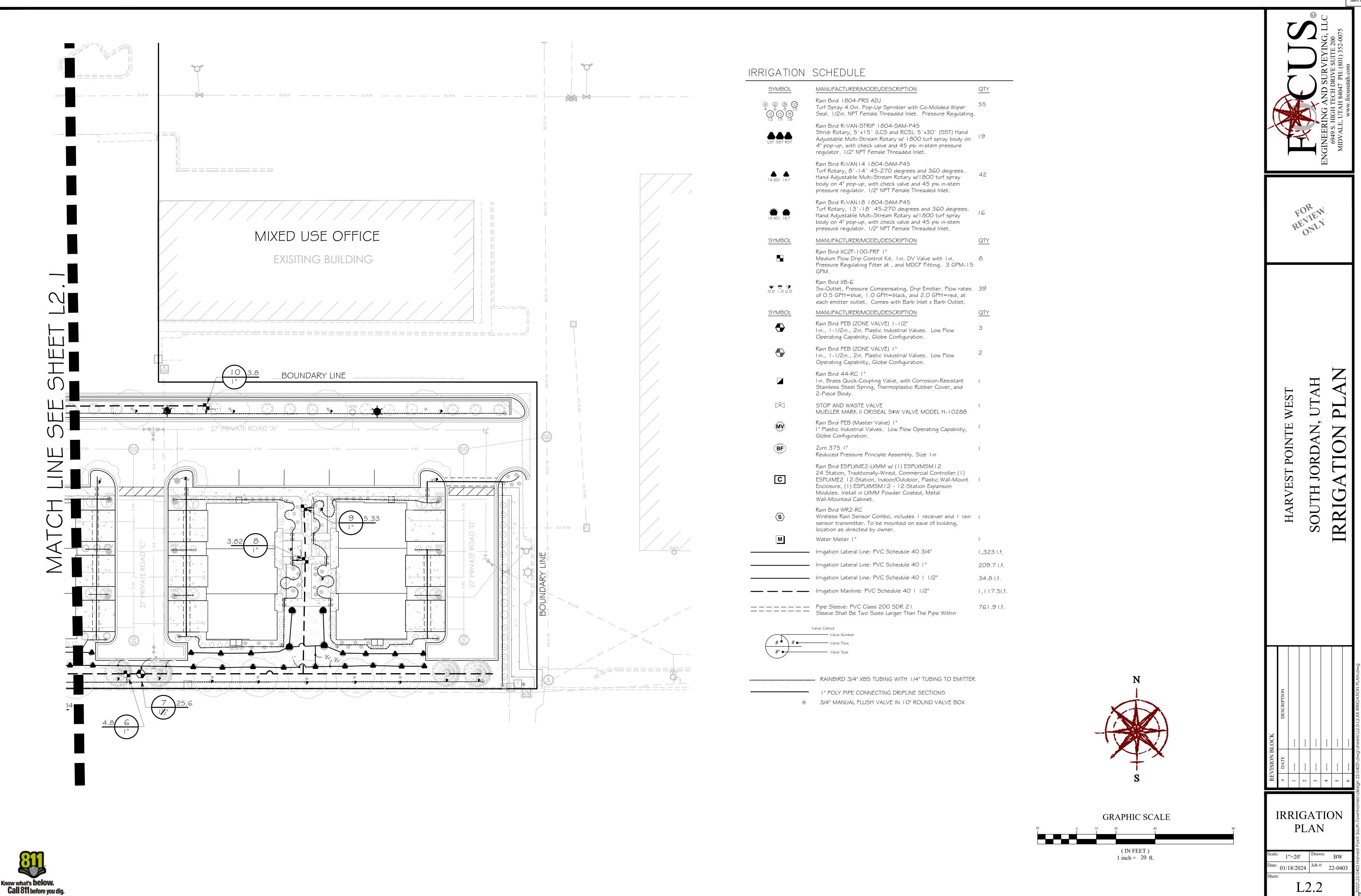
— Irrigation Mainline: PVC Schedule 40 | 1/2"

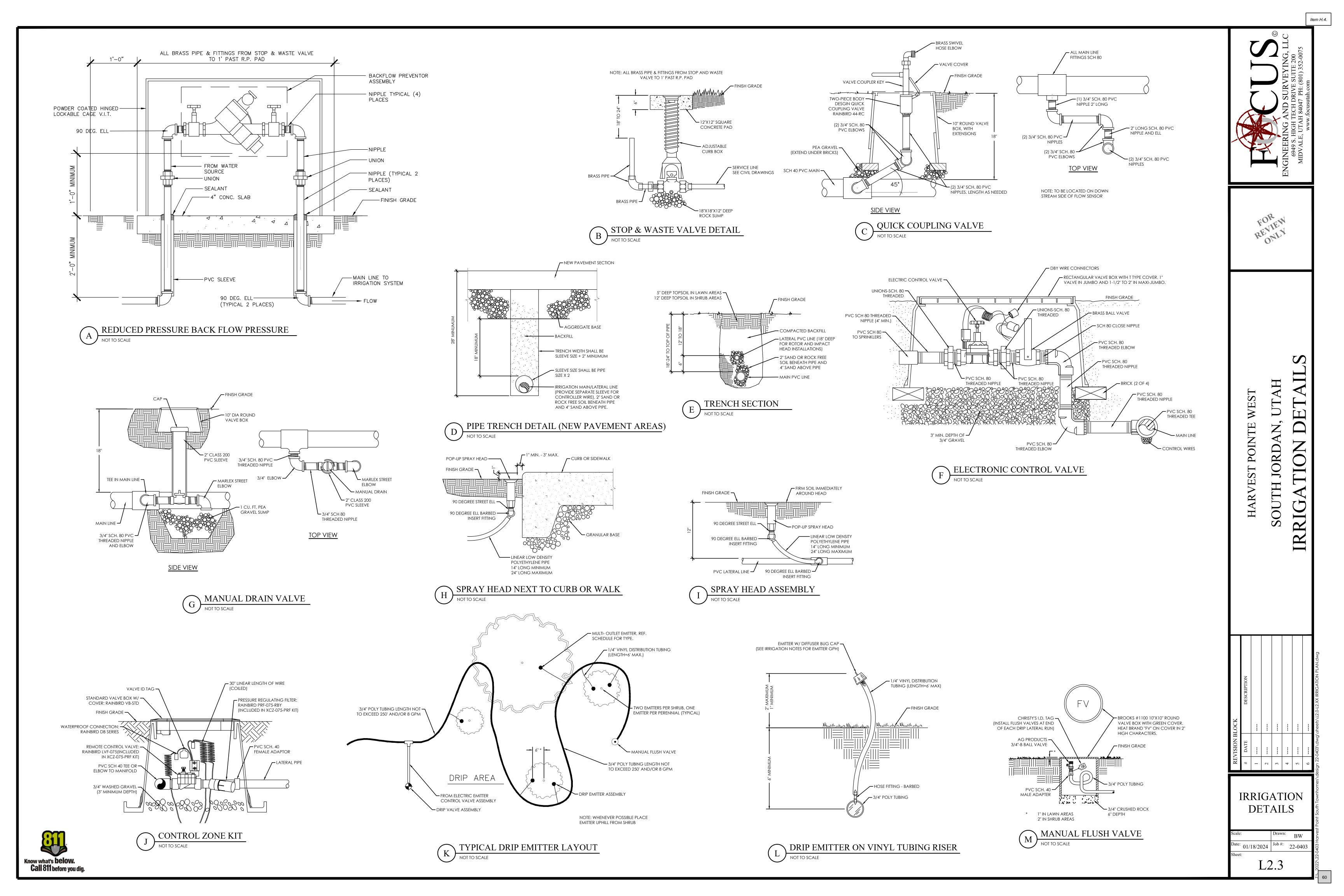
Valve Number

RAINBIRD 3/4" XBS TUBING WITH 1/4" TUBING TO EMITTER

GRAPHIC SCALE (IN FEET) 1 inch = 40 ft.







S JORDAN PARKWAY

VICINITY MAP

LEGEND


 SECTION LINE **—————** EASEMENT SECTION MONUMENT (FOUND) STREET MONUMENT (TO BE SET) BOUNDARY MARKERS PRIVATE AREA

1. #5 X 24" REBAR & CAP (FOCUS ENG) TO BE SET AT ALL REAR LOT CORNERS. NAILS OR PLUGS TO BE SET IN TOP BACK OF CURB AT EXTENSION OF SIDE LOT LINES, IN LIEU OF REBAR AND CAPS AT FRONT LOT CORNERS.

LIMITED COMMON

COMMON AREA

- 2. PARCELS A, B, AND C ARE HEREBY DEDICATED AS COMMON AREA AND TO BE MAINTAINED BY THE HARVEST POINTE TOWNHOMES OWNERS ASSOCIATION, A UTAH NONPROFIT CORPORATION, WITH A REGISTERED ADDRESS OF 225 S 200 E #200, SALT LAKE CITY, UTAH
- 3. ALL COMMON AREAS, LIMITED COMMON AREAS AND PRIVATE ROADS ARE TO SERVE AS A PUBLIC UTILITY AND DRAINAGE EASEMENTS. 4. ALL UNITS BUILDING WALLS ARE PARALLEL WITH, PERPENDICULAR TO, OR AT 45° ANGLE TO REFERENCE BEARING SHOWN ON BUILDING
- 5. OWNERS AND POTENTIAL PURCHASERS OF PROPERTY LEGALLY DESCRIBED BY THIS PLAT (THE "PROPERTY") SHOULD FAMILIARIZE THEMSELVES WITH ALL NOTES, LOT INFORMATION, EASEMENTS, AND OTHER PERTINENT INFORMATION CONTAINED WITH THIS PLAT AND ALSO WITH ANY CONDITIONS, COVENANTS, AND RESTRICTIONS (CC&RS) DOCUMENTS THAT MAY BE RECORDED AGAINST THE PROPERTY. OWNERS AND POTENTIAL PURCHASERS OF THE PROPERTY MUST COMPLY WITH ALL NOTES, EASEMENTS, CC&RS, AND OTHER RECORDED DOCUMENTS RELATED TO HIS PLAT, TO ADHERE TO THE NOTES, LOT INFORMATION, EASEMENTS, CC&RS, OR OTHER RECORDED DOCUMENTS RELATED TO THIS PLAT, AS CURRENTLLY EXISTING OR AS MAY FROM TIME TO TIME BE CHANGED AND/OR AMENDED. FAILURE TO ADHERE TO THE NOTES, LOT INFORMATION, EASEMENTS, CC&R'S, OR OTHER DOCUMENTS RECORDED AGAINST THE PROPERTY COULD RESULT IN FINANCIAL LOSS OR CHANGES IN EXPECTED
- 6. MANY AREAS IN THE CITY OF SOUTH JORDAN HAVE GROUNDWATER PROBLEMS DUE TO A HIGH OR FLUCTUATING WATER TABLE. CITY APPROVAL OF THIS PLAT DOES NOT CONSTITUTE REPRESENTATION BY THE CITY THAT BUILDING AT ANY SPECIFIED ELEVATION WILL SOLVE GROUNDWATER PROBLEMS. IF ANY.
- 7. APPROVAL OF THIS PLAT BY SOUTH JORDAN CITY DOES NOT MEAN THAT INDIVIDUAL LOT DRAINAGE TO A ROAD OR RETENTION FACILITY IS ASSURED. DEVELOPMENT AND GRADING MAY NECESSITATE SWALES AND OTHER DRAINAGE FACILITIES TO PROTECT INDIVIDUAL PROPERTIES. APPROVAL OF THIS PLAT DOES NOT CONSTITUTE REPRESENTATION BY THE CITY THAT SWALES AND OTHER DRAINAGE FACILITIES ARE APPROPRIATE AND MAINTAINED NOR THAT DRAINAGE FROM ADJACENT PROPERTIES IS PREVENTED.
- 8. THE OWNER CERTIFIES THAT THE TITLE REPORT DATED , WAS PROVIDED TO OWNER'S SURVEYOR AND THAT THE PLAT SHOWS ALL EASEMENTS AND ENCUMBRANCES LISTED IN SAID TITLE
- 9. THIS PLAT IS SUBJECT TO THAT CERTAIN DEVELOPMENT AGREEMENT DATED JANUARY 30, 2023, BY AND BETWEEN THE CITY OF SOUTH JORDAN AND HARVEST POINTE LLC, INCLUDING ALL PROVISIONS, COVENANTS, CONDITIONS, RESTRICTIONS, EASEMENTS, CHARGES, ASSESSMENTS, LIENS OR RIGHTS, IF ANY, CREATED THEREIN AND RECORDED ON JANUARY 30, 2023 AS ENTRY NO. 14067211,
- IN BOOK 11398, AT PAGE 2762 OF THE OFFICIAL RECORDS OF SALT LAKE COUNTY. 10. THE FINISH FLOOR ELEVATION ON EACH LOT WILL NOT EXCEED 4' ABOVE THE TOP BACK OF CURVE ELEVATION ACROSS THE FRONTAGE OF THE LOT.
- 11. PARCEL D IS TO BE A REMNANT PARCEL OF PARCEL NO. 27-17-176-031 AND TO REMAIN WITH THE ALBERTSON'S 10400 SOUTH STREET SUBDIVISION 12. PARCEL E CONVEYED AS PRIVATE RIGHT-OF-WAY TO BE OWNED AND MAINTAINED BY THE HOA.

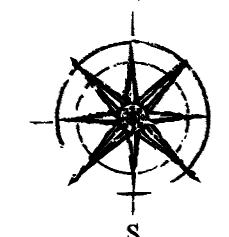


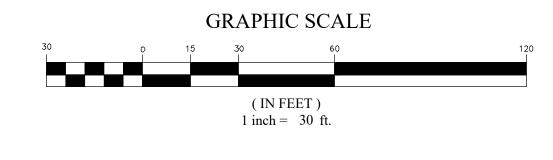
HARVEST POINTE WEST TOWNHOMES

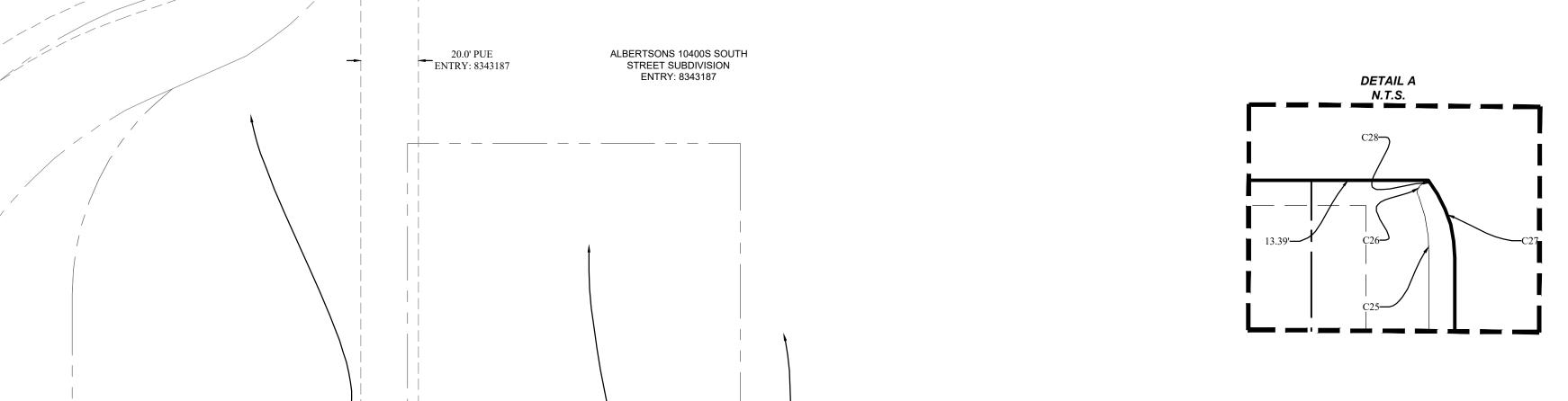
AMENDMENT PLAT

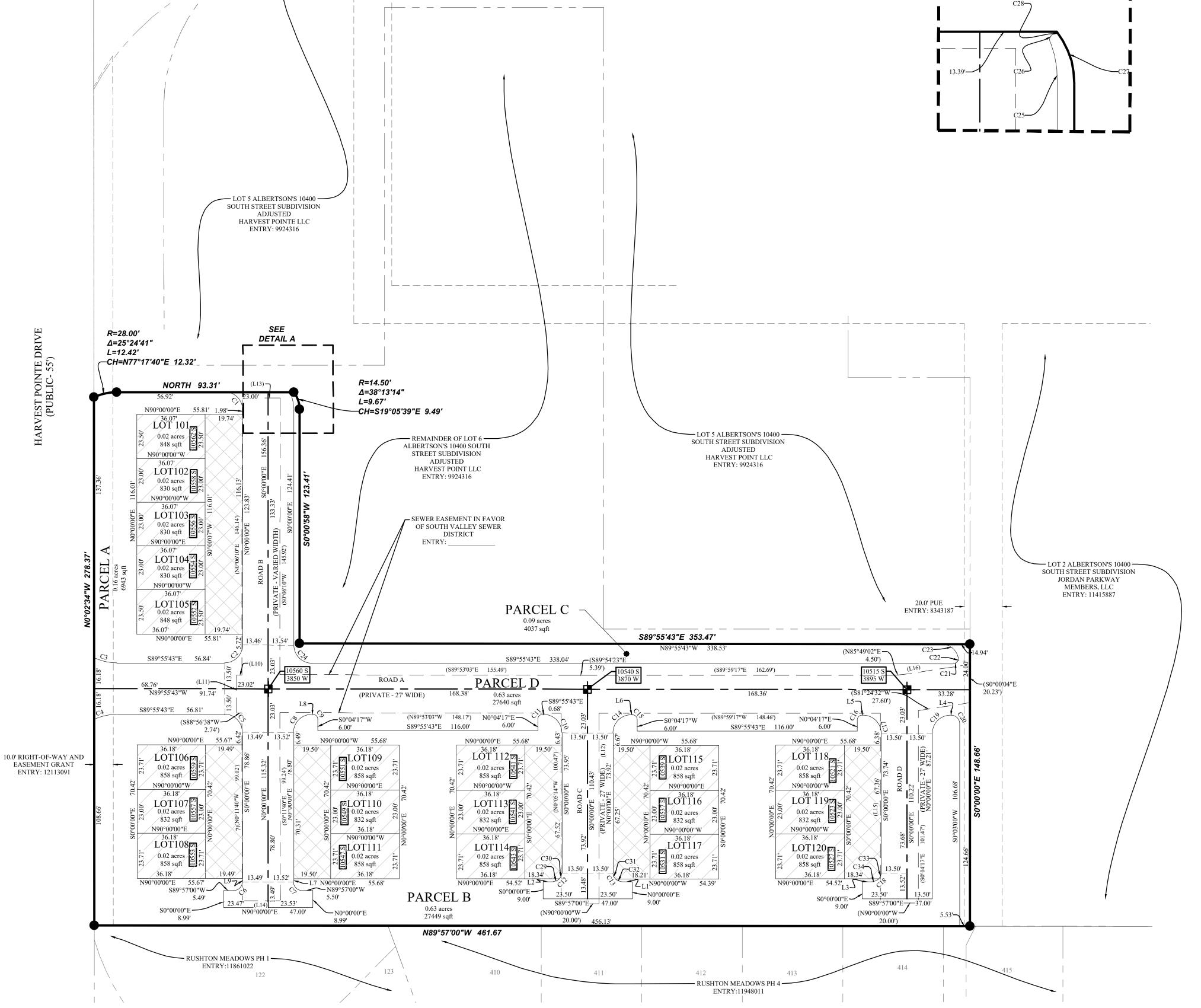
VACATING AND AMENDING PART OF ADJUSTED LOT 6 OF ALBERTSON'S 10400 SOUTH STREET SUBDIVISION

LOCATED IN THE NW 1/4 OF SECTION 17, T3S, R1W, SALT LAKE BASE & MERIDIAN SOUTH JORDAN CITY, SALT LAKE COUNTY, UTAH





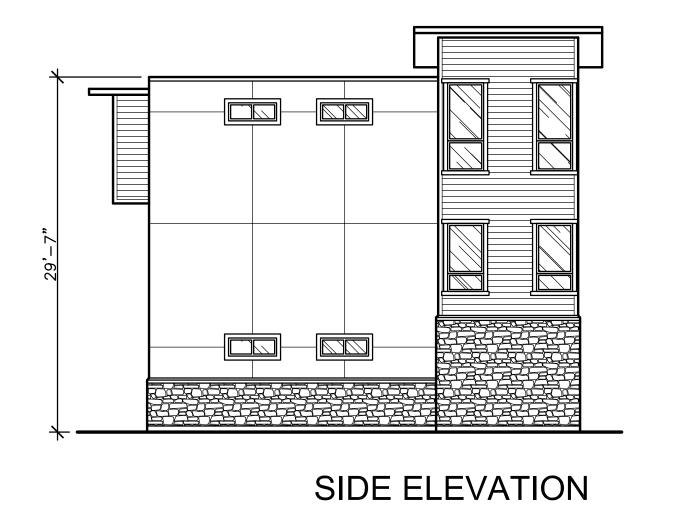




Curve Table					
CURVE	RADIUS	DELTA	LENGTH	CHORD DIRECTION	CHORD LENGTH
C1	9.50	89°48'14"	14.89	N44°53'08"W	13.41
C2	9.50	90°03'50"	14.93	N45°02'31"E	13.44
СЗ	28.00	25°15'26"	12.34	S77°18'00"E	12.24
C4	28.00	25°16'43"	12.35	N77°25'56"E	12.25
C5	9.50	89°47'00"	14.89	S44°54'13"E	13.41
C6	4.50	89°56'01"	7.06	S44°59'00"W	6.36
C7	4.50	89°57'00"	7.06	N44°58'30"W	6.36
C8	9.50	90°04'17"	14.93	N45°02'09"E	13.44
С9	2.50	90°00'00"	3.93	S44°55'43"E	3.54
C10	9.50	89°55'43"	14.91	S44°57'51"E	13.43
C11	2.50	90°00'00"	3.93	N45°04'17"E	3.54
C12	4.50	90°03'00"	7.07	S45°01'30"W	6.37
C13	4.50	89°57'00"	7.06	N44°58'30"W	6.36
C14	9.50	90°04'17"	14.93	N45°02'09"E	13.44
C15	2.50	90°00'00"	3.93	S44°55'43"E	3.54
C16	2.50	90°00'00"	3.93	N45°04'17"E	3.54
C17	9.50	89°55'43"	14.91	S44°57'51"E	13.43
C18	4.50	90°03'00"	7.07	S45°01'30"W	6.37
C19	9.50	90°04'17"	14.93	N45°02'09"E	13.44
C20	4.50	89°55'43"	7.06	S44°57'51"E	6.36
C21	3.50	47°07'51"	2.88	N59°54'14"E	2.80
C22	2.50	48°26'28"	2.11	N12°59'22"E	2.05
C23	9.00	78°21'49"	12.31	N51°19'55"W	11.37
C24	9.50	89°56'10"	14.91	S44°57'29"E	13.43
C25	18.20	23°04'19"	7.33	S09°27'39"E	7.28
C26	1.00	166°58'00"	2.91	S62°35'43"W	1.99
C27	14.50	33°56'15"	8.59	N16°57'10"W	8.46
C28	14.50	4°16'59"	1.08	N36°03'47"W	1.08
C29	4.50	47°15'38"	3.71	S66°25'11"W	3.61
C30	4.50	42°47'22"	3.36	S21°23'41"W	3.28
C31	4.50	43°56'23"	3.45	N21°58'12"W	3.37
C32	4.50	46°00'37"	3.61	N66°56'42"W	3.52
C33	4.50	41°31'44"	3.26	N20°45'52"E	3.19
C34	4.50	48°31'16"	3.81	N65°47'22"E	3.70

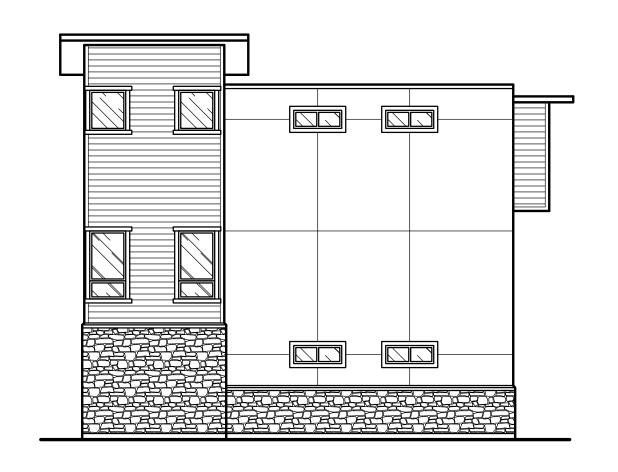
Line Table				
LINE	DIRECTION	LENGTH		
L1	N89°57'00"W	5.50		
L2	N89°57'00"W	5.50		
L3	N89°57'00"W	5.50		
L4	S89°55'43"E	0.33		
L5	S89°55'43"E	0.68		
L6	S89°55'43"E	0.68		
L7	N00°00'00"E	2.00		
L8	S89°55'43"E	0.68		
L9	S00°00'00"E	2.02		

	Easement Table				
	LINE	DIRECTION	LENGTH		
	(L10)	N88°56'38"E	2.72		
	(L11)	N00°00'00"E	20.00		
	(L12)	S00°05'14"E	100.45		
	(L13)	N90°00'00"E	20.00		
	(L14)	N90°00'00"W	20.00		
	(L15)	N00°04'17"W	100.08		
	(L16)	N81°24'32"E	36.28		
	` '	- 10-			





FRONT ELEVATION





SIDE ELEVATION

REAR ELEVATION

AT RESIDENCES

SOUTH JORDAN CITY PLANNING COMMISSION STAFF REPORT

Meeting Date: 02/27/2024

Issue: WALMER REZONE

Rezone from R-1.8 Residential Single-Family to R-2.5 Residential Single-

Family

Address: 10593 S. 3200 W. File No: PLZBA202400014

Applicant: High Country Homes & Developments, Inc.

Property Owner: Keith Walmer

Submitted by: Andrew McDonald, Planner I Jared Francis, Senior Engineer

Staff Recommendation (Motion Ready): Based on the findings in this report, I move that the Planning Commission forward a recommendation to the City Council to **approve** Ordinance 2024-04-Z; rezoning the subject property from R-1.8 to R-2.5.

ACREAGE: Approximately .88 (acres)

CURRENT ZONE: Residential Single-Family (R-1.8)

FUTURE LAND USE PLAN: SN (Stable Neighborhood)

NEIGHBORING ZONES: North – Residential Single-Family (R-1.8)

East – Residential Single-Family (R-1.8) South – Residential Single-Family (R-1.8) West – Residential Single-Family (R-2.5)

REZONE REVIEW STANDARDS:

The rezoning of property may not be considered if the proposed zoning does not conform to the general plan. The following guidelines shall be considered in the rezoning of parcels:

- A. The parcel to be rezoned meets the minimum area requirements of the proposed zone or if the parcel, when rezoned, will contribute to a zone area which meets the minimum area requirements of the zone.
- B. The parcel to be rezoned can accommodate the requirements of the proposed zone.
- C. The rezoning will not impair the development potential of the parcel or neighboring properties.

City Code § 17.22.020

The Planning Commission shall receive public comment at the public hearing regarding the proposed rezoning and make a recommendation on the rezoning to the City Council.

See City Code § 17.22.040

BACKGROUND:

High Country Homes & Developments, Inc. (on behalf of the property owner, Keith Walmer) filed an application to rezone the subject property. The property currently is zoned R-1.8 Residential Single-Family (maximum 1.8 units per acre). The applicant requests a rezone to R-2.5 Residential Single-Family (maximum 2.5 units per acre). The adjacent properties to the north, east, and south are zoned R-1.8. The properties to the west (across 3200 West) are zoned R-2.5 (see Current Zoning Map).

The property owner would like to sell the east half of the subject property (fronting Alexanderpark Lane) to the applicant. It is expected that the applicant will subdivide the existing properties into two lots. Lot 2 will be developed into a single-family dwelling comparative to the surrounding area. The subject property is not part of a recorded subdivision. Without a rezone, the expected subdivision will not comply with density requirements. Although the existing lot and the new lot could both meet the minimum lot area of the R-1.8 Zone (14,520 ft²), the density of the subdivision would not comply with the zone's density requirement.

The subject property is already developed with a single-family home and a barn. These buildings will remain. The subject property does not qualify for flag-lot development, and is not being proposed with this application. The existing-future-land use is SN (Stable Neighborhood), and will not be amended with this application. The frontage along Alexanderpark Lane has already been improved with utilities and services when the Alexander Place Subdivision developed nearly twenty years ago. An Infrastructure Analysis Report has been included in the supporting materials.

This application is scheduled for a public hearing before the City Council on March 5, 2024.

ANALYSIS, CONCLUSION & RECOMMENDATION:

Analysis:

- The application meets the rezone standards of review.
- The rezone will bring the subject property into compliance with City Code.
- The rezone from R-1.8 to R-2.5, and the expected subdivision is consistent with the General Plan and the neighborhood.

Conclusion: The rezone is consistent with the General Plan and City Code.

Recommendation:

Staff recommends that the Planning Commission take comments at the public hearing; and **recommend approval** of the application (File # PLZBA202400014) to City Council, unless, during the hearing, facts are presented that contradict these findings or new facts are presented, either of which would warrant further investigation by Staff.

ALTERNATIVES:

- Recommend approval of an amended application.
- Recommend denial of the application.
- Schedule the application for a decision at some future date

SUPPORT MATERIALS:

- Location Map
- Current Zoning Map
- Infrastructure Analysis Report
- Ordinance 2024-04-Z
- Public Mailing Notice

Andrew McDonald, AICP Candidate Planner I, Planning Department

Indrew McDarald

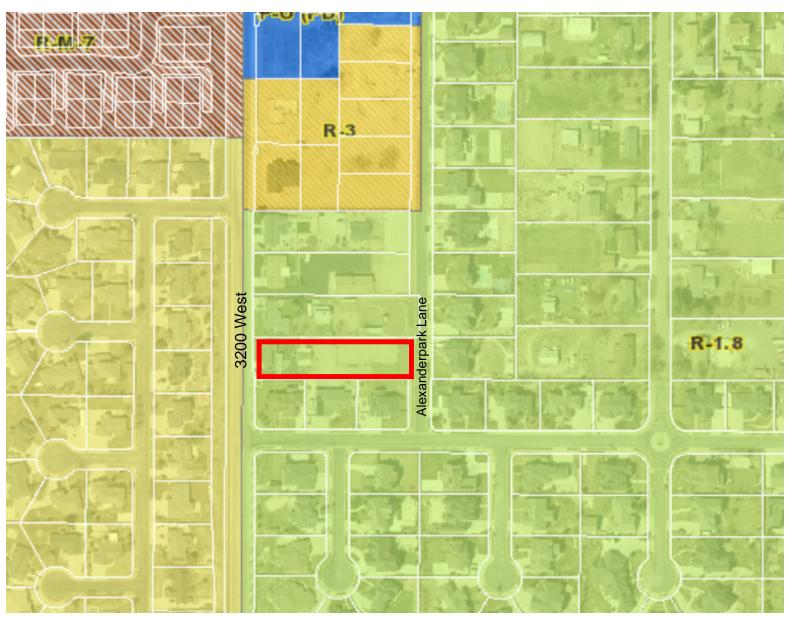
Location Map






Source: City of South Jordan GIS Map as of February 2024.

Current Zoning Map





Source: City of South Jordan Public Online Current Zoning Map as of February 2024



LAND USE AMMENDMENTS & REZONE DEVELOPMENT PROJECTS

INFRASTRUCTURE ANALYSIS

Project Name/Number	Walmer Property Rezone	10593 S. 3200 West

Planner Assigned	Andrew McDonald
Engineer Assigned	Jared Francis

The Engineering Department has reviewed this application and has the following comments:

<u>Transportation</u>: (Provide a brief description of the access, transportation master plan and how this change affects Master Plan, condition/status of existing roadways. Determine whether a Traffic Study should be completed)

The project proposes to subdivide an existing lot with frontage on both 3200 West and on Alexander Park Lane, with its primary access being from 3200 West. The existing home will continue to access 3200 West and the newly created lot will access Alexander Park Lane. The right of way improvements on 3200 West have already been installed, however, the development will be required to install public right of way improvements along it's frontage on Alexander Park Lane and dedicate public right of way as necessary. There is also a reimbursement agreement recorded against the property that will need to be met prior to development.

<u>Culinary Water:</u> (Provide a brief description of the water servicing the area, look into deficiencies, and determine if water modeling needs to be performed at this time, look at Water Master Plan and evaluate the change to the Master Plan)

There is an existing City owned 8" water main on the east side of Alexander Park Lane that will be used to provide culinary water to the proposed lot. If a service lateral hasn't previously been installed for the proposed lot, it will need to done as part of the development.

<u>Secondary Water:</u> (Provide a brief description of the secondary water servicing the area, briefly look into feasibility)

There is an existing secondary water main on the west side of Alexander Park Lane.

Sanitary Sewer: (Attach letter from South Valley Sewer stating that this zone/land use change does not affect service and that any future project can be services by the District)

There is a sewer main in Alexander Park Lane. Sewer main design and connection requirements will be determined by the South Valley Sewer District.

Storm Drainage: (How will this area be services for storm drainage, kept on site, Master Storm Plan, etc. any other issues with drainage)

In order to comply with State and City guidelines, proposed developments must retain on site, through use of approved low impact development devices and best management practices, all rainfall events less than or equal to the 80th percentile rainfall event. For storm events greater than the 80th percentile, the additional storm water must either be retained on site or discharged into an approved storm drain system. There is an existing public storm drain system in Alexander Park Lane.

Other Items: (Any other items that might be of concern)

Report Approved:

Brad Klavano, PE, PLS

Director of Engineering Services/City Engineer

2/20/24 Date

2/20/24

Date

ORDINANCE NO. 2024 – 04–Z

AN ORDINANCE OF THE CITY COUNCIL OF THE CITY OF SOUTH JORDAN, UTAH, REZONING PROPERTY LOCATED AT 10593 SOUTH 3200 WEST FROM R-1.8 (RESIDENTIAL) ZONE TO R-2.5 (SINGLE-FAMILY RESIDENTIAL) ZONE; HIGH COUNTRY HOMES & DEVELOPMENTS, INC (APPLICANT).

WHEREAS, the City Council of the City of South Jordan ("City Council") has adopted the Zoning Ordinance of the City of South Jordan (Title 17 of the Municipal Code) with the accompanying Zoning Map; and

WHEREAS, Applicant, High Country Homes & Developments, Inc., proposed that the City Council amend the Zoning Map by rezoning the property described in the attached **Exhibit A**; and

WHEREAS, the South Jordan Planning Commission reviewed the proposed rezoning and made a recommendation to the City Council; and

WHEREAS, the City Council held a public hearing concerning the proposed rezoning; and

WHEREAS, the City Council finds that the rezoning will enhance the public health, safety and welfare and promote the goals of the General Plan.

NOW, THEREFORE, BE IT ORDAINED BY THE CITY COUNCIL OF THE CITY OF SOUTH JORDAN, UTAH:

SECTION 1. **Rezone.** The property described in Application PLZBA202400014 filed by High Country Homes & Developments Inc., located at 10593 S. 3200 W. in the City of South Jordan, Utah is hereby reclassified from R-1.8 (Residential) Zone to R-2.5 (Single-Family Residential) Zone on property described in the attached **Exhibit A.**

- **SECTION 2**. **Filing of Zoning Map.** The Official Zoning Map showing such changes shall be filed with the South Jordan City Recorder.
- **SECTION 3. Severability.** If any section, part or provision of this Ordinance is held invalid or unenforceable, such invalidity or unenforceability shall not affect any other portion of this Ordinance and all sections, parts, provisions and words of this Ordinance shall be severable.
- **SECTION 4. Effective Date.** This Ordinance shall become effective immediately upon publication or posting as required by law.

[SIGNATURE PAGE FOLLOWS]

	DOPTED BY THE CITY (H, ON THIS DAY () OTE:				
		YES	NO	ABSTAIN	ABSENT
	Patrick Harris Kathie Johnson			· ——	
	Donald Shelton Tamara Zander Jason McGuire				
-	. Ramsey	Attest		y Recorder	
Approved as to fo	orm:				
Office of the City	Attorney				

EXHIBIT "A"

(Property Description)

BEG E 31.075 FT FR W 1/4 COR SEC 16, T3S, R1W, SLM; E 372 FT; N 101.54 FT; W 378 FT; S 48.50 FT; S 8^09'27" E 15.47 FT; S 0^01' W 20.03 FT; S 12^17'29" E 18.15 FT TO BEG. 10725-0653

Dawn R. Ramsey, *Mayor*Patrick Harris, *Council Member*Kathie L. Johnson, *Council Member*Donald J. Shelton, *Council Member*Tamara Zander, *Council Member*Jason T. McGuire, *Council Member*



PH: 801.446-HELP @SouthJordanUT

NOTICE OF PUBLIC HEARING

February 17, 2024

Dear Recipient:

High Country Homes & Development Inc., on behalf of property owner, has filed an application (File #PLZBA202400014) at 10593 S. 3200 W. The applicant is requesting that the South Jordan City Planning Commission review and forward a recommendation to the City Council to rezone the subject property from the Residential Single-Family (R-1.8) Zone to the Residential Single-Family (R-2.5) Zone.

You are receiving this notice because Salt Lake County records indicate that you own property that is within 300' (feet) of the subject property; or are listed as an affected entity. A map showing the property location is attached to this notice.

A public hearing regarding this proposal will be held before the South Jordan City Planning Commission at 6:30 p.m. on Tuesday February 27, 2024; and at 6:30 p.m. on Tuesday March 5, 2024 for the South Jordan City Council in the South Jordan City Council Chambers (1600 W. Towne Center Drive). All interested parties are invited to attend. Virtual attendance can be done by following instructions provided at: http://www.sjc.utah.gov/planning-commission/ for Planning Commission; and https://www.sjc.utah.gov/241/City-Council for City Council. Virtual attendance is contingent upon on individual's internet connection, not the City.

Public comments may be submitted in writing by mail or by emailing Andrew McDonald at amcdonald@sjc.utah.gov, by 12:00 p.m. on February 27, 2024 for the Planning Commission and by 12:00 p.m. on March 5, 2024 for City Council. This ensures that any comments received can be reviewed by the Commission and Council, and included in the record prior to the meeting. Any emails or signed letters received will be placed on record. there is a 10 MB file size limit on emailed comments. Comments may also be given, and added to the record, during the public comment portion of the hearing.

Should you desire further information, you may contact the South Jordan Planning & Zoning Department: **(801) 446-4357** during regular business hours or by contacting the email provided.

[Type text]

Respectfully, Andrew McDonald, AICP Candidate City of South Jordan Planning Department

Location Map of Subject Property





Source: City of South Jordan GIS Map as of February 2024.