Mayor John K. Handeland

Manager Glenn Steckman

ClerkBryant Hammond



Nome City Council
Jerald Brown
Doug Johnson
Mark Johnson
Adam Martinson
Jennifer Reader
Meghan Sigvanna Topkok

NOME COMMON COUNCIL REGULAR MEETING AGENDA

MONDAY, AUGUST 23, 2021 at 7:00 PM COUNCIL CHAMBERS IN CITY HALL

102 Division St. P.O. Box 281 Nome, Alaska 99762 Phone (907) 443-6663 Fax (907) 443-5345

ROLL CALL

APPROVAL OF AGENDA

APPROVAL OF MINUTES

A. July 28, 2021 Nome Common Council Special Meeting Minutes,

PAGE 3

B. August 9, 2021 Nome Common Council Regular Meeting Minutes,

PAGE 5

COMMUNICATIONS

A. Letter of July 30, 2021 from AMCO to City of Nome re: Retail Marijuana Store License Renewal,

PAGE 13

B. Letter of July 30, 2021 from AMCO to City of Nome re: Limited Marijuana Cultivation Facility License Renewal,

PAGE 15

C. Email Chain of August 16, 2023 from Brenna Outwater to City of Nome / Nome Public Schools re: Request to Reinstate COVID Testing Upon Arrival into Nome Immediately,

PAGE 17

CITIZEN'S COMMENTS

PLANNING & ZONING

A. July 7, 2021 Nome Planning Commission Regular Meeting Minutes,

PAGE 23

UNFINISHED BUSINESS

A. O-21-08-01 An Ordinance Authorizing the Disposal of Municipal Property by Use Permit to the Nome Rotary Club for East-End Park,

PAGE 28

B. O-21-08-02 An Ordinance Authorizing the Purchase Lots 1A & 2A, Block D, of Nome Townsite, According to Plat 84-10 for \$203,00,

PAGE 35

Nome Common Council Regular Meeting August 23, 2021

NEW BUSINESS

A. R-21-08-03 A Resolution Authorizing the City Manager to Enter into an Agreement with Tundra Tinkerer to Provide Cleaning Services to the City of Nome.

PAGE 38

B. R-21-08-04 A Resolution Authorizing the City Manager to Enter into an Agreement with Nome Winder Sports Association to Locate a Structure on City-owned Block 122, Lots 1 & 2 While the Particulars of a Site Plan and Lease Agreement are Negotiated,

PAGE 41

C. R-21-08-05 A Resolution Approving an Additional Port of Nome Tier for Gravel,

PAGE 43

UTILITY MANAGER'S REPORT

A. Activity Report: August 10 - 20, 2021,

VERBAL

CITY MANAGER'S REPORT

A. Activity Report: August 10 - 20, 2021,

PAGE 45

B. 2021 Abatement - 413 Division, 602 Warren, 212 Warren, & 403 East Tobuk,

PAGE 47

C. August 2021 Port Director Report & Capital Projects Update,

PAGE 66

D. May 20, 2021 Nome Port Commission Meeting Minutes,

PAGE 68

E. Census 2010 & 2020 Alaska Population Estimates by Alaska Native Village Statistical Area,

PAGE 72

CITIZEN'S COMMENTS

COUNCIL MEMBER'S COMMENTS

MAYOR'S COMMENTS AND REPORT

A. Activity Report: August 10 - 20, 2021,

VERBAL

B. Reappointment of Jana Hoggan to Seat "D" of the Nome Public Safety Advisory Commission,

VERBAL

C. Reappointment of Traci McGarry to Seat "E" of the Nome Public Safety Advisory Commission,

VERBAL

EXECUTIVE SESSION

<u>ADJOURNMENT</u>

Mayor John K. Handeland

Manager Glenn Steckman

ClerkBryant Hammond



Jerald Brown

Jerald Brown

Doug Johnson

Mark Johnson

Adam Martinson

Jennifer Reader

Meghan Sigvanna Topkok

NOME COMMON COUNCIL SPECIAL MEETING MINUTES

WEDNESDAY, JULY 28, 2021 at 12:21 PM COUNCIL CHAMBERS IN CITY HALL

102 Division St. • P.O. Box 281 · Nome, Alaska 99762 · Phone (907) 443-6663 · Fax (907) 443-5345

ROLL CALL

Members Present: Doug Johnson; Mark Johnson; Adam Martinson; Jennifer Reader

Members Absent: Jerald Brown (excused); Sigvanna Topkok (excused)

Also Present: John K. Handeland, Mayor (telephonic); Glenn Steckman, City Manager;

Jeremy Jacobson, Acting Deputy Clerk;

In the audience:

APPROVAL OF AGENDA

A motion was made by C. Reader and seconded by C. Martinson to approve the agenda.

At the roll call:

Aye: D. Johnson; M. Johnson; Martinson; Reader

Nay: Abstain:

The motion **CARRIED**.

CITIZENS' COMMENTS

None given

NEW BUSINESS

A. Executive Session Discussion of Financial Matters the Immediate Knowledge of Which May Have an Adverse Effect on City Finances.

A motion was made by C. Reader and seconded by C. Martinson to enter into executive session to discuss financial matters the immediate knowledge of which may have an adverse effect on City finances.

At the roll call:

Nay:

Abstain:

The motion **CARRIED**.

The Council entered executive session at 12:25 PM.

The Council came out of executive session at 12:43 PM.

ADJOURNMENT

Hearing no objections, the Council adjourned at 12:44 PM.

APPROVED and SIGNED this 23rd day of August, 2021

JOHN K. HANDELAND Mayor

ATTEST: BRYANT HAMMOND Clerk

Mayor

John K. Handeland

Manager

Glenn Steckman

Clerk

Bryant Hammond



Jerald Brown

Jerald Brown

Doug Johnson

Mark Johnson

Adam Martinson

Jennifer Reader

Meghan Sigvanna Topkok

NOME COMMON COUNCIL WORK SESSION & REGULAR MEETING MINUTES

MONDAY, AUGUST 09, 2021 at 5:30 / 7:06 PM COUNCIL CHAMBERS IN CITY HALL

102 Division St. • P.O. Box 281 · Nome, Alaska 99762 · Phone (907) 443-6663 · Fax (907) 443-5345

WORK SESSION

- A. Discussion of Façade and Outside Structure Improvements Program.
- B. Discussion on a Potential Ban on Plastic Bags in Nome.

ROLL CALL

Members Present: Jerald Brown; Mark Johnson; Doug Johnson; Adam Martinson; Jennifer

Reader; Sigvanna Topkok

Members Absent:

Also Present: John K. Handeland, Mayor; Glenn Steckman, City Manager; Bryant

Hammond, Clerk; Joy Baker, Port Director (telephonic); Mike

Heintzelman, NPD Chief

In the audience: Diana Haecker, Nome Nugget; Sean Milligan, KNOM; Austin Ahmasuk;

Tracy Buie; Salina Balderas Hargis; Nelda Balderas; Josie Bahnke;

Stephanie Nielson; Jessica Farley

APPROVAL OF AGENDA

A motion was made by C. Brown and seconded by C. Topkok

to approve the agenda as presented.

At the roll call:

Aye: D. Johnson; M. Johnson; Martinson; Reader; Topkok;

Brown

Nay: Abstain:

The motion **CARRIED**.

APPROVAL OF MINUTES

A. July 12, 2021 Nome Common Council Regular Meeting Minutes.

A motion was made by C. Reader and seconded by C. M. Johnson to approve the July 12, 2021 minutes.

At the roll call:

Aye: M. Johnson; Martinson; Reader; Topkok; Brown; D. Johnson

Nay: Abstain:

The motion **CARRIED**.

COMMUNICATIONS

A. Memo of July 22, 2021 from Clerk Hammond to Nome Common Council re: Untimely Filed Exemption Applications.

A motion was made by C. Brown and seconded by D. Johnson to authorize the Clerk to accept the applications as timely filed.

At the roll call:

Aye: Martinson; Reader; Topkok; Brown; D. Johnson; M. Johnson

Nay: Abstain:

The motion **CARRIED**.

- B. Letter of July 23, 2021 from NSHC to City of Nome re: Tax-Exempt Appeal Account 001.115.01.
 - Clerk Hammond gave the background on the request. The Council discussed the merits of the request.
- C. Letter of June 24, 2021 from Amber Otton & Cynthia Gray to City of Nome re: Funding Request for Long-Term Budget/Teacher Position.
 - Council Member Topkok noted her support but questioned if Council action was the proper procedure.
 - Council Member Brown suggested this issue be brought to the school board and discussed previous times of the Common Council insisting on certain programs provided the City paid for it.

CITIZEN'S COMMENTS

- 1. Jessica Farley shared a funding opportunity from the American Rescue Plan explaining it appeared to fit the City of Nome's needs well.
- 2. Austin Ahmasuk noted that public comment isn't taken prior to resolutions and opined that it should be. He noted lots of criticisms of the Historic Preservation Plan and suggested that it be sent back to the Historic Preservation Commission because the historical context concerning the Alaska Native community was not correct. He complained the plan mentioned that Natives were

- 3. Selina Hargis, sister of missing person Joseph Balderas, noted the family has been to Nome four times over the past five years and that they're still looking for him and want to know what happened to him. She noted that the family was going to speak with the Troopers and the Nome Police Department and that they were taking any tips they can.
- 4. Mike Heintzleman discussed the search for Florence Okpealuk, including recent FBI assistance. Mayor Handeland encouraged members of the community with any information to come forward.
- 5. Josie Bahnke commended the Clerk's Office and Public Works for outstanding service in burying her father's ashes at the Cemetery this weekend.

UNFINISHED BUSINESS

NEW BUSINESS

A. O-21-08-01 An Ordinance Authorizing the Disposal of Municipal Property by Use Permit to the Nome Rotary Club for East-End Park.

A motion was made by C. Reader and seconded by C. Topkok to advance O-21-08-01.

At the roll call:

Aye: Reader; Topkok; Brown; D. Johnson; M. Johnson; Martinson

Nay:

Abstain:

The motion **CARRIED**.

B. O-21-08-02 An Ordinance Authorizing the Purchase of Real Property by the City of Nome (City) from Rodney M. Boucher, Wilfred A. Boucher, & Mary Jeanne Herman for the Fixed Price of Two Hundred and Three Thousand Dollars (\$203,000).

A motion was made by C. Reader and seconded by C. D. Johnson to advance O-21-08-02.

At the roll call:

Aye: Topkok; Brown; D. Johnson; M. Johnson; Martinson;

Reader

Nay: Abstain:

The motion **CARRIED**.

C. R-21-07-03 A Resolution Approving the Historic Preservation Plan.

August 09, 202

A motion was made by C. Brown and seconded by C. Rader to delay consideration of R-21-07-03 until such time as the Historic Preservation Commission addresses the concerns brought forth in Citizens' Comments.

At the roll call:

Aye: Brown; D. Johnson; M. Johnson; Martinson; Reader; Topkok

Nay: Abstain:

The motion **CARRIED**.

D. R-21-07-04 A Resolution of the City of Nome Authorizing the City Manager to Develop and Implement Phase VII of the CARES Act Funding for Hospitality Businesses Impacted by COVID-19.

A motion was made by C. Topkok and seconded by C. Martinson to adopt R-21-07-04.

Discussion:

- Manager Steckman explained the program briefly, noting it targeted businesses impacted by the altered finish of Iditarod 2021.
- Council Member Brown suggested adding another category, such as flight seeing, tour guides, gift shops etc that are not hospitality but tourism related and would have been impacted.
- The Council agreed.
- Manager Steckman noted a tourism category would be added.

At the roll call:

Aye: D. Johnson; M. Johnson; Martinson; Reader; Topkok; Brown

Nay: Abstain:

The motion **CARRIED**.

E. R-21-07-05 A Resolution of the City of Nome Authorizing the City Manager to Develop and Implement Phase VII of CARES Act Funding for Artisans, Carvers, and Sculptors Impacted by COVID-19.

A motion was made by C. Reader and seconded by C. Topkok to adopt R-21-07-05.

At the roll call:

Aye: M. Johnson; Martinson; Reader; Topkok; Brown; D. Johnson

Nay: Abstain:

The motion **CARRIED**.

F. R-21-07-06 A Resolution of the City of Nome Authorizing the City Manager to Offer a Bounty of Junk Vehicles Disposed of Through U Call, We Haul.

A motion was made by C. Reader and seconded by C. Martinson to adopt R-21-07-06.

Discussion:

 Manager Steckman noted the ongoing discussions at the Council and Staff levels on clean up and beautification efforts. He hoped this program would provide incentives for people to find their titles and get the junk vehicles off their lots.

A motion was made by C. Topkok and seconded by C. Brown to amend R-21-07-06 by replacing "the Community of Nome" with "the City of Nome takes pride in its community and also"

At the roll call:

Aye: Reader; Topkok; Brown; D. Johnson; M. Johnson; Martinson

Nay: Abstain:

The motion to amend **CARRIED**.

Returning to the main motion

At the roll call:

Aye: Martinson; Reader; Topkok; Brown; D. Johnson; M. Johnson

Nay: Abstain:

The motion, as amended, **CARRIED**.

G. R-21-07-07 A Resolution Approving a Contract with Legislative Consultants in Alaska (LCIA) for State Lobbying Services for the Fiscal Year 2022.

A motion was made by C. Topkok and seconded by C. Brown to adopt R-21-07-07.

At the roll call:

Aye: Topkok; Brown; D. Johnson; M. Johnson; Martinson; Brown

Nay:

Abstain:

The motion **CARRIED**.

H. R-21-08-01 A Resolution Designating Charles "Chip" Leeper as Acting City Manager for September 2, 2021 to September 12, 2021.

A motion was made by C. D. Johnson and seconded by C. Brown to adopt R-21-08-01.

At the roll call:

Aye: Brown; D. Johnson; M. Johnson; Martinson; Reader; Topkok

Nay: Abstain:

The motion **CARRIED**.

I. R-21-08-02 A Resolution Authorizing the City Manager to Enter into an Agreement with Knik Construction to Replace the Concrete in Front of the Nome Volunteer Fire Department (NVFD) Fire Hall.

A motion was made by C. D. Johnson and seconded by C. M. Johnson to adopt R-21-08-02.

Discussion:

- Fire Chief West distributed plans to the Council and described the proposed project. He noted a sag in a section of the old concrete was channeling water underneath the building and that the proposed project would address the issue. Fire Chief West noted the project was estimated at \$35,000 and that he asked Knik if they would be willing to make a donation or cut the Fire Department a deal.
- Council Member Reader declared a potential conflict of interest.
- Mayor Handeland opined the conflict was insignificant and asked her to vote.

At the roll call:

Aye: D. Johnson; M. Johnson; Martinson; Reader; Topkok; Brown

Nay: Abstain:

The motion **CARRIED**.

UTILITY MANAGER'S REPORT

- A. Activity Report: July 13 August 6, 2021.
 - Mayor Handeland explained Assistant Manager Morton was not able to make the meeting and noted the water portion of the Bering St project was going well.

CITY MANAGER'S REPORT

- A. Activity Report: July 13 August 5, 2021.
 - Manager Steckman presented his report, highlighting a Delta variant update and beginning planning on snow removal.

- Council Member Mark Johnson asked about GCI sound issues, noting the volume was really low. He noted that those that watch on GCI probably don't have internet.
- Manager Steckman noted he would follow up with GCI.
- B. Nome Parks and Recreation Quarterly Report April 1 June 30, 2021.

CITIZEN'S COMMENTS

- Stephanie Nielson discussed an NVAD grant for a side by side that was not awarded. She
 encouraged the Council to get a knowledgeable grant writer to bring more grant dollars into the
 community.
- 2. Jessica Farley noted that she annoys Manager Steckman with funding opportunities at least monthly and suggested the City get a grant writer and a strategic planner to take advantage of the funding opportunities out there.

COUNCIL MEMBER'S COMMENTS

- 1. Council Member Mark Johnson asked if the City just recently purchased a side-by-side and said he thought shared across departments.
 - Chief West explained that the new side-by-side was not adequate to carry a patient, not long enough. The one purchased was good for recon or patrolling the beach.
 - Manager Steckman described the reasons for the side-by-side purchase and the constraints the City was operating under at the time. He noted the priority was the curtailment of criminal activity on West Beach following the disappearance of Ms. Okpealuk.
- 2. Council Member Martinson no comments.
- 3. Council Member Reader no comments.
- 4. Council Member Topkok discussed the Conference on Young Alaskans, noting Nome represented well with 5 out of 38 delegates in Fairbanks. She name Nome participants Caitlyn Smith, Zoe Okleasik, Molly Kenick, Sarah Bioff, and Alycin Bahnke, noting they would be in soon to present the resolutions developed at the conference.
- 5. Council Member Brown discussed his visit to WEIO, noting he was very impressed with the athletes, especially the four man carry participant from Kotzebue. He noted Nome being represented very well and gave kudoes to all the great athletes and Miss WEIO.
- 6. Council Member Doug Johnson noted that it's probably a good idea to start reminding people its time to wear masks indoors and wash their hands again.

MAYOR'S COMMENTS AND REPORT

- A. Activity Report: July 13 August 6, 2021.
 - Mayor Handeland noted the passing of Nome Citizen Judy Martinson for the record, saying she did a lot for the community promoting Nome through tourism and that she will be missed.

- B. Mayoral Proclamation of July 14, 2021 as KNOM Appreciation Day.
 - Mayor Handeland discussed the event at KNOM on KNOM Day.

EXECUTIVE SESSION

A. Discussion of Legal Matters the Immediate Knowledge of Which May have Adverse Affects on City of Nome Finances.

A motion was made by C. Reader and seconded by C. Martinson to enter into executive session to discuss legal matters the immediate knowledge of which may have adverse effects on City of Nome finances.

The Council entered into executive session at 8:15 PM.

The Council came out of executive session at 9:00 PM.

ADJOURNMENT

A motion was made by C. Martinson and seconded by C. Brown to adjourn.

Hearing no objections, the Council adjourned at 9:00 PM.

APPROVED and SIGNED this 23rd day of August, 2021

JOHN K.	HANDELAND
	Mayor

ATTEST:			
BRYANT HA	AMMO	OND	
Clerk			



Department of Commerce, Community, and Economic Development

ALCOHOL & MARIJUANA CONTROL OFFICE

550 West 7th Avenue, Suite 1600 Anchorage, AK 99501 Main: 907.269.0350

July 30, 2021

City of Nome

Attn: Bryant Hammond, City Clerk

VIA Email: <u>bhammond@nomealaska.org</u>

License Number:	18545
License Type:	Retail Marijuana Store
Licensee:	Nome Grown LLC
Doing Business As:	NOME GROWN LLC
Physical Address:	605 W. 2nd. Ave. NOME, AK 99762
Designated Licensee:	Gregory Smith
Phone Number:	907-304-2191
Email Address:	nomegrownorganics@gmail.com

AMCO has received a complete renewal application and/or endorsement renewal application for a marijuana establishment within your jurisdiction. This notice is required under 3 AAC 306.035(c)(2). Application documents will be sent to you separately via ZendTo.

To protest the approval of this application pursuant to 3 AAC 306.060, you must furnish the director **and** the applicant with a clear and concise written statement of reasons for the protest within 60 days of the date of this notice, and provide AMCO proof of service of the protest upon the applicant.

3 AAC 306.060 states that the board will uphold a local government protest and deny an application for a marijuana establishment license unless the board finds that a protest by a local government is arbitrary, capricious, and unreasonable. If the protest is a "conditional protest" as defined in 3 AAC 306.060(d)(2) and the application otherwise meets all the criteria set forth by the regulations, the Marijuana Control Board may approve the license renewal, but require the applicant to show to the board's satisfaction that the requirements of the local government have been met before the director issues the license.

At the May 15, 2017, Marijuana Control Board meeting, the board delegated to me the authority to approve renewal applications with no protests, objections, or notices of violation. However, if a timely protest or objection is filed for this application, or if any notices of violation have been issued for this license, the board will consider the application. In those situations, a temporary license will be issued pending board consideration.

If you have any questions, please email <u>amco.localgovernmentonly@alaska.gov</u>.

Sincerely,

Glen Klinkhart, Director

It flet

907-269-0350



Department of Commerce, Community, and Economic Development

ALCOHOL & MARIJUANA CONTROL OFFICE

550 West 7th Avenue, Suite 1600 Anchorage, AK 99501 Main: 907.269.0350

July 30, 2021

City of Nome

Attn: Bryant Hammond, City Clerk

VIA Email: <u>bhammond@nomealaska.org</u>

License Number:	17594
License Type:	Limited Marijuana Cultivation Facility
Licensee:	Nome Grown LLC
Doing Business As:	NOME GROWN LLC
Physical Address:	604 W. 1st. Ave NOME, AK 99762 - 0808
Designated Licensee:	Gregory Smith
Phone Number:	907-304-2191
Email Address:	nomegrownorganics@gmail.com

AMCO has received a complete renewal application and/or endorsement renewal application for a marijuana establishment within your jurisdiction. This notice is required under 3 AAC 306.035(c)(2). Application documents will be sent to you separately via ZendTo.

To protest the approval of this application pursuant to 3 AAC 306.060, you must furnish the director **and** the applicant with a clear and concise written statement of reasons for the protest within 60 days of the date of this notice, and provide AMCO proof of service of the protest upon the applicant.

3 AAC 306.060 states that the board will uphold a local government protest and deny an application for a marijuana establishment license unless the board finds that a protest by a local government is arbitrary, capricious, and unreasonable. If the protest is a "conditional protest" as defined in 3 AAC 306.060(d)(2) and the application otherwise meets all the criteria set forth by the regulations, the Marijuana Control Board may approve the license renewal, but require the applicant to show to the board's satisfaction that the requirements of the local government have been met before the director issues the license.

At the May 15, 2017, Marijuana Control Board meeting, the board delegated to me the authority to approve renewal applications with no protests, objections, or notices of violation. However, if a timely protest or objection is filed for this application, or if any notices of violation have been issued for this license, the board will consider the application. In those situations, a temporary license will be issued pending board consideration.

If you have any questions, please email amco.localgovernmentonly@alaska.gov.

Sincerely,

Glen Klinkhart, Director

It files

907-269-0350

From: John Handeland

To: Jerald Brown; Mark Johnson; Doug Johnson; Meghan Topkok; Jennifer Reader; Adam Martinson

Glenn Steckman; Bryant Hammond

Subject: Fw: Request to reinstate COVID testing upon arrival into Nome immediately

Date: Monday, August 16, 2021 4:06:18 PM

From: John Handeland

Sent: Monday, August 16, 2021 4:05 PM To: Jamie Burgess; Brenna Outwater

Subject: Re: Request to reinstate COVID testing upon arrival into Nome immediately

Thank you, Jamie.

Your message is being forwarded to council members.

John

From: Jamie Burgess <jburgess@nomeschools.org>

Sent: Monday, August 16, 2021 11:49:08 AM

To: Brenna Outwater Cc: John Handeland

Subject: Re: Request to reinstate COVID testing upon arrival into Nome immediately

Warning! This message was sent from outside your organization and we are unable to verify the sender.

Thank you Brenna for your advocacy on behalf of our children. I would also support reinstating testing at the airport. NPS staff districtwide is over 90% vaccinated, and we hope that our community follows suit to protect our children. I know that universal masking will not be popular with some, but we must protect our youngest children who are not able to be vaccinated at this time.

On Mon, Aug 16, 2021 at 10:39 AM Brenna Outwater <bre>com<bre>drenna.outwater@gmail.com<bre>wrote:

Dear Nome City Council Members;

I present my request to you as a concerned parent. As we gear up to begin our '21-'22 school year I would like to see the City of Nome reinstate the testing requirement upon arrival into Nome.

Our children under the age of twelve are not able to get vaccinated and those that are vaccinated are still able to get and spread COVID (ref: recent outbreak in Stebbins). From what I know, a vaccinated woman arrived into Nome from Anchorage and flew to Stebbins on a Tuesday. She did not get sick until that Friday and by then she exposed a number of people to the virus. Currently, there are over

100 residents that have tested positive for COVID, prompting the village to completely shut down. Please ask Dr. Peterson, Norton Sound Medical Director to inform you of how the recent outbreak in Stebbins began and to clarify how the variant is spread.

The measures that others are taking to help protect our community and villages are:

- 1. The Elementary school is requiring incoming teachers to test and/or quarantine in preparation for the first day of school. They are requiring children to wear masks all day, accept for recess where they are still sectioned off.
- 2. Nome Beltz High School is requiring masks and encouraging people to get vaccinated. Not sure of their teachers testing/quarantine requirements. I called the High School and could not get an answer.
- 3. Dr. Peterson has encouraged meetings be held via zoom when possible and wearing masks in enclosed places regardless of vaccination status to limit the amount of possible exposure.
- 4. FAA is requiring masking up in enclosed spaces, not just in airliners, but in offices as well. They are unable to mandate vaccinations, but are highly encouraging it.
- 5. There are a number villages that are reinstating travel mandates due to the high number of active cases in our region.

Statistics show that our COVID cases are skyrocketing. According to the CDC case map we went from Low/Moderate in July to High in August. Hospitals in the southern part of Alaska are starting to become overwhelmed and I think it would be wise to try and stay ahead of this virus as much as we possibly can.

We wouldn't let a group of thirty unvaccinated people be in the same room every day of the week but we are allowing thirty children to do so? I believe we need to do our due diligence to protect our outlying villages, our children, our first responders, and our businesses by getting travelers tested. I would also encourage people to limit their non-essential travel until we can become fully vaccinated.

We are fortunate that the primary form of transportation into and out of Nome (for most people) is via aircraft. This is a tool that we can use to help identify those who are sick and to lessen the spread, so let's use it! When we wait for individuals to get sick or show symptoms before they are tested, we fail ourselves.

Please show support for the safety of our outlying villages, our local organizations/corporations, our schools, and those who cannot receive the COVID vaccine by requiring travelers to get tested regardless of their vaccination status.

A concerned parent, Brenna Outwater PH: 907-304-1306

--

Thanks.

Jamie S. Burgess Superintendent, Nome Public Schools 907-443-6191 From: <u>John Handeland</u>

To: Mark Johnson; Jennifer Reader; Meghan Topkok; Doug Johnson; Adam Martinson; Jerald Brown

Cc: Glenn Steckman; Bryant Hammond

Subject: Fw: Request to reinstate COVID testing upon arrival into Nome immediately

Date: Monday, August 16, 2021 4:04:04 PM

Greetings,

I received this communication earlier today, and am forwarding being unsure if Ms. Outwater sent it individually to council members.

John

From: John Handeland

Sent: Monday, August 16, 2021 4:01 PM

To: Brenna Outwater **Cc:** Jamie Burgess

Subject: Re: Request to reinstate COVID testing upon arrival into Nome immediately

Hi Brenna,

I do appreciate you taking time to share your concerns! Your letter is being forwarded to council members and management, and will be included as a communication in the packet for the upcoming council meeting.

Thankfully Nome has been able to stave off any significant Covid infections through diligence of community members. These are trying times, and we are all growing weary. But, we must not let our guard down.

John

Sent: Monday, August 16, 2021 10:44:49 AM

To: John Handeland **Cc:** Jamie Burgess

Subject: Request to reinstate COVID testing upon arrival into Nome immediately

Caution! This message was sent from outside your organization.

Dear Nome City Council Members;

I present my request to you as a concerned parent. As we gear up to begin our '21-'22 school year I would like to see the City of Nome reinstate the testing requirement upon arrival into Nome.

Our children under the age of twelve are not able to get vaccinated and those that are vaccinated are still able to get and spread COVID (ref: recent outbreak in Stebbins). From what I know, a vaccinated woman arrived into Nome from Anchorage and flew

to Stebbins on a Tuesday. She did not get sick until that Friday and by then she exposed a number of people to the virus. Currently, there are over 100 residents that have tested positive for COVID, prompting the village to completely shut down. Please ask Dr. Peterson, Norton Sound Medical Director to inform you of how the recent outbreak in Stebbins began and to clarify how the variant is spread.

The measures that others are taking to help protect our community and villages are:

- 1. The Elementary school is requiring incoming teachers to test and/or quarantine in preparation for the first day of school. They are requiring children to wear masks all day, accept for recess where they are still sectioned off.
- 2. Nome Beltz High School is requiring masks and encouraging people to get vaccinated. Not sure of their teachers testing/quarantine requirements. I called the High School and could not get an answer.
- 3. Dr. Peterson has encouraged meetings be held via zoom when possible and wearing masks in enclosed places regardless of vaccination status to limit the amount of possible exposure.
- 4. FAA is requiring masking up in enclosed spaces, not just in airliners, but in offices as well. They are unable to mandate vaccinations, but are highly encouraging it.
- 5. There are a number villages that are reinstating travel mandates due to the high number of active cases in our region.

Statistics show that our COVID cases are skyrocketing. According to the CDC case map we went from Low/Moderate in July to High in August. Hospitals in the southern part of Alaska are starting to become overwhelmed and I think it would be wise to try and stay ahead of this virus as much as we possibly can.

We wouldn't let a group of thirty unvaccinated people be in the same room every day of the week but we are allowing thirty children to do so? I believe we need to do our due diligence to protect our outlying villages, our children, our first responders, and our businesses by getting travelers tested. I would also encourage people to limit their non-essential travel until we can become fully vaccinated.

We are fortunate that the primary form of transportation into and out of Nome (for most people) is via aircraft. This is a tool that we can use to help identify those who are sick and to lessen the spread, so let's use it! When we wait for individuals to get sick or show symptoms before they are tested, we fail ourselves.

Please show support for the safety of our outlying villages, our local organizations/corporations, our schools, and those who cannot receive the COVID vaccine by requiring travelers to get tested regardless of their vaccination status.

A concerned parent, Brenna Outwater PH: 907-304-1306

Mayor

John K. Handeland

City Manager Glen Steckman

Acting Deputy Clerk Jeremy Jacobson



Nome Planning Commissiq

Kenneth Hughes III, Cha Item A.

Mathew Michels
Sara Lizak
John Odden
Gregory Smith
Carol Piscoya
Colleen Deighton

NOME PLANNING COMMISSION REGULAR MEETING MINUTES

TUESDAY, JULY 06, 2021 at 7:07 PM COUNCIL CHAMBERS IN CITY HALL

102 Division St. • P.O. Box 281 • Nome, Alaska 99762 • Phone (907) 443-6663 • Fax (907) 443-5345

ROLL CALL

Members Present:

Colleen Deighton; Ken Hughes; Mathew Michels; Sara Lizak; John

Odden;

Members Absent:

Carol Piscoya (excused); Greg Smith (excused)

Also Present:

Bryant Hammond, City Clerk; Jeremy Jacobson, Acting Deputy Clerk;

Eileen Bechtol, City Planner

In the audience:

Julia Lerner, Nome Nugget; Wesley Perkins; Chris Rudolph

APPROVAL OF AGENDA

A motion was made by C. Deighton and seconded by C. Odden to approve the agenda.

A motion was made by C. Lizak and seconded by C. Deighton to amend the agenda by moving New Business A to after Approval of Agenda.

At the roll call:

Aye: Michels; Lizak; Odden; Deighton; Hughes

Nay: Abstain:

The motion to amend **CARRIED**.

Returning to the main motion

At the roll call:

Aye: Hughes; Michels; Lizak; Odden; Deighton

Nay: Abstain:

The motion, as amended, CARRIED.

NEW BUSINESS

A. Variance Request for Lot 7A of Block 53 to Locate a Container Less than Five Feet from the Lot line, **PUBLIC HEARING.**

For the purpose of holding a public hearing, the Commission recessed at 7:11 PM.

- Wes Perkins noted there was a small building that was on the lot, but not on the map given to the Commission, saying it was on his lot line. He noted he once had a building there but the City made him abate it. He spoke against granting the variance because it didn't fit the guidelines.
- Chris Rudolph, the proxy for Mr. Clouston, described plans, including demolishing a building, filling the lot and setting containers on the lot.

The Commission reconvened at 7:15 PM.

A motion was made by C. Lizak and seconded by C. Odden to adopt the variance.

Discussion:

- Commissioner wondered where the 20 foot container would be placed.
- Commissioner Lizak characterized the maps as a little confusing.
- Commissioner Odden noted a 40 foot container barely fit on the lot and that the Commission couldn't grant a variance for convenience sake.
- Chairman Hughes read through the requirements for granting a variance, finding 1, 2, 3, 4, & 5 false, and 6, 7, & 8 true.

At the roll call:

Aye:

Nay: Lizak; Odden; Deighton; Hughes; Michels Abstain:

The motion FAILED.

APPROVAL OF MINUTES

A. June 22, 2021 Planning Commission Rescheduled Regular Meeting Minutes.

A motion was made by C. Lizak and seconded by C. Odden to approve the June22, 2021 minutes.

At the roll call:

Aye: Odden; Deighton; Hughes; Michels; Lizak

Nay: Abstain:

The motion **CARRIED**.

HISTORIC PRESERVATION COMMISSION ACTIVITIES

COMMUNICATIONS

- A. Memorandum of July 2, 2021 from Clerk Hammond to the Planning Commission re: Zoning Designation of Lots 11, 12, & 13.
 - Commissioner Hughes asked why a fill permit was approved if the lots were zoned for open space.
 - Clerk Hammond was not able to produce an answer at the time.

CITIZENS' COMMENTS

UNFINISHED BUSINESS

- A. Nome Comprehensive Plan Survey Results.
 - Commissioner Hughes asked about the word clouds.
 - Planner Bechtol discussed the word clouds and a sentiment analysis tool available in SurveyMonkey. She discussed her plans to disseminate the results to the wider public.
 - Commissioner Lizak thanked Planner Bechtol for her efforts.
- B. Discussion of 2021 Abatement Process.
 - Commissioner Hughes asked where the Commission was at with the abatement process.
 - Commissioner Lizak explained the Commission was supposed to drive around and look at the properties themselves.
 - Commissioner asked for a GIS map, with the different properties identified on it according to their status. He noted evaluating the properties would be more efficient with a map.
 - Commissioner Lizak asked for a basic form letter be sent annually with the vacant property registration form to encourage property owners to do something with them.
 - Commissioner Odden suggested keeping a list on hand for contractors and people possibly looking to flip properties. He noted an abundance of junk surrounding some properties.

 Commissioners Lizak and Odden discussed the condition of the ROW and how they needed to be cleared.

NEW BUSINESS

- B. Discussion on Right of Way Acquisition Plats.
 - The Commission asked DOT for recommendations on best practices.
 - Tim Sprout discussed ROW platting in general and some of the challenges associated with it. He noted having a defined set of rules in place would make a complicated process a little clearer.
 - Commissioner Hughes asked what, if anything, of the Fairbanks North Star Borough code could be improved upon.
 - Mr. Sprout couldn't recall any specific issues with the FNSB code.
 - Commissioner Hughes suggested the Commission recommend to the Council adopt a similar version, adapted to Nome.
 - AK DOT&PF staff fielded specific questions about the Steadman project.
 - The Commission requested the excerpt of FNSB code regarding ROW platting and acquisition be adapted to Nome and brought back before the Commission.

A motion was made by C. Michels and seconded by C. Odden to approve the preliminary plats for the Port Rd Reconstruction and the Steadman St ADA Improvements projects.

At the roll call:

Aye: Odden; Deighton; Hughes; Michels; Lizak

Nay: Abstain:

The motion **CARRIED**.

- C. Informational ROW Map for Nome Port Rd Reconstruction.
- D. Informational ROW for Steadman Street ADA Improvements Project.

STAFF REPORTS

- A. Permit Summaries.
- B. Planner's Report.
 - Planner Bechtol noted a possible work session before the next meeting for the land use section of the comp plan. She opined that a 30 minute work session should work

She noted that she would disseminate the results from the comp plan survey.

C. Building Inspector's Report.

COMMISSIONERS' COMMENTS

- 1. Commissioner Deighton no comments.
- 2. Commissioner Hughes hoped everyone had a good 4th of July, celebrating 245 years. He thanked all for the participation in planning process.
- 3. Commissioner Michels apologized for missing the last meeting.
- 4. Commissioner Lizak thanked City Staff for their efforts. She thanked Planner Bechtol for incorporating the commission's suggestions into the Historic Preservation Plan
- 5. Commissioner Odden no comments.

SCHEDULE OF NEXT MEETING

A. The next meeting of the Planning Commission is a joint work session with the Nome Common Council on building codes scheduled for July 12, 2021.

The next regular meeting of the Planning Commission is scheduled for August 3, 2021.

ADJOURNMENT

A motion was made by C. Michels and seconded by C. Deighton to adjourn.

Hearing no objections, the Nome Planning Commission adjourned at 8:31PM.

 $\boldsymbol{APPROVED}$ and \boldsymbol{SIGNED} this 3^{rd} day of August, 2021.

KENNETH HUGHES III Chair

ATTEST:

JEREMY JACOBSON Acting Deputy Clerk

1st Reading: Augus	
2 nd Reading: August	[23, 2021

Presented by: City Manager

Action Taken:

Yes___ No___ Abstain

CITY OF NOME, ALASKA

ORDINANCE NO. O-21-08-01

AN ORDINANCE AUTHORIZING THE DISPOSAL OF MUNICIPAL PROPERTY BY USE PERMIT TO THE NOME ROTARY CLUB FOR EAST-END PARK

Section 1. <u>Authority</u>. This ordinance is adopted pursuant to authority granted by NCO 2.10.030(b).

Section 2. **Classification**. This is a non-Code ordinance.

Section 3. <u>Authorization of Lease to Nome Rotary Club</u> The City Council hereby authorizes the disposal of an interest in a portion of the property generally known as East End Park to Nome Notary Club substantially upon the terms and conditions contained in the lease attached hereto as exhibit A.

Section 4. <u>Legal Description</u>. The permitted premises are shown on the attached map, Exhibit A East End Park located in the east end of town Blocks 38, 39,40, 41 and Block 11 (lots 14-26) Nome Townsite ("the Property").

Section 5. <u>Findings</u>. The City Council hereby finds that the use of the Property is for the purpose of providing facilities preservation and upkeep as well as future development providing recreational services, activities and tourist attractions for the local community.

Section 6. <u>Interest Conveyed and Identification of Disposal Instrument</u></u>. A non-exclusive right to use the property by a written Land Use Permit for a term of ten years with and option for renewal unless terminated earlier in accordance with this agreement. The permit is revocable at the will of the City upon not less than thirty (30) days advance written notice to Permittee.

Section 7. <u>Value of City's Interest</u>. Based on the current assessment of the values of Lots 14-26, Block 11, Blocks 38, 39, 40 and 41 on a pro rata square foot basis and the fact the permit to use the portion of this property authorized by this ordinance is terminable upon no less than 30 days advance written notice, the city estimates the fair market value of the right to

ORDINANCE AUTHORIZING DISPOSAL OF MUNICIPAL PROPERTY Page 1 of 2

Item A.

use the Property is less than \$400,000 dollars. The permit fee is \$1 in full at the time of sign of this Permit.

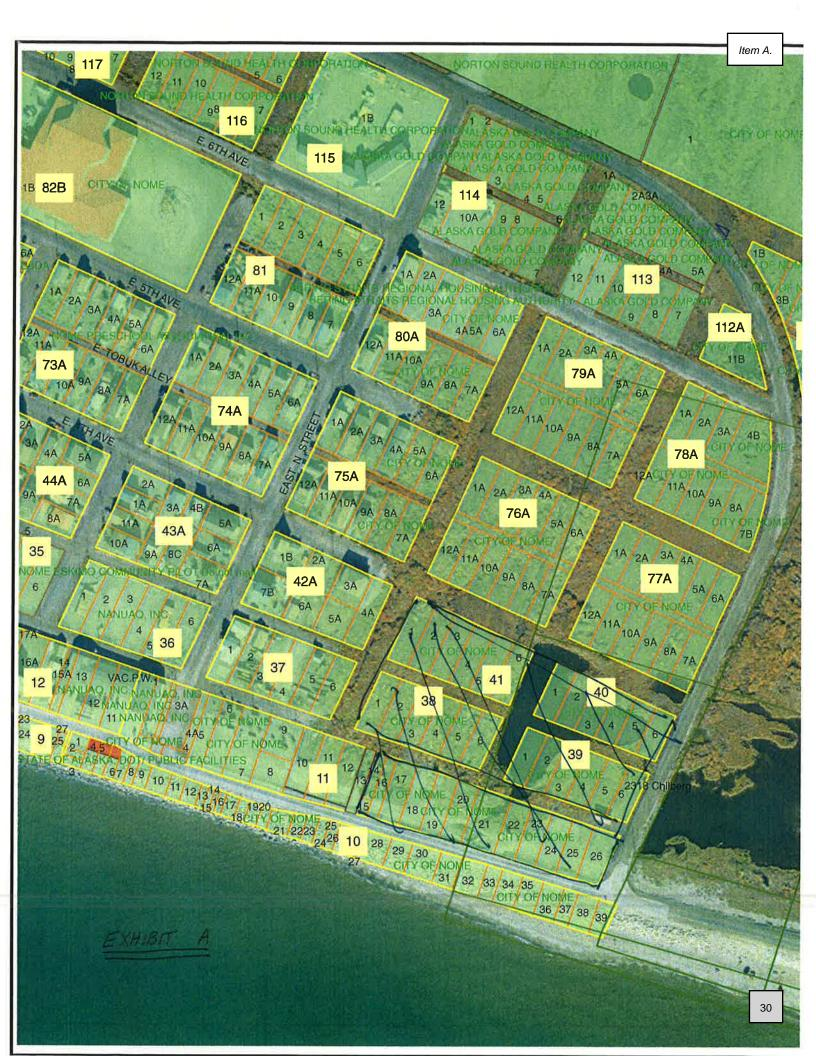
Section 8. <u>Time Place and Manner in Which Disposal Shall Occur</u>. Disposal shall occur as soon after approval of this ordinance as practical.

Section 9. <u>Effective Date</u>. This ordinance is effective upon adoption.

APPROVED and SIGNED this 23rd day of August, 2021

JOHN K. HANDELAND Mayor

BRYANT HAMMOND
City Clerk



LAND USE PERMIT

THIS LAND USE PERMIT (Permit) is made this	day of	, 2021 by and
between the City of Nome, a Municipal Corporation	(the City) and the	Nome Rotary Club, a non-
profit corporation, (Permittee).		

The parties agree as follows:

1. Premises and Term.

a. <u>Permitted Premises.</u> The city agrees to allow Permittee non-exclusive use of that certain area in the City of Nome, State of Alaska, Second Judicial District, Cape Nome Recording District commonly known as:

East End Park

(Premises), together with such right of ingress and egress which are reasonably necessary for Permittee's use of the Premises. The Premises are depicted generally in the drawing (block 38, 39, 40, 41 and 11 (lots 14-26) attached hereto as Exhibit A". This Permit is subject to the terms and conditions in this agreement, and this Permit is contingent upon approval or approvals of the Nome Common Council and shall have no binding effect until such- approval or approvals are granted.

b. <u>Term</u>. The term of this Permit shall be from July 1, 2021 to June 30, 2031 with an option for renewal unless terminated earlier in accordance with this agreement. This permit is revocable at the will of the City upon not less than thirty (30) days advance written notice to Permittee.

2. <u>Fee</u>

Permittee shall pay, during the entire term of this Permit and any extension thereof, ONE dollar (\$1.00) payable in full at the time of signing of this Permit.

3. <u>Compliance with laws and care of Premises/Indemnity.</u>

- a. Permittee shall comply with all applicable laws, ordinances and regulations of duly constituted public authorities now or hereafter enacted in any manner affecting the Premises, whether or not any such laws, ordinances or regulations which may be hereafter enacted involve a change of policy on the part of the governmental body enacting the same. Permittee agrees to defend, indemnify, and hold the City, its agents or employees, financially harmless (a) from the consequences or any violation of such laws, ordinances and/or regulations; (b) from all claims for damages on account of injuries, death or property damage resulting from such violation; and (c) from all claims for damages to the Permittee or a third-party arising out of Permittee's use and operation of the Premises for a public park and picnic area provided that such damage is not caused by the City's negligence.
- b. Alcohol use will be regulated by local laws.

4. <u>Maintenance Obligations.</u>

- a. Permittee shall co-maintain with the City of Nome yearly clean-up of the area.
- b. Permittee shall co-maintain with the City of Nome yearly maintenance of the east end park and report any major items to the City personnel.

5. <u>Permittee's Rights.</u>

Permittee shall have the following rights during the term of this Permit:

- To construct and co-operate a typical picnic site on the Premises, subject to prior approval of the City Manager;
- b. To make necessary repairs and replacements in cooperation with the City of Nome Parks and Recreation Department to the Premises and to any improvements constructed thereon;
- c. Will look at future funding opportunities for the site with the approval of the City Manager.
- d. All structures, fixtures and improvements placed become the property of the City at the expiration of the Permit or any extended term, unless removed by Permittee within three-hundred (300) days after the expiration or termination of the Permit.

6. Discrimination Prohibited.

Permittee will not discriminate in the conduct of its permitted activities on the Premises on the grounds or race, color, religion, national origin, ancestry, marital status, disability, age or gender.

7. <u>Use of Premises.</u>

The Premises will be open to the public.

8. Notices

Any and all notices required or permitted under this Permit, unless otherwise specified in writing by the party whose address is changed, shall be addressed as follows:

The City: City of Nome

PO Box 281

Nome, Alaska 99762 Attn: City Manager

Permittee: Nome Rotary Club

PO Box 275

Nome, Alaska 99762 Attn: President

9. Rights or Remedies

No right or remedy herein conferred upon or reserved to the City is intended to be exclusive or any other right or remedy, and each and every right and remedy shall be cumulative and in addition to any other right or remedy given hereunder, or now or hereafter existing at law or in equity or by stature.

10. <u>Assignments</u>

Permittee shall not assign this permit without prior to written consent of the City. Permittee's request to assign must be in writing and must show the name and address of the proposed assignee.

11. <u>Integration and Modification</u>

This document contains the entire agreement of the parties hereto. All negotiations, statements, representations, warranties, and assurances, whether oral or written, which are in any way related to the subject matter of this Permit or the performance of either party hereto and merged and integrated into the terms of this document. This Permit may not be modified or amended except by a written statement signed by both parties hereto, and any purported amendment or modification is without effect until reduced to a written statement signed by both parties hereto.

DATED this	day of	_,2021
	CITY OF NOME	
	BY:	
	Glenn Steckman	
	ITS: CITY MANAGER	
DATED this	day of	_,2021
	NOME ROTARY CLUB	
	BY:	
	Adam Lust	
	ITS: PRESIDENT	

STATE OF ALASKA)	
)ss.	
SECOND JUDICIAL DISTRICT)	
of Alaska duly commissioned and s Nome Rotary Club and acknowled	sworn as such ged this instr and purposes	p21, before me, a Notary Public in and for the State on, personally appeared Adam Lust the President of ument to be a free and voluntary act and deed of herein mentioned, and on oath stated that he/she
WITNESS n	ny hand and	official seal the day and year last above written.
		Notary Public for Alaska
		My commission expires:
STATE OF ALASKA)	
)ss.	
SECOND JUDICIAL DISTRICT)	
of Alaska duly commissioned and s	sworn as such he City of No	o21, before me, a Notary Public in and for the State n, personally appeared Glenn Steckman, to me me, and known to me to be the person who of Nome.
WITNESS n	ny hand and	official seal the day and year last above written.
		Notary Public for Alaska
		My commission expires:

1 st Reading: August 9, 2021 2 nd Reading: August 23, 2021		
Presented By: City Manager		
Action Taken: Yes No		

Abstain

CITY OF NOME, ALASKA

ORDINANCE NO. O-21-08-02

AN ORDINANCE AUTHORIZING THE PURCHASE OF REAL PROPERTY BY THE CITY OF NOME (CITY) FROM RODNEY M. BOUCHER, WILFRED A. BOUCHER & MARY JEANNE HERMAN FOR THE FIXED PRICE OF TWO HUNDRED AND THREE THOUSAND DOLLARS (\$203,000)

WHEREAS, Front Street, along with Bering Street, serves as the commercial center of Nome; and,

WHEREAS, Front Street has seen a decrease in business activity, for various reasons, over the past decade; and,

WHEREAS, Lots 1A and 2A of Block D are located at the corner of Division and Front Streets; and,

WHEREAS, the City of Nome wishes to encourage economic development and the revitalization of Front Street; and,

WHEREAS, Lots 1A and 2A of Block D are well situated for number of different economic development projects;

NOW, THEREFORE BE IT ORDAINED BY THE NOME COMMON COUNCIL THAT THE ACQUISTION OF LOTS 1A & 2A OF BLOCK D OF NOME TOWNSITE, ACCORDING TO PLAT 84-10 IS HEREBY APPROVED.

Section 1. Authority. This ordinance is adopted pursuant to authority granted by NCO 2.10.020(a).

Section 2. Classification. This is a non-Code ordinance.

Section 3. Authorization to Purchase Real Property. The City Council hereby authorizes the City Manager to effect the purchase of Lots 1A & 2A, Block D, of Nome Townsite according to Plat 84-10 from Rodney M. Boucher, Wilfred A. Boucher, and Mary Jeanne Herman for a purchase price of \$203,000 according to the terms of the Agreement attached hereto.

Section 4. Effective Date. This ordinance is effective upon adoption.

APPROVED and SIGNED this $23^{\rm rd}$ day of August, 2021.

	JOHN K. HANDELAND Mayor
ATEMPORE	Mayor
ATTEST:	
BRYANT HAMMOND,	
Clark	

Real Estate Purchase Agreement

On July 28, 2021, buyer, **The City of Nome, Box 281 Nome, AK makes** the following offer to the sellers, **Rodney & Wilfred Boucher and Jeanne Herman** for the property described as 224 & 226 Front Street & Lot 2A – D Division Street Nome, AK 99762 - legal description of:

Lots 1A & 2A Block D
Plat 84-10
of the Cape Nome Recording
District Second Judicial District
State of Alaska

The **buyer** agrees to purchase the property under the following terms and conditions:

Sales price of \$203,000.00 Cash AS_IS

Buyer will make a \$2,000.00 Earnest Money payment to be held by Nome Sweet Homes Trust

Seller agrees to furnish buyer with a standard form of title insurance commitment, issued by a Title company qualified to insure title in Alaska, in the amount of the purchase price, insuring against the loss on account of any defect or encumbrance in the title, unless herein excepted by the buyer.

Buyer agrees to purchase the property AS IS with warranty deed transferred at closing.

Buyer will pay 50% of all closing costs and fees Seller will pay 50% of all closing costs and fees

Closing to be on or before September 28, 2021. Seller reserves the right to extend the closing date by 30 days. Seller will pay Nome Sweet Homes per the sales agreement.

DocuSigned by:	7 /20 /2021	DocuSigned by:	
Jeanne Herman	7/29/2021	Rodney M Bowler	7/29/2021
524149813A940B	Date	Senien 2513D8474	Date
DocuSigned by:		DocuSigned by:	
Glenn Steckman	7/28/2021	Wilfred Boucher	7/29/2021
765D883D2E6C4BF Buyer	Date	3D32353D5AEB498 Seller	Date

Item A.

Presented By: City Manager

Action Taken:

Yes_ No_

Abstain

CITY OF NOME, ALASKA

RESOLUTION NO. R-21-08-03

A RESOLUTION AUTHORIZING THE CITY MANAGER TO ENTER INTO AN AGREEMENT WITH TUNDRA TINKERER TO PROVIDE CLEANING SERVICES TO THE CITY OF NOME

WHEREAS, the City of Nome is the owner and operator of several facilities in Nome, including City Hall and the Richard Foster Building; and,

WHEREAS, such facilities require frequent cleaning to exceed the adequate level of hygiene the public expects of the City of Nome; and,

WHEREAS, contracting with the private sector allows City Staff to focus its resources on building maintenance; and,

WHEREAS, City Administration solicited interest from three local businesses, two of which declined to submit a bid; and

WHEREAS, Tundra Tinker provides professional cleaning services that are well regarded by Nome citizens; and,

WHEREAS, the City Manager has determined the City's requirements reasonably limit the City's choice of vendors to Tundra Tinkerer;

NOW, THEREFORE, BE IT RESOLVED that the Nome Common Council authorizes the City Manager to enter into an agreement with Tundra Tinkerer to provide cleaning services to the City of Nome.

APPROVED and SIGNED this 23rd day of August, 2021.

	JOHN K. HANDELAND, Mayor
ATTECT.	
ATTEST:	
BRYANT HAMMOND, Clerk	

CLEANING SERVICES CONTRACT

This Contract is entered into by and between Tundra Tinkerer, LLC., ("First Party"), and The City of Nome, ("Second Party"). The term of this Agreement shall begin on August 1st, 2021.

The specific terms of this Contract are as follows:

- 1. Tundra Tinkerer, LLC. agrees to provide cleaning services as outlined in the approved checklist. On the day of signing, this includes cleaning three times a week at City Hall located at 102 Division St., Monday, Wednesday, Thursdays ONLY (Anytime between 5pm and 8am) and cleaning five times a week at the Richard Foster Building, located at 100 W. 7th Avenue, Monday through Friday (Anytime between 7pm and 8am) with the exception of the Katirvik Cultural Center.
- 2. City of Nome agrees to provide supplies and equipment necessary to complete the cleaning services outlined in the checklist.
- 3. Both parties agree to provide at least 30 days notice if needing to terminate services.
- 4. By signing, the City of Nome agrees that they understand any changes to the checklist must be approved by both parties, and may incur additional charges. Any additional charges will be provided by Tundra Tinkerer, LLC to the City of Nome for approval.
- 5. Billing will be done in 2-hour blocks, at a rate of \$50/hr, for a total of \$100 for each two hour block. Should the tasks take longer than the two hours, then another block of time will be billed at the \$100/per a block rate. The holidays New Year's, Memorial Day, July 4, Labor Day, Thanksgiving and Christmas, no cleaning would take place. And, no cleaning shift should extend past two hours without permission of the city manager or their designee
- 6. Tundra Tinkerer, LLC and its employees will only take direction from the City Manager or their approved proxy (to be informed via email or in writing) regarding the tasks to be performed.

In consideration of the mutual promises set forth herein, the First Party covenants and agrees that it shall render cleaning services as outlined in the approved checklist, as well as notify the City Manager or the approved proxy when cleaning supplies are low or there is an issue with the equipment. Tundra Tinkerer, LLC agrees to maximize their time at each site in order to ensure that the work is done in a timely manner as well as at a reasonable cost to the city. The Second Party covenants and agrees that it shall pay the invoice on a bimonthly basis or before the due date, provide supplies and all equipment and replace/restock supplies when needed, provide any keys or codes needed to access the areas to be cleaned, and provide an after-hours contact number in case of an emergency.

This Contract may not be modified in any manner unless in writing and signed by both Parties. This document and any attachments hereto constitute the entire agreement between the Parties. This Contract shall be binding upon the Parties and assigns and shall be enforced under the laws of the State of Alaska.

(Signature)	(Signature)	
Miranda B.Musich	Glenn Steckmann	
Managing Partner	City Manager of City of Nome	
Tundra Tinkerer, LLC PO Box 281		
PO Box 760 Nome, AK 99762		
Nome, AK 99762		
Date: , 20	Date: , 20	

Item B.

Presented By: City Manager

Action Taken:

Yes___ No___ Abstain

CITY OF NOME, ALASKA

RESOLUTION NO. R-21-08-04

A RESOLUTION AUTHORIZING THE CITY MANAGER TO ENTER INTO AN AGREEMENT WITH NOME WINTER SPORTS ASSOCIATION TO LOCATE A STRUCTURE ON CITY-OWNED BLOCK 122, LOTS 1& 2 WHILE THE PARTICULARS OF A SITE PLAN AND LEASE AGREEMENT ARE NEGOTIATED

WHEREAS, the City of Nome intends to relocate the ice skating rink to site more proximate to the Nome Recreation Center; and,

WHEREAS, the Nome Winter Sports Association is a partner to the City of Nome in the relocation, having sought and been awarded funds to support the move; and,

WHEREAS, Norton Sound Health Corporation is in possession of a mobile home that they wish to donate to the Nome Winter Sports Association; and,

WHEREAS, the mobile home must be moved from its present site on Block 110, Lots 1 & 2 prior to freeze-up; and,

WHEREAS, the City of Nome sees value in and wishes to accommodate this donation; and,

WHEREAS, the City of Nome will require adequate insurance be held by the Nome Winter Sports Association to protect the City's interests;

NOW, THEREFORE, BE IT RESOLVED that the Nome Common Council authorizes the City Manager to enter into an agreement with the Nome Winter Sports Association allowing the location of a structure on Block 122, Lots 1 & 2, provided adequate insurance is carried by Nome Winter Sports Association, while the particulars of a site plan and lease agreement are negotiated.

APPROVED and SIGNED this 23rd day of August, 2021.

K. HANDELAND, Mayo

Nome Winter Sports Association

P.O. Box 1967, Nome, AK 99762 | 907.304.5052 | bogart.w.b@gmail.com

August 20, 2021

City of Nome P.O. Box 281 Nome, AK 99762

Dear Nome Common Council:

Nome Winter Sports Association Inc. is a recognized 501(c) (3) non-profit organization. It consists of the Nome Hockey League and the Nome Cross Country Ski and Biathlon Team. Volunteers maintain the Nome Winter Sports Association completely.

Norton Sound Health Corporation has generously donated a building to the Nome Winter Sports Association. The building is currently located near the intersection of 5th Avenue and Division Street, Block 110, Lot 01. The structure must be moved before freeze-up.

This building is large enough to serve as a storage facility for winter sports gear and will be able to house men and women locker rooms with bathrooms. While the NWSA will not be moving the ice rink in time for the 2021-2022 winter season, we are still planning and fundraising for the future rink near Nome's Recreation Center. Having this large in-kind donation increases our ability to raise funds.

We are asking the Council to allow NWSA to relocate the structure from its current location to a space near the future ice rink and lease the land to NWSA on an in-kind basis. We appreciate your consideration of the request.

The NWSA will assume all costs of the structure and will be getting insurance on the building. We look forward to strengthening our partnership with the city and working towards our goal of bringing safe and healthy activities to our communities' youth.

Sincerely,

Blake W. Bogart NWSA President

Item C.

Presented By:	
City Manager	

Action Taken:
Yes
No
Abstain

CITY OF NOME, ALASKA

RESOLUTION NO. R-21-08-05

A RESOLUTION APPROVING AN ADDITIONAL PORT OF NOME TIER FOR GRAVEL

WHEREAS, Port of Nome Tariff No. 16.1, Section 05.050 provides for Negotiable Rates; and,

WHEREAS, the City received an inquiry requesting negotiation of a rate for a large volume of bulk rock, sand and gravel; and,

WHEREAS, Section 05.020 Wharfage Rates, section (a) 3) provides tiered rates for under or over 2,000 tons per barge load or over 40,000 tons per project; and,

WHEREAS, the requestor intends to ship out in excess of 200,000 tons for a current project; and,

WHEREAS, the City wishes to encourage greater utilization of the Port of Nome, and the future Arctic Deep Draft Port at Nome, as well as spin-off industry in the community including trucking and gravel export; and,

WHEREAS, provision 05.090 added to the Tariff in 2020 provides for annual adjustment of rates and charges commencing January 1, 2021 and each January 1 thereafter based on a CPI change eliminating the necessity for annual enactment of a revised tariff, so no substantive changes were made between Tariff 16 and Tariff 16.1; and,

WHEREAS, it is prudent for the City to establish an additional 2021 tier rate under Section 05.020(a) 3) applicable to any and all customers, as opposed to negotiating with individual customers shipping large volumes from the Port of Nome, and such additional tier or tiers shall be recommended to the Port Commission when tariffs are next formally reviewed and recommended for amendment;

NOW, THEREFORE, BE IT RESOLVED that the Nome Common Council approves a temporary administrative addition of the following tier to Section 05.020(a) 3) for the 2021 calendar year:

Over 120,000 tons per project...... \$1.70 per ton; and,

BE IT FURTHER RESOLVED that the Port Commission shall in its review of the Tariff consider recommendations consistent with the goal of encouraging greater utilization of the Port of Nome.

APPROVED and SIGNED this 23rd day of August, 2021.

ATTEST:	JOHN K. HANDELAND, Mayor
BRYANT HAMMOND, Clerk	

PORT OF NOME Phone/443-6619 Fax/443-5473

Memo

TO: Mayor John Handeland & Nome Common Council

FROM: Charlie Lean – Vice-Chairman, Nome Port Commission

THRU: Glenn Steckman - City Manager

DATE: 08/19/2021

RE: Supports City Manager & Mayor Meet w/BOT on Gravel Rate Reduction Request

The following motion was passed by the Nome Port Commission at their Regular Meeting on Thursday August 19, 2021.

- 1. Moved by **C. Rowe**, and seconded by **C. McLarty**, the following motion be approved as written:
 - MOTION: Port Commission supports the City Manager and Mayor meet with the Board of Trade, Inc., regarding a rate reduction on gravel being shipped out of Nome in the 2021 season.

AT THE ROLL CALL:

Ayes: Rowe; Sheffield; Lean;

Navs: McLarty;

Abstain: Henderson; Smithhisler; West;

This motion is being forwarded based on a 3 to 1 vote.

Discussion reflected in the minutes from the August 19, 2021 Regular Meeting.

TO: Mayor and Common Council

FROM: Glenn Steckman

RE: Manager's report

August 19, 2021

XYZ Building:

The City has sent a draft agreement on the operation of the XYZ Building by the Community Center for elder services. The last agreement in our files was from 1994.

It has also come to the city's attention that the fire alarm system in the XYZ Building needs to be replaced. City staff will be seeking bids on this project. Estimated cost is \$50-60,000.00. This is not a budgeted item.

Mini Convention Center:

Just an FYI, to replace the carpet in the Mini is more than what was budgeted. A ten year warranty carpet will cost more than the \$6,000.00 budgeted. Staff is seeking three bids. The estimate cost is around \$13-15,000.00. Before hosting the homeless shelter this past year, the carpet was already in poor shape. The carpet was so worn or stained it could not be cleaned. The proposal is for carpet squares which can be easily replaced should the carpet be heavily stained.

Steadman Park:

I've asked our city engineer, John Blees, to draft an estimate to fix the cap at Steadman Park. The plan would be to replace or recover the asphalted area, fix the leaning basketball posts and replace the fencing. I would like to see the city piggyback off the State asphalt bid for replacing Steadman Street next year. City public work crew should be able to fix the stone cap of the park and fence. I also want to add security cameras for vandalism.

Community Painting:

Even if the council wanted to offer financial support to home owners and businesses to paint the exteriors of their buildings, another hurdle has emerged, a paint shortage. Dave Barron reached out to Grizzly's, the sole supplier of paint in Nome, and was informed about the problem. Staff will circle back on the issue in the winter. With the weather challenges this year, 2021 seems to be out of the question anyway for exterior painting and staining.

Tundra Tinkerer:

I am proposing a one year contract to engage Tundra Tinkerer to clean city hall and the Richard Foster Building. The contract would be for \$40,700.00 a year. This would result in a minimum savings of \$17, 309.00. While the contract is for less hours than a full time position. For several years one person has been assigned this position and I believe an outside vendor can do a better job.

For the record, we approached three vendors. Tundra Tinkerer was the only vendor who decided to submit a contract. We also advertised for full time employee, but the candidates could not pass certain background checks necessary to work in sensitive areas or lacked driver licenses.

If either side is not happy during the term of the contract, there is a thirty day escape clause.

Public Restrooms:

Kawerak has offered \$30,000.00 for the city to develop/offer public bathrooms. Unfortunately, there has been a growing use of the beach and the stone wall area as a restroom. Last year, there was not much of a problem with the issue because the Mini was open for bathroom use. If there are no objections, I am going to refer this to the Planning Commission.

Tent Campground:

The Community Center has requested consideration of a tent campground and not out at the snow dump. Currently, the snow dump is the site for a campground without any public facilities. With no camping on the beach being enforced this year, there has been a request for a campground closer to the beach. The Community Center would like to discuss this issue. I am directing them to the Planning Commission.

Windward Strategies:

Jay Sterne, our federal lobbyist, was in Nome for a visit to brief the staff about the new infrastructure bill moving through Congress. This bill is 2700 pages and is still being amended. He is going to provide an executive summary to help provide direction where grant opportunities may exist.

Community Mental health:

One of the challenges for the NPD and NVAD has been residents struggling from mental health issues. Some these interactions at times has put our staff at risk, the individual at risk and the general public at risk. The Police Chief, Sharon Sparks and I met with the multi-disciplinary group from Norton Sound and other state agencies to discuss this challenge. While there was no decision, the hope is to look for some type of assistance from various agencies to assist city staff when providing services for folks suffering mental health when receiving a call out.

Software for Maintenance, Fleet and Asset Management:

City staff has reviewed nine proposals from various vendors on software to better manage our maintenance for public buildings, the city fleet and public parks. This software could be loaded with maintenance items that needed to be addressed on an irregular basis. It would also provide institutional memory as turn over happens in the organization as to maintenance requirements of our buildings and other assets.

Census:

The numbers are coming in on the 2020 census. The City of Nome population grew by roughly three percent. I've included more detailed census data as part of the manager's report.

Item B.

NUISANCES

Sections:

5.30.010 Hearings.

5.30.020 Abatement.

5.30.030 Definitions.

5.30.010 Hearings.

- (a) The mayor, city engineer, chief of police, fire chief or city health officer may report to the city council that a particular building or structure constitutes a fire hazard, health hazard or public nuisance.
- (b) Upon receiving a report under subsection (a) of this section, the city council shall fix a time and place for a hearing before the council to determine whether the report is correct.
- (c) When a hearing is set, the city clerk shall cause notice of the contents of the report and of the time and place of the hearing to be served upon the owner of the building or structure. Such notice shall be served personally or by certified mail on the person listed as owner in the tax records of the city, and shall be posted at or affixed to the building or structure. If the identity and address of the owner or his agent for service of such notice cannot be ascertained by reasonable diligence, then notice shall be sent by certified mail to the last known owner at his last known address, and shall be published in a newspaper of general circulation published within the city.
- (d) The council shall hold a hearing to determine whether the report is substantially correct in all material respects at the time and place set for hearing, which shall be held not less than fourteen days after notice is served as provided above. The council may as part of the hearing inspect the premises and may treat its observations as evidence to determine the correctness of the report. At the hearing the owner or his representative, if present, shall be heard and may present evidence. If the report is substantially correct in all material respects the council may by resolution declare that the premises constitutes a fire or health hazard or a public nuisance. (Ord. O-93-6-6 § 1 (part), 1994)

5.30.020 Abatement.

(a) If the city council declares a building or structure to be a fire hazard, health hazard or public

Item B.

nuisance, it may order removal or demolition thereof by the owner or his agent.

- (b) Notice of a removal or demolition order shall specify a period of not less than fourteen days in which the removal or demolition must be completed, and shall state that the city will remove or demolish the premises thereafter.
- (c) At any time before the date set for commencement of removal or demolition, the owner or his agent of the building or structure may request a rehearing. At such rehearing, the owner or his agent may show that the deficiencies proved have been substantially remedied or that he has taken steps to remedy them, in which case the city council may rescind or conditionally suspend its order.
- (d) If the building or structure is not removed or demolished in accord with the order, the city may remove or demolish it or cause it to be removed or demolished. If the city removes the building, the cost is chargeable to the building, first against the salvaged material, which may be sold at public auction, and the balance of cost, if any, against the land as in the case of taxes. (Ord. O-93-6-6 § 1 (part), 1994)

ABATEMENT PROCEEDING

CITY CLERK'S OFFICE

PHYSICAL ADDRESS:	413 Division
TAX LOT NUMBER:	001.231.28, Block 65, Lot 1
OWNER:	Duffy Halladay
MAILING ADDRESS:	607 Old Steese HWY. Fairbanks, Alaska 99701
TELEPHONE:	
NPD COMMENTS: 0 Calls to Services	
NVFD COMMENTS: No fire calls to this location. Building app	pears to be secure but potential of being a hazard. Walls have started to fail, recommend building either be repaired and secured
to protect from potential hazard	to other adjacent building or should be removed.
Jim West	
DPW COMMENTS: It is a hazard to the surrounding	properties. looks like it is ready to collapse.
Joe Horton	
BUILDING INSPECTOR (This building is an immediate da	COMMENTS: nger of collapsing. It needs to be demolished ASAP
NOME COMMON COUN	CIL DECISION:
102 Division Stre P.O. Box 281 Nome, AK 99762	

907.443.6663







ABATEMENT PROCEEDING


CITY CLERK'S OFFICE


PHYSICAL ADDRESS:	602 Warren Place, 603 West 4th Ave.		
TAX LOT NUMBER:	001.301.14, Block 61, Lot 4		
OWNER:	P. 775 H. A. I. 20700		
MAILING ADDRESS:			
TELEPHONE:			
NPD COMMENTS: 99 Calls for services 2006, 3 CFS	S in 2018, 10 CFS in 2019, 13 CFS 2020, 1 CFS 2021. 2 Fires at this location 2020		
NVFD COMMENTS: Recommend removal. 2 fires hav	e occurred. Buildings uninhabitable. Electric is disconnected. Cost to repair exceeds value of property		
Jim West			
DPW COMMENTS: It is a hazard for people. It is use	ed by homeless people. Needs to be abated		
BUILDING INSPECTOR C These 2 building have been damaged	COMMENTS: d by fire. The residents haven't applied for a remodel permit. They have 90 days after the fire to file for a remodel permit.		
It has been over 90 days. They have	ven't made any improvements. There is no electricity and i believe the water has been turned off. The property is		
also a nuisance. The property is	s filled with none working vehicles and debris. Buildings aren't secured and not safe.		
NOME COMMON COUNG	CIL DECISION:		
102 Division Stree P.O. Box 281 Nome, AK 99762	et		

907.443.6663









ABATEMENT PROCEEDING

CITY CLERK'S OFFICE

PHYSICAL ADDRESS:	212 Warren PL
TAX LOT NUMBER:	001.231.27, BLK 65A, LOT 07A
OWNER:	Kevin Fimon
MAILING ADDRESS:	4860 Shelikof St. Anchorage, Alaska 99507
TELEPHONE:	
NPD COMMENTS: 1 Call For Service	
NVFD COMMENTS: Trailer is unsecured, no electrical	hooked up. Public safety hazard. recommend removal. No fire or ambulance calls to this unit. Owner to follow
building codes if they intend to re	epair epair
Jim West	
DPW COMMENTS: A place where homeless people	can camp for the night. Needs to be abated.
Joe Horton	
BUILDING INSPECTOR (This building is not secured. This b	COMMENTS: puilding needs repairs and doesn't have electrical. It can become a nuisance. People using as a place for shelter.
David Barron	
NOME COMMON COUN	CIL DECISION:
102 Division Stre P.O. Box 281 Nome, AK, 00762	

907.443.6663







ABATEMENT PROCEEDING

CITY CLERK'S OFFICE

PHYSICAL ADDRESS:	403 East Tobuk Alley
TAX LOT NUMBER:	001.171.17, Block 68, Lot 11
OWNER:	Randy Bruns
MAILING ADDRESS:	Box 85103, Brevig Mission, Alaska 99785
TELEPHONE:	
NPD COMMENTS: 3 Calls For Service all related to	using property as shelter/ squatting
	tion. Building appears to be intact, needs to be secured, no electrical connected. No water and sewer,
Has potential of remodel, owner Jim West	follow building code's
DPW COMMENTS: It is a place that homeless people	e would sleep in the winter.
Joe Horton	
BUILDING INSPECTOR OF The building is not secured and the process of the building is not secured.	COMMENTS: property has no power and water and sewer. The property needs to be cleaned up and cars and 4 wheelers moved off
NOME COMMON COUNC	CIL DECISION:
102 Division Stree P.O. Box 281 Nome, AK 99762 907.443.6663	











Memo

To: Glenn Steckman – City Manager
From: Joy L. Baker – Port Director

CC: Mayor Handeland & Common Council; Port Commission

Date: August 17, 2021

Re: Monthly PD Report/Capital Projects Update – August 2021

Administrative: This month's report will focus on project updates as it has been a busy season thus far.

Causeway:

<u>Arctic Deep Draft Port – Nome Modifications Pre-Construction Engineering & Design (PED):</u>

The next phase of the port expansion has finally commenced, with design teams having been determined and individual roles having been assigned. The City has hired two engineering firms to design the local service facilities (LSF's) which are utilities (CRW Engineering), and docks/roads/bridge/dolphins (PND Engineers), which will allow the City to retain more control over the design elements that are 100% City responsibility. The remaining piece is the general navigation features (GNF), which are controlled by the Corps, but the city has a 35% cost-share in, and therefore must be aware of progress and ensure that adequate communication is occurring so the elements all properly interface in the end. After teams were defined, a technical meeting was held on 29 July 2021, to make introductions, review the design components with the Corps and ask technical questions to ensure each of the project scopes reflect the exact layer expected by the other design teams. The meeting was long but very productive. It is expected that an actual charrette will be held in September and allow more communication regarding project impacts and benefits, and less of the technical aspects needed for design collaboration.

• Anyone with questions on this project can call 907-304-1905 or email jbaker@nomealaska.org, and further info on the project study is located on the Port of Nome page at www.nomealaska.org.

Sediment at Causeway Bridge:

The Corps is in the process of obtaining an official waiver from HQ going through the full and stringent Corps process to secure permission to use real estate adjacent to the project to stockpile sediment during the project. Once a waiver is received, the Corps will proceed to offer this option to the existing contractor who holds the annual Corps dredging contract. If accepted, the contractor may elect to do the work or sub-out.

Anode Replacement Project:

The City's contractor, Global Diving & Salvage (GDS) arrived in Nome on Monday, 16 Aug 2021, and has been working with staff to setup a perimeter at the project site, as well as an off-site work area for prep of the anodes, equipment and dive gear. Contractor is coordinating with the Harbormaster and his assistants regarding vessel traffic schedules and access, and expects just a 13-day window to complete all work.

Harbor:

<u>Inner Harbor CAP 107 Study (Deepen/Widen the Inner Basin):</u>

The project team sections have completed their drafts and submitted to the planner for inclusion in the Tentatively Selected Plan (TSP) meeting presently scheduled for Friday, 20 Aug 2021. Results of the TSP review will be provided by POD (Hawaii), within a week or so, with actions outlined as necessary for the District Team and local sponsor to address before the next review period. This study remains on budget and mostly on schedule.

Concrete Launch Ramp Replacement Project:

STG began work on 22 July 2021 with site setup, traffic control, and demo of the existing ramp, followed by 4-5 back to back storms that shut down the project for over a week. During this period, STG re-evaluated their plan of in-water work, deciding a more effective approach would be to dewater the site so construction can occur in a shorter time-frame. Project team is working with the Corps to obtain an expedited permit modification. STG still expects to finish work by 30 Sept 2021.

Snake River Moorage & Vessel Haulout Facility:

City staff continue to investigate suitable federal and state grant programs to find an appropriate funding vehicle to develop this project. The importance of this project continues to escalate as more and more vessels wish to use the facility to do commercial fishing, dredging and commodity movement, along with sailing vessels seeking a resupply/refuge point after their long voyages north/south of the Northwest Passage. All combined, the multi-fleet user drives congestion in the inner harbor, and contributes to navigation and maneuvering conflicts within the Small Boat Harbor, especially when the larger vessels need to maneuver and there are many smaller vessels in close proximity to do it safely. Achieving development of this project will bring long-awaited relief to all fleets using the Inner Harbor. Users, large and small, continue to complain, with some providing support letters for funding applications expressing the critical need for the facility.

Port Industrial Pad:

West Nome Tank Farm (Property Conveyance):

The City continues to have little success in working with the USAF's Real Estate unit, even with a new project coordinator being assigned to the project. As the USAF was trying to obtain information from ADEC during our last teleconference, the City will contact ADEC staff on land use controls and long-term access agreements, along with the environmental protocols and their effect on land use. NJUS and the City continue to collaborate on a development plan for the site, with CRW Engineering in an effort to be further prepared for the transfer.

Port Rd. Improvements (ADOT Project cost-shared with City/Port):

City/NUS staff and the City Engineer have been coordinating with ADOT to resolve some pending ROW issues concerning areas along the project that the state needs for construction. ADOT anticipates soliciting the project solicitation period to be late this year, with construction in summer 2022.

Italics reflects no change in project information from previous report.

Additional details available upon request.

MINUTES NOME PORT COMISSION REGULAR MEETING May 20th, 2021

The Regular Meeting of the Nome Port Commission was called to order at 6:39 pm by Acting Chairman Henderson at the Public Safety Building located on the Greg Kruschek Ave.

ROLL CALL

Members Present: Smithhisler; Henderson; Rowe; Sheffield; McLarty

Absent: Lean; West

Also Present: Joy Baker, Port Director (zoom)

In the audience: Julia Lerner, Ken Morton

APPROVAL OF AGENDA

Acting Chairman Henderson asked for a motion to approve the agenda:

Motion to approve made by Sheffield, seconded by McLarty.

At the Roll Call:

Ayes: Henderson; Rowe; Sheffield; McLarty; Smithhisler

Nays: Abstain:

The motion CARRIED.

APPROVAL OF MINUTES

April 15th, 2021 Regular Meeting Motion made by McLarty, seconded by Sheffield to approve minutes

At the Roll Call

Ayes: Henderson; Rowe; Sheffield; McLarty; Smithhisler

Nays: Abstain:

The motion **CARRIED.**

CITIZENS' COMMENTS none

COMMUNICATIONS

- 21-04-27 Harbor Launch Ramp Repair Project Construction Schedule (Draft)
- 21-05-10 Harbor Launch Ramp Repair Project Closure Nugget Advertisement
- 21-05-11 Cruise Line Agencies of Alaska NG ORION Cruise Passenger Policy

Discussion:

- HM Stotts provided an overview of the Launch Ramp construction schedule and noted the project will be started sometime after the 10th. It was noted that advertisements on the ramp closure are being published in the Nugget and posted at the facility and at local stores.
- McLarty asked if port staff were making notifications by phone of the closure as well; HM Stotts replied that yes, that all users were contacted and advised at the beginning of the season.

- Henderson wanted to confirm that once the construction started, all launches and other local use would have to completely stop at that location. HM Stotts confirmed that was the case but that we have an alternate haul out location identified at the East Gravel Ramp.
- HM Stotts noted that CLAA, our cruise line agent, stated that if cruises were to take place this year, all crew
 and passengers will be required to be fully vaccinated per on-board policy. At this time 3-5 cruises are still
 looking to call on Nome and most will be a full turn of passengers in Nome.
- HM Stotts provided a brief overview of the 2021 COVID Criteria that was sent to all commercial carriers stating what Nome's current COVID policies and travel procedures are and where to find more information.
- Henderson asked about the recent governors bill to salvage the 2021 cruise season and if that would make any
 difference for us here in Nome. HM Stotts commented that he believes that we will not see any additional
 cruises as this more affects the smaller micro-cruises in the southeast.

COMMISSIONER'S UPDATES none

HARBORMASTER'S REPORT

HM Stotts provided an update on recent activities and prep work at the port;

- Provided overview on staffing at the port office this season regarding the return of Chris Schuneman and Joelene Kacena.
- Working with new port users on basic facility services and set up with storage areas.
- Providing quotes for port services and issuing docking permits.
- Working on collections from last season with decent success.
- On the 12th we had a tabletop exercise with NVFD and NVAD simulating a passenger vessel having an incident in the outer harbor and then sinking in place and spilling 50,000 gal of diesel and a large amount of toxic substance also released into the environment. HM Stotts noted that it was a good exercise and we are looking to hold a live exercise training event on the water at some point this summer as well.
- Improving the surfacing on all port properties, focusing on the City Dock as AML is prepping to stage freight at the Causeway for their first barge. Also noted we are looking to add more armor stone near the City Dock to help prevent future washouts.
- Noted SEAKERS INC is conducting fuel header maintenance and is currently rebuilding one of the valves.
- Planning to improve the east gravel ramp surfacing and have the buried utilities power line located. McLarty
 noted that there are a few large rocks on the east side of the harbor near the ramp that should be removed
 before large vessels use it.

Discussion:

- Smithhisler asked about the TBS pad settlement and if we had any work planned this summer. HM Stotts
 commented that PWR's current plan was to fill all low spots as material came available. Smithhisler commented
 that the city had just signed a material sale agreement with Bering Straits ad they had good material for this
 type of work. HM Stotts commented that we were hoping to get some of that for this project.
- Rowe asked about Andrew Lee's barge down west beach and if I had heard any new news on if that will be relaunched. HM Stotts commented that he has not heard any news but understands that the bottom of the barge needs to be replaced due to damages.

PORT DIRECTOR'S REPORT

PD Baker provided a brief update on her provided report, stating;

- We have the go ahead from the City and Corps attorneys to finally execute the design agreement for the port expansion. Once copies are distributed, the design team will be selected and a schedule established. The city has an RFP out for design services to design the local service facilities that the city is responsible for. PD Baker commented that we expect the proposals in on the 28th of May, we will then be evaluating those proposals based on qualifications to determine who will attend the charrette.
- We are still working with the Corps on the study to widen and deepen the Inner Harbor.
- Port Rd Improvements; we expect the advertising for the Port Rd construction to go out in July/Aug.

Discussion:

- Sheffield asked about next steps in the process with expansion. PD Baker stated that one the clock starts on the design (PED) phase, there is basically a 2-year window to complete this phase, and produce a full design of the General Navigation Features (GNF) for the federal components of breakwaters/dredging, as well as the Local Service Facilities (LSF) docks/roads/utilities/bridge/dolphins, within a construction solicitation package.
- Sheffield asked what the objective of the charrette is; PD Baker stated, it is to get capture public, agency and sponsor input on the project plans, and initiate discussion between design teams to inform the details for interfacing with the Corps and each other on the selected design.
- Sheffield asked if that means this project is a "for sure thing". PD Baker stated we have an enormous amount of support at the state and federal level, and the project has received congressional authorization through the FY21 Consolidated Appropriations Act, but has not yet been funded for construction.
- Rowe asked what the timeframe on the Port Rd construction; PD Baker indicated construction is expected in 2022, along with improvements to Seppala Drive.

OLD BUSINESS none

NEW BUSINESS

Nome Port Road Reconstruction MOA:

PD Baker commented that it's basically a maintenance agreement between the state and city; talking about the work that each will cover for the project and after, noting ownership and maintenance obligations after completion.

• NJUS Tank Farm Site Prelim Drawings – Request for Comments

Ken Morton provided an overview of the newly proposed site for the NJUS tank farm layout, stating;

- CRW has been given the go ahead to look into technical, environmental, and grading options for placement of fuel tanks on the north end of the USAF property.
- Initial placement of the proposed tank locations may be a little too far to the west, so some additional geotech work will be needed to evaluate if the subsurface materials are similar across the area.
- Dynamic compaction has a greater likelihood of pushing any contaminants out of this area and onto
 surrounding lands due to greater forces when compacting. Therefore, there has been discussion on driving a
 ring of piling to serve as a tank base, with bedrock down about -35 ft. This type of piling system would need
 to be strengthened laterally to safely deal with those types of forces. Dynamic compaction helps stiffen up
 that lateral load to prevent this.

Discussion:

- Smithhisler asked if the location might be inside the flood plain. Morton added that with the permeable cap already in place, new tanks would be higher than the power plant which is out of the flood plain.
- Henderson commented that if the shaded area on the map was contaminated land that is currently planned to be avoided, there looks to be room for NJUS tanks along the West edge, but not much room for anything else.
- McLarty asked for the updated status on the land conveyance. PD Baker stated that she spoke with the new
 site manager assigned to the project, who indicated she had just arrived in the real estate section and needed
 to review the project to get up to speed. Baker added, there is a transfer agreement in place, but DEC must
 buy off on the transfer as they have jurisdiction over the land use controls that must remain in effect through
 the conveyance. The City continues to wait for USAF and ADEC to complete their coordination
- Henderson asked Ken Morton on the new proposed pipeline route. Ken stated it would run straight down the road from the west to the new location.

CITIZENS' COMMENTS

None

COMMISSIONER'S COMMENTS

Smithhisler had no comment.

Sheffield had no comment.

Rowe commented that Bering Air now requires either a test or a vaccination to fly with them. Rowe stated that Bering Air may have about 600ft of extra fencing left over from the construction of their new hangar later in September if there is a need from the City.

McLarty commented that he appreciated Ken's update on the tank farm status. Also stated the importance of the East side dirt ramp and having fencing would be nice to have for secure storage on that side of the harbor.

Henderson commented there is a lot of working going on at the NJUS and Bonanza tank farm sites this summer and cautions all users in the area to keep a look out. Also stated he is excited for the ORION cruise ship and is hopeful they stay on the schedule. Lastly, he commented the Nome Chamber of Commerce is drafting a letter of support for the deep draft port project.

ADJOURNMENT

Motion was made by McLarty for adjournment 6:42 pm.

APPROVED and SIGNED this 19th day of August 2021.

Jim West Jr.

Jim West, Chairman

ATTEST:

Joy Baker, Port Director

JLBaker

Alaska Population Estimates by Alaska Native Village Statistical Area (ANVSA), 2010 and

Akhiok ANVSA 71 63 Akiachak ANVSA 627 683 Akiak ANVSA 346 462 Akutan ANVSA 1,003 1,585 Alakanuk ANVSA 677 756 Alatana ANVSA 32 15 Aleknagik ANVSA 219 211 Algaaciq ANVSA 424 497 Allakaket ANVSA 171 177 Ambler ANVSA 258 274 Anaktuvuk Pass ANVSA 324 425 Andreafsky ANVSA 33 102 Angoon ANVSA 459 357 Aniak ANVSA 501 510 Annette Island Reserve 1,460 1,562 Anvik ANVSA 85 70 Arteit Village ANVSA 152 151 Atka ANVSA 215 151 Attamutluak ANVSA 277 386 Atqasuk ANVSA 277 386 Atqasuk ANVSA 219 276 Barrow ANVSA 6 0 <t< th=""><th>ANVSA Name</th><th>Census Total April 2010</th><th>Census Total April 2020</th></t<>	ANVSA Name	Census Total April 2010	Census Total April 2020
Akiachak ANVSA 627 683 Akiak ANVSA 346 462 Akutan ANVSA 1,003 1,585 Alakaanuk ANVSA 677 756 Alatna ANVSA 32 15 Aleknagik ANVSA 219 211 Algaaciq ANVSA 424 497 Allakaket ANVSA 171 177 Ambler ANVSA 258 274 Anaktuvuk Pass ANVSA 324 425 Andreafsky ANVSA 83 102 Angoon ANVSA 459 357 Aniak ANVSA 501 510 Annette Island Reserve 1,460 1,562 Anvik ANVSA 85 70 Arteic Village ANVSA 152 151 Atka ANVSA 61 53 Attaasuk ANVSA 277 386 Attasuk ANVSA 277 386 Attasuk ANVSA 277 386 Attasuk ANVSA 61 53 Berrow ANVSA 84 48	Akhink ANVSA	71	63
Akiak ANVSA 346 462 Akutan ANVSA 1,003 1,585 Alakanuk ANVSA 677 756 Alatna ANVSA 32 15 Aleknagik ANVSA 219 211 Algaaciq ANVSA 424 497 Allakaket ANVSA 171 177 Ambler ANVSA 258 274 Anaktuvuk Pass ANVSA 324 425 Andreafsky ANVSA 33 102 Angoon ANVSA 459 357 Aniak ANVSA 501 510 Annette Island Reserve 1,460 1,562 Anvik ANVSA 85 70 Arctic Village ANVSA 152 151 Atka ANVSA 61 53 Atmautluak ANVSA 277 386 Atgasuk ANVSA 277 386 Atgasuk ANVSA 4212 4,927 Beaver ANVSA 84 48 Belkofski ANVSA 6,080 6,325 Bill Moore's ANVSA 33 35 <td></td> <td></td> <td></td>			
Akutan ANVSA 1,003 1,585 Alakanuk ANVSA 677 756 Alatna ANVSA 32 15 Aleknagik ANVSA 219 211 Algaaciq ANVSA 424 497 Allakaket ANVSA 1771 177 Ambler ANVSA 258 274 Anaktuvuk Pass ANVSA 324 425 Andreafsky ANVSA 83 102 Angoon ANVSA 459 357 Aniak ANVSA 501 510 Annette Island Reserve 1,460 1,562 Anvik ANVSA 85 70 Arctic Village ANVSA 152 151 Atka ANVSA 61 53 Atmautluak ANVSA 277 386 Atqasuk ANVSA 277 386 Atqasuk ANVSA 212 4,927 Beaver ANVSA 4212 4,927 Beaver ANVSA 6,080 6,325 Bill Moore's ANVSA 6,080 6,325 Bill Moore's ANVSA 388			462
Alakanuk ANVSA 677 756 Alatna ANVSA 32 15 Aleknagik ANVSA 219 211 Algaaciq ANVSA 424 497 Allakaket ANVSA 171 177 Ambier ANVSA 258 274 Anaktuvuk Pass ANVSA 324 425 Andreafsky ANVSA 83 102 Angoon ANVSA 459 357 Aniak ANVSA 501 510 Annette Island Reserve 1,460 1,562 Anvik ANVSA 85 70 Arctic Village ANVSA 152 151 Atka ANVSA 61 53 Atmautluak ANVSA 277 386 Atqasuk ANVSA 277 386 Atqasuk ANVSA 233 276 Barrow ANVSA 4212 4,927 Beaver ANVSA 60 0 Belkofski ANVSA 0 0 Belkofski ANVSA 33 35 Brevig Mission ANVSA 388 428 <			
Alatna ANVSA 32 15 Aleknagik ANVSA 219 211 Algaaciq ANVSA 424 497 Allakaket ANVSA 171 177 Ambler ANVSA 258 274 Anaktuvuk Pass ANVSA 324 425 Andreafsky ANVSA 83 102 Angoon ANVSA 459 357 Aniak ANVSA 501 510 Annette Island Reserve 1,460 1,562 Anvik ANVSA 85 70 Arctic Village ANVSA 152 151 Atka ANVSA 61 53 Atmautluak ANVSA 277 386 Atqasuk ANVSA 233 276 Barrow ANVSA 4,212 4,927 Beaver ANVSA 84 48 Belkofski ANVSA 0 2 Bethel ANVSA 6,080 6,325 Bill Moore's ANVSA 33 35 Brevig Mission ANVSA 388 428 Buckland ANVSA 416 550 <td></td> <td></td> <td>•</td>			•
Aleknagik ANVSA 219 211 Algaaciq ANVSA 424 497 Allakaket ANVSA 1771 177 Ambler ANVSA 258 274 Anaktuvuk Pass ANVSA 324 425 Andereafsky ANVSA 83 102 Angoon ANVSA 459 357 Aniak ANVSA 501 510 Annette Island Reserve 1,460 1,562 Anvik ANVSA 85 70 Arctic Village ANVSA 61 53 Atka ANVSA 61 53 Atmautluak ANVSA 277 386 Atqasuk ANVSA 233 276 Barrow ANVSA 4,212 4,927 Beaver ANVSA 84 48 Belkofski ANVSA 0 2 Bethel ANVSA 6,080 6,325 Bill Moore's ANVSA 33 35 Brevig Mission ANVSA 388 428 Buckland ANVSA 416 550 Cantwell ANVSA 99 56<			15
Algaaciq ANVSA 424 497 Allakaket ANVSA 171 177 Ambler ANVSA 258 274 Anaktuvuk Pass ANVSA 324 425 Andereafsky ANVSA 83 102 Angoon ANVSA 459 357 Aniak ANVSA 501 510 Annette Island Reserve 1,460 1,562 Anvik ANVSA 85 70 Arctic Village ANVSA 152 151 Atka ANVSA 61 53 Atmautluak ANVSA 277 386 Atqasuk ANVSA 233 276 Barrow ANVSA 233 276 Barrow ANVSA 84 48 Belkofski ANVSA 0 2 Beathel ANVSA 6,080 6,325 Bill Moore's ANVSA 33 35 Brevig Mission ANVSA 388 428 Buckland ANVSA 416 550 Cantwell ANVSA 69 56 Chefornak ANVSA 99 56		219	211
Allakaket ANVSA 171 177 Ambler ANVSA 258 274 Anaktuvuk Pass ANVSA 324 425 Andreafsky ANVSA 83 102 Angoon ANVSA 459 357 Aniak ANVSA 501 510 Anniek ANVSA 85 70 Anvik ANVSA 85 70 Arctic Village ANVSA 152 151 Atka ANVSA 61 53 Atka ANVSA 277 386 Atqasuk ANVSA 233 276 Barrow ANVSA 4,212 4,927 Beaver ANVSA 84 48 Belkofski ANVSA 0 2 Bethel ANVSA 6,080 6,325 Bill Moore's ANVSA 0 0 Bill Moore's ANVSA 33 35 Brevig Mission ANVSA 388 428 Buckland ANVSA 416 550 Cantwell ANVSA 69 56 Chefornak ANVSA 69 56	•	424	497
Ambler ANVSA 258 274 Anaktuvuk Pass ANVSA 324 425 Andreafsky ANVSA 83 102 Angoon ANVSA 459 357 Aniak ANVSA 501 510 Annette Island Reserve 1,460 1,562 Anvik ANVSA 85 70 Arctic Village ANVSA 152 151 Atka ANVSA 61 53 Atmautluak ANVSA 277 386 Atqasuk ANVSA 233 276 Barrow ANVSA 233 276 Barrow ANVSA 84 48 Belkofski ANVSA 0 2 Bethel ANVSA 6,080 6,325 Bill Moore's ANVSA 33 35 Brevig Mission ANVSA 388 428 Buckland ANVSA 416 550 Cantwell ANVSA 219 197 Canyon Village ANVSA 69 56 Cherornak ANVSA 76 59 Chevak ANVSA 938 951 <td></td> <td>171</td> <td>177</td>		171	177
Anaktuvuk Pass ANVSA 324 425 Andreafsky ANVSA 83 102 Angoon ANVSA 459 357 Aniak ANVSA 501 510 Annette Island Reserve 1,460 1,562 Anvik ANVSA 85 70 Arctic Village ANVSA 152 151 Atka ANVSA 61 53 Atmautluak ANVSA 277 386 Atqasuk ANVSA 233 276 Barrow ANVSA 4,212 4,927 Beaver ANVSA 84 48 Belkofski ANVSA 0 2 Bethel ANVSA 6,080 6,325 Bill Moore's ANVSA 33 35 Brevig Mission ANVSA 388 428 Buckland ANVSA 416 550 Cantwell ANVSA 219 197 Cantwell ANVSA 69 56 Chefornak ANVSA 69 56 Cherorak ANVSA 76 59 Chevak ANVSA 93 951		258	274
Andreafsky ANVSA 83 102 Angoon ANVSA 459 357 Aniak ANVSA 501 510 Annette Island Reserve 1,460 1,562 Anvik ANVSA 85 70 Arctic Village ANVSA 152 151 Atka ANVSA 61 53 Atmautluak ANVSA 277 386 Atqasuk ANVSA 233 276 Barrow ANVSA 4,212 4,927 Beaver ANVSA 84 48 Belkofski ANVSA 0 2 Bethel ANVSA 6,080 6,325 Bill Moore's ANVSA 0 0 Birch Creek ANVSA 33 35 Brevig Mission ANVSA 388 428 Buckland ANVSA 416 550 Cantwell ANVSA 219 197 Canyon Village ANVSA 69 56 Chefornak ANVSA 418 506 Cherorak ANVSA 76 59 Chevak ANVSA 938 951 Chickaloon ANVSA 78 72 Chign		324	425
Angoon ANVSA 459 357 Aniak ANVSA 501 510 Annette Island Reserve 1,460 1,562 Anvik ANVSA 85 70 Arctic Village ANVSA 152 151 Atka ANVSA 61 53 Atmautluak ANVSA 277 386 Atqasuk ANVSA 233 276 Barrow ANVSA 4,212 4,927 Beaver ANVSA 84 48 Belkofski ANVSA 0 2 Bethel ANVSA 6,080 6,325 Bill Moore's ANVSA 0 0 Birch Creek ANVSA 33 35 Brevig Mission ANVSA 388 428 Buckland ANVSA 416 550 Cantwell ANVSA 219 197 Canyon Village ANVSA 69 56 Chefornak ANVSA 418 506 Cherorak ANVSA 76 59 Chevak ANVSA 938 951 Chickaloon ANVSA 78 72	,	83	102
Aniak ANVSA 501 510 Annette Island Reserve 1,460 1,562 Anvik ANVSA 85 70 Arctic Village ANVSA 152 151 Atka ANVSA 61 53 Atmautluak ANVSA 277 386 Atqasuk ANVSA 233 276 Barrow ANVSA 4,212 4,927 Beaver ANVSA 84 48 Belkofski ANVSA 0 2 Bethel ANVSA 6,080 6,325 Bill Moore's ANVSA 0 0 Birch Creek ANVSA 33 35 Brevig Mission ANVSA 388 428 Buckland ANVSA 416 550 Cantwell ANVSA 219 197 Cantwell ANVSA 69 56 Chefornak ANVSA 418 506 Cheer AnvSA 76 59 Chevak ANVSA 938 951 Chickaloon ANVSA 23,087 25,487 Chignik Lagoon ANVSA 78 72<	•	459	357
Anvik ANVSA 85 70 Arctic Village ANVSA 152 151 Atka ANVSA 61 53 Atmautluak ANVSA 277 386 Atqasuk ANVSA 233 276 Barrow ANVSA 4,212 4,927 Beaver ANVSA 84 48 Belkofski ANVSA 0 2 Bethel ANVSA 6,080 6,325 Bill Moore's ANVSA 0 0 Birch Creek ANVSA 33 35 Brevig Mission ANVSA 388 428 Buckland ANVSA 416 550 Cantwell ANVSA 219 197 Canyon Village ANVSA 0 0 Chefornak ANVSA 69 56 Chefornak ANVSA 418 506 Cherorak ANVSA 76 59 Chevak ANVSA 938 951 Chickaloon ANVSA 23,087 25,487 Chignik Lagoon ANVSA 78 72 Chignik Lake ANVSA 73 65 </td <td>_</td> <td>501</td> <td>510</td>	_	501	510
Arctic Village ANVSA 152 151 Atka ANVSA 61 53 Atmautluak ANVSA 277 386 Atqasuk ANVSA 233 276 Barrow ANVSA 233 276 Barrow ANVSA 4,212 4,927 Beaver ANVSA 84 48 Belkofski ANVSA 0 2 Bethel ANVSA 6,080 6,325 Bill Moore's ANVSA 0 0 0 Birch Creek ANVSA 33 35 Brevig Mission ANVSA 388 428 Buckland ANVSA 416 550 Cantwell ANVSA 219 197 Canyon Village ANVSA 69 56 Chefornak ANVSA 69 56 Chefornak ANVSA 418 506 Cheega ANVSA 76 59 Chevak ANVSA 938 951 Chickaloon ANVSA 938 951 Chickaloon ANVSA 938 951 Chignik Lagoon ANVSA 78 72 Chignik Lagoon ANVSA 79 99 Chilkot ANVSA 99 93 Chilkot ANVSA 99 93 Chilkot ANVSA 99 93 Chilkot ANVSA 99 93 Chilkot ANVSA 99 99	Annette Island Reserve	1,460	1,562
Arctic Village ANVSA 152 151 Atka ANVSA 61 53 Atmautluak ANVSA 277 386 Atqasuk ANVSA 233 276 Barrow ANVSA 4,212 4,927 Beaver ANVSA 84 48 Belkofski ANVSA 0 2 Bethel ANVSA 6,080 6,325 Bill Moore's ANVSA 0 0 Birch Creek ANVSA 33 35 Brevig Mission ANVSA 388 428 Buckland ANVSA 416 550 Cantwell ANVSA 219 197 Canyon Village ANVSA 0 0 Chefornak ANVSA 69 56 Chefornak ANVSA 418 506 Chenega ANVSA 76 59 Chickaloon ANVSA 938 951 Chickaloon ANVSA 23,087 25,487 Chignik Lagoon ANVSA 78 72 Chignik Lake ANVSA 73 65 Chilkat ANVSA 99 <td< td=""><td>Anvik ANVSA</td><td>85</td><td>70</td></td<>	Anvik ANVSA	85	70
Atka ANVSA 61 53 Atmautluak ANVSA 277 386 Atqasuk ANVSA 233 276 Barrow ANVSA 4,212 4,927 Beaver ANVSA 84 48 Belkofski ANVSA 0 2 Bethel ANVSA 6,080 6,325 Bill Moore's ANVSA 0 0 Birch Creek ANVSA 33 35 Brevig Mission ANVSA 388 428 Buckland ANVSA 416 550 Cantwell ANVSA 219 197 Canyon Village ANVSA 0 0 Chefornak ANVSA 69 56 Chefornak ANVSA 418 506 Cheeyak ANVSA 76 59 Chevak ANVSA 938 951 Chignik ANVSA 91 97 Chignik Lagoon ANVSA 78 72 Chignik Lake ANVSA 73 65 Chilkat ANVSA 99 93 Chilkot ANVSA 441 410		152	151
Atqasuk ANVSA 233 276 Barrow ANVSA 4,212 4,927 Beaver ANVSA 84 48 Belkofski ANVSA 0 2 Bethel ANVSA 6,080 6,325 Bill Moore's ANVSA 0 0 Birch Creek ANVSA 33 35 Brevig Mission ANVSA 388 428 Buckland ANVSA 416 550 Cantwell ANVSA 219 197 Canyon Village ANVSA 0 0 Chalkyitsik ANVSA 69 56 Chefornak ANVSA 418 506 Cherorak ANVSA 76 59 Chevak ANVSA 938 951 Chickaloon ANVSA 23,087 25,487 Chignik Lagoon ANVSA 78 72 Chignik Lake ANVSA 73 65 Chilkat ANVSA 99 93 Chilkot ANVSA 441 410	-	61	53
Barrow ANVSA 4,212 4,927 Beaver ANVSA 84 48 Belkofski ANVSA 0 2 Bethel ANVSA 6,080 6,325 Bill Moore's ANVSA 0 0 Birch Creek ANVSA 33 35 Brevig Mission ANVSA 388 428 Buckland ANVSA 416 550 Cantwell ANVSA 219 197 Canyon Village ANVSA 0 0 Chefornak ANVSA 69 56 Chefornak ANVSA 418 506 Chevak ANVSA 76 59 Chevak ANVSA 938 951 Chignik ANVSA 91 97 Chignik Lagoon ANVSA 78 72 Chignik Lake ANVSA 73 65 Chilkat ANVSA 99 93 Chilkot ANVSA 441 410	Atmautluak ANVSA	277	386
Barrow ANVSA 4,212 4,927 Beaver ANVSA 84 48 Belkofski ANVSA 0 2 Bethel ANVSA 6,080 6,325 Bill Moore's ANVSA 0 0 Birch Creek ANVSA 33 35 Brevig Mission ANVSA 388 428 Buckland ANVSA 416 550 Cantwell ANVSA 219 197 Canyon Village ANVSA 0 0 Chefornak ANVSA 69 56 Chefornak ANVSA 418 506 Chenega ANVSA 76 59 Chevak ANVSA 938 951 Chickaloon ANVSA 23,087 25,487 Chignik ANVSA 91 97 Chignik Lagoon ANVSA 78 72 Chignik Lake ANVSA 73 65 Chilkat ANVSA 99 93 Chilkoot ANVSA 441 410	Atgasuk ANVSA	233	276
Belkofski ANVSA 0 2 Bethel ANVSA 6,080 6,325 Bill Moore's ANVSA 0 0 Birch Creek ANVSA 33 35 Brevig Mission ANVSA 388 428 Buckland ANVSA 416 550 Cantwell ANVSA 219 197 Canyon Village ANVSA 0 0 Chalkyitsik ANVSA 69 56 Chefornak ANVSA 418 506 Chenega ANVSA 76 59 Chevak ANVSA 938 951 Chickaloon ANVSA 23,087 25,487 Chignik ANVSA 91 97 Chignik Lagoon ANVSA 78 72 Chignik Lake ANVSA 73 65 Chilkat ANVSA 99 93 Chilkoot ANVSA 441 410	•	4,212	4,927
Bethel ANVSA 6,080 6,325 Bill Moore's ANVSA 0 0 Birch Creek ANVSA 33 35 Brevig Mission ANVSA 388 428 Buckland ANVSA 416 550 Cantwell ANVSA 219 197 Canyon Village ANVSA 0 0 Chalkyitsik ANVSA 69 56 Chefornak ANVSA 418 506 Chenega ANVSA 76 59 Chevak ANVSA 938 951 Chickaloon ANVSA 93 951 Chignik ANVSA 91 97 Chignik Lagoon ANVSA 78 72 Chignik Lake ANVSA 73 65 Chilkat ANVSA 99 93 Chilkoot ANVSA 441 410	Beaver ANVSA	84	48
Bill Moore's ANVSA 0 0 Birch Creek ANVSA 33 35 Brevig Mission ANVSA 388 428 Buckland ANVSA 416 550 Cantwell ANVSA 219 197 Canyon Village ANVSA 0 0 Chalkyitsik ANVSA 69 56 Chefornak ANVSA 418 506 Chenega ANVSA 76 59 Chevak ANVSA 938 951 Chickaloon ANVSA 23,087 25,487 Chignik ANVSA 91 97 Chignik Lagoon ANVSA 78 72 Chignik Lake ANVSA 73 65 Chilkat ANVSA 99 93 Chilkoot ANVSA 441 410	Belkofski ANVSA	0	2
Birch Creek ANVSA 33 35 Brevig Mission ANVSA 388 428 Buckland ANVSA 416 550 Cantwell ANVSA 219 197 Canyon Village ANVSA 0 0 Chalkyitsik ANVSA 69 56 Chefornak ANVSA 418 506 Chenega ANVSA 76 59 Chevak ANVSA 938 951 Chickaloon ANVSA 23,087 25,487 Chignik ANVSA 91 97 Chignik Lagoon ANVSA 78 72 Chignik Lake ANVSA 73 65 Chilkat ANVSA 99 93 Chilkoot ANVSA 441 410	Bethel ANVSA	6,080	6,325
Brevig Mission ANVSA 388 428 Buckland ANVSA 416 550 Cantwell ANVSA 219 197 Canyon Village ANVSA 0 0 Chalkyitsik ANVSA 69 56 Chefornak ANVSA 418 506 Chenega ANVSA 76 59 Chevak ANVSA 938 951 Chickaloon ANVSA 23,087 25,487 Chignik ANVSA 91 97 Chignik Lagoon ANVSA 78 72 Chignik Lake ANVSA 73 65 Chilkat ANVSA 99 93 Chilkoot ANVSA 441 410	Bill Moore's ANVSA	0	0
Buckland ANVSA 416 550 Cantwell ANVSA 219 197 Canyon Village ANVSA 0 0 Chalkyitsik ANVSA 69 56 Chefornak ANVSA 418 506 Chenega ANVSA 76 59 Chevak ANVSA 938 951 Chickaloon ANVSA 23,087 25,487 Chignik ANVSA 91 97 Chignik Lagoon ANVSA 78 72 Chignik Lake ANVSA 73 65 Chilkat ANVSA 99 93 Chilkoot ANVSA 441 410	Birch Creek ANVSA	33	35
Cantwell ANVSA 219 197 Canyon Village ANVSA 0 0 Chalkyitsik ANVSA 69 56 Chefornak ANVSA 418 506 Chenega ANVSA 76 59 Chevak ANVSA 938 951 Chickaloon ANVSA 23,087 25,487 Chignik ANVSA 91 97 Chignik Lagoon ANVSA 78 72 Chignik Lake ANVSA 73 65 Chilkat ANVSA 99 93 Chilkoot ANVSA 441 410	Brevig Mission ANVSA	388	428
Cantwell ANVSA 219 197 Canyon Village ANVSA 0 0 Chalkyitsik ANVSA 69 56 Chefornak ANVSA 418 506 Chenega ANVSA 76 59 Chevak ANVSA 938 951 Chickaloon ANVSA 23,087 25,487 Chignik ANVSA 91 97 Chignik Lagoon ANVSA 78 72 Chignik Lake ANVSA 73 65 Chilkat ANVSA 99 93 Chilkoot ANVSA 441 410	Buckland ANVSA	416	550
Chalkyitsik ANVSA 69 56 Chefornak ANVSA 418 506 Chenega ANVSA 76 59 Chevak ANVSA 938 951 Chickaloon ANVSA 23,087 25,487 Chignik ANVSA 91 97 Chignik Lagoon ANVSA 78 72 Chignik Lake ANVSA 73 65 Chilkat ANVSA 99 93 Chilkoot ANVSA 441 410		219	197
Chefornak ANVSA 418 506 Chenega ANVSA 76 59 Chevak ANVSA 938 951 Chickaloon ANVSA 23,087 25,487 Chignik ANVSA 91 97 Chignik Lagoon ANVSA 78 72 Chignik Lake ANVSA 73 65 Chilkat ANVSA 99 93 Chilkoot ANVSA 441 410	Canyon Village ANVSA	0	0
Chenega ANVSA 76 59 Chevak ANVSA 938 951 Chickaloon ANVSA 23,087 25,487 Chignik ANVSA 91 97 Chignik Lagoon ANVSA 78 72 Chignik Lake ANVSA 73 65 Chilkat ANVSA 99 93 Chilkoot ANVSA 441 410	Chalkyitsik ANVSA	69	56
Chevak ANVSA 938 951 Chickaloon ANVSA 23,087 25,487 Chignik ANVSA 91 97 Chignik Lagoon ANVSA 78 72 Chignik Lake ANVSA 73 65 Chilkat ANVSA 99 93 Chilkoot ANVSA 441 410	Chefornak ANVSA	418	506
Chickaloon ANVSA 23,087 25,487 Chignik ANVSA 91 97 Chignik Lagoon ANVSA 78 72 Chignik Lake ANVSA 73 65 Chilkat ANVSA 99 93 Chilkoot ANVSA 441 410	Chenega ANVSA	76	59
Chignik ANVSA 91 97 Chignik Lagoon ANVSA 78 72 Chignik Lake ANVSA 73 65 Chilkat ANVSA 99 93 Chilkoot ANVSA 441 410	Chevak ANVSA	938	951
Chignik Lagoon ANVSA 78 72 Chignik Lake ANVSA 73 65 Chilkat ANVSA 99 93 Chilkoot ANVSA 441 410	Chickaloon ANVSA	23,087	25,487
Chignik Lagoon ANVSA 78 72 Chignik Lake ANVSA 73 65 Chilkat ANVSA 99 93 Chilkoot ANVSA 441 410	Chignik ANVSA	91	97
Chignik Lake ANVSA 73 65 Chilkat ANVSA 99 93 Chilkoot ANVSA 441 410	<u> </u>	78	72
Chilkat ANVSA9993Chilkoot ANVSA441410	•	73	65
	•	99	93
Chistochina ANVSA 78 50	Chilkoot ANVSA	441	410
	Chistochina ANVSA	78	50

Chitina ANVSA	96	78
Chuathbaluk ANVSA	118	104
Chulloonawick ANVSA	0	1
Circle ANVSA	104	91
Clarks Point ANVSA	62	67
Copper Center ANVSA	442	449
Council ANVSA	0	2
Craig ANVSA	1,478	1,251
Crooked Creek ANVSA	105	90
Deering ANVSA	122	182
Dillingham ANVSA	2,378	
Dot Lake ANVSA	62	2,350
Douglas ANVSA	5,474	23
Eagle ANVSA	·	5,542
Eek ANVSA	69	54
	296	404
Egegik ANVSA	109	39
Eklutna ANVSA	54	62
Ekuk ANVSA	2	2
Ekwok ANVSA	115	111
Elim ANVSA	330	366
Emmonak ANVSA	762	825
Evansville ANVSA	26	35
Eyak ANVSA	128	134
False Pass ANVSA	35	394
Fort Yukon ANVSA	583	428
Gakona ANVSA	122	107
Galena ANVSA	470	472
Gambell ANVSA	681	640
Georgetown ANVSA	2	1
Golovin ANVSA	156	175
Goodnews Bay ANVSA	243	258
Grayling ANVSA	194	210
Gulkana ANVSA	136	121
Hamilton ANVSA	0	2
Healy Lake ANVSA	13	24
Holy Cross ANVSA	178	176
Hoonah ANVSA	760	931
Hooper Bay ANVSA	1,093	1,375
Hughes ANVSA	78	86
Huslia ANVSA	275	304
Hydaburg ANVSA	376	
Igiugig ANVSA		380
Iliamna ANVSA	50 100	68
Inalik ANVSA	109	108
	115	83
Ivanof Bay ANVSA	7	1
Kake ANVSA	557	543
Kaktovik ANVSA	239	283

	040	242
Kalskag ANVSA	210	212 158
Kaltag ANVSA	190	27
Karluk ANVSA	37	30
Kasaan ANVSA	49	
Kasigluk ANVSA	569	623
Kenaitze ANVSA	32,902	34,637
Ketchikan ANVSA	12,742	13,225
Kiana ANVSA	363	449
King Cove ANVSA	938	757
King Salmon ANVSA	167	125
Kipnuk ANVSA	639	704
Kivalina ANVSA	374	444
Klawock ANVSA	591	528
Knik ANVSA	65,768	81,495
Kobuk ANVSA	151	191
Kodiak ANVSA	0	2
Kokhanok ANVSA	170	152
Kongiganak ANVSA	439	486
Kotlik ANVSA	577	655
Kotzebue ANVSA	3,201	3,102
Koyuk ANVSA	332	312
Koyukuk ANVSA	96	98
Kwethluk ANVSA	721	812
Kwigillingok ANVSA	321	380
Kwinhagak ANVSA	669	776
Lake Minchumina ANVSA	11	16
Larsen Bay ANVSA	87	34
Lesnoi ANVSA	0	0
Levelock ANVSA	69	69
Lime Village ANVSA	29	13
Lower Kalskag ANVSA	282	278
Manley Hot Springs ANVSA	89	169
Manokotak ANVSA	442	487
Marshall ANVSA	414	492
Mary's Igloo ANVSA	0	1
McGrath ANVSA	346	301
Mekoryuk ANVSA	191	206
Mentasta Lake ANVSA	92	108
Minto ANVSA	210	150
Mountain Village ANVSA	813	621
-	544	470
Naknek ANVSA	254	247
Nanwalek ANVSA	234	0
Napaimute ANVSA	-	358
Napakiak ANVSA	354 405	509
Napaskiak ANVSA	405 52	41
Nelson Lagoon ANVSA		358
Nenana ANVSA	378	300

New Koliganek ANVSA	209	183
New Stuyahok ANVSA	510	512
Newhalen ANVSA	190	168
Newtok ANVSA	354	308
Nightmute ANVSA	261	306
Nikolai ANVSA	94	89
Nikolski ANVSA	18	39
Ninilchik ANVSA	14,512	16,004
Noatak ANVSA	514	570
Nome ANVSA	3,681	3,794
Nondalton ANVSA	164	133
Noorvik ANVSA	668	694
Northway ANVSA	242	227
Nuiqsut ANVSA	402	512
Nulato ANVSA	264	239
Nunam Iqua ANVSA	187	217
Nunapitchuk ANVSA	496	594
Ohogamiut ANVSA	0	1
Old Harbor ANVSA	218	216
Oscarville ANVSA	70	70
Ouzinkie ANVSA	172	118
Paimiut ANVSA	0	2
Pedro Bay ANVSA	42	43
Perryville ANVSA	113	88
Petersburg ANVSA	2,347	2,360
Pilot Point ANVSA	68	70
Pilot Station ANVSA	568	615
Pitkas Point ANVSA	109	120
Platinum ANVSA	59	55
Point Hope ANVSA	674	830
Point Lay ANVSA	189	330
Port Alsworth ANVSA Port Graham ANVSA	159	186
	177	162
Port Heiden ANVSA Port Lions ANVSA	102	100
	194	170
Portage Creek ANVSA Rampart ANVSA	2	4
Red Devil ANVSA	24	57
Ruby ANVSA	23	22
Russian Mission ANVSA	166	139
Salamatof ANVSA	312	421
Sand Point ANVSA	980	1,078
Savoonga ANVSA	976 674	536
Saxman ANVSA	671	835
Scammon Bay ANVSA	411	384
Selawik ANVSA	474	600
Seldovia ANVSA	829	809
OBIGOVIA AINVOA	427	448

Ola a a a lasta AAN /O A	83	100
Shageluk ANVSA	251	212
Shaktoolik ANVSA	563	576
Shishmaref ANVSA		272
Shungnak ANVSA	262	
Sitka ANVSA	4,480	4,459
Skagway ANVSA	967	1,240
Sleetmute ANVSA	86	95
Solomon ANVSA	0	1
South Naknek ANVSA	79	67
St. George ANVSA	102	67
St. Michael ANVSA	401	456
St. Paul ANVSA	479	413
Stebbins ANVSA	556	634
Stevens Village ANVSA	78	37
Stony River ANVSA	54	57
Takotna ANVSA	52	56
Tanacross ANVSA	136	144
Tanana ANVSA	246	246
Tatitlek ANVSA	88	90
Tazlina ANVSA	319	263
Telida ANVSA	3	2
Teller ANVSA	229	249
Tetlin ANVSA	130	135
Togiak ANVSA	817	817
Toksook Bay ANVSA	563	658
Tuluksak ANVSA	373	444
Tuntutuliak ANVSA	382	469
Tununak ANVSA	327	411
Twin Hills ANVSA	74	103
Tyonek ANVSA	177	161
Ugashik ANVSA	12	4
Unalakleet ANVSA	688	806
Unalaska ANVSA	4,376	4,254
Uyak ANVSA	0	1
Venetie ANVSA	149	205
Wainwright ANVSA	556	628
Wales ANVSA	145	168
White Mountain ANVSA	190	185
Wrangell ANVSA	1,189	1,173
Yakutat ANVSA	662	657
I anulal AINVOA	002	557

Source: US Census Bureau and Alaska Department of Labor and Workforce Development, Research and Analysis

2020

Alaska Population by Race and Hispanic Origin, and Borough/Census Area, April 2020

				100000000000000000000000000000000000000	One Race Alone		Motion Housell on the		Tocal	Hispanic Orldin
Borough/Census Area FIPS	Area Name	Total	White	Alaska Native or American Indian	Black or African American	Asian OI	Other Pacific Islander	Some Other Race	More Races	(of any race)
000	Alaska	733,391	435,392	111,575	21,898	44,032	12,698	18,272	89,524	49,824
013	Aleutians East Borough	3,420	684	802	297	771	32	626	208	674
016	Aleutians West Census Area	6,232	1,667	728	259	1,513	539	452	374	999
020	Anchorage Municipality	291,247	164,446	23,661	14,576	27,646	10,001	10,115	40,802	26,438
050	Bethel Census Area	18,666	1,665	15,632	92	202	2 6	64	1,016	/07
090	Bristol Bay Borough	844	370	305	<u>,</u>	ני ני	, E	71.	143	45
063	Chugach Census Area	201,7	4,907	609	a co	17	10	92	282	28
000	Cupper Kiver Cerisus Area Denait Borough	1639	1.382	61	· =	13	10	60	139	32
020	Dillingham Census Area	4,857	799	3,453	52	48	6	27	496	146
060	Fairbanks North Star Borough	95,655	65,971	7,555	4,014	3,104	604	2,237	12,170	7,320
100	Haines Borough	2,080	1,589	214	2	14	2	17	242	29
105	Hoonah-Angoon Census Area	2,365	1,147	878	9	16	Ω	28	284	120
110	Juneau City and Borough	32,255	20,124	3,614	350	2,101	476	653	4,937	2,077
122	Kenai Peninsula Borough	58,799	46,382	4,228	386	808	182	824	5,986	2,328
130	Ketchikan Gateway Borough	13,948	6,430	2,334	103	1,129	56	224	1,702	920
150	Kodiak Island Borough	13,101	6,570	1,826	06	2,803	/۱۱	388	1,30/	1,024
158	Kusilvak Census Area	8,368	173	7,946	9 (57	0 -	0 0	167	H 24
164	Lake and Peninsula Borough	1,476	303	934	1 131	n or	- AUR	1717	12 299	5 244
170	Matanuska-Susitna Borough	180,701	83,035	0,844	121'1	141	9	99	841	186
180	Nome Census Area	10,046	1,422	97.50	163	541	321	118	626	548
CPL CPL	North Stope Borough	7 203	2,002	04, 0 6,469	25.	- 55	12	23	462	102
166	Nonnwest Arctic Borougn	20 00 E	2 470	247	49	123	12	61	436	164
190	Prince of Wales-Hyder Census Area	5.753	2.403	2.584	22	27	30	29	658	160
220	Site Oily and Borough	8 458	5.174	1,248	37	573	14	215	1,197	501
230	Skaoway Borough, Municipality of	1,240	1,070	. 32	10	38	0	6	90	41
240	Southeast Fairbanks Census Area	6.808	5,085	817	74	87	16	137	592	376
275	Wrangell City and Borough	2,127	1,352	380	0	25	2	30	338	76
282	Yakutat City and Borough	662	249	255	4	32	-	8	118	58
290	Yukon-Kayukuk Census Area	5,343	1,130	3,832	7	8	m	28	335	72
					One Race Alone or In Combination	mblnation				
				Alaska Native or	Black or		Native Hawallan or			
Borough/Census Area FIPS	Area Name	Total Responses"	White	American Indian	African American	Aslan	Other Pacific Islander	Some Other Race		
		070,000	F16 F2F	160 287	25.454	61 460	18 658	39.879		
000	Alaska	5,2,270	BRD BRD	102,201	328	200	54	661		
013	Aleutians East Dorougii	5.647	1,979	988	315	1,623	282	552		
000	Anchorage Minicipality	336,654	200,463	43,020	22,478	36,834	13,350	20,509		
050	Bethel Census Area	19,748	2,546	16,516	190	304	42	150		
090	Bristol Bay Borough	1,011	493	410	27	31	23	27		
063	Chugach Census Area	7,918	969'9	1,101	113	672	06	306		
990	Copper River Census Area	2,947	1,868	988	338	59	27	υςς υς ε		
068	Denali Borough	1,776	1,511	13/	0.7	30	01	CF CZ		
070	Dillingham Census Area	71 40 P C 20	022,1	13 527	6.087	5206	1 089	5.715		
100	Haines Borough	2.348	1.812	373	16	48	19	09		
105	Hoonah-Angoon Census Area	2,699	1,390	1,104	58	99	14	29		
110	Juneau Cily and Borough	37,924	24,572	6,795	798	3,332	739	1,688		
122	Kenai Peninsula Borough	65,184	52,135	7,858	856	1,578	454	2,303		
130	Ketchikan Galeway Borough	15,798	10,012	3,441	255	1,438	306	740		
150	Kodiak Island Borough	14,531	84,,	2,517	/61	5,034 A6	24	35.		
158	Kusilyak Census Area	1,991	428	1133	7.2	37	19	28		
120	Malanuska-Susitna Borough	120,340	94,737	14,052	2,475	3,463	1,201	4,412		
180	Nome Census Area	10,989	2,193	8,295	117	220	37	127		
185	North Slope Borough	12,087	3,858	6,372	251	276	455	375		
188	Northwest Arctic Barough	B,313	1,090	6,858	134	113	36	72		
195	Petersburg Borough	3,918	2,870	483	76	102	2.5	108		
198	Prince of wales-Hyder Census Area	784°0	6.259	2.062	115	799	29	452		
230	Skadway Borough, Municipality of	1,333	1,138	72	23	9	10	30		
240	Southeast Fairbanks Census Area	7,457	5,630	1,133	127	187	22	305		
275	Wrangell City and Borough	2,538	1,673	650	27	71	31	98		
282	Yakutat City and Borough	808	355	347	13	09	14	19		

90

23

20

4

4,126

1,388

• The number of responses will be higher than the population because multi-race individuals have multiple responses

Notes In the "One Race Alone" estimates, multi-race individuals are included in the "Two or More Races" categories

5,718

Yukon-Koyukuk Census Area

290

Sources U.S. Census Bureau

Alaska Population Estimates by Borough, Census Area, City, and Census Designated Place (CDP), 2010 and 2020

Borough/Census Area FIPS	Place FIPS	Area Name	Census Total April 2010	Census Total April 2020	Census Group Quarters* April 2010	Census Group Quarters* April 2020
000	00000	Alaska	710,231	733,391	26,352	30,291
013	00000	Aleutians East Borough	3,141	3,420	1,726	2,200
013	01090	Akutan city	1,027	1,589	937	1,476
013	16530	Cold Bay city	108	20	-	٣
013	24660	False Pass city	35	397	0	338
013	39410	King Cove city	938	757	438	330
013	52940	Nelson Lagoon CDP	52	4	0	0
013	67020	Sand Point city	926	578	350	47
013	66666	Balance	5	89	0	~
016	00000	Aleutians West Census Area	5,561	5,232	2,543	2,903
016	00065	Adak citv	326	171	217	57
016	04210	Atka city	61	53	0	0
016	04670	Attu Station CDP	21	0	21	0
016	20716	Eareckson Station CDP	178	232	178	232
016	54260	Nikolski CDP	18	39	0	0
016	65800	St. George city	102	29	4	0
016	66470	St. Paul city	479	413	24	37
016	80770	Unalaska city	4,376	4,254	2,099	2,577
016	66666	Balance	0	ဗ	0	0
020	00000	Anchorage Municipality	291,826	291,247	8,450	9,049
	03000	Anchorage municipality	291,826	291,247	8,450	9,049
050	00000	Bethel Census Area	17,013	18,666	338	455
050	09200	Akiachak CDP	627	229	0	0
050	00870	Akiak city	346	462	0	0
050	03550	Aniak city	501	202	0	38
050	04430	Atmautluak CDP	277	386	0	
050	06520	Bethel city	080'9	6,325	321	360
050	12680	Chefornak city	418	206	0	0
050	14330	Chuathbaluk city	118	104	0	0
050	17850	Crooked Creek CDP	105	06	0	0
050	21040	Eek city	296	404	0	0
050	29290	Goodnews Bay city	243	258	0	0
050	37975	Kasigluk CDP	569	623	0	0
050	39740	Kipnuk CDP	629	704	0	0
050	41610	Kongiganak CDP	439	486	0	L 0
050	42380	Kwethluk city	721	812	0	0

0	0	0	0	0	0	0	_	0	0	0	0	0	0	0	0	2	0		0	0	53	,	ω.	0	0	0	0		n -	0	4	0	"	_		~			_	_	_	_	_		
																					56	•	Ř	7	26	J	0	Ċ	782	10	134	0	136	0	69	ů.		J (0	0	0	0	0	0	0
2	0	0	0	0	0	0	0	0	0	0	0	0	0	0	0	0	0	0	0	0	15		16	16	0	0	0	200	691	0	18	0	149	0	16	α	<u>.</u>	O "	0	0	0	0	18	0	0
380	13	278	206	66	358	509	209	306	594	70	55	776	22	92	57	658	444	469	411	212	101	7	844	307	470	29	0	4,00	7,102	96	2,609	06	3,985	272	87	2 617		0 6	09	101	338	169	439	110	234
321	29	282	191	0	354	405	354	280	496	02	61	699	23	98	54	280	373	408	327	210	51	000	/66	374	544	62	0	8	1000	9/	2,239	88	3,976	220	85	2 955	· ·	n 8	SD .	126	328	218	483	119	355
Kwigillingok CDP	Lime Village CDP	Lower Kalskag city	Mekoryuk city	Mertarvik CDP	Napakiak city	Napaskiak city	Newtok CDP	Nightmute city	Nunapitchuk city	Oscarville CDP	Platinum city	Quinhagak city	Red Devil CDP	Sleetmute CDP	Stony River CDP	Toksook Bay city	Tuluksak CDP	Tuntutuliak CDP	Tununak CDP	Upper Kalskag city	Balance	de la companya de la	Distor bay borough	King Salmon CDP	Naknek CDP	South Naknek CDP	Balance	Chinash Cansus Area	Character Consus Area		Cordova city	Tatitlek CDP	Valdez city	Whittier city	Balance	Copper River Census Area	Chisana	Chicagnia CD		Chitina CDP	Copper Center CDP	Gakona CDP	Glennallen CDP	Gulkana CDP	Kenny Lake CDP
42490	44030	45460	47990	48590	52390	52720	53820	53930	26680	58330	61080	64600	64930	71090	73400	78240	78790	79120	79230	81320	66666		00000	39630	52060	72190	66666	00000	42020	0/871	17410	75380	82200	84510	66666	00000	13890	77000	0004	14110	17300	27420	28740	30500	38910
090	020	020	020	050	020	020	050	050	050	050	050	050	050	020	050	050	050	050	020	050	050	UBU	00 0	090	090	090	090	063	000	003	063	063	063	063	063	990	nes	990	000	990	990	990	990	990	990

																																									Iter
17 0	0	0 (0 ;	-	0	0	0	0	0	0	0	22	0	0	2	0	IJ	15	9/	0	0	99	0	0	2	2	0	5	0	~	3,985	34	80	425	389	144	2,879	~	0	Ξ	0
0 0	0	0	0	0	0	0	0	0	0	0	0	36	24	0	0	0	12	0	52	0	0	52	0	0	0	0	0	0	0	0	4,313	S.	ဇ	1,192	425	135	2,518	0	0	5	0
107 36	127	2	45	26	111	116	244	12	55	190	96	1,619	177	200	163	17	996	96	4,857	211	29	2,249	111	183	488	512	4	817	103	112	95,655	19,031	6,015	11,332	2,610	2,416	32,515	4,704	406	3,299	253
28	112	ស	59	40	114	147	297	30	78	191	06	1,826	246	219	185	33	1,021	122	4,847	219	62	2,329	115	209	442	510	2	817	74	89	97,581	19,482	5,791	12,964	2,647	2,422	31,535	4,853	417	3,557	299
McCarthy CDP Mendeltna CDP	Mentasta Lake CDP	Nabesna CDP	Nelchina CDP	Paxson CDP	Silver Springs CDP	Slana CDP	Tazlina CDP	Tolsona CDP	Tonsina CDP	Willow Creek CDP	Balance	Denali Borough	Anderson city	Cantwell CDP	Denali Park CDP	Ferry CDP	Healy CDP	Balance	Dillingham Census Area	Aleknagik city	Clark's Point city	Dillingham city	Ekwok city	Koliganek CDP	Manokotak city	New Stuyahok city	Portage Creek CDP	Togiak city	Twin Hills CDP	Balance	Fairbanks North Star Borough	Badger CDP	Chena Ridge CDP	College CDP	Eielson AFB CDP	Ester CDP	Fairbanks city	Farmers Loop CDP	Fox CDP	Goldstream CDP	Harding-Birch Lakes CDP
45790 48200	48540	51960	52915	59320	70320	70930	75480	78297	78350	85290	66666	00000	03220	10150	18805	25220	32150	66666	00000	01420	15430	18950	21810	41500	46890	53710	62285	77690	79780	66666	00000	02000	12920	16750	21370	23460	24230	24980	26870	29130	31765
990 066	990	990	990	990	990	990	990	990	990	990	990	890	068	890	068	890	068	990	020	070	020	020	070	070	070	070	070	070	070	020	060	060	060	060	060	060	060	060	060	060	060 F

																																										Ite
0	36	0	0	0	8	0	90	32		. 4	4	0	0	0	4	23				0	, ==		12	. 0	C	0	0657	100	/c6	1,969	17	23	12	0	0	80	38	5	0	0	0	0
4	10	0	0	41	2	0	0	0	0	0	0	0	0	0	0	0	0	0	, 0	, 0	0	0		0	0	0	788	100	100	1,722	0	0	0	0	_	0	ω	0	0	0	0	0
534	2,243	909	277	503	6,437	650	1,124	2.080	25	40	1,657	. 29	120	159	50	2.365	357	24	23	655	931	87	86	116	2	72	30 255	22,220	32,233	58,799	2,105	2,129	34	207	1,471	344	119	1,330	644	2,248	1,103	09
747	2,117	725	1,095	558	6,662	719	991	2,508	98	12	1,713	49	309	212	127	2,149	459	27	- 42	442	160	66	88	131	17	112	31 275	24.07	612,16	55,400	1,930	1,956	20	176	1,364	289	74	1,156	685	1,932	877	9/
Moose Creek CDP	North Pole city	Pleasant Valley CDP	Salcha CDP	South Van Horn CDP	Steele Creek CDP	Two Rivers CDP	Balance	Haines Borough	Covenant Life CDP	Excursion Inlet CDP	Haines CDP	Lutak CDP	Mosquito Lake CDP	Mud Bay CDP	Balance	Hoonah-Angoon Census Area	Angoon city	Elfin Cove CDP	Game Creek CDP	Gustavus city	Hoonah city	Klukwan CDP	Pelican city	Tenakee Springs city	Whitestone Logging Camp CDP	Balance	Impair City and Borough	denoted for other model	כמופמת כול מות סכו ספק	Kenai Peninsula Borough	Anchor Point CDP	Bear Creek CDP	Beluga CDP	Clam Gulch CDP	Cohoe CDP	Cooper Landing CDP	Crown Point CDP	Diamond Ridge CDP	Fox River CDP	Fritz Creek CDP	Funny River CDP	Halibut Cove CDP
50080	55910	61120	66550	72230	72985	79830	66666	00000	17670	23900	31050	45700	50800	51455	66666	00000	03440	22140	27700	30940	33360	40510	59650	76260	84200	66666	00000	36400		00000	03110	05585	06245	15320	16420	17190	17960	18925	26910	27090	27145	31270
060	060	060	060	060	060	060	060	100	100	100	100	100	100	100	100	105	105	105	105	105	105	105	105	105	105	105	110	110	2	122	122	122	122	122	122	122	122	122	122	122	122	122

																																											-	Itei	m
0 710	8/1	0	0	148	0	19	0	0	0	25	0	0	0	0	21	4	443	0	0	819	06	17	0		o G	8	343	339	0	0	4	504	0	0	0	0	164	306	0	12	0	0	o •	0	
0 7	I.	0	ဇ	97	0	99	2	0	0	11	0	0	0	0	0	18	398	0	0	602	72	19	0) C	0 77	747	246	193	0	40	13	336	0	0	0	0	144	131	0	39	0	0	0	0	
713	5,522	161	576	8,487	525	7,424	79	228	247	4,456	328	845	6	162	96	2,136	1,078	235	199	2,717	4.342	50.00	15	15.5	20-	355	13,948	8,192	0	384	5,372	13,101	63	ഗ	61	27	5,581	1,673	34	4,216	216	109	170	743	
593	5,003	192	472	7,850	549	7,112	80	219	254	4,493	318	883	က	177	78	2,022	086	255	165	2,693	4.163	5,617	. 2	2 7	- /-	cnc	13,477	8,050	4	411	5,012	13,592	7.1	37	47	37	6,130	1,301	87	4,324	218	161	194	719	
Happy Valley CDP	Homer city	Hope CDP	Kachemak city	Kalifornsky CDP	Kasilof CDP	Kenai city	Lowell Point CDP	Moose Pass CDP	Nanwalek CDP	Nikiski CDP	Nikolaevsk CDP	Ninilchik CDP	Point Possession CDP	Port Graham CDP	Primrose CDP	Ridgeway CDP	Salamatof CDP	Seldovia city	Seldovia Village CDP	Seward city	Soldotna city	Sterling CDP	Suprise CDP	Harried CD.	lydnek CDP	Balance	Ketchikan Gateway Borough	Ketchikan city	Loring CDP	Saxman city	Balance	Kodiak Island Borough	Akhiok city	Aleneva CDP	Chiniak CDP	Karluk CDP	Kodiak city	Kodiak Station CDP	Larsen Bay city	Mill Bay CDP	Old Harbor city	Ouzinkie city	Port Lions city	Womens Bay CDP	
31710	33140	33580	36540	37250	38090	38420	45295	50190	52210	54050	54085	54480	61825	63280	64240	65345	66510	68340	68370	68560	71640	73070	73950	7 2900	0886	66666	00000	38970	45020	67570	66666	00000	0000	01560	13860	37540	40950	41210	43040	49200	57340	58550	63610	85680	
122	122	122	122	122	122	122	122	122	122	122	122	122	122	122	122	122	122	122	122	122	122	133	122	777	77.	122	130	130	130	130	130	150	150	150	150	150	150	150	150	150	150	150	150	150	

																																											Γ	Item	E.
22		20	0	0	0	7	0		. 6	0	0	0	0	0	0	4	21	_	0	0	0	_	0	0	0	0	0	0	0	0	0	0	19	0	0	0	2,372	2	0	41	0		0		
22		0	0	0	0	0	0	0	0	0	0	0	0	က	0	9	37	0	0	0	37	0	0	0	0	0	0	0	0	0	0	0	0	0	0	0	1,370	0	0	ις.	0	0	0		
203		8,368	756	951	825	1,375	655	492	621	217	615	120	421	599	009	121	1,476	26	72	61	39	68	108	~	152	69	168	133	43	88	20	9	186	100	4	11	107,081	3,833	1,021	3,589	19	254	24		
266		7,459	229	938	762	1,093	222	414	813	187	568	109	312	507	474	28	1,631	91	78	73	109	50	109	7	170	69	190	164	42	113	89	9	159	102	12	19	88,995	3,350	855	3,246	34	272	29		
Balance		Kusilvak Census Area	Alakanuk city	Chevak city	Emmonak city	Hooper Bay city	Kotlik city	Marshall city	Mountain Village city	Nunam Iqua city	Pilot Station city	Pitkas Point CDP	Russian Mission city	St. Mary's city	Scammon Bay city	Balance	Lake and Peninsula Borough	Chignik city	Chignik Lagoon CDP	Chignik Lake CDP	Egegik city	Igiugig CDP	Iliamna CDP	Ivanof Bay CDP	Kokhanok CDP	Levelock CDP	Newhalen city	Nondalton city	Pedro Bay CDP	Perryville CDP	Pilot Point city	Pope-Vannoy Landing CDP	Port Alsworth CDP	Port Heiden city	Ugashik CDP	Balance	Matanuska-Susitna Borough	Big Lake CDP	Buffalo Soapstone CDP	Butte CDP	Chase CDP	Chickaloon CDP	Eureka Roadhouse CDP		
66666	1	00000	01200	13230	22910	33470	41720	47000	51180	56600	60750	09809	65700	66140	67680	66666	00000	13550	13670	13780	21150	34790	35120	35890	41280	43810	53270	55030	59540	60200	60640	62125	62620	63390	80100	66666	00000	07070	09657	09710	12350	13340	23720		
150		158	158	158	158	158	158	158	158	158	158	158	158	158	158	158	164	164	164	164	164	164	164	164	164	164	164	164	164	164	164	164	164	164	164	164	170	170	170	170	170	170	170		

!	17	24	23	0	12	29	0	0	18	16	49	343	0	1,474	0	111	0	0	0	0	17	0	152	5	28	245	-	0	0	-	0	0	229	0	0	0	0	0	0	-	0	13	0	•
	13	24	വ	0	2	11	က	0	50	0	32	423	0	126	0	52	0	0	482	0	21	0	96	11	10	219	0	0	0	0	0	0	191	24	0	0	0	0	0	0	0	0	0	4
	2,747	5,048	5,748	375	1,975	19,297	792	15	1,506	9,197	9,450	5,888	27	1,852	62	5,229	11	1,564	1,038	1,055	8,817	499	9,054	2,196	4,899	10,046	428	83	366	640	175	312	3,699	0	456	835	212	576	634	249	765	168	185	263
	1,946	3,338	4,205	234	1,912	14,912	744	48	1,479	7,570	7,595	5,937	4	540	37	5,032	18	1,260	1,447	806	7,655	481	7,831	2,102	3,974	9,492	388	115	330	681	156	332	3,598	24	401	671	251	563	556	229	688	145	190	174
	Farm Loop CDP	Fishhook CDP	Gateway CDP	Glacier View CDP	Houston city	Knik-Fairview CDP	Knik River CDP	Lake Louise CDP	Lazy Mountain CDP	Meadow Lakes CDP	North Lakes CDP	Palmer city	Petersville CDP	Point MacKenzie CDP	Skwentna CDP	South Lakes CDP	Susitna CDP	Susitna North CDP	Sutton-Alpine CDP	Talkeetna CDP	Tanaina CDP	Trapper Creek CDP	Wasilla city	Willow CDP	Balance	Nome Census Area	Brevig Mission city	Diomede city	Elim city	Gambell city	Golovin city	Koyuk city	Nome city	Port Clarence CDP	St. Michael city	Savoonga city	Shaktoolik city	Shishmaref city	Stebbins city	Teller city	Unalakleet city	Wales city	White Mountain city	Balance
	25000	25550	28200	28590	33800	40645	40670	42805	43260	47735	55745	58660	60460	61788	70870	72135	74340	74350	74525	74830	75077	78680	83080	85280	66666	00000	08740	19060	22250	27640	29180	41940	54920	63170	09899	67460	68890	69770	72960	75930	80660	82860	84070	66666
	170	170	170	170	170	170	170	170	170	170	170	170	170	170	170	170	170	170	170	170	170	170	170	170	170	180	180	180	180	180	180	180	180	180	180	180	180	180	180	180	180	180	180	180

																																											tem E.	
3,133	5	0	e	16	0	0	1,293	331	6	1,476	0,70	9	- c		8 8	1 4	- ω	179	0	0	, ic	0	0	#	187	0	0	179	80	37	5	19	0	0	0	0	0	0	က	- ∞	0	0		
2,652	0	0	2	9	0	0	2,174	34	20	416	382	300	.) O	0	0	47	0	0	308	0	0	26	43	0	0	43	0	50	0	13	0	0	0	0	0	0	0	0	0	0		
11,031	425	276	283	512	830	330	1,310	4,927	628	1,510	7 793	20.1	550	182	447	444	191	3,102	570	694	ū	808	272	253	3,398	7	21	3,043	333	5,753	127	1,036	25	65	380	48	543	30	720	1,454	142	12		
9,430	324	233	239	402	674	189	2,174	4,212	556	427	7 523	940	416	122	361	374	151	3,201	514	899	309	829	262	58	3,203	-	27	2,948	227	6.172	176	1,201	42	112	376	87	557	49	755	1,405	113	15		
North Slope Borough	Anaktuvuk Pass city	Atgasuk city	Kaktovik city	Nuiqsut city	Point Hope city	Point Lay CDP	Prudhoe Bay CDP	Utqiagvik city	Wainwright city	Balance	Northwest Arctic Borough	Ambler city	Buckland city	Deering city	Kiana city	Kivalina city	Kobuk city	Kotzebue city	Noatak CDP	Noorvik city	Red Dog Mine CDP	Selawik city	Shungnak city	Balance	Petersburg Borough	Hobart Bay CDP	Kupreanof city	Petersburg CDP	Balance	Prince of Wales-Hyder Census Area	Coffman Cove city	Craig city	Edna Bay city	Hollis CDP	Hydaburg city	Hyder CDP	Kake city	Kasaan city	Klawock city	Metlakatla CDP	Naukati Bay CDP	Point Baker CDP		
00000	02080	04500	36990	56320	61630	61700	64380	81920	82750	66666	00000	01970	00960	18510	39300	39960	40840	41830	54700	55140	64980	68230	70100	66666	00000	32550	42160	60310	66666	00000	16360	17740	20970	32810	34460	34570	36770	37650	40400	48870	52845	61190		
185	185	185	185	185	185	185	185	185	185	185	188	188	188	188	188	188	188	188	188	188	188	188	188	188	195	195	195	195	195	198	198	198	198	198	198	198	198	198	198	198	198	198		

									Item
000	0 4	374 374	35 0	612 0 4	32 10 0	00040	0 0 0 24 493	21 21 39 39 0	120
004	33	255 255	32 29 3	369 0 17	0 71 0	29 0 0 0	0 0 2 2 0 304	e e e e e e e e e e e e e e e e e e e	31 0 0 0
78 36 476	86 495	8,458 8,458	1,240 1,164 76	6,808 36 444	918 2,359 21 23	61 83 309 24	234 144 126 1,243 71	2,127 2,127 662 657 5	5,343 15 177 70 151
52 48 471	31 682	8,881 8,881	968 920 48	7,026 33 591	, 958 2,251 13 62	94 86 67 539 13	256 136 127 1,255 97 441	2,369 2,369 662 662 0	5,588 37 171 85 152
Port Alexander city Port Protection CDP Thorne Bay city	Whale Pass city Balance	Sitka City and Borough Sitka city and borough	Skagway Municipality Skagway CDP Balance	Southeast Fairbanks Census Area Alcan Border CDP Big Delta CDP	Cnicken CDP Delta Junction city Deltana CDP Dot Lake CDP Dot Lake Village CDP	Dry Creek CDP Eagle city Eagle Village CDP Fort Greely CDP Healy Lake CDP	Northway CDP Tanacross CDP Tetlin CDP Tok CDP Whitestone CDP Balance	Wrangell City and Borough Wrangell city and borough Yakutat City and Borough Yakutat CDP Balance	Yukon-Koyukuk Census Area Alatna CDP Allakaket city Anvik city Arctic Village CDP Beaver CDP
62510 63870 77140	84000 99999	00000	00000 70760 99999	00000 01390 06850	13450 18620 18675 19720 19750	20020 20380 20600 26100 32310	56220 75050 76590 77800 84120 99999	00000 86380 00000 86490	00000 01305 01860 03880 03990 05750
198 198 198	198 198	220 220	230 230 230	240 240 240	240 240 240 240 240	240 240 240 240 240	240 240 240 240 240 240	275 275 282 282 282	290 290 290 290 290

-	0	0	0	0	19	0	0	ω	0	34	0	0	0	0	2	0	0	4	0	0	-	0	0	0	0	0	0	0	0	15	0	0	29
0	0	0	0	0	0	0	0	2	0	0	0	0	0	0	0	0	0	4	0	0	0	0	0	0	0	0	0	0	0	5	0	0	20
23	35	99	56	91	34	12	0	428	18	472	210	176	85	304	158	98	30	16	301	169	150	358	88	239	22	139	100	37	56	246	205	2	419
12	33	96	69	104	10	15	0	583	43	470	194	178	77	275	190	96	13	13	346	88	210	378	94	264	24	166	83	78	52	246	166	14	378
Bettles city	Birch Creek CDP	Central CDP	Chalkyitsik CDP	Circle CDP	Coldfoot CDP	Evansville CDP	Flat CDP	Fort Yukon city	Four Mile Road CDP	Galena city	Grayling city	Holy Cross city	Hughes city	Huslia city	Kaltag city	Koyukuk city	Lake Minchumina CDP	Livengood CDP	McGrath city	Manley Hot Springs CDP	Minto CDP	Nenana city	Nikolai city	Nulato city	Rampart CDP	Ruby city	Shageluk city	Stevens Village CDP	Takotna CDP	Tanana city	Venetie CDP	Wiseman CDP	Balance
06630	07620	11690	11800	14880	16630	23790	25880	26760	26835	27530	30060	33030	33910	34350	37430	42050	42820	44580	46010	46780	49530	53050	54150	56350	64820	65590	68670	73290	74610	75160	82420	85610	66666
290	290	290	290	290	290	290	290	290	290	290	290	290	290	290	290	290	290	290	290	290	290	290	290	290	290	290	290	290	290	290	290	290	290

* Group quarters includes the population in shared living facilities such as barracks, dorms, prisons and certain nursing homes.

Source: US Census Bureau

Alaska Population Estimates by School District, 2010 and 2020

Alaska Gateway School District 2,341 2,234 Aleutian Region School District 604 498 Aleutians East Borough School District 3,141 3,420 Anchorage School District 291,826 291,247 Annette Island School District 1,460 1,562 Bering Strait School District 5,894 6,347 Bristol Bay Borough School District 997 844 Chatham School District 1,301 1,336 Chugach School District 469 508 Corpor River School District 2,829 2,489 Cordova City School District 2,239 2,609 Cordova City School District 1,201 1,036 Craig City School District 4,810 4,696 Dental Greely School District 4,810 4,696 Denali Borough School District 2,329 2,249 Fairbanks North Star Borough School District 4,781 4,696 Delta/Greely School District 4,70 4,72 Haines Borough School District 2,508 2,080 Fair	School District Name	Census Total April 2010	Census Total April 2020
Aleutian Region School District 604 498 Aleutians East Borough School District 3,141 3,420 Anchorage School District 291,826 291,247 Anchorage School District 1,460 1,562 Bering Strait School District 5,894 6,347 Bristol Bay Borough School District 997 844 Chatham School District 1,301 1,336 Chugach School District 469 508 Copper River School District 2,829 2,489 Cordova City School District 2,239 2,609 Craig City School District 1,201 1,036 Delta/Greely School District 4,810 4,696 Denali Borough School District 4,810 4,696 Denali Borough School District 2,329 2,249 Fairbanks North Star Borough School District 2,329 2,249 Fairbanks North Star Borough School District 2,508 2,080 Hoonah City School District 2,508 2,080 Hoonah City School District 3,76 380 <td< td=""><td></td><td>2.244</td><td>2 220</td></td<>		2.244	2 220
Aleutians East Borough School District 3,141 3,420 Anchorage School District 291,826 291,247 Annette Island School District 1,460 1,562 Bering Strait School District 5,894 6,347 Bristol Bay Borough School District 997 844 Chatham School District 1,301 1,336 Chugach School District 469 508 Copper River School District 2,829 2,489 Cordova City School District 2,239 2,609 Craig City School District 1,201 1,036 Delta/Greely School District 4,810 4,696 Denali Borough School District 1,826 1,619 Dillingham City School District 2,329 2,249 Fairbanks North Star Borough School District 97,581 95,655 Galena City School District 2,508 2,080 Hoonah City School District 2,508 2,080 Hoonah City School District 3,60 380 Iditarod Area School District 3,76 380 Iditarod	-	·	•
Anchorage School District 291,826 291,247 Annette Island School District 1,460 1,562 Bering Strait School District 5,894 6,347 Bristol Bay Borough School District 997 844 Chatham School District 1,301 1,336 Chugach School District 469 508 Copper River School District 2,829 2,489 Cordova City School District 2,239 2,609 Craig City School District 1,201 1,036 Detla/Greely School District 4,810 4,696 Denali Borough School District 1,826 1,619 Dillingham City School District 2,329 2,249 Fairbanks North Star Borough School District 97,581 95,655 Galena City School District 470 472 Haines Borough School District 760 931 Hydaburg City School District 760 931 Hydaburg City School District 31,275 32,255 Kake City School District 557 543 Kapsunamiut School Distri	•		
Annette Island School District 1,460 1,562 Bering Strait School District 5,894 6,347 Bristol Bay Borough School District 997 844 Chatham School District 1,301 1,336 Chugach School District 469 508 Copper River School District 2,829 2,489 Cordova City School District 2,829 2,489 Craig City School District 1,201 1,036 Delta/Greely School District 1,201 1,036 Delta/Greely School District 1,826 1,619 Dillingham City School District 2,329 2,249 Fairbanks North Star Borough School District 97,581 95,655 Galena City School District 470 472 Haines Borough School District 2,508 2,080 Hoonah City School District 376 380 Iditarod Area School District 376 380 Iditarod Area School District 31,275 32,255 Kake City School District 557 543 Kashunamiut School District 55,400 58,799 Ketchikan Gateway Borough School District 13,477 13,948 Klawock City School District 1,406 1,430 Lake And Peninsula School District 1,631 1,476 Lower Kuskokwim School District 1,631 1,476 Lower Kuskokwim School District 378 8,995 North Slope Borough School District 378 8,995 North Slope Borough School District 3,598 3,699		•	
Bering Strait School District 5,894 6,347 Bristol Bay Borough School District 997 844 Chatham School District 1,301 1,336 Chugach School District 469 508 Copper River School District 2,829 2,489 Cordova City School District 2,239 2,609 Craig City School District 4,810 4,696 Delta/Greely School District 4,810 4,696 Denali Borough School District 1,826 1,619 Dillingham City School District 2,329 2,249 Fairbanks North Star Borough School District 97,581 95,655 Galena City School District 470 472 Haines Borough School District 2,508 2,080 Hoonah City School District 376 380 Iditarod Area School District 31,275 32,255 Kake City School District 557 543 Kashunamiut School District 55,400 58,799 Ketchikan Gateway Borough School District 13,477 13,948 Klawock Ci	•		
Bristol Bay Borough School District 997 844 Chatham School District 1,301 1,336 Chugach School District 469 508 Copper River School District 2,829 2,489 Cordova City School District 2,239 2,609 Craig City School District 1,201 1,036 Delta/Greely School District 4,810 4,696 Denali Borough School District 1,826 1,619 Dillingham City School District 2,329 2,249 Fairbanks North Star Borough School District 97,581 95,655 Galena City School District 470 472 Haines Borough School District 760 931 Hydaburg City School District 376 380 Iditarod Area School District 31,275 32,255 Kake City School District 557 543 Kashunamiut School District 938 951 Kenai Peninsula Borough School District 55,400 58,799 Ketchikan Gateway Borough School District 13,592 13,101 Kuspuk		•	
Chatham School District 1,301 1,336 Chugach School District 469 508 Copper River School District 2,829 2,489 Cordova City School District 2,239 2,609 Craig City School District 1,201 1,036 Delta/Greely School District 4,810 4,696 Denali Borough School District 1,826 1,619 Dillingham City School District 2,329 2,249 Fairbanks North Star Borough School District 97,581 95,655 Galena City School District 470 472 Haines Borough School District 2,508 2,080 Hoonah City School District 376 380 Iditarod Area School District 376 380 Iditarod Area School District 31,275 32,255 Kake City School District 557 543 Kashunamiut School District 5540 58,799 Ketchikan Gateway Borough School District 13,477 13,948 Klawock City School District 13,592 13,101 Kuspuk School Dis	•		
Chugach School District 469 508 Copper River School District 2,829 2,489 Cordova City School District 1,201 1,036 Craig City School District 4,810 4,696 Delta/Greely School District 1,826 1,619 Dillingham City School District 2,329 2,249 Fairbanks North Star Borough School District 97,581 95,655 Galena City School District 470 472 Haines Borough School District 2,508 2,080 Hoonah City School District 760 931 Hydaburg City School District 376 380 Iditarod Area School District 376 380 Iditarod Area School District 31,275 32,255 Kake City School District 557 543 Kashunamiut School District 557 543 Kenai Peninsula Borough School District 55,400 58,799 Ketchikan Gateway Borough School District 13,477 13,948 Klawock City School District 755 720 Kodiak Island			
Copper River School District 2,829 2,489 Cordova City School District 2,239 2,609 Craig City School District 1,201 1,036 Delta/Greely School District 4,810 4,696 Denali Borough School District 1,826 1,619 Dillingham City School District 2,329 2,249 Fairbanks North Star Borough School District 97,581 95,655 Galena City School District 470 472 Haines Borough School District 2,508 2,080 Hoonah City School District 760 931 Hydaburg City School District 376 380 Iditarod Area School District 376 380 Iditarod Area School District 31,275 32,255 Kake City School District 557 543 Kashunamiut School District 557 543 Kashunamiut School District 55,400 58,799 Ketchikan Gateway Borough School District 13,477 13,948 Klawock City School District 755 720 Kodiak Island B		, and the second	
Cordova City School District 2,239 2,609 Craig City School District 1,201 1,036 Delta/Greely School District 4,810 4,696 Denali Borough School District 1,826 1,619 Dillingham City School District 2,329 2,249 Fairbanks North Star Borough School District 97,581 95,655 Galena City School District 470 472 Haines Borough School District 2,508 2,080 Hoonah City School District 760 931 Hydaburg City School District 376 380 Iditarod Area School District 31,275 32,255 Kake City School District 557 543 Kashunamiut School District 938 951 Kenai Peninsula Borough School District 55,400 58,799 Ketchikan Gateway Borough School District 13,477 13,948 Klawock City School District 755 720 Kodiak Island Borough School District 1,406 1,430 Lake And Peninsula School District 1,631 1,476 <t< td=""><td>-</td><td></td><td></td></t<>	-		
Craig City School District 1,201 1,036 Delta/Greely School District 4,810 4,696 Denali Borough School District 1,826 1,619 Dillingham City School District 2,329 2,249 Fairbanks North Star Borough School District 97,581 95,655 Galena City School District 470 472 Haines Borough School District 2,508 2,080 Hoonah City School District 760 931 Hydaburg City School District 376 380 Iditarod Area School District 31,275 32,255 Kake City School District 557 543 Kashunamiut School District 557 543 Kashunamiut School District 55,400 58,799 Ketchikan Gateway Borough School District 13,477 13,948 Klawock City School District 13,477 13,948 Klawock School District 13,592 13,101 Kuspuk School District 1,430 1,476 Lower Kuskokwim School District 1,631 1,476 Lower Yukon	• •	·	·
Delta/Greely School District 4,810 4,696 Denali Borough School District 1,826 1,619 Dillingham City School District 2,329 2,249 Fairbanks North Star Borough School District 97,581 95,655 Galena City School District 470 472 Haines Borough School District 2,508 2,080 Hoonah City School District 760 931 Hydaburg City School District 376 380 Iditarod Area School District 1,102 1,098 Juneau Borough School District 31,275 32,255 Kake City School District 557 543 Kashunamiut School District 938 951 Kenai Peninsula Borough School District 55,400 58,799 Ketchikan Gateway Borough School District 13,477 13,948 Klawock City School District 755 720 Kodiak Island Borough School District 13,592 13,101 Kuspuk School District 1,631 1,476 Lower Kuskokwim School District 1,631 1,476	Cordova City School District	·	
Denali Borough School District 1,826 1,619 Dillingham City School District 2,329 2,249 Fairbanks North Star Borough School District 97,581 95,655 Galena City School District 470 472 Haines Borough School District 2,508 2,080 Hoonah City School District 760 931 Hydaburg City School District 376 380 Iditarod Area School District 1,102 1,098 Juneau Borough School District 31,275 32,255 Kake City School District 557 543 Kashunamiut School District 557 543 Kashunamiut School District 55,400 58,799 Ketchikan Gateway Borough School District 13,477 13,948 Klawock City School District 755 720 Kodiak Island Borough School District 13,592 13,101 Kuspuk School District 1,631 1,476 Lower Kuskokwim School District 1,631 1,476 Lower Yukon School District 6,014 6,818 M		·	
Dillingham City School District 2,329 2,249 Fairbanks North Star Borough School District 97,581 95,655 Galena City School District 470 472 Haines Borough School District 2,508 2,080 Hoonah City School District 760 931 Hydaburg City School District 376 380 Iditarod Area School District 1,102 1,098 Juneau Borough School District 31,275 32,255 Kake City School District 557 543 Kashunamiut School District 938 951 Kenai Peninsula Borough School District 55,400 58,799 Ketchikan Gateway Borough School District 13,477 13,948 Klawock City School District 755 720 Kodiak Island Borough School District 13,592 13,101 Kuspuk School District 1,406 1,430 Lake And Peninsula School District 1,631 1,476 Lower Yukon School District 88,995 107,081 Matanuska-Susitna Borough School District 88,995 107,081	Delta/Greely School District		
Fairbanks North Star Borough School District 97,581 95,655 Galena City School District 470 472 Haines Borough School District 2,508 2,080 Hoonah City School District 760 931 Hydaburg City School District 376 380 Iditarod Area School District 1,102 1,098 Juneau Borough School District 31,275 32,255 Kake City School District 557 543 Kashunamiut School District 938 951 Kenai Peninsula Borough School District 55,400 58,799 Ketchikan Gateway Borough School District 13,477 13,948 Klawock City School District 755 720 Kodiak Island Borough School District 13,592 13,101 Kuspuk School District 1,406 1,430 Lake And Peninsula School District 1,631 1,476 Lower Kuskokwim School District 6,014 6,818 Matanuska-Susitna Borough School District 88,995 107,081 Nenana City School District 3,598 3,699	Denali Borough School District	•	
Galena City School District 470 472 Haines Borough School District 2,508 2,080 Hoonah City School District 760 931 Hydaburg City School District 376 380 Iditarod Area School District 1,102 1,098 Juneau Borough School District 31,275 32,255 Kake City School District 557 543 Kashunamiut School District 938 951 Kenai Peninsula Borough School District 55,400 58,799 Ketchikan Gateway Borough School District 13,477 13,948 Klawock City School District 755 720 Kodiak Island Borough School District 13,592 13,101 Kuspuk School District 1,406 1,430 Lake And Peninsula School District 1,631 1,476 Lower Kuskokwim School District 6,014 6,818 Matanuska-Susitna Borough School District 88,995 107,081 Nenana City School District 3,598 3,699 North Slope Borough School District 9,430 11,031 <td>Dillingham City School District</td> <td>·</td> <td>,</td>	Dillingham City School District	·	,
Haines Borough School District 2,508 2,080 Hoonah City School District 760 931 Hydaburg City School District 376 380 Iditarod Area School District 1,102 1,098 Juneau Borough School District 31,275 32,255 Kake City School District 557 543 Kashunamiut School District 938 951 Kenai Peninsula Borough School District 55,400 58,799 Ketchikan Gateway Borough School District 13,477 13,948 Klawock City School District 755 720 Kodiak Island Borough School District 13,592 13,101 Kuspuk School District 1,406 1,430 Lake And Peninsula School District 1,631 1,476 Lower Kuskokwim School District 14,217 15,622 Lower Yukon School District 6,014 6,818 Matanuska-Susitna Borough School District 88,995 107,081 Nenana City School District 3,598 3,699 North Slope Borough School District 9,430 11,031 <td>Fairbanks North Star Borough School District</td> <td></td> <td></td>	Fairbanks North Star Borough School District		
Hoonah City School District 760 931 Hydaburg City School District 376 380 Iditarod Area School District 1,102 1,098 Juneau Borough School District 31,275 32,255 Kake City School District 557 543 Kashunamiut School District 938 951 Kenai Peninsula Borough School District 55,400 58,799 Ketchikan Gateway Borough School District 13,477 13,948 Klawock City School District 755 720 Kodiak Island Borough School District 13,592 13,101 Kuspuk School District 1,406 1,430 Lake And Peninsula School District 1,631 1,476 Lower Kuskokwim School District 14,217 15,622 Lower Yukon School District 6,014 6,818 Matanuska-Susitna Borough School District 378 358 Nome School District 3,598 3,699 North Slope Borough School District 9,430 11,031	Galena City School District		
Hydaburg City School District 376 380 Iditarod Area School District 1,102 1,098 Juneau Borough School District 31,275 32,255 Kake City School District 557 543 Kashunamiut School District 938 951 Kenai Peninsula Borough School District 55,400 58,799 Ketchikan Gateway Borough School District 13,477 13,948 Klawock City School District 755 720 Kodiak Island Borough School District 13,592 13,101 Kuspuk School District 1,406 1,430 Lake And Peninsula School District 1,631 1,476 Lower Kuskokwim School District 14,217 15,622 Lower Yukon School District 6,014 6,818 Matanuska-Susitna Borough School District 378 358 Nome School District 3,598 3,699 North Slope Borough School District 9,430 11,031	Haines Borough School District		
Iditarod Area School District 1,102 1,098 Juneau Borough School District 31,275 32,255 Kake City School District 557 543 Kashunamiut School District 938 951 Kenai Peninsula Borough School District 55,400 58,799 Ketchikan Gateway Borough School District 13,477 13,948 Klawock City School District 755 720 Kodiak Island Borough School District 13,592 13,101 Kuspuk School District 1,406 1,430 Lake And Peninsula School District 1,631 1,476 Lower Kuskokwim School District 14,217 15,622 Lower Yukon School District 6,014 6,818 Matanuska-Susitna Borough School District 88,995 107,081 Nenana City School District 378 358 Nome School District 9,430 11,031 North Slope Borough School District 9,430 11,031	Hoonah City School District		
Juneau Borough School District 31,275 32,255 Kake City School District 557 543 Kashunamiut School District 938 951 Kenai Peninsula Borough School District 55,400 58,799 Ketchikan Gateway Borough School District 13,477 13,948 Klawock City School District 755 720 Kodiak Island Borough School District 13,592 13,101 Kuspuk School District 1,406 1,430 Lake And Peninsula School District 1,631 1,476 Lower Kuskokwim School District 14,217 15,622 Lower Yukon School District 6,014 6,818 Matanuska-Susitna Borough School District 88,995 107,081 Nenana City School District 378 358 Nome School District 3,598 3,699 North Slope Borough School District 9,430 11,031	Hydaburg City School District		
Kake City School District 557 543 Kashunamiut School District 938 951 Kenai Peninsula Borough School District 55,400 58,799 Ketchikan Gateway Borough School District 13,477 13,948 Klawock City School District 755 720 Kodiak Island Borough School District 13,592 13,101 Kuspuk School District 1,406 1,430 Lake And Peninsula School District 1,631 1,476 Lower Kuskokwim School District 14,217 15,622 Lower Yukon School District 6,014 6,818 Matanuska-Susitna Borough School District 88,995 107,081 Nenana City School District 378 358 Nome School District 3,598 3,699 North Slope Borough School District 9,430 11,031	Iditarod Area School District	1,102	·
Kashunamiut School District 938 951 Kenai Peninsula Borough School District 55,400 58,799 Ketchikan Gateway Borough School District 13,477 13,948 Klawock City School District 755 720 Kodiak Island Borough School District 13,592 13,101 Kuspuk School District 1,406 1,430 Lake And Peninsula School District 1,631 1,476 Lower Kuskokwim School District 14,217 15,622 Lower Yukon School District 6,014 6,818 Matanuska-Susitna Borough School District 88,995 107,081 Nenana City School District 378 358 Nome School District 3,598 3,699 North Slope Borough School District 9,430 11,031	Juneau Borough School District	31,275	·
Kenai Peninsula Borough School District 55,400 58,799 Ketchikan Gateway Borough School District 13,477 13,948 Klawock City School District 755 720 Kodiak Island Borough School District 13,592 13,101 Kuspuk School District 1,406 1,430 Lake And Peninsula School District 1,631 1,476 Lower Kuskokwim School District 14,217 15,622 Lower Yukon School District 6,014 6,818 Matanuska-Susitna Borough School District 88,995 107,081 Nenana City School District 378 358 Nome School District 3,598 3,699 North Slope Borough School District 9,430 11,031	Kake City School District	557	543
Ketchikan Gateway Borough School District 13,477 13,948 Klawock City School District 755 720 Kodiak Island Borough School District 13,592 13,101 Kuspuk School District 1,406 1,430 Lake And Peninsula School District 1,631 1,476 Lower Kuskokwim School District 14,217 15,622 Lower Yukon School District 6,014 6,818 Matanuska-Susitna Borough School District 88,995 107,081 Nenana City School District 378 358 Nome School District 3,598 3,699 North Slope Borough School District 9,430 11,031	Kashunamiut School District	938	951
Klawock City School District 755 720 Kodiak Island Borough School District 13,592 13,101 Kuspuk School District 1,406 1,430 Lake And Peninsula School District 1,631 1,476 Lower Kuskokwim School District 14,217 15,622 Lower Yukon School District 6,014 6,818 Matanuska-Susitna Borough School District 88,995 107,081 Nenana City School District 378 358 Nome School District 3,598 3,699 North Slope Borough School District 9,430 11,031	Kenai Peninsula Borough School District	55,400	58,799
Kodiak Island Borough School District 13,592 13,101 Kuspuk School District 1,406 1,430 Lake And Peninsula School District 1,631 1,476 Lower Kuskokwim School District 14,217 15,622 Lower Yukon School District 6,014 6,818 Matanuska-Susitna Borough School District 88,995 107,081 Nenana City School District 378 358 Nome School District 3,598 3,699 North Slope Borough School District 9,430 11,031	Ketchikan Gateway Borough School District	13,477	13,948
Kuspuk School District 1,406 1,430 Lake And Peninsula School District 1,631 1,476 Lower Kuskokwim School District 14,217 15,622 Lower Yukon School District 6,014 6,818 Matanuska-Susitna Borough School District 88,995 107,081 Nenana City School District 378 358 Nome School District 3,598 3,699 North Slope Borough School District 9,430 11,031	Klawock City School District	755	720
Lake And Peninsula School District 1,631 1,476 Lower Kuskokwim School District 14,217 15,622 Lower Yukon School District 6,014 6,818 Matanuska-Susitna Borough School District 88,995 107,081 Nenana City School District 378 358 Nome School District 3,598 3,699 North Slope Borough School District 9,430 11,031	Kodiak Island Borough School District	13,592	13,101
Lower Kuskokwim School District 14,217 15,622 Lower Yukon School District 6,014 6,818 Matanuska-Susitna Borough School District 88,995 107,081 Nenana City School District 378 358 Nome School District 3,598 3,699 North Slope Borough School District 9,430 11,031	Kuspuk School District	1,406	1,430
Lower Yukon School District6,0146,818Matanuska-Susitna Borough School District88,995107,081Nenana City School District378358Nome School District3,5983,699North Slope Borough School District9,43011,031	Lake And Peninsula School District	1,631	1,476
Matanuska-Susitna Borough School District88,995107,081Nenana City School District378358Nome School District3,5983,699North Slope Borough School District9,43011,031	Lower Kuskokwim School District	14,217	15,622
Nenana City School District378358Nome School District3,5983,699North Slope Borough School District9,43011,031	Lower Yukon School District	6,014	6,818
Nome School District 3,598 3,699 North Slope Borough School District 9,430 11,031	Matanuska-Susitna Borough School District	88,995	107,081
North Slope Borough School District 9,430 11,031	Nenana City School District	378	358
	Nome School District	3,598	3,699
	North Slope Borough School District	9,430	11,031
		7,523	7,793
Pelican City School District 88 98	_	88	98
Petersburg Borough School District 3,203 3,398		3,203	3,398
Pribilof School District 581 480	•	581	480
Sitka Borough School District 8,881 8,458		8,881	8,458

Skagway School District	968	1,240
Southeast Island School District	1,823	1,512
Southwest Region School District	2,518	2,608
St. Marys City School District	507	599
Tanana School District	246	246
Unalaska City School District	4,376	4,254
Valdez City School District	3,976	3,985
Wrangell City School District	2,369	2,127
Yakutat City School District	662	662
Yukon Flats School District	1,441	1,215
Yukon-Koyukuk School District	1,996	1,981
Yupiit School District	1,346	1,588

Source: U.S. Census Bureau