CITY OF MACKINAC ISLAND

AGENDA

REGULAR CITY COUNCIL MEETING

Wednesday, October 16, 2024 at 4:00 PM City Hall – Council Chambers, 7358 Market St., Mackinac Island, Michigan

- I. Call to Order
- II. Roll Call
- III. Pledge of Allegiance
- **IV.** Approval of Minutes
 - a. Minutes of the Regular City Council Meeting, held on October 2, 2024

V. Approval of the Treasurer's Report

a. Treasurer's Report - October 16, 2024

VI. Approval of Payments for:

- a. October 16, 2024 Payables
- b. October 17, 2024 Payroll Spreadsheet & Gusto Report

VII. Additions to / Adoption of Agenda

VIII. Committee Reports

IX. Correspondence

- a. Letter from James Murray regarding the draft Master Plan
- b. Email from Kevin Doyle regarding the use of Manor V property by O'Boyle & Co. for materials storage during the Forest Way duplex construction

X. Old Business

- <u>a.</u> Request for approval of two (2) trailer permits, submitted by Eric Bauer, for building material and snowmobile storage
- <u>b.</u> Request for approval for (3) vehicle permits, submitted by Belonga Excavating, to excavate a foundation for Andrew Doud at 1274 Mission St.
- <u>c.</u> Request for approval of (3) vehicle and (4) trailer permits, submitted by Action Service Construction, for the construction of workforce housing for the Harbour View Inn at 7596 7th Street
- <u>d.</u> Request for approval of three (3) quotes from Otis Elevator for Code Required Testing CAT 1 Hydro Package (Community Hall, Stuart House, Courthouse)

e. Winter Service Agreement Deviation

XI. New Business

- <u>a.</u> Request for approval for the Maintenance Dept. to purchase new Poly Wafer kit (power broom) for John Deere tractors / street cleaning
- b. Request for approval to authorize the distribution of the draft Master Plan for review in accordance with the Michigan Planning Enabling Act
- <u>c.</u> Request for approval of the Lot Split Application, submitted by James Murray on behalf of Mission Street, Mackinac Island, LLC & Mission Street Cottage, LLC
- <u>d.</u> Request for approval of an Off-Island business license application for RNC Paint Systems
- e. Request for approval of (2) vehicle permits, submitted by Mission Point, for (2) CAT telehandlers for new shingles on the west end of the hotel
- <u>f.</u> Request for approval of (1) vehicle & (2) trailer permits, submitted by Enterprise Vending, to remove arcade games from Mission Point
- <u>g.</u> Request for approval of a vehicle & trailer permit, submitted by Robert Benkendorf, to move household goods to their new house in Stonebrook North
- <u>h.</u> Request for approval of a vehicle and trailer permit for Belonga Plumbing & Heating to move a job trailer to Forest Way Townhomes for work on Phase III
- i. Request for approval of a Off-Island business license application for Northern Bear Inc. dba Stanley Steamer Northern Michigan
- j. Request for approval of a vehicle permit for Northern Bear Inc. dba Stanley Steamer Northern Michigan for carpet cleaning – 1366 Church Street, 7300 Main St., & 1493 Astor St.
- <u>k.</u> Request for approval of a trailer permit for Bob Hoffman to haul counter tops to his residence at 8704 Stonecliffe Dr. (Hoffman Haus)
- L. Request for approval of a preapproved vehicle permit, submitted by Belonga Excavating, for emergency sewer repairs at 7707 Mahoney Ave. (Callewaert)
- <u>m.</u> Request for approval of a Temp. Sidewalk Obstruction Permit for RNC Paint Systems
- n. Request for approval of a vehicle permit, submitted by RNC Paint Systems, for painting at Mission Church 6670 Main St.
- o. Request for approval of (7) trailer permits, submitted by Fabcon Precast, for the mobilization of precast concrete panel installation at the Wastewater Treatment project

- <u>p.</u> Request for approval of a vehicle permit, submitted by O'Boyle & Co, to haul trusses to the Forest Way Townhomes phase III project
- <u>q.</u> Request for approval of an Off-Island Business License application for Crosscut Concrete Cutting, Inc.
- <u>r.</u> Request for approval of (2) vehicle & (2) trailer permits, submitted by Cupps Masonry, for work at the Hoban Hill & School housing projects
- S. Request for approval for (3) vehicle & (1) trailer permit, submitted by Belonga Excavating, for work at school for new housing
- t. Request for approval of (2) vehicle permits, submitted by Chippewa Hotel, for Schwab Contracting to install a new roof at the Millennium, located at 6918 Main St.
- u. Request for approval to enter in to closed session to discuss a written attorney opinion regarding pending litigation

XII. Miscellaneous / General Council Discussion / Additional Agenda Items

XIII. Adjournment

CITY OF MACKINAC ISLAND

REGULAR CITY COUNCIL MEETING MINUTES

Wednesday, October 02, 2024 at 4:00 PM City Hall - Council Chambers, 7358 Market St., Mackinac Island, Michigan

I. Call to Order

Mayor Doud called the meeting to order at 4:00 pm

II. Roll Call

PRESENTAnneke MyersRichard ChambersAnneke MyersTom CorriganAlan SehoyanSteven MoskwaJason St. Onge

IV. Additions to / Adoption of Agenda

Motion made by Moskwa, Seconded by Sehoyan, to adopt the agenda as presented. Voting Yea: Chambers, Corrigan, Moskwa, Myers, Sehoyan, St. Onge

V. Approval of Minutes

- Minutes of the Regular City Council Meeting, held on September 18, 2024
 - Mayor Doud stated the minutes stood approved as presented.
- Minutes of the Special Joint Meeting of the Mackinac Island State Park Commission and Mackinac Island City Council, held on September 27, 2024
 - Mayor Doud stated the minutes stood approved as presented.
- Minutes of the Special City Council Meeting, held on September 27, 2024
 - Mayor Doud stated the minutes stood approved as presented.

VI. Approval of the Treasurer's Report

- The October 2, 2024 Treasurer's Report was presented.
 - Mayor Doud stated that the Treasurer's Report was placed on file as presented.

VII. Approval of Payments for:

- Hold the bill from Northern Power Electric for the scoreboard at Turtle Park \$730.50 until they can be contacted for further information.
- Community Hall freezers shipped out today.
- MIFD October 2024 bi-annual payroll included.

Motion made by Myers, Seconded by Corrigan, to pay the bills and payrolls and to hold the Northern Power Electric bill.

Voting Yea: Chambers, Corrigan, Moskwa, Myers, Sehoyan, St. Onge

VIII. Committee Reports

- The Great Lakes Alliance 2024 conference report was presented.

Motion made by Sehoyan, Seconded by Moskwa, to place the report on file.

Voting Yea: Chambers, Corrigan, Moskwa, Myers, Sehoyan, St. Onge

X. Old Business

- Trailer and vehicle permit, submitted by Mackinac Landscape and Garden, for work at the McCarty residence located in Trillium
 - o Dennis Dombroski noted that this is not mapped as a road, but rather a pedestrian easement
 - When Trillium was developed, City ordinance stated all roads needed to be hard paved, and this was not done as it is a pedestrian pathway - problem is it is being used as a road
 - Councilwoman Myers commented that it is the HOA's responsibility to guarantee the 10-foot easement this was part of the approved site plan when Trillium was developed.

- Councilman St. Onge noted that he agrees with Councilwoman Myers original shows a 10-foot easement and that needs to remain. Don't want this to be closed off to taxis, drays, emergency response vehicles
- Mr. McCarty commented that he does not want to shut off public access. Livery's & carriages are a danger to bikes and pedestrians on this pathway as it is not large enough for passing. Have talked to many neighbors, and they don't like Maple Trail being used as a transient road. Unmaintained trail horse manure, ruts, holes no one cleans it. Would simply like to move his landscaping to designate where his property ends and where the easement starts. Have also seen multiple vehicles using this as a pass-through road.
- Councilman St. Onge commented that the road should not be constricted to less than 10 feet - concern as a councilman and fire chief
- Liz Burt, HOA president met with Mr. McCarty and shared her concerns about emergency response vehicles not being able to get through. Also concerned about rocks being moved and people traversing at night and causing an accident
- Councilman Moskwa commented that he was sympathetic to the property owner's rights, but on a civic level, legally what can the City do since this is an HOA
- Attorney Evashevski inquired if this was a private road, if there were easements, and if it is open to the public at this point we need more information. Potential safety issue.
- Mr. McCarty commented that he does have landscape lighting along the pathway, and would put further ones where the new landscaping would be moved to.
- Mayor Doud commented that she would like to let Attorney Evashevski take a closer look at this, and would like to send the matter to the Streets Committee for further review

Motion made by Moskwa, Seconded by Corrigan, to table the issue for further information and to send to the Streets Committee.

Voting Yea: Chambers, Corrigan, Moskwa, Myers, Sehoyan, St. Onge

XI. New Business

- Presentation from Arnold Transit regarding Winter Service
 - Veronica Dobrowolski
 - Plenty of continued work to do on fleet of vessels
 - Shepler's will be extending their season for the month of November, but will run under the Mackinac Island Ferry Company (MIFC) Winter Service Agreement (WSA)
 - In everyone's best interest for Shepler's to continue as they are now their employees, vessels, and docks
 - Will be operating the Captain Shepler and the Wyandot will be operated, Shepler's dock St. Ignace and Mackinac Island 11/1/24 11/30/24
 - Schedule will be the same as what was approved for MIFC with the exception of the 4:00 departure becoming a 4:30 departure.
 - Tickets will be the same as what was approved in the MIFC WSA
 - Parking lots and rates
 - No valet options
 - Shepler's St. Ignace dock has 740 spots
 - Free day parking / \$20.00 overnight parking
 - o Lot behind the Driftwood, McGregor, & Railroad Dock lots are free
 - Shepler will be shuttling to all lots
 - Will continue with the MIFC text alerts / updates
 - Councilman Corrigan noted that the Sunday after Thanksgiving is December 1st would like a known schedule for that day - easiest would be for the November schedule to go through 12/1 rather than 11/30
 - Ms. Dobrowolski commented that she was ok with making that change
 - Councilman St. Onge inquired what the plan was if scum ice forms before November 30^{th?}
 - Ms. Dobrowolski responded that there is a back up vessel in place through Arnold Transit / MIFC – there will be no interruption to service if the Shepler fleet has to be pulled

Arnold Transit Cont.

- Chris Shepler noted the possible problem of accessing the Mackinaw City harbor where the Shepler's fleet is stored for the winter – so if ice begins to form, Shepler will need to pull their boats from both ports
- Huron Update
 - Had an environmental assessor out last Saturday waiting for those results
 - Some asbestos and possibly lead paint
 - Once results are received, the plan is to blast the entire boat will be blasted If the Coast Guard ok's, then repairs can continue
 - Coast Guard may allow the work to be done in phases as long as there is a plan the Coast Guard may give some concessions.
- Continuing work on the Ottawa reduction gears should be in this week, one motor almost in and the other should follow shortly, insulated wall to go up, looking at electric heat via a generator
 - Working on the Straits II as a backup insulated wall and new windows, addition of heat
- o Thanksgiving Day schedule
 - Councilman St. Onge noted that the 2:30 St. Ignace and 3:30 Mackinac Island departures could be changed to a 12:30 St. Ignace and 1:00 Mackinac Island departure – same as last year, lines up with holiday events happening that day
 - Ms. Dobrowolski & Mr. Shepler both agreed to that
- \circ For the November 8th November 27th schedule
 - Councilwoman Myers requested that if Shepler's is not hauling UPS, that they add an additional boat between the 8:00 am and 12:00 pm Island (7:30am & 11:30 am St. Ignace) departures
 - Ms. Dobrowolski agreed to run a 9:30 am Island departure through November 27th
- Ms. Dobrowolski informed the Council & public that, if they are utilizing the parking lot behind the Driftwood, there will be a 10-day grace period after December 1st to remove vehicles out of that lot
- Councilwoman Myers noted that both the Captain Shepler and the Wyandot have steps down in to lower level what is the plan for handicap guests & the transporting of patients
 - Mr. Shepler noted that the aft decks on these vessels are enclosed, but there is no heat
 - Councilman Moskwa inquired about Shepler utilizing some of their newer boats that had even level access to avoid this issue
 - Mr. Shepler noted that they have some maintenance issues on those boats that need to be addressed. They also do not have the electrical infrastructure on the newer boats to keep the motor blocks warm during November weather
- Councilwoman Myers suggested starting to look in to the transfer of Shepler's to Arnold Transit tickets for those who previously bought larger amounts of commuter tickets and such
 Secondary host available for morning commuter overflow.
- $\circ \quad \mbox{Secondary boat available for morning commuter overflow}$
 - Council members are concerned about the current morning commute capacity and how that will be handled going forward, especially with colder weather guests should not be expected to ride on the top level and be exposed to the weather
 - Ms. Dobrowolski noted that she has been researching and looking at numbers, and it is obvious that two (2) boats are needed for the 7:30 am departure. Plan is to always have another boat online to pick up overflow
- \circ Councilman Moskwa inquired about the freight boats Maverick & Senator
 - Ms. Dobrowolski is requesting to add these vessels to the Winter Service Agreement fleet - not advertising as passenger / scheduled boats, but would like to have them available if needed
- Councilman St. Onge inquired if Arnold holds the Winter Service Agreement (which begins service November 1st) but Shepler's assets are being used - who do we call when there is an issue?

Arnold Transit Cont.

- Ms. Dobrowolski responded that since the Winter Service Aontract is with Arnold Transit, to please contact them rather than Shepler's.
- The Winter Service Agreement was recently assigned to the Mackinac Island Transportation Authority (MITA) for management with cavate that the City Council approves any changes
 - All deviations from what was assigned to MITA should be put in writing and presented for approval at the October 16th City Council meeting
 - Councilwoman Myers requested that all schedule changes discussed today need to be included in the amendment / deviation
- Current capacity issue with the 7:30 am St. Ignace departure
 - City Council would like to see two (2) boats run for the 7:30 St. Ignace departure
 - Mr. Shepler noted that they do not have the appropriate staffing in St. Ignace to run two (2) 7:30 am departures
 - Mr. Shepler's solution to the problem would be to take the 8:00 am St. Ignace departure off of the schedule to give the ability to run two (2) 7:30 am departures out of St. Ignace – this would not disrupt the current schedule of departures from Mackinac Island

Motion made by St. Onge, Seconded by Myers, to amend the Shepler's St. Ignace schedule, beginning October 7th, to have two (2) 7:30 am departures / boats leaving St. Ignace to the Island, and for the Island departures to remain the same.

Voting Yea: Chambers, Corrigan, Moskwa, Myers, Sehoyan, St. Onge

- Discussion of 2025 Ferry Rates, Fees, & Schedules deadline
 - o Deadline is firm at November 15, 2024 per the Franchise Agreement
- Increased haul times for the Wastewater treatment project
 - Request that haul times be increased to 10:00 am (currently run 5:00 am to 8:00 am)
 - Have a large stockpile of rock that needs to be moved from the project to the airport pit
 - Would like to take two (2) days and haul from 10:00 pm to 6:00 am some time Monday through Friday, not on the weekend
 - Extended time really allows for the vehicles to get back to the dock to leave the island / not holding them up from other projects

Motion made by Myers, Seconded by Moskwa, to allow the increase hauling time, Monday through Friday, from 5:00 am to 10:00 am, (originally 5:00 am to 8:00 am)

- Voting Yea: Chambers, Corrigan, Moskwa, Myers, Sehoyan
 - Two (2) days rock hauling
 - Need to consider the operations of the Stonecliffe and Woods shuttles may need to push back to 11:00 pm or 12:00 am would rather see it done in the (2) days than (6) days. Work with taxi stand on times the shuttles are coming out.
 - Need to make sure this is announced to the public can work with the Clerk's office and the Police Department

Motion made by Moskwa, seconded by Sehoyan, to authorize the hauling of gravel on Monday October 7th and Tuesday October 8th from 10:00 pm to 6:00 am from the Wastewater Treatment Plant to the gravel pit at the east end of the airport

Voting Yea: Chambers, Corrigan, Moskwa, Myers, Sehoyan, St. Onge

- Architectural Solutions for Forest Way Townhomes Phase 3
 - \circ Dennis Dombroski noted that this is the same service that was provided on Phases 1 & 2
 - They will be sending an additional contract for site visits

Motion made by Moskwa, Seconded by Corrigan, to approve the contract as presented.

Voting Yea: Chambers, Corrigan, Moskwa, Myers, Sehoyan, St. Onge

2025 Forest Way Townhome Budget

- Correction to be made page 11, line 7208 plumbing amend from \$10,000.00 to \$2,000.00
 - KMG will send a new copy with the above amendment

Motion made by Myers, Seconded by Chambers, to adopt the 2025 Forest Way Townhome budget with the above-mentioned plumbing amendment.

Voting Yea: Chambers, Corrigan, Moskwa, Myers, Sehoyan, St. Onge

Pg. 5 of the October 2, 2024 Regular City Council Meeting

- 2025 Hanging Basket proposal St. Ignace In Bloom
 - Councilwoman Myers noted that she would like to see definitive dates / time ranges for the baskets
 Mayor's Assistant Trista France will reach out to St. Ignace in Bloom to get the dates
 Motion made by Corrigan, Seconded by Chambers, to approve the proposal for the 2025 hanging baskets from St. Ignace in Bloom
 Voting Yea: Chambers, Corrigan, Moskwa, Myers, Sehoyan, St. Onge
- Street Cut Permit, submitted by GFAK LLC, for a cut on 7th Street for the installation of a sprinkler system for the house located at 2827 Cadotte Ave.
 Motion made by Moskwa, Seconded by Sehoyan.
 Voting Yea: Chambers, Corrigan, Moskwa, Myers, Sehoyan, St. Onge
- Trailer permit, submitted by Advanced Inc., for awning cleaning and transportation at the Grand Hotel Motion made by St. Onge, Seconded by Myers, to approve the trailer permit.
 Voting Yea: Chambers, Corrigan, Moskwa, Myers, Sehoyan, St. Onge
- Six (6) trailer permits, submitted by Fettig's Landscaping, to winterize sprinkler systems Motion made by Moskwa, Seconded by Myers, to approve the trailer permits with the start date of October 21, 2024.
 Voting Yea: Chambers, Corrigan, Moskwa, Myers, Sehoyan, St. Onge

- Three (3) quotes from Otis Elevator for Code Required Testing CAT 1 Hydro Package (Community Hall, Stuart House, Courthouse)
 - Mr. Dombroski has concerns and questions regarding the City's liability if an Otis worker gets hurt while doing testing on City elevators
 - Attorney Evashevski is of the opinion that the City should not be liable for this

Motion made by Moskwa, Seconded by Corrigan, to table the three (3) Otis contracts for (2) weeks for further review by the City attorney.

Voting Yea: Chambers, Corrigan, Moskwa, Myers, Sehoyan, St. Onge

- (2) trailer & (1) vehicle permit for O'Boyle & Co. at the Forest Way Townhomes
 - Councilwoman Myers questioned if Mackinac Island Service Company was able to haul the trusses (proposed to be hauled by a vehicle)
 - Kyle O'Boyle stated that he has checked with the Service Company and they will not haul the trusses
 - Councilman Moskwa inquired if the trusses are being put in place or if they are just being brought to site?
 - Mr. O'Boyle noted that they are hoping to set them the middle of next week on the first duplex

Motion made by Chambers, Seconded by St. Onge, to approve the trailer and vehicle permits and to waive the fees as this is work for the City.

Voting Yea: Chambers, Corrigan, Moskwa, Myers, Sehoyan, St. Onge

- (3) vehicle permits, submitted by Belonga Excavating, to excavate a foundation for Andrew Doud at 1274 Mission St.
 - o Contingencies were set by the Planning Commission that have not yet been met
 - Approval of lot split to be done by the Council
 - Withdrawal of the Special Land Use granted to the previous owner can be done between applicant and attorney Evashevski

Motion made by Myers, Seconded by Corrigan, to table the permits for two weeks while the contingencies are met.

Voting Yea: Chambers, Corrigan, Moskwa, Myers, Sehoyan, St. Onge

(4) vehicle and (1) trailer permit, submitted by Belonga Excavating, to backfill and power trench at Hoban Hill – 2269 Cadotte Ave. Vehicles will arrive the week of October 14th and will be in use for (2) weeks. Motion made by St. Onge, Seconded by Sehoyan, to approve the vehicle and trailer permits for Belonga Excavating at Hoban Hill.

Voting Yea: Chambers, Corrigan, Moskwa, Myers, Sehoyan, St. Onge

Pg. 6 of the October 2, 2024 Regular City Council Meeting

 (3) vehicle permits, submitted by Belonga Excavating, to clean the corral and haul waste to land Mike Young at 8143 Algonquin. Vehicles will arrive the week of November 4th and will be in use for (1) to (3) days.

Motion made by Moskwa, Seconded by Sehoyan, to approve the vehicle permits. Voting Yea: Chambers, Corrigan, Moskwa, Myers, Sehoyan, St. Onge

- (5) vehicle and (1) trailer permit, submitted by Belonga Excavating, to excavate the foundation for Harbour View housing at located at 7596 7th Street. Vehicles will arrive the week of October 14th and will be in use for (1) to (3) days.
 - o Councilman Moskwa inquired what time of the day work will this start?
 - Chad Belonga responded that they planned to start around 8:00 am
 - Councilwoman Myers noted that Belonga should not be running on the weekends
 - Chad Belonga responded that they are not planning to work weekends for this project Motion made by Myers, Seconded by Sehoyan, to approve the vehicle and trailer permits for Belonga Excavating at 7596 7th Street.

Voting Yea: Chambers, Corrigan, Moskwa, Myers, Sehoyan, St. Onge

(2) trailer permits, submitted by Eric Bauer, for the storage of building material and snowmobiles
 Cannot be visible from the street

Would like the following information from Mr. Bauer - specific location, property owner name, what are building materials being used for (interior work, new building)

Motion made by St. Onge, Seconded by Moskwa, to table the permits for two weeks for further information. Voting Yea: Chambers, Corrigan, Moskwa, Myers, Sehoyan, St. Onge

- (3) vehicle and (4) trailer permits, submitted by Action Service Construction, for the construction of workforce housing for the Harbour View Inn at 7596 7th Street
 - o Council questioned if the sewer agreement for the use of the Grand Hotel's sewer line was in place
 - Dave Jurcak of the Grand Hotel responded that the agreement was not yet in place, but he is working with Sam to get things together
 - Attorney Evashevski commented that, last she knew, the revised agreement had been sent to the Grand for their review
 - Mr. Jurcak noted that the letter for approval of the connection will be issued prior to the October 14th start date of the permits applied for
 - Attorney Evashevski commented that it would be best to wait until there is a signed agreement as it has been in discussion for a while

table vehicles for 2 weeks to get letter from Grand to Sam

Motion made by Myers, Seconded by Moskwa - to approve the (4) trailer permits but to hold the (3) vehicle permits until the October 16th meeting and the presentation of the signed agreement. Voting Yea: Chambers, Corrigan, Moskwa, Myers, Sehoyan, St. Onge

- (4) vehicle and (4) trailer permit, submitted by Action Service Construction, for the construction of emergency stairs and site repairs for the Harbour View Inn at 6876 Main Street. Vehicles will arrive on November 1st and will be in use until May 2025.
 - Dennis Dombroski commented that building permits have not been issued yet, just got final construction drawings this week, but has been approved by the Historic District Commission and the Planning Commission
 - o Belonga Excavation will stage on site, lift will be on Bogan Lane for roof access
 - Will work with neighbors
 - For the dumpsters need to work with Fire Department for staging area, will do walkthrough
 - Cement truck will only be on site (1) to (3) days

Motion made by Sehoyan, Seconded by Moskwa, to approve the vehicle and trailer permits. Voting Yea: Chambers, Corrigan, Moskwa, Myers, Sehoyan, St. Onge

Vehicle permit, submitted by Mackinac Island Fire Department, for Premier Safety to complete annual air pack testing at Fire Stations 1 & 2. Van will arrive on October 14th and will be in use for (1) day. Motion made by Moskwa, Seconded by Sehoyan, to approve the permit and waive the fee. Voting Yea: Chambers, Corrigan, Moskwa, Myers, Sehoyan, St. Onge

Pg. 7 of the October 2, 2024 Regular City Council Meeting

- Vehicle permit, submitted by Cloverland Electric, for dielectric testing of their utility trucks. Tr
 Section IV, Itema.
 Section IV, Itema.
 Motion made by Sehoyan, Seconded by Moskwa, to approve the permit.
 Voting Yea: Chambers, Corrigan, Moskwa, Myers, Sehoyan, St. Onge
- Off-Island Business License Application submitted by Up North Stone Masonry Motion made by Moskwa, Seconded by Chambers, to approve the business license application. Voting Yea: Chambers, Corrigan, Moskwa, Myers, Sehoyan, St. Onge
- (3) vehicle permits, submitted by Belonga Excavating, for the installation of a sprinkler line and to excavate for new fire escape foundation at the Harbour View Inn, located at 6860 Main St. Vehicles will arrive the week of November 4th and will be in use for (2) to (3) days. Motion made by St. Onge, Seconded by Moskwa, to approve the vehicle permits. Voting Yea: Chambers, Corrigan, Moskwa, Myers, Sehoyan, St. Onge
- Vehicle permit, submitted by UP North Construction, for a Skytrack at the Gromley lot in Stonebrook
 Materials are currently stored on the Coal Dock and would like to get them to the job site
 - Would like to use the sky track for a day or two to unload materials
 - Sky track would come to the British Landing dock and move to site at Stonebrook would move early or late, whenever most convenient
 - Willing to approve the start date of October 14th through November 1st. Permit needs to be resubmitted every 30 days after November 1st

Motion by made by Myers, seconded by Moskwa, to approve the permit from October 14th through November 1st, with the application being resubmitted every 30 days for approval. Voting Yea: Chambers, Corrigan, Moskwa, Myers, Sehoyan, St. Onge

Motion made by Myers, Seconded by Moskwa, to enter in to closed session at 5:45 pm to discuss a written attorney opinion regarding electric bikes. Voting Yea: Chambers, Corrigan, Moskwa, Myers, Sehoyan

Motion made by Myers, Seconded by Moskwa, to leave closed session at 6:54 pm. Voting Yea: Chambers, Corrigan, Moskwa, Myers, Sehoyan, St. Onge

Motion made by Moskwa, Seconded by Corrigan, to enter in to open session at 6:55 pm. Voting Yea: Chambers, Corrigan, Moskwa, Myers, Sehoyan, St. Onge

XII. Miscellaneous / General Council Discussion / Additional Agenda Items

XIII. Adjournment

There being no further business, motion made by Myers, seconded by Chambers, to adjourn the meeting at 6:55 pm.

Margaret M. Doud, Mayor

Danielle Leach, City Clerk

TREASURER'S REPORT COMBINED CASH General Fund, Library Fund and Street Funds October 16, 2024

Cash on Hand - October 2, 2024	\$ 1,811,973.10
Deposits	199,629.05
September Interest, General Fund 77-0131-1	2,793.61
	2,014,395.76
LESS: Disbursements - October 3, 2024	(297,159.26)
Cash on Hand - October 16, 2024	\$ 1,717,236.50
Line 5 Fund Balance	\$ 20,805.60
Forest Way Town Homes, Debt	\$ 166,508.71

REVENUE DEPOSITED FOR PERIOD

 3.996 State - Major Street, July 2024 3.997 State - Local Street, July 2024 3.550 State - 591 Vendor (MDOT) September 3.709 State - Section 531 CARES Funding 3.552 State - Law Enforcement Distribution, PA 302, MCOLES 3.693 State - Lakeshore Heritage grant final disbursement 	5,474.64 2,765.19 35,964.71 461.00 1,198.02 75,935.00
3.675 Rent, City Housing 10/03/2024	1,130.77
3.694 DPW Portion, MML Liability & Property Pool 09/12/24 - 09/123.701 DPW, September Aflac Reimbursement	63,294.82 206.28
3.457 VehiclesFettigs Landscaping, Winterize Sprinklers90.00Mission Point Resort, Propane 09/25 & 10/15350.00	440.00
3.600 Build, 1229 Mission St #3, Servpro	60.00
3.600 Build, 2827 Cadotte Ave, GFAK LLC	1,145.00
3.600 Build, 2836 Cadotte Ave, U P North Construction	275.00
3.600 Build, 6859 Main St, James Murray	60.00
3.600 Build, 7798 West Bludd Rd, Grand Hotel, Spence Brothers	3,070.00
3.600 Build, 8246 Grand Ave, David Williams	60.00
3.600 Building & Zoning, Mustang Lounge Ent LLC	1,500.00
3.600 HDC, 7200 Main St, Douds Market	600.00
3.600 HDC, 7279 Main St, Northern Power Electric	25.00
3.600 HDC & Zoning, 3809 Park Ave, DD Darga & Associates	750.00
3.600 Zoning, 2842 Horn Ln, Carriage Tours	400.00
3.600 Zoning, 6648 Main St, Cheryl Jaquis	150.00
3.600 Zoning, 7200 Main St, Douds Market	400.00
3.600 Zoning, Forest Bluff Lot 3, U P North Construction	400.00 150.00

Continued

TREASURER'S REPORT COMBINED CASH General Fund, Library Fund and Street Funds October 16, 2024 Continued

3.451 Business Licenses		150.00
3.683 Stuart House Admission		1,573.62
3.600 Right of Burial, Franklin & Kathleer	n Lewand	400.00
3.600 Right of Burial, June Campbell		400.00
3.600 Cemetery Corner Markers, Franklin	& Kathleen Lewand	25.00
3.600 Cemetery Corner Markers, June Car	npbell	25.00
3.600 Cemetery Corner Markers, Mercede	s & Steven Kopacki	25.00
3.675 Community Hall	· –	50.00
3.675 Community Hall, Chippewa Hotel 1	0/11/2024	50.00
3.675 Community Hall, Katy Rise		50.00
3.675 Community Hall, Lansing Central A	A Group	50.00
3.696 Flower Baskets Donation		1,000.00
987.000 Library		315.00
3.591 Donations	77.00	
3.625 Book Sales	159.00	
3.627 Copy Income	59.00	
3.629 Membership Fees	20.00	
TOTAL DEPOSITED FOR PERIOD		\$ 199,629.05
foll.	DEPOSIT 09/29/24 DEPOSIT 10/07/24 DEPOSIT 10/08/24 DEPOSIT 10/10/24	8,239.83 75,935.00 461.00 35,964.71
×		

Richard Linn, Treasurer City Of Mackinac Island

DEPOSIT 09/29/24	8,239.83
DEPOSIT 10/07/24	75,935.00
DEPOSIT 10/08/24	461.00
DEPOSIT 10/10/24	35,964.71
DEPOSIT 10/11/24	1,198.02
DEPOSIT 10/24/24	77,830.49

CITY OF MACKINAC ISLAND ACCOUNTS PAYABLES OCTOBER 16, 2024

	,	
PAYROLL	09.29.2024 - 10.12.2024 (Pay Date: 10.17.2024)	\$61,623.96
NORTHERN APPRAISAL	09.29.2024 - 10.12.2024 (Pay Date: 10.17.2024)	\$1,046.01
ACRISURE	CITY HEALTH INSURANCE	\$338.40
ADKINSON, NEED, ALLEN, & RENTROP	HDC SERVICES THROUGH 9.25.2024	\$180.00
APT TECHNOLOGIES	COUNCIL / HDC / PLANNING IT - SEPT. 2024	\$550.00
BAREFOOT IN THE STONE GARDEN	FOR SERVICES DURING SEPTEMBER 2024	\$1,190.00
BECKY MILLER	DANCE INSTRUCTOR	\$180.00
CITY OF MACKINAC ISLAND	HRA REIMBURSEMENTS	\$2,012.18
COMPLETE PAINT & SUPPLIES	SHOP SUPPLIES	\$301.40
DANIELLE LEACH	REIMBURSEMENT FOR DANCE COSTUME (REC DEPT)	\$39.85
DOUD'S MARKET	CITY ACCOUNT CHARGES	\$141.21
DPW	CITY WATER BILLS	\$1,363.95
ELECTION SOURCE	NOVEMBER 2024 ELECTION SUPPLIES	\$498.96
EMPIRIC SOLUTIONS	CITY & MIPD NOVEMBER 2024 IT SERVICES	\$1,679.00
GRAND HOTEL	STREET SWEEPING (09.01.24 - 09.30.24 - 577 HRS)	\$11,545.14
INGRAM LIBRARY SERVICES	LIBRARY PURCHASES	\$171.80
KSS	PUBLIC RESTROOM SUPPLIES	\$2,090.70
LANSING UNIFORM COMPANY	MIPD UNIFORMS	\$609.50
LEXIS NEXIS	MIPD CONTRACTED SERVICES	\$260.00
M.I. SERVICE CO.	OCTOBER STREETS & TRASH COLLECTION	\$12,961.68
MACKINAC WHEELS	MIPD BIKE REPAIRS	\$402.90
MARY PATAY	REIMBURSEMENT FOR PROGRAM EXPENSES	\$462.54
MCMASTER-CARR	SHOP & HOLIDAY SUPPLIES / STREETS	\$920.17
PRO-TECH SALES	MIPD UNIFORMS & EQUIPMENT (TASERS)	\$11,709.00
OLIVER KNUTSON	CONTRIBUTION TO REAL MADRID SOCCER CLINIC	\$1,000.00
OLSTYZN HANCOCK	CONTRIBUTION TO REAL MADRID SOCCER CLINIC	\$1,000.00
QUADIENT FINANCE USA	CITY HALL POTAGE	\$400.00

Section VI, Itema.

CITY OF MACKINAC ISLAND ACCOUNTS PAYABLES OCTOBER 16, 2024

REHMANN	SEPTEMBER 2024 SERVICES		\$3,075.00
ROMAN GRUITS	CONTRIBUTION TO REAL MADRID SOCC	CER CLINIC	\$1,000.00
SUZE OOSTENDORP	EXERCISE CLASSES		\$720.00
		TOTAL	\$119,473.35

Payroll October 17, 2024							
						Prime	
Escula as		Dee	ОТ	IIIder	Vaca/	Reg/OT	
Employee	Rate of Pay	Reg.	OT	Hldy	Personl	(.50)	Gross Wage
Alexander, Douglas	\$14.50						\$471.25
Bagbey, Gwendolyn	\$1,552.00						\$1,552.00
Bradford, Justin	\$32.37		2.75			84	\$2,894.61
Bradford, Justin (On Call)	\$16.18						\$0.00
Bradford, Justin (Field Training Offier)	\$60.00						\$0.00
Bradley, Dennis	\$20.82	48					\$999.36
Cowell, Ella	\$18.10	80					\$1,448.00
Davis, Joseph	\$28.38	84	2			84	\$2,511.06
Dombroski, Dennis	\$61.16	70					\$4,281.20
Doud, Margaret	\$382.00	0					\$0.00
Dziobak, Andrew	\$32.37	84					\$2,719.08
Dziobak, Andrew (On Call)	\$16.18	0					\$0.00
France, Trista	\$2,254.46	1					\$2,254.46
Gruits, Michael	\$3,820.74	1					\$3,820.74
Kaminen, Cory	\$30.83	84	4			84	\$2,816.70
Kaminen, Cory (On Call)	\$15.42	0					\$0.00
Kaminen, Cory (Field Training Offier)	\$72.00	0					\$0.00
Kuemin, Kassandra	\$26.52	84					\$2,227.68
Leach, Danielle	\$1,884.35	1					\$1,884.35
Linn, Richard	\$1,884.35	1					\$1,884.35
Lipovsky, Dave	\$55.00	60.5					\$3,327.50
Miedzianowski, Dwayne	\$30.83	84	2				\$2,682.21
Miedzianowski, Dwayne (FTO)	\$48.00	0					\$0.00
Patay, Mary	\$1,840.34	1					\$1,840.34
Pereny, Kathryn	\$23.78	56.75					\$1,349.52
Rollins, Christine	\$23.00	23					\$529.00
Ross, Christian	\$21.46	72					\$1,545.12
Ruddle, Mike	\$29.90	80	31				\$3,782.35
Saleem, Hamza	\$22.82	84	7			84	\$2,198.49
Saul, Mary	\$15.90	30.5					\$484.95
Schmidt, Jacob	\$17.50	80					\$1,400.00
Simmons, Alison	\$15.90						\$484.95
St. Onge, Anne L.	\$23.02						\$1,784.05
Stafford, Audrey	\$15.34				_		\$460.20
Stakoe, Joseph	\$1,046.01						\$1,046.01
Wischmeyer, McKenna	\$14.50						\$435.00
	φ11.00					TOTAL	\$55,114.52



Payroll Journal Report

Payroll Period: 09/29/2024 - 10/12/2024 Report Created On: 10/15/2024

Employee Earnings

Payroll period: 09/29/2024 - 10/12/2024 Pay day: 10/17/2024

Employee Information	Employment		Earnings				Deductions/Co	ntributions		Employee Taxe	s	Employer Taxes	s	Totals	
	Employee Type	Payment	Description	Hours	Rate	Total	Description	Employee Deduction	Employer Contribution	Description	Amount	Description	Amount	Descriptio n	Amount
Alexander, Douglas	Paid by the hour	Direct Deposit	Regular	32.50	\$14.50	\$471.25				Social Security	\$29.22	Social Security	\$29.22	Net Pay	\$435.20
Police Department			Gross			\$471.25				Medicare	\$6.83	Medicare	\$6.83	Check Amount	\$435.20
7374 Market St., Mackinac Island, MI 49757										Total	\$36.05	MI State Unemployment Tax	\$22.15	Employer Cost	\$529.45
												Total	\$58.20		
Bageby, Gwendolyn	Paid by the hour	Direct Deposit	Regular	80.00	\$19.40	\$1,552.00				Federal Income Tax	\$169.62	Social Security	\$96.22	Net Pay	\$1,197.69
Public Works			Gross			\$1,552.00				Social Security	\$96.22	Medicare	\$22.51	Check Amount	\$1,197.69
7358 Market St., P.O. Box 455, Mackinac Island, MI 49757										Medicare	\$22.51	Total	\$118.73	Employer Cost	\$1,670.73
										MI State Tax	\$65.96				
										Total	\$354.31				
Bradford, Justin	Paid by the hour	Direct Deposit	Regular	84.00	\$32.37	\$2,719.08	457 Retirement	\$50.00	\$407.38	Federal Income Tax	\$188.71	Social Security	\$179.45	Net Pay	\$1,961.38
Police Department			Overtime	2.75	\$49.01	\$134.77	Rent	\$334.62		Social Security	\$179.45	Medicare	\$41.96	Check Amount	\$1,961.38
7374 Market St., Mackinac Island, MI 49757			Night Shift premium			\$40.50	POLC dues	\$26.50		Medicare	\$41.96	Total	\$221.41	Employer Cost	\$3,523.14
			Rent			\$0.00				MI State Tax	\$111.73				
			POLC dues			\$0.00				Total	\$521.85				
			Gross			\$2,894.35									
Bradley, Dennis	Paid by the hour	Check	Regular	48.00	\$20.82	\$999.36				Federal Income Tax	\$15.71	Social Security	\$61.96	Net Pay	\$864.73
Cemetery			Gross			\$999.36				Social Security	\$61.96	Medicare	\$14.49	Check Amount	\$864.73

City of Mackinac Island 7358 Market St. P.O. Box 455 Mackinac Island, MI 49757

1/8

Employee Information	Employment		Earnings				Deductions/Cor	ntributions		Employee Taxes	S	Employer Taxe	s	Section	VI, Itemb.
	Employee Type	Payment	Description	Hours	Rate	Total	Description	Employee Deduction	Employer Contribution	Description	Amount	Description	Amount	n n	Amount
7358 Market St., P.O. Box 455, Mackinac Island, MI 49757										Medicare	\$14.49	Total	\$76.45	Employer Cost	\$1,075.81
										MI State Tax	\$42.47				
										Total	\$134.63				
Cowell, Ella	Paid by the hour	Direct Deposit	Regular	80.00	\$18.10	\$1,448.00				Federal Income Tax	\$97.45	Social Security	\$89.78	Net Pay	\$1,178.24
Public Works			Gross			\$1,448.00				Social Security	\$89.78	Medicare	\$20.99	Check Amount	\$1,178.24
7358 Market St., P.O. Box 455, Mackinac Island, MI 49757										Medicare	\$20.99	Total	\$110.77	Employer Cost	\$1,558.77
										MI State Tax	\$61.54				
										Total	\$269.76				
Davis, Joseph	Paid by the hour	Direct Deposit	Regular	84.00	\$28.38	\$2,383.92	457 Roth Retirement	\$300.00	\$314.59	Federal Income Tax	\$238.73	Social Security	\$155.72	Net Pay	\$1,162.80
Police Department			Overtime	2.00	\$42.81	\$85.62	Rent	\$484.62		Social Security	\$155.72	Medicare	\$36.42	Check Amount	\$1,162.80
7374 Market St., Mackinac Island, MI 49757			Night Shift premium			\$42.00	POLC dues	\$26.50		Medicare	\$36.42	Total	\$192.14	Employer Cost	\$3,018.27
			Rent			\$0.00				MI State Tax	\$106.75				
			POLC dues			\$0.00				Total	\$537.62				
			Gross			\$2,511.54									
Dombroski, Dennis	Paid by the hour	Check	Regular	70.00	\$61.16	\$4,281.20	457 Retirement	\$250.00	\$150.00	Federal Income Tax	\$436.64	Social Security	\$263.35	Net Pay	\$3,066.12
Engineering			Gross			\$4,281.20	Aflac Pre Tax	\$33.60		Social Security	\$263.35	Medicare	\$61.59	Check Amount	\$3,066.12
7358 Market St., P.O. Box 455, Mackinac Island, MI 49757										Medicare	\$61.59	Total	\$324.94	Employer Cost	\$4,756.14
10101										MI State Tax	\$169.90				
										Total	\$931.48				
Doud, Margaret	Salary/Eligible for overtime	Check	Gross			\$0.00				Total	\$0.00	Total	\$0.00		
Mayor															
7358 Market St., P.O. Box 455, Mackinac Island, MI 49757															
Dziobak, Andrew	Paid by the hour	Direct Deposit	Regular	84.00	\$32.37	\$2,719.08	457 Retirement	\$200.00	\$353.48	Federal Income Tax	\$268.37	Social Security	\$166.21	Net Pay	\$1 17

Employee Information	Employment		Earnings				Deductions/Co	ntributions		Employee Taxes	S	Employer Taxe	s	Section	VI, Itemb.
	Employee Type	Payment	Description	Hours	Rate	Total	Description	Employee Deduction	Employer Contribution	Description	Amount	Description	Amount	n n	Amount
Police Department			POLC dues			\$0.00	POLC dues	\$26.50		Social Security	\$166.21	Medicare	\$38.87	Check Amount	\$1,844.32
7374 Market St., Mackinac Island, MI 49757			Aflac After Tax			\$0.00	Aflac Pre Tax	\$38.22		Medicare	\$38.87	Total	\$205.08	Employer Cost	\$3,277.64
			Gross			\$2,719.08	Aflac After Tax	\$40.31		MI State Tax	\$96.28				
										Total	\$569.73				
France, Trista	Salary/No overtime	Direct Deposit	Regular	80.00	\$28.18	\$2,254.46	457 Retirement	\$10.00		Federal Income Tax	\$214.40	Social Security	\$137.90	Net Pay	\$1,710.58
Mayor's assistant			Gross			\$2,254.46	Aflac Pre Tax	\$30.22		Social Security	\$137.90	Medicare	\$32.25	Check Amount	\$1,710.58
7358 Market St., P.O. Box 455, Mackinac Island, MI 49757										Medicare	\$32.25	Total	\$170.15	Employer Cost	\$2,424.61
										MI State Tax	\$119.11				
										Total	\$503.66				
Gruits, Michael	Salary/No overtime	Direct Deposit	Regular	84.00	\$42.74	\$3,589.99	457 Retirement	\$62.50	\$559.20	Federal Income Tax	\$513.01	Social Security	\$236.89	Net Pay	\$2,793.21
Police Department			Rent			\$230.75				Social Security	\$236.89	Medicare	\$55.40	Check Amount	\$2,793.21
7374 Market St., Mackinac Island, MI 49757			Gross			\$3,820.74				Medicare	\$55.40	Total	\$292.29	Employer Cost	\$4,672.23
										MI State Tax	\$159.73				
										Total	\$965.03				
Kaminen, Cory	Paid by the hour	Direct Deposit	Regular	84.00	\$30.83	\$2,589.72	457 Retirement	\$45.00	\$399.15	Federal Income Tax	\$197.67	Social Security	\$173.51	Net Pay	\$2,216.61
Police Department			Overtime	4.00	\$46.47	\$185.89	POLC dues	\$26.50		Social Security	\$173.51	Medicare	\$40.58	Check Amount	\$2,216.61
7342 Market St, Mackinac Island, MI 49757			Night Shift premium			\$42.00	Aflac Pre Tax	\$19.02		Medicare	\$40.58	Total	\$214.09	Employer Cost	\$3,430.85
			POLC dues			\$0.00				MI State Tax	\$98.72				
			Gross			\$2,817.61				Total	\$510.48				
Kuemin, Kassandra	Paid by the hour	Direct Deposit	Regular	84.00	\$26.52	\$2,227.68	Rent	\$150.00		Federal Income Tax	\$153.51	Social Security	\$138.11	Net Pay	\$1,595.57
Police Department			Rent			\$0.00	POLC dues	\$26.50		Social Security	\$138.11	Medicare	\$32.30	Check Amount	\$1,595.57
7374 Market St., Mackinac Island, MI 49757			POLC dues			\$0.00	Child support - 913323494 (Garnishment)	\$37.01		Medicare	\$32.30	Total	\$170.41	Employer Cost	\$2,398.09
			Gross			\$2,227.68				MI State Tax	\$94.68				
										Total	\$418.60				

Employee Information	Employment		Earnings				Deductions/Co	ntributions		Employee Taxes	s	Employer Taxes	s	Section	VI, Itemb.
	Employee Type	Payment	Description	Hours	Rate	Total	Description	Employee Deduction	Employer Contribution	Description	Amount	Description	Amount	n	Amount
Leach, Danielle	Salary/No overtime	Direct Deposit	Regular	80.00	\$23.55	\$1,884.35	457 Retirement	\$50.00		Federal Income Tax	\$163.04	Social Security	\$116.43	Net Pay	\$1,087.39
City Clerk's Office			Rent			\$0.00	Rent	\$346.15		Social Security	\$116.43	Medicare	\$27.23	Check Amount	\$1,087.39
7358 Market St., P.O. Box 455, Mackinac Island, MI 49757			Gross			\$1,884.35	Aflac Pre Tax	\$6.42		Medicare	\$27.23	Total	\$143.66	Employer Cost	\$2,028.01
										MI State Tax	\$87.69				
										Total	\$394.39				
Linn, Richard	Salary/No overtime	Direct Deposit	Regular	80.00	\$23.55	\$1,884.35	457 Roth Retirement	\$1,250.00		Federal Income Tax	\$169.66	Social Security	\$116.83	Net Pay	\$249.61
City Treasurer			Gross			\$1,884.35				Social Security	\$116.83	Medicare	\$27.32	Check Amount	\$249.61
7358 Market St., P.O. Box 455, Mackinac Island, MI 49757										Medicare	\$27.32	Total	\$144.15	Employer Cost	\$2,028.50
										MI State Tax	\$70.93				
										Total	\$384.74				
Lipovsky II, David	Paid by the hour	Direct Deposit	Regular	60.50	\$55.00	\$3,327.50				Federal Income Tax	\$246.68	Social Security	\$206.30	Net Pay	\$2,684.85
Engineering			Gross			\$3,327.50				Social Security	\$206.30	Medicare	\$48.25	Check Amount	\$2,684.85
7358 Market St., P.O. Box 455, Mackinac Island, MI 49757										Medicare	\$48.25	Total	\$254.55	Employer Cost	\$3,582.05
										MI State Tax	\$141.42				
										Total	\$642.65	i i			
Miedzianowski, Dwayne	Paid by the hour	Direct Deposit	Regular	84.00	\$30.83	\$2,589.72	Rent	\$150.00		Federal Income Tax	\$266.35	Social Security	\$163.50	Net Pay	\$1,823.28
Police Department			Overtime	2.00	\$46.25	\$92.49	POLC dues	\$26.50		Social Security	\$163.50	Medicare	\$38.23	Check Amount	\$1,823.28
7374 Market St., Mackinac Island, MI 49757			Rent			\$0.00	Aflac Pre Tax	\$45.15		Medicare	\$38.23	Total	\$201.73	Employer Cost	\$2,883.94
			POLC dues			\$0.00	Aflac After Tax	\$57.12		MI State Tax	\$112.08				
			Aflac After Tax			\$0.00				Total	\$580.16	i			
			Gross			\$2,682.21				ļ					
Patay, Mary	Salary/No overtime	Direct Deposit	Regular	80.00	\$23.00	\$1,840.34	457 Retirement	\$70.00		Federal Income Tax	\$168.86	Social Security	\$110.50	Net Pay	\$1,323.77
Recreation department			Aflac After Tax			\$0.00	Aflac Pre Tax	\$58.04		Social Security	\$110.50	Medicare	\$25.84	Check Amount	\$1,323.77

Employee Information	Employment		Earnings				Deductions/Co	ntributions		Employee Taxes	S	Employer Taxe	s	Section VI, Itemb.	
	Employee Type	Payment	Description	Hours	Rate	Total	Description	Employee Deduction	Employer Contribution	Description	Amount	Description	Amount	n	Amount
7358 Market St., P.O. Box 455, Mackinac Island, MI 49757			Gross			\$1,840.34	Aflac After Tax	\$10.56		Medicare	\$25.84	Total	\$136.34	Employer Cost	\$1,976.68
										MI State Tax	\$72.77				
										Total	\$377.97				
Pereny, Kathryn	Paid by the hour	Direct Deposit	Regular	56.75	\$23.78	\$1,349.52				Federal Income Tax	\$72.26	Social Security	\$83.67	Net Pay	\$1,116.67
Engineering			Gross			\$1,349.52				Social Security	\$83.67	Medicare	\$19.57	Check Amount	\$1,116.67
7358 Market St., P.O. Box 455, Mackinac Island, MI 49757										Medicare	\$19.57	Total	\$103.24	Employer Cost	\$1,452.76
										MI State Tax	\$57.35				
										Total	\$232.85				
Rollins, Christine	Paid by the hour	Direct Deposit	Regular	23.00	\$23.00	\$529.00				Social Security	\$32.80	Social Security	\$32.80	Net Pay	\$466.05
City Clerk's Office			Gross			\$529.00				Medicare	\$7.67	Medicare	\$7.67	Check Amount	\$466.05
7358 Market St., P.O. Box 455, Mackinac Island, MI 49757										MI State Tax	\$22.48	Total	\$40.47	Employer Cost	\$569.47
										Total	\$62.95				
Ross, Christian	Paid by the hour	Direct Deposit	Regular	72.00	\$21.46	\$1,545.12				Federal Income Tax	\$109.11	Social Security	\$95.80	Net Pay	\$1,252.13
Public Works			Gross			\$1,545.12				Social Security	\$95.80	Medicare	\$22.41	Check Amount	\$1,252.13
7358 Market St., P.O. Box 455, Mackinac Island, MI 49757										Medicare	\$22.41	Total	\$118.21	Employer Cost	\$1,663.33
										MI State Tax	\$65.67				
										Total	\$292.99				
Ruddle, Michael	Paid by the hour	Direct Deposit	Regular	80.00	\$29.90	\$2,392.00				Federal Income Tax	\$554.69	Social Security	\$234.51	Net Pay	\$2,786.70
Public Works			Overtime	31.00	\$44.85	\$1,390.35				Social Security	\$234.51	Medicare	\$54.85	Check Amount	\$2,786.70
7358 Market St., P.O. Box 455, Mackinac Island, MI 49757			Gross			\$3,782.35				Medicare	\$54.85	Total	\$289.36	Employer Cost	\$4,071.71
-										MI State Tax	\$151.60				
										Total	\$995.65				

Employee Information	Employment		Earnings				Deductions/Contributions			Employee Taxes		Employer Taxes		Section VI, Item	
	Employee Type	Payment	Description	Hours	Rate	Total	Description	Employee Deduction	Employer Contribution	Description	Amount	Description	Amount	n n	Amount
Saleem, Hamza	Paid by the hour	Direct Deposit	Regular	84.00	\$22.82	\$1,916.88	Rent	\$150.00		Federal Income Tax	\$187.69	Social Security	\$136.40	Net Pay	\$1,574.00
Police Department			Overtime	7.00	\$34.44	\$241.11	POLC dues	\$26.50		Social Security	\$136.40	Medicare	\$31.90	Check Amount	\$1,574.00
7374 Market St., Mackinac Island, MI 49757			Night Shift premium			\$42.00				Medicare	\$31.90	Total	\$168.30	Employer Cost	\$2,368.29
			Rent			\$0.00				MI State Tax	\$93.50				
			POLC dues			\$0.00				Total	\$449.49				
			Gross			\$2,199.99									
Saul, Mary	Paid by the hour	Check	Regular	30.50	\$15.90	\$484.95				Federal Income Tax	\$20.00	Social Security	\$30.07	Net Pay	\$387.24
Stuart House			Gross			\$484.95				Social Security	\$30.07	Medicare	\$7.03	Check Amount	\$387.24
7358 Market St., P.O. Box 455, Mackinac Island, MI 49757										Medicare	\$7.03	MI State Unemployment Tax	\$22.79	Employer Cost	\$544.84
										MI State Tax	\$40.61	Total	\$59.89		
										Total	\$97.71				
Schmidt, Jacob	Paid by the hour	Direct Deposit	Regular	80.00	\$17.50	\$1,400.00				Federal Income Tax	\$91.69	Social Security	\$86.80	Net Pay	\$1,141.71
Public Works			Gross			\$1,400.00				Social Security	\$86.80	Medicare	\$20.30	Check Amount	\$1,141.71
7358 Market St., P.O. Box 455, Mackinac Island, MI 49757										Medicare	\$20.30	Total	\$107.10	Employer Cost	\$1,507.10
										MI State Tax	\$59.50				
										Total	\$258.29				
Simmons, Alison	Paid by the hour	Direct Deposit	Regular	30.50	\$15.90	\$484.95				Social Security	\$30.06	Social Security	\$30.06	Net Pay	\$436.40
Stuart House			Gross			\$484.95				Medicare	\$7.03	Medicare	\$7.03	Check Amount	\$436.40
7342 Market St, Mackinac Island, MI 49757										MI State Tax	\$11.46	MI State Unemployment Tax	\$22.79	Employer Cost	\$544.83
										Total	\$48.55	Total	\$59.88		
Smoot, Virginia	Paid by the hour	Direct Deposit	Gross			\$0.00				Total	\$0.00	Total	\$0.00		
Stuart House 7342 Market St, Mackinac Island, MI 49757															

Employee Information	Employment		Earnings				Deductions/Contributions			Employee Taxes		Employer Taxes		Section VI, Itemi	
	Employee Type	Payment	Description	Hours	Rate	Total	Description	Employee Deduction	Employer Contribution	Description	Amount	Description	Amount	n	Amount
St. Onge, Anne	Paid by the hour	Direct Deposit	Regular	77.50	\$23.02	\$1,784.05	457 Retirement	\$25.00		Federal Income Tax	\$168.26	Social Security	\$107.41	Net Pay	\$1,333.98
Library			Gross			\$1,784.05	Aflac Pre Tax	\$51.72		Social Security	\$107.41	Medicare	\$25.12	Check Amount	\$1,333.98
7358 Market St., P.O. Box 455, Mackinac Island, MI 49757										Medicare	\$25.12	Total	\$132.53	Employer Cost	\$1,916.58
										MI State Tax	\$72.56				
										Total	\$373.35				
Stafford, Audrey	Paid by the hour	Direct Deposit	Regular	30.00	\$15.34	\$460.20				Federal Income Tax	\$5.00	Social Security	\$28.53	Net Pay	\$400.44
Library			Gross			\$460.20				Social Security	\$28.53	Medicare	\$6.67	Check Amount	\$400.44
7358 Market St., P.O. Box 455, Mackinac Island, MI 49757										Medicare	\$6.67	Total	\$35.20	Employer Cost	\$495.40
										MI State Tax	\$19.56				
										Total	\$59.76				
Stakoe, Joseph	Salary/Eligible for overtime	Direct Deposit	Regular	80.00	\$13.08	\$1,046.02				Federal Income Tax	\$49.21	Social Security	\$64.85	Net Pay	\$872.33
City Assessor			Gross			\$1,046.02				Social Security	\$64.85	Medicare	\$15.17	Check Amount	\$872.33
7358 Market St., P.O. Box 455, Mackinac Island, MI 49757										Medicare	\$15.17	Total	\$80.02	Employer Cost	\$1,126.04
										MI State Tax	\$44.46				
										Total	\$173.69				
Wischmeyer, Mckenna	Paid by the hour	Direct Deposit	Regular	30.00	\$14.50	\$435.00				Social Security	\$26.97	Social Security	\$26.97	Net Pay	\$383.23
Police Department			Gross			\$435.00				Medicare	\$6.31	Medicare	\$6.31	Check Amount	\$383.23
7374 Market St., Mackinac Island, MI 49757										MI State Tax	\$18.49	MI State Unemployment Tax	\$20.45	Employer Cost	\$488.73
										Total	\$51.77	Total	\$53.73		
Payroll Totals			Regular	1953.25	\$26.92	\$52,589.69	457 Retirement	\$762.50	\$1,869.21	Federal Income Tax	\$4,766.32	Social Security	\$3,399.75	Net Pay	\$39,346.23
			Overtime	48.75	\$43.70	\$2,130.23	Rent	\$1,615.39		Social Security	\$3,399.75	Medicare	\$795.09	Check Amount	\$39,346.23
			Night Shift premium			\$166.50	POLC dues	\$185.50		Medicare	\$795.09	MI State Unemployment Tax	\$88.18	Employer Cost	\$61 <u>583 99</u> 22

Employee Information	Employment		Earnings			Deductions/Contributions			Employee Taxes		Employer Taxes		Section VI, Itemb		
	Employee Type	Payment	Description	Hours	Rate	Total	Description	Employee Deduction	Employer Contribution	Description	Amount	Description	Amount	n n	Amount
			Rent			\$230.75	457 Roth Retirement	\$1,550.00	\$314.59	MI State Tax	\$2,269.00	Total	\$4,283.02		
			Rent			\$0.00	Aflac Pre Tax	\$282.39		Total	\$11,230.16				
			POLC dues			\$0.00	Aflac After Tax	\$107.99							
			Aflac After Tax			\$0.00	Child support - 913323494 (Garnishment)	\$37.01							
			Gross			\$55,117.17									



October 3, 2024

Via Email: kep@cityofmi.org

City of Mackinac Island Planning Commission Attn: Katie Pereny, Secretary 7358 Market Street P.O. Box 455 Mackinac Island, MI 49757

Re: Draft Master Plan

Dear Ms. Pereny:

The purpose of this correspondence is to take advantage of the City of Mackinac Island's suggestion that "*stakeholders provide collaboration in the development decisions*" of the City's Master Plan. The concerns and suggestions listed below represent the position of key stakeholders, including the Grand Hotel, Mission Point, Chippewa Properties, The Island House and Ryba businesses, Doud's, and Mackinac Island Carriage Tours. While not part of the Master Plan committee, this group remains motivated to support the City of Mackinac Island now and well into the future.

We appreciate all the time and energy the Master Plan Committee devoted to this important project. Fortunately, the Michigan Planning Enabling Act only requires an update every five years. We are also mindful that the goals of this policy document create a tough balancing act. Specifically, that "*supporting a thriving economy*" may be at odds with the "*challenges of development*" and "*preserving the Island's culture and history*". Maybe the words in the draft say it best: we need to "*strike a balance between historic preservation and economic development, resulting in a win-win for both*".

Of concern is the fact that the City will most likely rely on this Master Plan to implement significant zoning changes. This Master Plan proposes nine (9) zoning classifications some of which are new. There is also a suggestion to change the zoning map to alter boundaries. Between the changed definitions within existing classifications, change in boundaries and the new classifications, there may be some unintended consequences that adversely affect the owners in those areas. For example:

- Seeking a change in land zoned HB, but no explanation of what the excluded land will become, and why. Without a rational basis for doing so, it seems better to strike this until better defined.
- Seeking to expand the Shoreline Residential district without further clarification may lead to confusion. For now, it seems better to strike it until it is better defined.

ATTORNEYS & COUNSELORS AT LAW

- Changing the Commercial district to encourage residential use downtown. In reality, this may actually have the opposite effect whereby it will encourage more condominium development. Given that employee housing is the least economically viable use of commercial buildings we suggest this be removed from the Master Plan.
- Requiring new hotels to provide on-site housing for employees does not appear to be supported by any rational basis, nor does it balance the rights of owners. Again, we ask it to be removed from the draft.
- A reduction in HB seems to imply that properties currently used for hotel/boarding will become non-conforming. Again, for many parcels this may not make much sense given their historic uses. There was no rational basis included in the Master Plan to make sense as to what is driving this change.

All stakeholders, like the City, should be able to rely on a Master Plan for long term financial planning. It is extremely important, therefore, to clearly define what all interested parties should reasonably expect for the near future. This draft does not always provide the basis for its recommendations. For example, what is the basis to reduce future zoning classifications down from eleven (11) categories to nine (9) other than a desire for less economic development?

We believe this Master Plan seems to focus more on the "use" of property (and a desire to regulate use) rather than the "form" of structures. We are uncertain whether the committee or its consultants considered the concept of "form-based zoning". Attached is a good article written by the Michigan Municipal League (MML) describing the benefits of form-based zoning. In short, a more modern approach is for a city to address the "physical form" of buildings as its primary concern and the use of a structure as a secondary concern. The Master Plan as proposed seems to take just the opposite approach. For example, encouraging residential use in a commercial district, and requiring on-site housing, is completely contrary to form-based zoning.

The concept of form-based zoning is particularly relevant to the City of Mackinac Island. Because of its historical designation one would think that the "form" of a historic building would be the primary concern and what is inside merely a secondary concern.

In conclusion, we ask the City, and its Planning Commission, to put a short "hold" on adoption of this draft in order for the City to consider the opinions and recommendations outlined above. This request seems consistent with the Master Plan committee's acknowledgment that the Master Plan, "*must be supportive of the major anchors.*" These major anchors, and other property owners, believe they need further opportunity to participate in this extremely important process.

City of Mackinac Island October 3, 2024 Page 3

Please provide a copy of this correspondence to the Planning Commission for their next meeting (October 8) as I understand this issue will be on the Agenda. By copy to the City Clerk, we also ask that the City Council also be furnished with a copy.

Very truly yours,

un Mun

James J. Murray Plunkett Cooney Direct Dial 231-348-6413

JJM/tfp cc: Danielle Leach <u>clerk@cityofmi.org</u>

Open.26949.81298.35259503-1

Section IX, Itema.

WWW.PLANNINGMI.ORG



()

Issue Number 28: Form-based Codes

SmartGrowthTactics

Putting the MLULC Recommendations into Action—A How to Series for Local Leaders

RELIANCE ON DESIGN CONCEPTS AND PATTERNS TO PRESERVE COMMUNITIES

The Michigan Land Use Leadership Council (MLULC) recognizes the importance of training, education, and knowledge as the means and methods of managing land use change and community development.

The MLULC's 2003 final report includes recommendations for planning and development regulation and encourages a public education campaign that includes concepts to help citizens better understand the implications of the continuation of land use trends and the benefits of better planned development in general. Additionally, it includes the specific benefits of alternative design schemes that focus on density rather than minimum lot sizes including: density-based zoning, new urbanism, and diverse socio-economic development patterns.

()

In an effort to continue the momentum and application of the MLULC's recommendations, this issue of *Smart Growth Tactics* focuses on form-based codes (an outgrowth of new urbanism). A form-based code is a land development regulatory tool that places primary emphasis on the physical form of the built environment with the end goal of producing a specific type of "place." The base principle of form-based coding is that design is more important than use. Where conventional zoning controls land use and focuses on separating land uses, form-based coding focuses on form as it relates to streetscape and adjacent uses.

This issue will provide: an overview of the principles associated with form-based codes; a discussion on the differences between conventional zoning and form-based codes; and introduce the structure of form-based codes and the process to developing form-based codes. The article will additionally provide examples of Michigan communities utilizing formbased codes and the potential pitfalls associated with their use.

Form-based codes – new approach to zoning

FORM-BASED CODES AN EFFECTIVE TOOL FOR SMART GROWTH

As part of Smart Growth strategies, communities are examining development regulations to determine the extent to which the existing regulations may be posing an obstacle to Smart Growth. A great deal of attention is paid towards how development regulations have shaped our communities. An evaluation of development trends and the zoning requirements of many communities identified serious

problems associated with uncontrolled urban sprawl and the loss of community character in suburban communities. In many instances, conventional zoning regulations are the major contributors towards creating the sprawling, automobile-oriented environment that dominates many Michigan communities.

Zoning was created in the early 20th century as a response to problems associated with overcrowding in central cities and the intrusion of heavy industry into retail and residential areas. Developed in the later years of the industrial revolution, zoning sought



Communities such as Grand Rapids are using form-based codes to document the urban fabric of their community and develop regulations that ensure that the most valuable qualities of the community are not only retained, but that new development fits into the character of the neighborhood, as well.

> to address these problems through separating incompatible uses and limiting residential density. However, the evolution of zoning in concert with rapid suburbanization has had the effect of dispersing suburban development over large areas of land and creating a host of problems such as loss of farmland, increased environmental impacts, greater auto-dependency, inefficient provision of public services, and loss of community character within the suburbs. While there is a resurgence of interest in older, more traditional urban communities, existing zoning regulations make redevelopment of urban communities more difficult by applying suburban zoning standards.

MICHIGAN ASSOCIATION OF PLANNING-MAKING GREAT PLACES HAPPEN



A new urbanist development in Beverly Hills, Michigan includes traditional homes on small lots and pedestrian-oriented streetscape.

Larger setbacks and excessive parking requirements make many cherished urban buildings and spaces nonconforming.

Form-based codes focus land use regulation towards creating more livable communities. The approach uses traditional community character to create and maintain a more humanscale environment. Unlike conventional zoning that focuses on separating land uses, form-based code focuses on building form as it relates to streetscape and adjacent uses. Form-based codes allow for a mixture of land uses based upon the context of building form. As a result, compatibility of uses is achieved through design and orientation, instead of strict land use separation. Where conventional zoning focuses on use and development of an individual lot, form-based codes focus on the role that individual buildings serve in shaping the public streetscape. Form-based codes rely on design concepts and patterns intended to preserve the assets of a community, creating more livable environments and spaces.

PROBLEMS WITH EUCLIDEAN ZONING

The conventional form of zoning currently used throughout Michigan and the United States is what is commonly referred to as Euclidean 2. zoning. This name is derived from the 1926 United States Supreme Court decision in *Euclid v. Ambler Realty Co.* (272 U.S. 365) to uphold the constitutional validity of zoning. Euclidean zoning has been in place in Michigan since 1921 with the City and Village Zoning Act, Public Act 207 of 1921. Enabling legislation for townships and counties soon followed in 1943.

When the city of Detroit adopted its first zoning ordinance in 1920, the city sought to address different problems than those of today. In 1920, overcrowded tenement housing and the intrusion of heavy industrial uses into commercial and light industrial areas created serious public health and welfare problems. These problems are at the root of land use separation and density limits which are the core of virtually all zoning ordinances today.

Michigan communities have experienced many changes over the past 80 years. With this, a new set of challenges in how to regulate development resurrects. Instead of concerns with overcrowding in cities, the focus is now on the negative impacts that uncontrolled sprawl has on the landscape of Michigan. And while the need to separate housing from heavy industry is still a valid concern, planners are now concerned with use-segregated suburbs, where it is not possible to walk to the corner store or for children to walk to school.

The New Urbanism movement (1980 to present) has attracted a great deal of interest in re-creating walkable, mixeduse neighborhoods. As an outgrowth of this movement, form-based codes are the latest technique to re-examine the underlying zoning principle of separating uses and instead provide new means to develop vibrant mix-use communities. This is accomplished by placing a strong focus on the creation of proper urban form, wherein a mixture of uses can flourish.

DESIGN STANDARDS AND OTHER ATTEMPTS TO IMPROVE LAND USE REGULATION

In response to the limitation of Euclidean zoning, a number of zoning techniques have been created with varied levels of success. These include mixed-use planned unit developments, cluster development, performance zoning, and design standards.

Planned unit developments (PUD) have been used for many years as an effective means of developing coordinated larger sites. (The first evidence of a PUD was created in 1949 in Prince Georges County, Maryland.) However, in many instances, what is intended to be a "mixed-use" development actually ends up being "multiple-use," where there are separate and distinct areas of land uses that are not truly integrated into a mixed-use development. The other limitation of a PUD is that it is designed primarily for the development of larger sites, and with few exceptions, is not well suited for use on individual lots in an urban environment.

Clustered open space developments have had success in preserving open space and natural features. This type of development tends to offer recreational amenities not available in conventional subdivisions. While open space developments are a significant improvement

MICHIGAN ASSOCIATION OF PLANNING-MAKING GREAT PLACES HAPPEN

۲



Design standards can improve the appearance of the building and site landscaping, but are not effective in changing the underlying form.

from conventional zoning, the developments still tend to be separated, single-use tracts of land.

Many communities have adopted design standards in a variety of forms. Some have adopted separate design guidelines or relied on the guidelines contained within the master plan. However, recent court decisions have held that a community cannot enforce requirements that are not specified in the ordinance.

Instead of guidelines, design standards for architectural and landscaping requirements are now becoming more common place within zoning ordinances. Some communities have adopted architectural regulations that require use of high-quality building materials. Others include discretionary standards whose result can be unpredictable and run the risk of inconsistent application. While these design standards have been effective in improving the appearance of buildings and landscaping, the standards fail to create meaningful change in the urban form - the end result is usually aesthetically-pleasing sprawl.

PRINCIPLES ASSOCIATED WITH FORM-BASED CODES

The Form-Based Codes Institute defines form-based codes as "[a] method of regulating development to achieve a specific urban form. Form-based codes create a predictable public realm by controlling physical form primarily, and land uses secondarily." Form-based codes go beyond conventional zoning by addressing the relationship of the building to the streetscape and the proper relationship between buildings in order to define a desired urban form.

First and foremost, form-based codes are place-based. The codes are adapted to fit the unique characteristics of a community and intended to require that new development fit within the context of the existing community and reinforce a unique sense of place.

Next, form-based codes allow for the unique ecology of a community by permitting a mixture of uses. The codes reflect the importance of the relationship between various uses and building types to one-another, as part of an integral neighborhood and overall community.

Form-based codes are purposeful and not reactive. Conventional zoning tends to be reactive in that it restricts and focuses on preventing development that would be damaging to neighboring properties or the community (i.e. zoning tells you what you cannot do). Form-based codes, on the other hand, document the desired form of development and prescribe building form requirements to achieve the desired community vision.

Form-based codes connect the urban form and land use by providing for specific building types that are suited for the appropriate land use. They also relate the use and building type to the streetscape to comprehensively address the desired urban form for the neighborhood.

Form-based codes provide for development that is compact, mixeduse, and pedestrian friendly to create livable neighborhoods and healthy vibrant communities.



Farmington has adopted a form-based code as part of the central business district that reflects the traditional urban fabric that the community values.

SMART GROWTH TACTICS - DECEMBER 2006

Section IX, Itema

And finally, form-based codes are graphic and designed to be easy to use and understand.

KEY DIFFERENCES BETWEEN CONVENTIONAL ZONING AND FORM-BASED CODES

- 1. Conventional zoning is use-based, with a community divided into zoning districts which segregate land uses. Form-based codes de-emphasize use and divide a community into neighborhoods or specific street corridors, that have a distinct and consistent character, while allowing a mixture of compatible uses.
- 2. Conventional zoning attempts to create uniformity throughout a district by applying uniform intensity parameters such as setback, height, density, and floor area ratios. Form-based codes embrace diversity in neighborhoods by reflecting different standards for different types of buildings. Because use and building type are tied together, the standards ensure the building form relates properly to the streetscape and adjacent uses.
- 3. Where conventional zoning focuses on use and dimensional requirements, form-based codes focus more on the building form and how it relates to the public streetscape. In order to define the streetscape, form-based codes often prescribe build-to-lines where buildings are required to be set a specific distance from the front

Conventional Zoning

Operations FORM FORM USE Focused on use

lot line. Conventional zoning uses minimum setbacks to create

building envelopes; however, the ultimate location and form of the building within the envelope is unpredictable. As a result, conventional zoning has a primary focus on the lot and pays little to no attention to the streetscape. Form-based codes take a more holistic approach by considering the building form as it relates to the streetscape.

window articulation and treatment at the corner.

4. Conventional zoning has limited ability to effect change, as it tends to prohibit development that is determined to be inappropriate. Form-based codes are more

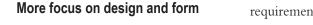
prescriptive and do a better job of describing the desired urban form. The result is the development of a neighborhood that encourages pedestrian activity, social interaction, and local investment.

WHAT IS REGULATED

An underlying premise of form-based codes is that the public realm (i.e. the streetscape) is defined by the buildings that line it. Because of this, building placement and site orientation are paramount in the form-based code. The front building line location is based upon the type of street frontage. In a traditional downtown setting, there would be a "zero front lot line" or "build-to" requirement with all parking required to be at the rear of the building. In a residential neighborhood, there would be a requirement that the front of a residence be placed at a specific setback from the front lot line.

Once the streetscape has been defined by the building placement, the building elements can be considered to ensure that the building relates properly to the streetscape and adjacent buildings. In a business district, this would include requirements for doors and windows

4



USE

MICHIGAN ASSOCIATION OF PLANNING-MAKING GREAT PLACES HAPPEN

MAPDEC2006.indd 10

1/16/2007 2:31:02

Form-Based Codes

Operations



Example of a mixed-use building with retail on the first floor and residential on

the upper floors. Specific design elements for retail along the sidewalk include

along the sidewalk, window articulation on upper floors, building expression lines, and other details such as cornices. In residential areas these may be requirements for front porches or a limitation on front-loaded garages.

While uses are secondary to building form, they are nonetheless still important. Similar to a conventional zoning ordinance, different uses are allowed in each zone or district. Form-based codes allow a greater mixture of uses, but tie the use to the required building form. Unlike most conventional zoning ordinances, form-based codes also regulate use on the vertical plane. In a downtown setting, there may be a requirement for retail uses on the first floor and an allowance for residential or office on upper floors. There may also be a requirement along a downtown "Main Street" for mandatory retail frontages on the first floor to create a strong synergy between retail uses and an interesting environment for shoppers.

Form-based codes also contain regulations for accessory structures and uses. This includes specific requirements for the placement and design of parking lots. Other elements such as accessory buildings, loading areas, waste receptacles, screening walls, landscaping, and lighting are also addressed.

Another major improvement in the form-based code approach is that it goes beyond just regulating the site, by tying together the site and the public realm (i.e. the streetscape). Building regulations relate to design requirements for streets, sidewalks, onstreet parking, street trees, and public spaces such as plazas.

An important aspect of a form-based code is that all of the regulations be tied together. The use is tied directly to the building type. The building type in-turn dictates form and building elements. The building form also relates to the street frontage, tying all of the elements together.

HOW FORM-BASED CODES ARE STRUCTURED

The form-based code is based upon a regulating plan. A regulating plan is analogous with and functions similarly to a zoning map, except that it provides a greater amount of specificity to the street types, block dimensions, and building lines. Regulating plans may also indicate the locations for parks, squares, and plazas. For downtown shopping districts, the regulatory plan may indicate a mandatory retail frontage.

The zone on the regulating plan permits specific uses and corresponding building types. Building types may include single family dwellings, townhouses, live-work units, retail buildings, and others. The underlying principle is that the use, building, and street are interrelated.

Based upon the zone and the building type proposed, there are specific placement and building envelope requirements. These graphically depict building lines, setbacks, building height, and parking lot location. These requirements can be compared to the schedule of area and bulk requirements in a conventional zoning ordinance, except that they rely more on graphics to depict requirements and tend to be more prescriptive (e.g., building lines state exactly where the front of the building is required to be placed, instead of stating minimum setbacks). Building height is often defined in both minimum and maximum measurements to ensure that the building is tall enough to define the streetscape, but not so tall that they overwhelm other buildings.

Building elements are required relative to the type of building proposed. These include standards for building materials, doors and windows, building expression lines, front porches, etc. Note that most form-based codes do not regulate architecture – if the building has the proper form, then the architectural style of the building is less important. However, it may be appropriate to include architectural regulations in a

۲

POTENTIAL PITFALLS WITH FORM-BASED CODES

While form-based codes are effective tools that can help realize a community's vision, they are not a panacea that will cure all problems. There are some limitations of formbased codes and some problems that the codes may present to local communities:

Form-based codes tend to cost two to four times that of a conventional zoning ordinance. This is because of the upfront effort required to complete a detailed inventory of the community's existing urban form, the additional public involvement, and design work that goes into creating the regulating plan and the code.

Form-based codes require an illustrative regulating plan that is often based upon some form of urban design plan. This type of plan tends to be more involved than a zoning map.

Since Michigan streets are often regulated by separate authorities, there may be limited ability for a form-based code to regulate existing public streets. This may be more of a problem in townships, where all of the roads fall under the jurisdiction of the road commission, and less of a problem in cities that control their own city streets.

Form-based codes are prescriptive and very rigid, which may be viewed by developers as a limitation on what they can do with their property and a limitation on an architect's creativity.

There is a lack of specific enabling legislation as the Michigan Zoning Enabling Act (Public Act 110 of 2006) does not specifically provide for form-based codes. However, these types of codes are being developed throughout the United States and in other states, without specific enabling legislation.

A criticism of new-urbanism (which formbased codes are closely tied to) is that it is not environmentally sensitive; however, by developing more compact communities, the amount of land consumed by urban sprawl and dependence on the automobile is reduced. And unlike much of the newurbanist developments that are "new towns," advocates of form-based codes have used form-based codes more as a tool to facilitate infill and redevelopment within existing urban communities.

MAPDEC2006.indd 11

How do formbased codes work in the real world?

Form-based codes have been adopted by communities throughout the country. Some applications in Michigan are as follows:

Downtown Farmington: As part of the City of Farmington's Downtown Development Plan, there is a detailed urban design plan that includes specific downtown design standards. The city wanted to promote redevelopment within the existing downtown while ensuring that the zoning regulations would be reflective of the existing community character and the recommendations of the plan.

A form-based code was prepared for the Downtown Zoning District to encourage redevelopment that embraces the historic character of Farmington, including traditional storefronts and a pedestrian scale environment. The form-based code requires buildings be built to the front lot line and parking lots be located in the rear. In order to maintain a well-defined streetscape, maximum and minimum building heights are included. Detailed building design standards to ensure that buildings relate properly to the streetscape at a pedestrian scale are included. Not only does the ordinance permit a vertical mixture of uses, but it builds in incentives to encourage mixed-use developments.

Genoa Town Center. As part of its master plan, Genoa Township identified a location for a new Genoa Town Center. The new town center location was centered on one



A form-based code was developed for Downtown Farmington to encourage infill development while preserving the traditional pedestrian-friendly character of the city.

of the few remaining large vacant areas along the Grand River Avenue corridor between Brighton and Howell. The township wanted to see a high quality, mixed-use development for this site that would create a new town center and also serve as a catalyst for redevelopment of the older commercial properties in the immediate area. As part of the master plan process, the township developed a detailed urban design plan for the new town center area.

The Genoa Town Center is planned to become a mixed-use town center with local businesses, neighborhood service establishments, and traditional residential neighborhoods. Residential uses will provide a variety of housing types including apartments

on upper floors above commercial uses, traditional townhouses, and single family homes on smaller lots. This area will be integrated into a pedestrian-friendly, walkable area with sidewalks connecting all uses and community parks and plazas.

To implement the Genoa Town Center, a form-based code overlay zoning district was adopted that requires all new development to follow strict requirements for a more traditional form of development that is more characteristic of a small town. The overlay zone not only allows for a mixture of uses, but has incentives to encourage truly integrated mixed-use development. The overlay zone includes building placement requirements that create traditional, pedestrian-friendly streetscapes and reduce the dominance of the automobile. It also includes detailed design standards for buildings, streetscapes, and public open spaces.

Grand Rapids: The City of Grand Rapids is nearing completion of an ambitious project to convert its 1967 zoning ordinance to a modern form-based code. It was clear that simply updating the original ordinance would not further the goals of the city's new Master Plan: a Plan that emphasizes neighborhood preservation while transforming the landscape

۲

in critical areas.

An extensive public outreach effort revealed the desire of neighborhood groups, business associations, and others, to develop flexible, user-friendly land use regulations. Accordingly, the code includes a number of unique elements: increased use of administrative approvals, flexible nonconforming use and building regulations,



and incentives for quality design and development.

The language of form-based codes is developed with an eye toward the specific physical plan. This includes a broad range of regulations that encompass building alignment toward the street (setbacks, building orientation), spaces between buildings (side setbacks, separation between disparate uses), and heights, each of which can be described in ranges of acceptable values.

This effort represents the most significant attempt to introduce form-based codes for a city the size of Grand Rapids in the state of Michigan, and in much of the country as well.

IS A FORM-BASED CODE RIGHT FOR YOUR COMMUNITY?

Form-based codes can be an effective tool that can be used in most communities. Some communities are appropriate for a communitywide form-based code, while others should utilize this new technique for certain subareas. Most importantly, the community must have a commitment to create a better place and undergo the process of gaining consensus on the desired urban form of the community. Form-based codes can be an effective tool in

MAPDEC2006.indd 12

((()

۲

form-based code for a historic district.

Because building form and streetscape are interrelated, form-based codes include requirements for the streetscape, such as on-street parking, sidewalk width, and street trees.

Form-based codes also include many of the other regulations of conventional zoning ordinances such as definitions, administrative procedures, zoning board of appeals_nonconfo

9.04.03 Neighborhood Street Frontage. Sites with frontage along Neighborhood Streets shall meet the following dimensional requirements: Lot Area/Density Single family: Minimum 5,000 square foot lot area; minimum 4,500 square feet for lots with rear alley ntial placement Townhouses: Up to 14 units per acre permitted by right, the Township Board may grant special land use approval for up to 28 units per acre. Lot Width Single family: Minimum 50-foot lot width; minimum 45 foot lot width for lots with driveway access to a rear alley Townhouses: No minimum. Front Yard Requirements Single family: Minimum 20-foot front yard setback Townhouses: Minimum 5-foot front yard setback. **Building length** Maximum 180 feet. Side Yard Single family: Minimum 5-foot side yard setback with a total of 15 feet on both sides; a total of 10 feet on both sides where garage access is from a rear alley Townhouses: No side yard between units. Minimum 15-foot setback from single family lot and 15 foot spacing between groups of buildings Rear Yard Minimum 25-foot rear yard setback for principal buildings. **Building Height** Minimum 2 stories Maximum 3 stories - not including ½ stories. Townhouse building placement Maximum 35-foot building height Accessory Buildings Detached garages and other accessory buildings shall be located in the rear vard only and shall be setback a minimum of 3 feet from the rear and side lot lines. Attached garages shall be permitted; provided the garage is setback at least 5 feet behind the front building line of the living portion of the dwelling and the gara ge wall facing the street is less than 50% of the total length of the street-facing building façade. Accessory buildings shall be subject to the regulations of section 11.04; except accessory buildings may be up to 2 stories, and 20 feet in height and may include an accessory apartment in the second floor On-street parking shall be permitted and may be credited towards Parking Lot 25 ft min rear vard Location meeting off-street parking requirements Parking shall be in the side or rear vard For single family residential, parking shall be permitted in a front yard

GENOA TOWNSHIP ZONING ORDINANCE

Genoa Town Center Overlay District

appeals, nonconforming, etc.

HOW APPROVALS ARE PROCESSED

Because the regulating plan sets forth detailed and predictable building form requirements, approvals that are in accordance with the regulating plan can be approved administratively. This is possible because the unpredictability and greater discretion typically involved with conventional zoning does not exist with form-based codes. The idea is that if a developer is willing to follow all of the detailed requirements of the regulating plan and the form-based code, there should be little, if any, room for discretion, and the approval should be handled administratively. However, if the developer wants to deviate, then approval is required before the planning commission. Essentially, form-based codes make it easy to do the right thing, and harder to deviate from the code and regulating plan.

Because the regulating plan and formbased code are so detailed, the code must also anticipate situations that don't fit requirements or where unique development forms are proposed. Typically, a form-based code can allow for three levels of departure. Administrative departures would be minor in nature and can be approved as part of the administrative approval process. The authority for administrative departures needs to be specifically spelled out in the code, such as allowing the planning director to substitute landscaping in place of a screening wall. Major departures that deviate from the regulating plan would require approval by the planning commission, such as allowing a front façade that does not meet the building design requirements. This could be evaluated by the planning commission based upon a set of standards that relate to the regulatory intent. A third level of deviation should also be built into the code that requires a variance from the zoning board of appeals, such as departures from the build-to line or exceeding height

driveway; provided the garage does not project into the front yard.

limits. The variances would have to be reviewed based upon the standard tests of practical difficulty.

9-9

PROCESS IN DEVELOPING A FORM-BASED CODE

When embarking on a significant change in how a community regulates development, the first step is to have a commitment to creating better places. This should go beyond just a desire for change – the desires of the community should be articulated through the master plan or other document, such as a downtown plan, so that there is an underlying basis to move forward.

A determination needs to be made on the type of code desired and the geographic area to be covered. The form-based code could be integrated into a community-wide ordinance, or perhaps applied to a specific corridor, neighborhood, or business district.

Next, there needs to be an inventory and analysis of existing conditions to document the existing "forms" of

SMART GROWTH TACTICS - DECEMBER 2006

the community. This inventory can be fairly labor intensive and involves detailed analysis of lot widths, setbacks, building heights, etc. With a good understanding of the existing "forms" of the community, a public process should then be conducted to gain a consensus on the existing community quality that should be maintained or new ones to be achieved. This is often done through a design charrette or workshop.

From the inventory, analysis, and public process, detailed urban standards are developed for features such as streets, blocks, building placement, and land use. Building form standards will also be developed for the various building types within the community. These standards are then developed into an ordinance and applied to a regulating plan.

APPLICATIONS OF FORM-BASED CODE

Form-based codes can be applied to a variety of geographic areas, from a specific subarea, such as a downtown, to the entire community. Form-based codes can also be used as tools to preserve the character of an area or as mechanisms of change to transform an area.

The most common application of formbased codes has been to subareas. The codes are used in existing downtowns and historic districts in order to preserve and enhance the traditional character. They are also used to preserve the character of specific neighborhoods and insure that new infill development is compatible with existing homes. Additionally, they are being used as effective tools to transform outdated strip commercial corridors into new town centers.

While form-based codes have been applied most often to specific subareas, more communities are looking to adopt form-based codes on a community-wide basis. National experts in form-based code have recognized that a pure form-based approach is not going to be the best application in all areas of a community - there will still need to be zoning districts for industrial uses such as truck terminals, foundries, and hazardous uses. There may also be areas within the community that are more appropriate for automobileoriented uses such as dealerships and fast-food restaurants. For this reason, community-wide form-based codes are going to be a hybrid, with some areas regulated by form-based zoning districts and other areas by more conventional zoning districts.

Conclusion

Form-based codes are land development regulatory tools that places primary emphasis on the physical form of the built environment with the end goal of producing a specific type of 'place.' The codes assert more control over a community's form and lead to improvements in the way the community functions. For more information on form-based codes visit www.formbasedcodes.org.

By Jeffrey R. Purdy, AICP, Partner at LSL Planning, Inc.

SmartGrowthTactics

This publication was produced by the Michigan Association of Planning

Photo and graphic credits: LSL Planning, Inc.



219 South Main Street, Suite 300 Ann Arbor, MI 48104 phone: 734-913-2000 fax: 734-913-2061 web: www.planningmi.org



LSL PLANNING, INC.

Non-Profit Organization U.S. Postage PAID Permit 388 Detroit, MI $(\mathbf{\Phi})$

City Clerk

From: Sent: To: Subject: erinevashevskilaw@gmail.com Monday, October 14, 2024 10:24 AM City Clerk FW: Forest Way Project

Erin K. Evashevski

EVASHEVSKI LAW OFFICE

838 N. State Street, PO Box 373 St. Ignace, MI 49781 P: 906.643.7740 F: 906.643.1533

Disclaimer: This email may contain confidential and privileged material for the sole use of the intended recipient. Any review or distribution by others is strictly prohibited. If you are not the intended recipient, please contact the sender and delete/destroy all copies.

From: Kevin Doyle <kevin@pultefamilyfoundation.org> Sent: Sunday, October 13, 2024 5:30 PM To: erinevashevskilaw@gmail.com; Dennis Dombroski <djd@cityofmi.org> Cc: Stephen Sharkey <steve.sharkey@theinnatstonecliffe.com> Subject: Forest Way Project

Hi Erin / Dennis,

I was informed recently that the City of Mackinac Island / O'Boyle are using our land on Manor V for storing materials for the Forest Way housing project. That is completely fine, but I would respectfully request a letter from the City of Mackinac Island that holds us harmless and indemnifies us for anything that may happen in relation to your use of our land, as well as a commitment to restore the land to its previous state.

Again, I have no issues with allowing the City to use our land, but if god forbid someone gets hurt on our property, I need to be sure we will not face litigation. Additionally, I don't want to end up paying for any clean-up at the end of the project.

Please feel free to call me if you would like to discuss.

Kevin



Kevin Doyle Chief Operating Officer Pulte Family Charitable Foundation 434-841-1295

This email, including any attachments, may include privileged or confidential information. Any unauthorized review, use, or distribution is strictly prohibited and may be unlawful. If it was not intended for you, please inform the sender, and then destroy all copies of the original message.

APPLICATION FOR TEMPORARY TRAILER PERMIT

(ONE APPLICATION FOR EACH TRAILER AT EACH JOB LOCATION)

CONDITIONS OF ALL MOTOR VEHICLE PERMITS ARE SUBJECT TO CHANGE

Applicant Name: <u>ERIL BAUEL</u> Permit Fee: #15.00
Contact Name: EREL BAUCE Date: 9/20/24
Address: 5407 Buttpick Ava SE City: ACTO
State: <u>M</u> I Zip: <u>49302</u> Fax#:
Phone #: 616-633-9515 Email Address: EBAUER@MACKPACK. ENFO
Work Site/Destination: 6597 MAIN STRAFT, Machina Isuno ME 49575 Reason Trailer is Needed: STORAGE of Strangerty Strangerty
Reason Trailer is Needed: STORAGE of Statution Matterious
Trailer Description: Dark Lorsa 18' utility reasure 2550 Make Model/Description Weight
Proposed Starting & Ending Date: 10/10/24 - 3/15/25 Total Days of Usage: 156
What Boat Line & Dock: Arnol Q
Proposed Travel Route: MAINSTREET

Trailers pulled by horse and dray CANNOT EXCEED 3000 pounds

The submittal of this application does not imply approval from the City of Mackinac Island. Approved permits are based on the information provided on the application. Any use or purpose which is contrary to approved uses and purposes or violation of any other local ordinances or state law constitutes a violation of permits conditions and will be punishable as a civil infraction and revocation of the permit.

Applicants Signature:

Applications will not be submitted to City Council for approval until the fee is received.

Please visit: cityofmi.org for council dates & times.Mailing address: City of Mackinac Island, P. O. Box 455, Mackinac Island, MI, 49757Phone: 906-847-3702Fax: 906-847-6430Email: clerk@cityofmi.org

City Use: Application Received: 09/27/2024 Fee Received:Ck #:Ck #:C	
Comments: Vable for a wiks - more information	

11/8/2018

Date: 9/20/

APPLICATION FOR TEMPORARY TRAILER PERMIT (ONE APPLICATION FOR EACH TRAILER AT EACH JOB LOCATION)

CONDITIONS OF ALL MOTOR VEHICLE PERMITS ARE SUBJECT TO CHANGE

	\$15.00
Applicant Name: ERIL BAUER	Permit Fee: #15.00
Contact Name: ERIL BAUER	Date: <u>9/20/24</u>
Address: 5407 Buttp: che Ave Sk	City: ACTO
State: MI Zip: 49302 F	ax#:
Phone #: 6/6-633-9515 Email Ad	dress:EBAUER@MACKPACK. INFO
Work Site/Destination: 6597 MAINS TREET	MACKWAE ISLAND, ME 44515
Reason Trailer is Needed: STORAGE 26 S.	OUMOBELES 2
Trailer Description: BEARCAT 4PL	ACE SNOW Mobile 3250 Model/Description Weight
Proposed Starting & Ending Date: 10/10/24 - 3/	15/25 Total Days of Usage: 156
What Boat Line & Dock: <u>Arnol</u>	
Proposed Travel Route: MAINSTREE	

Trailers pulled by horse and dray CANNOT EXCEED 3000 pounds

The submittal of this application does not imply approval from the City of Mackinac Island. Approved permits are based on the information provided on the application. Any use or purpose which is contrary to approved uses and purposes or violation of any other local ordinances or state law constitutes a violation of permits conditions and will be punishable as a civil infraction and revocation of the permit.

7

Applicants Signature:

Applications will not be submitted to City Council for approval until the fee is received.

Please visit: cityofmi.org for council dates & times.Mailing address: City of Mackinac Island, P. O. Box 455, Mackinac Island, MI, 49757Phone: 906-847-3702Fax: 906-847-6430Email: clerk@cityofmi.org

City Use: Application Received: 09/27/2024 Fee Received: Ck #: Date of Action on Application: 10/02/2024 Approved: Denied: By: CMUMEIL Comments:	
	11/9/2018

.....

11/8/2018

_Date: <u>9/20/24</u>

City Clerk

From: Sent: To: Subject: Erik Bauer <ebauer@mackpack.info> Thursday, October 3, 2024 11:25 AM City Clerk Re: Trailer Permit Questions

Answered in line below.

On Thu, Oct 3, 2024 at 11:21 AM City Clerk <<u>clerk@cityofmi.org</u>> wrote:

Hello Eric,

Your trailer permits were tabled at yesterday's Council meeting as the Council had a few questions.

- 1. Do you own the property that they will be stored on? Yes, family owned.
- 2. The trailers cannot be parked near the road, could you please give a description of where the trailers will be parked? They will be parked between the small yellow house and the shed.
- 3. What are the building materials for, and what location / building will they be used on? Both yellow houses and the shed.

If you can let me know, that would be helpful. Your permits will be re-submitted to the October 16th Council meeting.

Danielle Leach

City Clerk

City of Mackinac Island

P.O. Box 455

Mackinac Island, MI 49757

Phone: (906) 847 - 3702

Fax: (906) 847 - 6430

Permit No. 24-233

APPLICATION FOR TEMPORARY MOTOR VEHICLE PERMIT (ONE APPLICATION FOR EACH VEHICLE AT EACH JOB LOCATION)

(ONE AFFLICATION FOR EACH VEHICLE AT EACH JOB LOCATION)

CONDITIONS OF ALL MOTOR VEHICLE PERMITS ARE SUBJECT TO CHANGE

Applicant Name: BELONGA EXCAVATING			Permit Fee:		
Contact Name: CHAD BELON	GA			Date:	9/26/2024
Address: 903 CHURCH STRE	ET			City:ST. IGNACE	
State: MI	Zip: <u>49781</u>		Fax#:		
Phone #: 906-643-7660		Email Ac	ldress:	belongaexcavating@o	utlook.com
Work Site: ANDREW DOUD	1274 MISS	ION STRE	ET		
Reason Vehicle is Needed:	EXCAVATE	FOUNDA	TION		
Vehicle Description:				10 YD DUMI	P TRUCK #03
Make				Model/Description	
Proposed Starting & Ending I	Date: WEEK	OF 11/4/2	4	_ Total Days of Usage	: 1 WEEK
What Boat Line & Dock:AR		GHT			
Proposed Travel Route:	M BRITISH	LANDING	to joe	3 SITE	

The submittal of this application does not imply approval from the City of Mackinac Island. Approved permits are based on the information provided on the application. Any use or purpose which is contrary to approved uses and purposes or violation of any other local ordinances or state law constitutes a violation of permits conditions and will be punishable as a civil infraction and revocation of the permit.

Applicants Signature: ______

Date: 9/26/2024

Applications will not be submitted to City Council for approval until the fee is received.

Please visit: cityofmi.org for council dates & timesMailing address: City of Mackinac Island, P. O. Box 455, Mackinac Island, MI, 49757Phone: 906-847-3702Fax: 906-847-6430Email: clerk@cityofmi.org

City Use: Application Received: 09 26 2024	Fee Received:	Ck #:
Date of Action on Application: 10.2.24 Approved:	Denied:	By: <u>Council</u>
Comments: Table for 2 WKs		

(11/8/2018)

3-tmvp

Permit No. 24-234

APPLICATION FOR TEMPORARY MOTOR VEHICLE PERMIT (ONE APPLICATION FOR EACH VEHICLE AT EACH JOB LOCATION)

CONDITIONS OF ALL MOTOR VEHICLE PERMITS ARE SUBJECT TO CHANGE

Applicant Name: BELONGA	EXCAVATING		Permit Fee:	
Contact Name: CHAD BELON	IGA		Date:	9/26/2024
Address: 903 CHURCH STRE	ET		City: ST. IGNACE	·,
State: MI	Zip: 49781	Fax#:		
Phone #: 906-643-7660]	Email Address:	belongaexcavating@o	utlook.com
Work Site: ANDREW DOUL	0 1274 MISSIC	ON STREET		
Reason Vehicle is Needed:	EXCAVATE	FOUNDATION		
Vehicle Description:			10 YD DUM Model/Description	P TRUCK #00
Proposed Starting & Ending I	Date: WEEK C	DF 11/4/24	Total Days of Usag	e: 1 WEEK
What Boat Line & Dock:AF	RNOLD FREIG	нт		
Proposed Travel Route: FRC	M BRITISH LA	ANDING TO JOI	B SITE	

The submittal of this application does not imply approval from the City of Mackinac Island. Approved permits are based on the information provided on the application. Any use or purpose which is contrary to approved uses and purposes or violation of any other local ordinances or state law constitutes a violation of permits conditions and will be punishable as a civil infraction and revocation of the permit.

Applicants Signature: TRochusto

Date: 9/26/2024

Applications will not be submitted to City Council for approval until the fee is received.

Please visit: cityofmi.org for council dates & times Mailing address: City of Mackinac Island, P. O. Box 455, Mackinac Island, MI, 49757 **Phone:** 906-847-3702 Fax: 906-847-6430 **Email:** clerk@citvofmi.org

City Use: Application Received: 09/26/2024	Fee Received:	Ck #:
Date of Action on Application: 10.2.24 Approved:	Denied:	By: Council
Comments:		

APPLICATION FOR TEMPORARY MOTOR VEHICLE PERMIT (ONE APPLICATION FOR EACH VEHICLE AT EACH JOB LOCATION)

CONDITIONS OF ALL MOTOR VEHICLE PERMITS ARE SUBJECT TO CHANGE

Applicant Name: BELONGA EXCAVATING		Permit Fee:		
Contact Name: CHAD BELON	IGA		Date:	9/26/2024
Address: 903 CHURCH STRE	ET		City: ST. IGNACE	
State: MI	Zip: 49781	Fax#:		
Phone #: 906-643-7660	Emai	1 Address:	belongaexcavating@o	utlook.com
Work Site: ANDREW DOUD	1274 MISSION S	TREET		
Reason Vehicle is Needed:	EXCAVATE FOUR	DATION		
Vehicle Description:			EXCAVATO	R
Make			Model/Description	
Proposed Starting & Ending I	Date: WEEK OF 11	/4/24	_ Total Days of Usag	e: 1 WEEK
What Boat Line & Dock:	NOLD FREIGHT			
Proposed Travel Route:	M BRITISH LANDI	NG TO JOE	3 SITE	

The submittal of this application does not imply approval from the City of Mackinac Island. Approved permits are based on the information provided on the application. Any use or purpose which is contrary to approved uses and purposes or violation of any other local ordinances or state law constitutes a violation of permits conditions and will be punishable as a civil infraction and revocation of the permit.

Applicants Signature:	TRE	Shusto	Date:	9/26/2024

Applications will not be submitted to City Council for approval until the fee is received.

Please visit: cityofmi.org for council dates & timesMailing address: City of Mackinac Island, P. O. Box 455, Mackinac Island, MI, 49757Phone: 906-847-3702Fax: 906-847-6430Email: clerk@cityofmi.org

City Use: Application Received: 09/26/2024	Fee Received:	Ck #:
Date of Action on Application: <u>10-2-2-4</u> Approved:	Denied:	By: Corincil
Comments:		

$a_{1}a_{2}a_{3}a_{4}a_{5}a_{5}a_{5}a_{5}a_{5}a_{5}a_{5}a_{5$	3 troup + 4-traile section X, Itema. Action Service Construction
Permit No. <u>24-248</u>	
(ONE APPLICATION FOR TEMPORARY MO (ONE APPLICATION FOR EACH VEHICLE A	
CONDITIONS OF ALL MOTOR VEHICLE PERMI	TS ARE SUBJECT TO CHANGE
Applicant Name: Harbour View Inn - Action Se Contact Name: Sam Barnwell Construct	Permit Fee: \$2,625
Contact Name: Sam Barnwell Construct	
Address: PO Box 1207	City: Mackinac Island
State: MI Zip: 49757 Fax	<i>‡</i> :
State: MI Zip: 49757 Fax Phone #: 906-430-7310 Email Address	s: sam@hishotels.com
Work Site: 7596 7th Street	
Reason Vehicle is Needed: Building of Workforce	e Housing
Vehicle Description: TBD	Telehandler
Make	_Model/Description
Proposed Starting & Ending Date: 10/14/24 - 5/9/	Total Days of Usage: 207
What Boat Line & Dock: Arnold Freight	1
Proposed Travel Route: As directed by MIPD es	SCOL
The submittal of this application does not imply approval from the are based on the information provided on the application. Any use uses and purposes or violation of any other local ordinances or stat conditions and will be punishable as a civil infraction and revocated application.	e or purpose which is contrary to approved te law constitutes a violation of permits
Applicants Signature: Sam Barnwell	Date: 9/20/24
Applications will not be submitted to City Council fPlease visit: cityofmi.org for council dates & timesMailing address: City of Mackinac Island, P. O. Box 4Phone: 906-847-3702Fax: 906-847-6430	or approval until the fee is received. 55, Mackinac Island, MI, 49757
City Use: Application Received: $9 \cdot 30 \cdot 24$ Fee Rec Date of Action on Application: $10 \cdot 2 \cdot 24$ Approved: Comments: $4able$ for 2 weeks	Denied:By: Council

= 175 2 C · 3

Permit No. <u>24-249</u> APPLICATION FOR TEMPORARY MOTOR VEHICLE PERMIT (ONE APPLICATION FOR EACH VEHICLE AT EACH JOB LOCATION) <u>CONDITIONS OF ALL MOTOR VEHICLE PERMITS ARE SUBJECT TO CHANGE</u> Applicant Name: <u>Harbour View Inn - Johion Service</u> Construction Permit Fee: <u>\$1,050.50</u> <u>Construction</u> Date: <u>9/20/24</u>		$\leq \cdot$			#175 pe	Section X, Iten
(ONE APPLICATION FOR EACH VEHICLE AT EACH JOB LOCATION) CONDITIONS OF ALL MOTOR VEHICLE PERMITS ARE SUBJECT TO CHANGE Applicant Name: Harbour View Inn - Action Service Permit Fee: \$ 1,050.00 Contact Name: Sam Barnwell Construction Date: 9/20/24 Address: PO Box 1207 City: Mackinac Island State: MI Zip: 49757 Fax#: Phone #: 906-430-7310 Email Address: sam@hishotels.com Work Site: 7596 7th Street Email Address: sam@hishotels.com Pohone #: 906-430-7310 Email Address: model/Description Work Site: 7596 7th Street Milling of Workforce Housing Poumpster Proposed Starting & Ending Date: 10/20 - 5/1/25 Total Days of Usage: 6 Dumps What Boat Line & Dock: Arnold Freight - BL Dock Stale State S	Permit No. <u>24 - 249</u>		Bun	psters	175×6=	Section X, Iten
Applicant Name: Harbour View Inn - Action Service Permit Fee: \$ 1,050 ° Contact Name: Sam Barnwell Construction Date: 9/20/24 Address: PO Box 1207 City: Mackinac Island State: MI Zip: 49757 Fax#: Phone #: 906-430-7310 Email Address: sam@hishotels.com Work Site: 7596 7th Street sam@hishotels.com Work Site: 7596 7th Street Dumpster Proposed Starting & Ending Date: 10/20 - 5/1 25 Total Days of Usage: 6 Dumps What Boat Line & Dock: Arnold Freight - BL Dock 10/20 - 5/1 25 10/20 - 10						x_{1} $x_{2} = -\theta_{1} \frac{\theta_{1}}{\theta_{1}}$
Address: PO Box 1207 City: Mackinac Island State: MI Zip: 49757 Fax#: Phone #: 906-430-7310 Email Address: sam@hishotels.com Work Site: 7596 7th Street sam@hishotels.com Work Site: 7596 7th Street Dumpster Reason Vehicle is Needed: Building of Workforce Housing Model/Description Vehicle Description: TBD Dumpster Make Indel/Description Model/Description Proposed Starting & Ending Date: 10/20 - 5/1 25 Total Days of Usage: 6 Dumps What Boat Line & Dock: Arnold Freight - BL Dock Model/Description 10/20 - 10000000000000000000000000000000000	CONDITIONS OF ALL	MOTOR VEHICL	E PERMITS	ARE SUBJECT	TO CHANGE	
Address: PO Box 1207 City: Mackinac Island State: MI Zip: 49757 Fax#: Phone #: 906-430-7310 Email Address: sam@hishotels.com Work Site: 7596 7th Street sam@hishotels.com Work Site: 7596 7th Street Dumpster Reason Vehicle is Needed: Building of Workforce Housing Model/Description Vehicle Description: TBD Dumpster Make Indel/Description Model/Description Proposed Starting & Ending Date: 10/20 - 5/1 25 Total Days of Usage: 6 Dumps What Boat Line & Dock: Arnold Freight - BL Dock Model/Description 10/20 - 10000000000000000000000000000000000	Applicant Name: Harbour V	/iew Inn-A	ction Ser	vice Pern	nit Fee: \$,050.00
Address: PO Box 1207 City: Mackinac Island State: MI Zip: 49757 Fax#: Phone #: 906-430-7310 Email Address: sam@hishotels.com Work Site: 7596 7th Street sam@hishotels.com Work Site: 7596 7th Street Dumpster Reason Vehicle is Needed: Building of Workforce Housing Model/Description Vehicle Description: TBD Dumpster Make Indel/Description Model/Description Proposed Starting & Ending Date: 10/20 - 5/1 25 Total Days of Usage: 6 Dumps What Boat Line & Dock: Arnold Freight - BL Dock Model/Description 10/20 - 10000000000000000000000000000000000	Contact Name: Sam Barnw	/ell	Constru	iction	Date: 9/20)/24
Work Site: 7596 7th Street Reason Vehicle is Needed: Building of Workforce Housing Vehicle Description: TBD Make Proposed Starting & Ending Date: 10/20 - 5/1/25 What Boat Line & Dock: Arnold Freight - BL Dock	Address: PO Box 1207		÷	_{City:} Mac	kinac Isla	Ind
Work Site: 7596 7th Street Reason Vehicle is Needed: Building of Workforce Housing Vehicle Description: TBD Make Proposed Starting & Ending Date: 10/20 - 5/1/25 What Boat Line & Dock: Arnold Freight - BL Dock	State: MI	zip: 49757	Fax#:			
Work Site: 7596 7th Street Reason Vehicle is Needed: Building of Workforce Housing Vehicle Description: TBD Make Proposed Starting & Ending Date: 10/20 - 5/1/25 What Boat Line & Dock: Arnold Freight - BL Dock	Phone #: 906-430-7310	Emai	Address:	sam@hisł	notels.cor	n
TBD Dumpster Make Model/Description Proposed Starting & Ending Date: 10/20 - 5/1/25 Total Days of Usage: 6 Dumps What Boat Line & Dock: Arnold Freight - BL Dock	Work Site: 7596 7th Stree	et				
TBD Dumpster Make Model/Description Proposed Starting & Ending Date: 10/20 - 5/1/25 Total Days of Usage: 6 Dumps What Boat Line & Dock: Arnold Freight - BL Dock	Reason Vehicle is Needed: Bu	ilding of Wo	rkforce	Housing		(Ne)
Make Model/Description Proposed Starting & Ending Date: 10/20 - 5/1/25 Total Days of Usage: 6 Dumps What Boat Line & Dock: Arnold Freight - BL Dock		201 ⁻³				λ.
What Boat Line & Dock: Arnold Freight - BL Dock	Make					
What Boat Line & Dock: Arnold Freight - BL Dock Proposed Travel Route: As directed by MIPD escort	Proposed Starting & Ending Dat	te: 10/20 - 5/	1/25	Total Days of	of Usage: 6	Dumps
Proposed Travel Route: As directed by MIPD escort	What Boat Line & Dock: Arno	old Freight -	BL Doc	k		
	Proposed Travel Route: As di	rected by M	IPD esc	ort	ی ^د ا	

The submittal of this application does not imply approval from the City of Mackinac Island. Approved permits are based on the information provided on the application. Any use or purpose which is contrary to approved uses and purposes or violation of any other local ordinances or state law constitutes a violation of permits conditions and will be punishable as a civil infraction and revocation of the permit.

Applicants Signature: _____Sam Barnwell

Date: 9/20/24

Applications will not be submitted to City Council for approval until the fee is received.

Please visit: cityofmi.org for council dates & times Mailing address: City of Mackinac Island, P. O. Box 455, Mackinac Island, MI, 49757 Email: clerk@cityofmi.org **Phone:** 906-847-3702 **Fax:** 906-847-6430

City Use: Application Received: 9.30.24	Fee Received:	Ck #:
Date of Action on Application: $10.2.24$ Approved:	Denied:	By: Council
Comments:		

APPLICATION FOR TEMPORARY MOT (ONE APPLICATION FOR EACH VEHICLE AT	
CONDITIONS OF ALL MOTOR VEHICLE PERMITS	SARE SUBJECT TO CHANGE
Applicant Name: Harbour View Inn - Action S	Permit Fee: \$175
Contact Name: Sam Barnwell	Date: 9/20/24
Address: PO Box 1207	City: Mackinac Island
State: MI Zip: 49757 Fax#:	
Phone #: 906-430-7310 Email Address:	sam@hishotels.com
Work Site: 7596 7th Street	
Reason Vehicle is Needed: Building of Workforce	Housing
Vehicle Description: TBD	Cement truck
Make	Model/Description
Proposed Starting & Ending Date: TBD after 10/20	Total Days of Usage: 1-3
What Boat Line & Dock: N/A	1 X 1 -
Proposed Travel Route: As directed by MIPD eso	cort - Sewer plant to site
The submittal of this application does not imply approval from the C are based on the information provided on the application. Any use c uses and purposes or violation of any other local ordinances or state conditions and will be punishable as a civil infraction and revocation	or purpose which is contrary to approved law constitutes a violation of permits n of the permit.
Applicants Signature: <u>Sam Barnwell</u>	Date: 9/20/24

Applications will not be submitted to City Council for approval until the fee is received.

Please visit: cityofmi.org for council dates & timesMailing address: City of Mackinac Island, P. O. Box 455, Mackinac Island, MI, 49757Phone: 906-847-3702Fax: 906-847-6430Email: clerk@cityofmi.org

City Use: Application Received: 10 9.30. 24 Fee Received:	Ck #:
Date of Action on Application: 10.2.24 Approved: Denied:	By: Council
Comments:	

APPLICATION F				Г
(ONE APPLICATION	FOR EACH T	RAILER AT EACH JOB	LOCATION)	
CONDITIONS OF ALL MC	TOR VEHICI	LE PERMITS ARE SUBJ	ECT TO CHAN	GE
Applicant Name: Harbour Vie Contact Name: Sam Barnwel	w Inn -	tetim Service	_Permit Fee:	\$15
Contact Name: Sam Barnwell		Construction		0/24
Address: PO Box 1207		City: Mad	ckinac Isla	and
State: MI Zip: 4	9757	Fax#:		
		l Address: sam@h	ishotels.c	om
Work Site/Destination: 7596 7th	1 Street			
Reason Trailer is Needed: Move	debre of	f and materials	on island	
Trailer Description:	Dι	Imp Trailer 1		
Make		Model/Description		Weight
Proposed Starting & Ending Date:	10/14/24	- 5/9/25 Total Da	ys of Usage:	207
What Boat Line & Dock: Arnold	Freight			
Proposed Travel Route: As mov	ed by Dr	ау	-	

Trailers pulled by horse and dray CANNOT EXCEED 3000 pounds

The submittal of this application does not imply approval from the City of Mackinac Island. Approved permits are based on the information provided on the application. Any use or purpose which is contrary to approved uses and purposes or violation of any other local ordinances or state law constitutes a violation of permits conditions and will be punishable as a civil infraction and revocation of the permit.

Sam Barnwell

Date: 9/20/24

Applications will not be submitted to City Council for approval until the fee is received.

Please visit: cityofmi.org for council dates & times.Mailing address: City of Mackinac Island, P. O. Box 455, Mackinac Island, MI, 49757Phone: 906-847-3702Fax: 906-847-6430Email: clerk@cityofmi.org

City Use: Application Received: <u>9.30.24</u> Date of Action on Application: <u>10.2.24</u> Approved	Fee Received:	Ck#: By:Council
Comments:		

APPLICATION FOR TEMPORARY TRAILER PERMIT (ONE APPLICATION FOR EACH TRAILER AT EACH JOB LOCATION) CONDITIONS OF ALL MOTOR VEHICLE PERMITS ARE SUBJECT TO CHANGE Applicant Name: Harbour View Inn - Action Service Permit Fee: \$15 Construction Contact Name: Sam Barnwell Date: 9/20/24 Citv: Mackinac Island Address: PO Box 1207 Zip: 49757 State: MI Fax#: Email Address: sam@hishotels.com Phone #: 906-430-7310 Work Site/Destination: 7596 7th Street Reason Trailer is Needed: Move debre off and materials/supplies on island **Box Trailer 3** Trailer Description: Model/Description Weight Make Proposed Starting & Ending Date: 10/14/24 - 5/9/25 Total Days of Usage: 207 What Boat Line & Dock: Arnold Freight Proposed Travel Route: As moved by Dray

Trailers pulled by horse and dray CANNOT EXCEED 3000 pounds

The submittal of this application does not imply approval from the City of Mackinac Island. Approved permits are based on the information provided on the application. Any use or purpose which is contrary to approved uses and purposes or violation of any other local ordinances or state law constitutes a violation of permits conditions and will be punishable as a civil infraction and revocation of the permit.

Applicants	Signature:
T IN PILOUILO	CILLICOL OI

Sam Barnwell

Date: 9/20/24

Applications will not be submitted to City Council for approval until the fee is received.

Please visit: cityofmi.org for council dates & times.Mailing address: City of Mackinac Island, P. O. Box 455, Mackinac Island, MI, 49757Phone: 906-847-3702Fax: 906-847-6430Email: clerk@cityofmi.org

City Use: Application Received: 9.30. 24	Fee Received:	Ck #:
Date of Action on Application: <u>10.2.24</u> Approved	l: Denied: H	sy: Council
Comments:		

APPLICATION FOR TEMPORARY TRAILER PERMIT (ONE APPLICATION FOR EACH TRAILER AT EACH JOB LOCATION) CONDITIONS OF ALL MOTOR VEHICLE PERMITS ARE SUBJECT TO CHANGE Applicant Name: Harbour View Inn - Action Service Permit Fee: \$15 Date: 9/20/24 Contact Name: Sam Barnwell Construction City: Mackinac Island Address: PO Box 1207 Zip: 49757 State: MI Fax#: Email Address: sam@hishotels.com Phone #: 906-430-7310 Work Site/Destination: 7596 7th Street Reason Trailer is Needed: Move debre off and materials/supplies on island **Box Trailer 2** Trailer Description: Model/Description Weight Make Proposed Starting & Ending Date: 10/14/24 - 5/9/25 Total Days of Usage: 207 What Boat Line & Dock: Arnold Freight Proposed Travel Route: As moved by Dray

Trailers pulled by horse and dray CANNOT EXCEED 3000 pounds

The submittal of this application does not imply approval from the City of Mackinac Island. Approved permits are based on the information provided on the application. Any use or purpose which is contrary to approved uses and purposes or violation of any other local ordinances or state law constitutes a violation of permits conditions and will be punishable as a civil infraction and revocation of the permit.

Ann	licants	Sign	ature.
Thh	noants	DIZIL	aimv.

Sam Barnwell

Date: 9/20/24

Applications will not be submitted to City Council for approval until the fee is received.

Please visit: cityofmi.org for council dates & times.Mailing address: City of Mackinac Island, P. O. Box 455, Mackinac Island, MI, 49757Phone: 906-847-3702Fax: 906-847-6430Email: clerk@cityofmi.org

City Use: Application Received: $9 \cdot 30 \cdot 24$ Date of Action on Application: $10 \cdot 2 \cdot 24$ Approved	Fee Received:	Ck #: By:Council
Comments:		

APPLICATION FOR TEMPORARY TRAILER PERMIT (ONE APPLICATION FOR EACH TRAILER AT EACH JOB LOCATION) CONDITIONS OF ALL MOTOR VEHICLE PERMITS ARE SUBJECT TO CHANGE Applicant Name: Harbour View Inn - Actim Service Permit Fee: \$15 Date: 9/20/24 Contact Name: Sam Barnwell Construction City: Mackinac Island Address: PO Box 1207 Zip: 49757 State: MI Fax#: Email Address: sam@hishotels.com Phone #: 906-430-7310 Work Site/Destination: 7596 7th Street Reason Trailer is Needed: Move debre off and materials/supplies on island **Box Trailer 1** Trailer Description: Model/Description Weight Make Proposed Starting & Ending Date: 10/14/24 - 5/9/25 Total Days of Usage: 207 What Boat Line & Dock: Arnold Freight Proposed Travel Route: As moved by Dray

Trailers pulled by horse and dray CANNOT EXCEED 3000 pounds

The submittal of this application does not imply approval from the City of Mackinac Island. Approved permits are based on the information provided on the application. Any use or purpose which is contrary to approved uses and purposes or violation of any other local ordinances or state law constitutes a violation of permits conditions and will be punishable as a civil infraction and revocation of the permit.

Ann	licants	Signature:
ADD.	licalits	Signature.

Sam Barnwell

Date: 9/20/24

Applications will not be submitted to City Council for approval until the fee is received.

Please visit: cityofmi.org for council dates & times.Mailing address: City of Mackinac Island, P. O. Box 455, Mackinac Island, MI, 49757Phone: 906-847-3702Fax: 906-847-6430Email: clerk@cityofmi.org

City Use: Application Received: $9 \cdot 30 \cdot 24$ Fee Received Date of Action on Application: $10 \cdot 2 \cdot 24$ Approved: Deni	
Comments:	

City Clerk

From:	Sam Barnwell <sam@hishotels.com></sam@hishotels.com>
Sent:	Saturday, September 28, 2024 7:11 PM
To:	City Clerk
Subject:	HVI Housing Vehicle Permits
Attachments:	Housing Vehicle Permit - Telehandler.pdf; Housing Vehicle Permit - Dumpsters.pdf; Housing Vehicle Permit - Cement.pdf; Housing Trailer Permit - Dump 1.pdf; Housing
	Trailer Permit - Box 3.pdf; Housing Trailer Permit - Box 2.pdf; Housing Trailer Permit - Box 1.pdf
	Box 1.pdf

Danielle

Here is a batch of vehicle and trailer permits for the Harbour View Housing build on 7th Street. I will be sending a separate batch for the hotel as they are almost identical just 1 more vehicle at the hotel and different address and dates. Please let me know if you see I calculated the rates incorrectly and I can adjust the check.

Sam Barnwell

Chief Development Officer Hotel Investment Services

www.his-corp.com

mobile. 906-430-7310 email. sam@hishotels.com 3150 Livernois - Suite 260 Troy, MI, 48083, USA

STATEMENT OF CONFIDENTIALITY: This email message, including any attachments, is for the sole use of the intended recipient(s) and may include privileged or otherwise confidential information. Any unauthorized review, forwarding, printing, copying, use, disclosure or distribution is strictly prohibited and may be unlawful. If you received this message in error or have reason to believe you are not the intended recipient, please contact the sender by reply email and destroy all copies of the original message.

Section X, Itemc.

SEWER LINE AGREEMENT

THIS AGREEMENT has been entered into on this 7th day of October 2024, by and between <u>GHMI Resort Holdings, LLC, a Delaware limited liability company as owner of Grand Hotel</u>, whose address is 286 Grand Ave, Mackinac Island, Michigan 49757 (the "Developer"), and <u>CCHVI Housing, LLC</u>, Owners of the real property whose address is <u>7596 7th Street</u>, <u>Mackinac Island</u>, <u>MI 49757</u> (the "Owner").

WHEREAS, the Developer has established a sewer line (the "Sewer Line") under and across certain parts of Mackinac Island; and

WHEREAS, the Owner desires to connect his property (the "Facility") to the Sewer Line; and

WHEREAS, the Developer desires to allow the Owner to connect to the Sewer Line pursuant to a Payback Agreement between the Developer and the Mackinac Island State Park Commission and under the terms and conditions contained herein;

NOW THEREFORE, IT IS AGREED by and between the parties as follows:

- The Owner covenants and agrees to pay to the Developer a yearly maintenance fee (the "Yearly Maintenance Fee") which will be calculated as follows: the total yearly cost incurred to operate, maintain and repair (including reconstruction) the Sewer Line (as determined by the Developer), plus a reasonable administrative charge, multiplied by the number of persons the Facility was designed to serve divided by 960 (the total capacity of the Sewer Line). The number of persons the Facility was designed to serve will be determined in accordance with generally accepted industry standards.
- 2. Upon receipt of a statement therefor, the Owner agrees to pay to the Developer the Yearly Maintenance Fee at the Developer's address listed above in United States currency on the date established by the Developer and the Owner will continue to make such payments each year for so long as the Owner's Facility remains connected to the Sewer Line.
- 3. The Owner covenants and agrees that the Facility to be attached to the Sewer Line will not be changed so as to place a greater burden on the Sewer Line than the anticipated usage existing as of the date of this Agreement, unless the Owner first notifies the Developer and obtains the Developer's written permission to do so. If the Developer gives its permission to the Owner, then the total number of persons at the Facility will be adjusted accordingly. The Developer may withhold its permission for any reason, including, but not limited to, the fact that the proposed change may overburden the Sewer Line.
- 4. The total capacity of the Sewer Line is 960 persons, of which capacity space for 400 persons is reserved for the Developer's exclusive use. The remaining 560-person capacity is available for hookup by various owners of Facilities on Mackinac Island. The Owner understands and agrees that in no event will the Owner (or other Owners) be permitted to hook up any Facility or an addition to any Facility which will cause the total number of persons using the Sewer Line pursuant to the Payback Agreement and this Sewer Line Agreement to exceed 560 persons.
- 5. The Owner covenants and agrees that in the event the Owner's Yearly Maintenance Fee is not paid in full within 30 days after receipt of a statement therefor, then the developer shall have a lien on the Facility, as described in Exhibit A attached hereto, which shall be superior to all other liens on the Facility. The lien created hereunder shall be discharged only by payment in full of

any unpaid Yearly Maintenance Fees then owing plus accrued interest at the rate of seven percent (7%) per annum.

- 6. The Developer shall use reasonable efforts to maintain the Sewer Line in good operating condition, but shall not be liable to Owner for any damages whatsoever for any interruption of service for any reason whatsoever.
- 7. The Developer reserves the right to dedicate the Sewer Line to public or quasi-public ownership. Upon such dedication, the Developer shall be released from any and all obligations pertaining to the Sewer Line, and the agency accepting ownership shall succeed to the Developer's rights hereunder.
- 8. This Sewer Line Agreement shall be binding upon the parties hereto and their successors, assigns, heirs, devisees and legal representatives.

IN WITNESS WHEREOF, the parties have executed this Sewer Line Agreement as of the day and year first written above.

Witnesses:

GHMI Resort Holdings, LLC,

By: Kevin Rohnstock

Its: Vice President & Assistant Secretary

CCHVI Housing, LLC., By:

By

City Clerk

From:	Sam Barnwell <sam@hishotels.com></sam@hishotels.com>
Sent:	Tuesday, October 8, 2024 8:35 AM
То:	City Clerk
Subject:	Fw: Sewer Line Agreement
Attachments:	MI DPW Sewer Line Agreement - CCHVI Housing LLC 10.4 pdf

Danielle

Can you please let Tawnya know you received the letter and those permits were approved.

Sam Barnwell Chief Development Officer Hotel Investment Services

From: Sam Barnwell <sam@hishotels.com> Sent: Monday, October 7, 2024 8:07:45 AM To: David Jurcak <djurcak@grandhotel.com>; Allen Burt <aburt@cityofmi.org>; djd@cityofmi.org <djd@cityofmi.org> Subject: Re: Sewer Line Agreement

Thank you David

@Allen here is a copy fully executed.

Sam Barnwell Chief Development Officer Hotel Investment Services



www.his-corp.com

mobile. 906-430-7310 email. sam@hishotels.com 3150 Livernois - Suite 260 Troy, MI, 48083, USA

STATEMENT OF CONFIDENTIALITY: This email message, including any attachments, is for the sole use of the intended recipient(s) and may include privileged or otherwise confidential information. Any unauthorized review, forwarding, printing, copying, use, disclosure or distribution is strictly prohibited and may be unlawful. If you received this message in error or have reason to believe you are not the intended recipient, please contact the sender by reply email and destroy all copies of the original message.

From: David Jurcak <djurcak@grandhotel.com>
Date: Saturday, October 5, 2024 at 10:36 AM
To: Sam Barnwell <sam@hishotels.com>, Allen Burt <aburt@cityofmi.org>, djd@cityofmi.org
<djd@cityofmi.org>
Subject: Sewer Line Agreement

CAUTION: EXTERNAL EMAIL

Attached is the sewer line connection agreement. Sam will need to countersign and present to the city.

Thank you.



David Jurcak President

Grand Hotel

P.O. Box 286 Mackinac Island, MI 49757 djurcak@grandhotel.com

Facebook | Twitter | Instagram | TikTok



Otis Service and Repair Order

9/24/2024

CUSTOMER NAME

COMMUNITYHALL /MACKINAC IS 187 Market St Mackinac Island, MI 49757 OTIS ELEVATOR COMPANY

1777C S GARFIELD AVE TRAVERSE CITY, MI 49686

PROPOSAL NUMBER

QTE-002010774

OTIS CONTACT

Michaela Watson Phone: +1 (231) 577-8827 Email: Michaela.Meek@otis.com

PROJECT LOCATION

COMMUNITYHALL /MACKINAC I 7358 MARKET ST MACKINAC ISLAND, MI 49757-

5106

We propose to furnish the necessary material and labor on the following units:

Unit	Customer Designation
F81543	LIFT 1

SCOPE OF WORK

CAT 1 HYDRO TEST PACKAGE

Otis will provide labor and material to perform the following CAT 1 Hydro Testing on the unit/s indicated.

The CAT 1 Hydro Package covers the following tests to be performed:

Test Name:	Scope of Work:	Code Reference:
Pressure Relief Valve & No Load TestWe will test the hydraulic system, control valve pressure relief setting, limit switches, low oil switch, low pressure switch, and oil buffers (if provided) for proper operation. Portions of this test may be completed at full operating pressure as required by the Category 1 periodic code test or as required by the local authority having jurisdiction (AHJ).Emergency Communications TestWe will test In-car communication devices, including telephone,		ASME A17.1: 8.6.5.6 8.6.5.9 8.6.5.12 8.6.5.14.1-2 8.6.5.14.3a,3h,3i 8.6.5.14.4-5
_	communication devices,	ASME A17.1: 8.6.4.15 8.6.4.19.15

	authority having jurisdiction (AHJ).	
Evacuation Device Test - Cat 1 (2013) (If equipped.)	We will test the device designed to restrict hoistway and car door opening.	ASME A17.1: 8.6.4.19.16
Fire Service Annual Test (If equipped.)	We will test the Fire Service Operation Phase 1 and Phase 2 for proper operation. The test will include hall activation and car activation, with car operation on Phase 2 to at least one landing away from the main egress landing. If required by the local AHJ supplemental documentation will be provided.	ASME A17.1: 8.6.4.19.6
Cab Emergency Light & Alarm Bell Test	We will test in-car emergency lighting devices to ensure proper operation as required by code or by the local authority having jurisdiction (AHJ).	ASME A17.1: 8.6.4.15
Hoistway Door Lock Safety Test	We will check all hoistway door gibs and vision panels We will test and confirm door locks to verify an open lock will prevent movement.	ASME A17.1: 8.6.4.13.1

These tests impose much greater stresses on the equipment than those of normal operation. It is agreed that in making inspections or tests, you assume any and all liability for personal injury (including death) or property damage in connection with, related to, or arising out of the action or failure of any part of the elevator equipment and that you agree to defend, indemnify, and hold us harmless from same. If repairs are necessary to obtain proper operation of the equipment to meet the requirements of these tests, such work will be an extra to the Contract.

Material provided shall be installed in accordance with the ASME A17.1 Safety Code for Elevators and Escalators.

The customer will be responsible for paying local inspection fees if applicable.

Your account representative will contact you to schedule the work. All work will be performed during regular working days and hours of the Elevator Trade unless otherwise specified above. The price quoted below does not include sales tax and is valid for 30 days from the date specified above. The work will be scheduled based on the availability of material and manpower to complete the job efficiently.

The scope proposed herein represents the entire scope that we are contracted for, if additional work is required by others to allow for completion of this work and/or for the inspection to occur, that work is not included. If additional labor and material are needed, a supplemental proposal will be sent.

PRICE \$2,887.50 Two thousand eight hundred eighty-seven and 50/100 dollars

This price is based on a **one hundred** percent (100%) downpayment in the amount of \$2,887.50.

PAYMENT TERMS:

- The downpayment amount is due in full prior to Otis ordering material and/or mobilizing.
- If you choose the alternative downpayment amount listed below, the corresponding adjustment shall be applied to the base contract amount.

Downpayment Percent	Price Adjustment Percentage	Authorization (Initial)
25%	+ 10%	
75%	+ 5%	

In the event 100% of the contract price is not paid up front, we must be paid the remaining balance no later than the completion of work. Final invoice will be submitted once work is scheduled.

This proposal, including the provisions printed on the pages following, shall be a binding contract between you, or the party identified below for whom you are authorized to contract (collectively referred to herein as "you"), and us when accepted by you through execution of this proposal by you and approved by our authorized representative; or by your authorizing us to perform work for the project and our commencing such work.

SUGGESTED BY: KEVIN J PAQUIN

TITLE: Mechanic

Accepted in Duplicate

COMMUNITYHALL /MACKINAC IS	Otis Elevator Company
Date:	Date:
Signed:	Signed:
Print Name:	Print Name: <u>Adam Drake</u>
Title:	Title: Director & GM - Michigan
Email:	Email:
Company Name: COMMUNITYHALL /MACKINAC IS	
 Principal, Owner or Authorized Representative of Principal or Owner 	
Agent	

TERMS AND CONDITIONS

- 1. This quotation is subject to change or withdrawal by us prior to acceptance by you.
- 2. The work shall be performed for the agreed price plus any applicable sales, excise or similar taxes as required by law. In addition to the agreed price, you shall pay to us any future applicable tax imposed on us, our suppliers or you in connection with the performance of the work described.
- 3. Payments shall be made as follows: A down payment of One Hundred percent (100.0%) of the price shall be paid by you upon your signing of this document. Full payment shall be made on completion if the work is completed within a thirty days period. If the work is not completed within a thirty day period, monthly progress payments shall be made based on the value of any equipment ready or delivered. We reserve the right to discontinue our work at any time until payments shall have been made as agreed and we have assurance satisfactory to us that subsequent payments will be made when due. Payments not received within thirty (30) days of the date of invoice shall be subject to interest accrued at the rate of eighteen percent (18%) per annum or at the maximum rate allowed by applicable law, whichever is less. We shall also be entitled to reimbursement from you of the expenses, including attorney's fees, incurred in collecting any overdue payments.
- 4. Our performance is conditioned upon your securing any required governmental approvals for the installation of any equipment provided hereunder and your providing our workmen with a safe place in which to work. Additionally, you agree to notify us if you are aware or become aware prior to the completion of the work of the existence of asbestos or other hazardous material in any elevator hoistway, machine room, hallway or other place in the building where Otis personnel are or may be required to perform their work. In the event it should become necessary to abate, encapsulate or remove asbestos or other hazardous materials from the building, you agree to be responsible for such abatement, encapsulation or removal, and in such event Otis shall be entitled to delay its work until it is determined to our satisfaction that no hazard exists and compensation for delays encountered if such delay is more than sixty (60) days. In any event, we reserve the right to discontinue our work in the building whenever in our opinion this provision is being violated.
- 5. Unless otherwise agreed in writing, it is understood that the work shall be performed during our regular working hours of our regular working days. If overtime work is mutually agreed upon and performed, an additional charge therefore, at our usual rates for such work, shall be added to the contract price. The performance of our work hereunder is conditioned on your performing the preparatory work and supplying the necessary data specified on the front of this proposal or in the attached specification, if any. Should we be required to make an unscheduled return to your site to begin or complete the work due to your request, acts or omissions, then such return visits shall be subject to additional charges at our then current labor rates.
- 6. Title to any material to be furnished hereunder shall pass to you when final payment for such material is received. In addition, we shall retain a security interest in all material furnished hereunder and not paid for in full. You agree that a copy of this Agreement may be used as a financing statement for the purpose of placing upon public record our interest in any material furnished hereunder, and you agree to execute a UCC -1 form or any other document reasonably requested by us for that purpose.
- 7. Except insofar as your equipment may be covered by an Otis maintenance or service contract, it is agreed that we will make no examination of your equipment other than that necessary to do the work described in this contract and assume no responsibility for any part of your equipment except that upon which work has been done under this contract.
- 8. Otis shall not be liable for any loss, damage or delay due to any cause beyond our reasonable control including, but not limited to, acts of government, strikes, lockouts, other labor disputes, fire, explosion, theft, floods, water damage, weather damage, extreme weather, traffic conditions, epidemic, pandemic, quarantine (including Covid-19), sabotage, cyber security, national emergency, act of terrorism, earthquake, riot, civil commotion, war or insurrection, vandalism, misuse, abuse, mischief, or acts of God or nature.
- 9. We warrant that all services furnished will be performed in a workmanlike manner. We also warrant that any equipment provided hereunder shall be free from defects in workmanship and material. Our sole responsibility under this warranty shall be at our option to correct any defective services and to either repair or replace any component of the equipment found to be defective in workmanship or material provided that written notice of such defects shall have been given to us by you within ninety (90) days after completion of the work or such longer period as may be indicated on the front of this form. All defective parts that are removed and replaced by us shall become our property. We do not agree under this warranty to bear the cost of repairs or replacements due to vandalism, abuse, misuse, neglect, normal wear and tear, modifications not performed by us, improper or insufficient maintenance by others, or any causes beyond our control. We shall conduct, at our own expense, the entire defense of any claim, suit or action alleging that, without further combination, the use by you of any equipment provided hereunder directly infringes any patent, but only on the conditions that (a) we receive prompt written notice of such claim, suit or action and full opportunity and authority to assume the sole defense thereof, including settlement and appeals, and all information available to you for such defense; (b) said equipment is made according to a specification or design furnished by us; and (c) the claim, suit or action is brought against you. Provided all of the foregoing conditions have been met, we shall, at our own expense, either settle said claim, suit or action or shall pay all damages excluding consequential damages and costs awarded by the court therein and, if the use or resale of such equipment is finally enjoined, we shall, at our option, (i) procure for you the right to use the equipment, (ii) replace the equipment with equivalent noninfringing equipment, (iii) modify the equipment so it becomes noninfringing but equivalent, or (iv) remove the equipment and refund the purchase price (if any) less a reasonable allowance for use, damage and obsolescence.

THE EXPRESS WARRANTIES SET FORTH HEREIN ARE THE EXCLUSIVE WARRANTIES GIVEN; WE MAKE NO OTHER WARRANTIES EXPRESS OR IMPLIED, AND SPECIFICALLY MAKE NO WARRANTY OF MERCHANTABILITY OR OF FITNESS FOR ANY PARTICULAR PURPOSE; AND THE EXPRESS WARRANTIES SET FORTH IN THIS ARTICLE ARE IN LIEU OF ANY SUCH WARRANTIES AND ANY OTHER OBLIGATION OR LIABILITY ON OUR PART.

10. Under no circumstances shall either party be liable for special, indirect, liquidated, or consequential damages in contract, tort, including negligence, warranty or otherwise, notwithstanding any indemnity provision to the contrary. Notwithstanding any provision in any contract document to the contrary, our acceptance is conditioned on being allowed additional time for the performance of the Work due to delays beyond our reasonable control. Your remedies set forth herein are exclusive and our liability with respect to any contract, or anything done in connection therewith such as performance or breach thereof, or from

the manufacture, sale, delivery, installation, repair or use of any equipment furnished under this contract, whether in contract, in tort (including negligence), in warranty or otherwise, shall not exceed the price for the equipment or services rendered.

- 11. To the fullest extent permitted by law, you agree to defend, indemnify, and hold Otis harmless against any claim or suit for personal injury or property damage alleged to arise out of this contract, except to the extent that such damage or injury has been adjudicated as having been caused by Otis' sole negligence. In the event that Otis is requested to provide hoistway cartop/pit access to you, and/or to third parties acting at your request, direction, or control, and which may be subject to additional charges at Otis' sole discretion, then in addition to the foregoing defense, indemnity and hold harmless obligations, you shall carry and maintain the following insurance throughout the duration of such work in the hoistway/cartop/pit areas, and will furnish to Otis a certificate of insurance evidencing the following: Commercial General Liability insurance, written on an occurrence basis, with limits on a per occurrence basis of at least \$2,000,000 for personal injury or death, and \$2,000,000 for property damage, naming Otis as additional insured. Such insurance shall be issued by an insurer authorized to do business in the state or province where the property is located and the equipment and/or services are to be rendered, shall contain a clause in the policy setting forth the insurer's acceptance of liability as set forth in this agreement, and a clause pursuant to which the insurer waives any right of subrogation as to Otis. This policy shall be written as a primary policy only, and not contributing to or in excess of any insurance carried by Otis. You shall provide Otis with at least thirty (30) days prior written notice of cancellation or material change in the coverage.
- 12. It is agreed that after completion of our work, you shall be responsible for ensuring that the operation of any equipment being furnished hereunder is periodically inspected. The interval between such inspections shall not be longer than what may be required by the applicable governing safety code.
- 13. In furtherance of OSHA's directive contained in 29 C.F.R. § 1910.147(f)(2)(i), which requires that a service provider (an "outside employer") and its customer (an "on-site employer") must inform each other of their respective lock out/tag out ("LOTO") procedures whenever outside servicing personnel are to be engaged in control of hazardous energy activities on the customer's site, Otis incorporates by reference its mechanical LOTO procedures and its electrical LOTO procedures. These procedures can be obtained at www.otis.com by clicking on "Tools & Resources" on the home page, selecting "Lockout Tagout Policy" under the "Safety Information" column and downloading the "Lockout Tagout Policy Otis 6.0" and "Mechanical Energy Policy Otis 7.0," or the then most current version, both of which are in .pdf format. You agree that you will disseminate these procedures throughout your organization to the appropriate personnel who may interact with Otis personnel while Otis personnel are working on site at your facility and will ensure that such personnel comply with these LOTO procedures while Otis personnel are working on site.
- 14. This Agreement constitutes the entire understanding between the parties regarding the subject matter hereof and may not be modified by any terms on your order form or any other document and supersedes any prior written or oral communication relating to the same subject. Any amendment or modifications to this Agreement shall not be binding upon either party unless agreed to in writing by an authorized representative of each party.
- 15. This Contract will be deemed voidable, even after execution, if it is determined by Otis that performance of the services and/or engagement in the contractual relationship/transaction will violate, or is otherwise restricted by, any and all laws, regulations and/or orders, including sanctions laws, that are applicable to Otis or otherwise apply to Otis' operations.
- 16. By accepting delivery of parts incorporating software, you agree that the transaction is not a sale of such software but merely a license to use such software solely for operating the unit(s) for which the part was provided, not to copy or let others copy such software for any purpose whatsoever, to keep such software in confidence as a trade secret, and not to transfer possession of such part to others except as a part of a transfer of ownership of the equipment in which such part is installed, provided that you inform us in writing about such ownership transfer and the transferee agrees in writing to abide by the above license terms prior to any such transfer.

Otis Service and Repair Order

9/24/2024

CUSTOMER NAME

MICHILIMACKINAC COURTHOUSE 7374 Market St Mackinac Island, MI 49757 OTIS ELEVATOR COMPANY

PROPOSAL NUMBER

1777C S GARFIELD AVE TRAVERSE CITY, MI 49686

OTIS CONTACT

Michaela Watson Phone: +1 (231) 577-8827 Email: Michaela.Meek@otis.com

PROJECT LOCATION

MICHILIMACKINAC COURTHOUS QTE-002010782 7374 MARKET ST

7374 MARKET ST MACKINAC ISLAND, MI 49757-

5106

We propose to furnish the necessary material and labor on the following units:

Unit	Customer Designation
F81544	LIFT 1

SCOPE OF WORK

CAT 1 HYDRO TEST PACKAGE

Otis will provide labor and material to perform the following CAT 1 Hydro Testing on the unit/s indicated.

The CAT 1 Hydro Package covers the following tests to be performed:

Test Name:	Scope of Work:	Code Reference:
Pressure Relief Valve & No Load Test	We will test the hydraulic system, control valve pressure relief setting, limit switches, low oil switch, low pressure switch, and oil buffers (if provided) for proper operation. Portions of this test may be completed at full operating pressure as required by the Category 1 periodic code test or as required by the local authority having jurisdiction (AHJ).	ASME A17.1: 8.6.5.6 8.6.5.9 8.6.5.12 8.6.5.14.1-2 8.6.5.14.3a,3h,3i 8.6.5.14.4-5
Emergency Communications Test	We will test In-car communication devices, including telephone, intercom, and alarm bells to ensure proper operation as required by code or by the local	ASME A17.1: 8.6.4.15 8.6.4.19.15

	authority having jurisdiction (AHJ).	
Evacuation Device Test - Cat 1 (2013) (If equipped.)	We will test the device designed to restrict hoistway and car door opening.	ASME A17.1: 8.6.4.19.16
Fire Service Annual Test (If equipped.)	We will test the Fire Service Operation Phase 1 and Phase 2 for proper operation. The test will include hall activation and car activation, with car operation on Phase 2 to at least one landing away from the main egress landing. If required by the local AHJ supplemental documentation will be provided.	ASME A17.1: 8.6.4.19.6
Cab Emergency Light & Alarm Bell Test	We will test in-car emergency lighting devices to ensure proper operation as required by code or by the local authority having jurisdiction (AHJ).	ASME A17.1: 8.6.4.15
Hoistway Door Lock Safety Test	We will check all hoistway door gibs and vision panels We will test and confirm door locks to verify an open lock will prevent movement.	ASME A17.1: 8.6.4.13.1

These tests impose much greater stresses on the equipment than those of normal operation. It is agreed that in making inspections or tests, you assume any and all liability for personal injury (including death) or property damage in connection with, related to, or arising out of the action or failure of any part of the elevator equipment and that you agree to defend, indemnify, and hold us harmless from same. If repairs are necessary to obtain proper operation of the equipment to meet the requirements of these tests, such work will be an extra to the Contract.

Material provided shall be installed in accordance with the ASME A17.1 Safety Code for Elevators and Escalators.

The customer will be responsible for paying local inspection fees if applicable.

Your account representative will contact you to schedule the work. All work will be performed during regular working days and hours of the Elevator Trade unless otherwise specified above. The price quoted below does not include sales tax and is valid for 30 days from the date specified above. The work will be scheduled based on the availability of material and manpower to complete the job efficiently.

The scope proposed herein represents the entire scope that we are contracted for, if additional work is required by others to allow for completion of this work and/or for the inspection to occur, that work is not included. If additional labor and material are needed, a supplemental proposal will be sent.

This price is based on a **one hundred** percent (100%) downpayment in the amount of \$1,443.75.

PAYMENT TERMS:

- The downpayment amount is due in full prior to Otis ordering material and/or mobilizing.
- If you choose the alternative downpayment amount listed below, the corresponding adjustment shall be applied to the base contract amount.

Downpayment Percent	Price Adjustment Percentage	Authorization (Initial)
25%	+ 10%	
75%	+ 5%	

In the event 100% of the contract price is not paid up front, we must be paid the remaining balance no later than the completion of work. Final invoice will be submitted once work is scheduled.

This proposal, including the provisions printed on the pages following, shall be a binding contract between you, or the party identified below for whom you are authorized to contract (collectively referred to herein as "you"), and us when accepted by you through execution of this proposal by you and approved by our authorized representative; or by your authorizing us to perform work for the project and our commencing such work.

SUGGESTED BY: KEVIN J PAQUIN

TITLE: Mechanic

Accepted in Duplicate

MICHILIMACKINAC COURTHOUSE	Otis Elevator Company
Date:	Date:
Signed:	Signed:
Print Name:	Print Name: Adam Drake
Title:	Title: Director & GM - Michigan
Email:	Email:
Company Name: MICHILIMACKINAC COURTHOUSE	
 Principal, Owner or Authorized Representative of Principal or Owner 	
 Agent (Name of Principal or Owner) 	

TERMS AND CONDITIONS

- 1. This quotation is subject to change or withdrawal by us prior to acceptance by you.
- 2. The work shall be performed for the agreed price plus any applicable sales, excise or similar taxes as required by law. In addition to the agreed price, you shall pay to us any future applicable tax imposed on us, our suppliers or you in connection with the performance of the work described.
- 3. Payments shall be made as follows: A down payment of One Hundred percent (100.0%) of the price shall be paid by you upon your signing of this document. Full payment shall be made on completion if the work is completed within a thirty days period. If the work is not completed within a thirty day period, monthly progress payments shall be made based on the value of any equipment ready or delivered. We reserve the right to discontinue our work at any time until payments shall have been made as agreed and we have assurance satisfactory to us that subsequent payments will be made when due. Payments not received within thirty (30) days of the date of invoice shall be subject to interest accrued at the rate of eighteen percent (18%) per annum or at the maximum rate allowed by applicable law, whichever is less. We shall also be entitled to reimbursement from you of the expenses, including attorney's fees, incurred in collecting any overdue payments.
- 4. Our performance is conditioned upon your securing any required governmental approvals for the installation of any equipment provided hereunder and your providing our workmen with a safe place in which to work. Additionally, you agree to notify us if you are aware or become aware prior to the completion of the work of the existence of asbestos or other hazardous material in any elevator hoistway, machine room, hallway or other place in the building where Otis personnel are or may be required to perform their work. In the event it should become necessary to abate, encapsulate or remove asbestos or other hazardous materials from the building, you agree to be responsible for such abatement, encapsulation or removal, and in such event Otis shall be entitled to delay its work until it is determined to our satisfaction that no hazard exists and compensation for delays encountered if such delay is more than sixty (60) days. In any event, we reserve the right to discontinue our work in the building whenever in our opinion this provision is being violated.
- 5. Unless otherwise agreed in writing, it is understood that the work shall be performed during our regular working hours of our regular working days. If overtime work is mutually agreed upon and performed, an additional charge therefore, at our usual rates for such work, shall be added to the contract price. The performance of our work hereunder is conditioned on your performing the preparatory work and supplying the necessary data specified on the front of this proposal or in the attached specification, if any. Should we be required to make an unscheduled return to your site to begin or complete the work due to your request, acts or omissions, then such return visits shall be subject to additional charges at our then current labor rates.
- 6. Title to any material to be furnished hereunder shall pass to you when final payment for such material is received. In addition, we shall retain a security interest in all material furnished hereunder and not paid for in full. You agree that a copy of this Agreement may be used as a financing statement for the purpose of placing upon public record our interest in any material furnished hereunder, and you agree to execute a UCC -1 form or any other document reasonably requested by us for that purpose.
- 7. Except insofar as your equipment may be covered by an Otis maintenance or service contract, it is agreed that we will make no examination of your equipment other than that necessary to do the work described in this contract and assume no responsibility for any part of your equipment except that upon which work has been done under this contract.
- 8. Otis shall not be liable for any loss, damage or delay due to any cause beyond our reasonable control including, but not limited to, acts of government, strikes, lockouts, other labor disputes, fire, explosion, theft, floods, water damage, weather damage, extreme weather, traffic conditions, epidemic, pandemic, quarantine (including Covid-19), sabotage, cyber security, national emergency, act of terrorism, earthquake, riot, civil commotion, war or insurrection, vandalism, misuse, abuse, mischief, or acts of God or nature.
- 9. We warrant that all services furnished will be performed in a workmanlike manner. We also warrant that any equipment provided hereunder shall be free from defects in workmanship and material. Our sole responsibility under this warranty shall be at our option to correct any defective services and to either repair or replace any component of the equipment found to be defective in workmanship or material provided that written notice of such defects shall have been given to us by you within ninety (90) days after completion of the work or such longer period as may be indicated on the front of this form. All defective parts that are removed and replaced by us shall become our property. We do not agree under this warranty to bear the cost of repairs or replacements due to vandalism, abuse, misuse, neglect, normal wear and tear, modifications not performed by us, improper or insufficient maintenance by others, or any causes beyond our control. We shall conduct, at our own expense, the entire defense of any claim, suit or action alleging that, without further combination, the use by you of any equipment provided hereunder directly infringes any patent, but only on the conditions that (a) we receive prompt written notice of such claim, suit or action and full opportunity and authority to assume the sole defense thereof, including settlement and appeals, and all information available to you for such defense; (b) said equipment is made according to a specification or design furnished by us; and (c) the claim, suit or action is brought against you. Provided all of the foregoing conditions have been met, we shall, at our own expense, either settle said claim, suit or action or shall pay all damages excluding consequential damages and costs awarded by the court therein and, if the use or resale of such equipment is finally enjoined, we shall, at our option, (i) procure for you the right to use the equipment, (ii) replace the equipment with equivalent noninfringing equipment, (iii) modify the equipment so it becomes noninfringing but equivalent, or (iv) remove the equipment and refund the purchase price (if any) less a reasonable allowance for use, damage and obsolescence.

THE EXPRESS WARRANTIES SET FORTH HEREIN ARE THE EXCLUSIVE WARRANTIES GIVEN; WE MAKE NO OTHER WARRANTIES EXPRESS OR IMPLIED, AND SPECIFICALLY MAKE NO WARRANTY OF MERCHANTABILITY OR OF FITNESS FOR ANY PARTICULAR PURPOSE; AND THE EXPRESS WARRANTIES SET FORTH IN THIS ARTICLE ARE IN LIEU OF ANY SUCH WARRANTIES AND ANY OTHER OBLIGATION OR LIABILITY ON OUR PART.

10. Under no circumstances shall either party be liable for special, indirect, liquidated, or consequential damages in contract, tort, including negligence, warranty or otherwise, notwithstanding any indemnity provision to the contrary. Notwithstanding any provision in any contract document to the contrary, our acceptance is conditioned on being allowed additional time for the performance of the Work due to delays beyond our reasonable control. Your remedies set forth herein are exclusive and our liability with respect to any contract, or anything done in connection therewith such as performance or breach thereof, or from

the manufacture, sale, delivery, installation, repair or use of any equipment furnished under this contract, whether in contract, in tort (including negligence), in warranty or otherwise, shall not exceed the price for the equipment or services rendered.

- 11. To the fullest extent permitted by law, you agree to defend, indemnify, and hold Otis harmless against any claim or suit for personal injury or property damage alleged to arise out of this contract, except to the extent that such damage or injury has been adjudicated as having been caused by Otis' sole negligence. In the event that Otis is requested to provide hoistway cartop/pit access to you, and/or to third parties acting at your request, direction, or control, and which may be subject to additional charges at Otis' sole discretion, then in addition to the foregoing defense, indemnity and hold harmless obligations, you shall carry and maintain the following insurance throughout the duration of such work in the hoistway/cartop/pit areas, and will furnish to Otis a certificate of insurance evidencing the following: Commercial General Liability insurance, written on an occurrence basis, with limits on a per occurrence basis of at least \$2,000,000 for personal injury or death, and \$2,000,000 for property damage, naming Otis as additional insured. Such insurance shall be issued by an insurer authorized to do business in the state or province where the property is located and the equipment and/or services are to be rendered, shall contain a clause in the policy setting forth the insurer's acceptance of liability as set forth in this agreement, and a clause pursuant to which the insurer waives any right of subrogation as to Otis. This policy shall be written as a primary policy only, and not contributing to or in excess of any insurance carried by Otis. You shall provide Otis with at least thirty (30) days prior written notice of cancellation or material change in the coverage.
- 12. It is agreed that after completion of our work, you shall be responsible for ensuring that the operation of any equipment being furnished hereunder is periodically inspected. The interval between such inspections shall not be longer than what may be required by the applicable governing safety code.
- 13. In furtherance of OSHA's directive contained in 29 C.F.R. § 1910.147(f)(2)(i), which requires that a service provider (an "outside employer") and its customer (an "on-site employer") must inform each other of their respective lock out/tag out ("LOTO") procedures whenever outside servicing personnel are to be engaged in control of hazardous energy activities on the customer's site, Otis incorporates by reference its mechanical LOTO procedures and its electrical LOTO procedures. These procedures can be obtained at www.otis.com by clicking on "Tools & Resources" on the home page, selecting "Lockout Tagout Policy" under the "Safety Information" column and downloading the "Lockout Tagout Policy Otis 6.0" and "Mechanical Energy Policy Otis 7.0," or the then most current version, both of which are in .pdf format. You agree that you will disseminate these procedures throughout your organization to the appropriate personnel who may interact with Otis personnel while Otis personnel are working on site at your facility and will ensure that such personnel comply with these LOTO procedures while Otis personnel are working on site.
- 14. This Agreement constitutes the entire understanding between the parties regarding the subject matter hereof and may not be modified by any terms on your order form or any other document and supersedes any prior written or oral communication relating to the same subject. Any amendment or modifications to this Agreement shall not be binding upon either party unless agreed to in writing by an authorized representative of each party.
- 15. This Contract will be deemed voidable, even after execution, if it is determined by Otis that performance of the services and/or engagement in the contractual relationship/transaction will violate, or is otherwise restricted by, any and all laws, regulations and/or orders, including sanctions laws, that are applicable to Otis or otherwise apply to Otis' operations.
- 16. By accepting delivery of parts incorporating software, you agree that the transaction is not a sale of such software but merely a license to use such software solely for operating the unit(s) for which the part was provided, not to copy or let others copy such software for any purpose whatsoever, to keep such software in confidence as a trade secret, and not to transfer possession of such part to others except as a part of a transfer of ownership of the equipment in which such part is installed, provided that you inform us in writing about such ownership transfer and the transferee agrees in writing to abide by the above license terms prior to any such transfer.

Otis Service and Repair Order

9/24/2024

CUSTOMER NAME

STUART HOUSE MUSEUM/MACKINACIS P.O. BOX 455 Mackinac Island, MI 49757 OTIS ELEVATOR COMPANY

1777C S GARFIELD AVE TRAVERSE CITY, MI 49686

OTIS CONTACT

Michaela Watson Phone: +1 (231) 577-8827 Email: Michaela.Meek@otis.com

PROJECT LOCATION

STUART HOUSE MUSEUM/MACKI STUART HOUSE MUSEUM/MACKI MACKINAC ISLAND, MI 49757

PROPOSAL NUMBER

QTE-002010789

We propose to furnish the necessary material and labor on the following units:

Unit	Customer Designation
F81545	LIFT 1

SCOPE OF WORK

CAT 1 HYDRO TEST PACKAGE

Otis will provide labor and material to perform the following CAT 1 Hydro Testing on the unit/s indicated.

The CAT 1 Hydro Package covers the following tests to be performed:

Test Name:	Scope of Work:	Code Reference:
Pressure Relief Valve & No Load Test	We will test the hydraulic system, control valve pressure relief setting, limit switches, low oil switch, low pressure switch, and oil buffers (if provided) for proper operation. Portions of this test may be completed at full operating pressure as required by the Category 1 periodic code test or as required by the local authority having jurisdiction (AHJ).	ASME A17.1: 8.6.5.6 8.6.5.9 8.6.5.12 8.6.5.14.1-2 8.6.5.14.3a,3h,3i 8.6.5.14.4-5
Emergency Communications Test	We will test In-car communication devices, including telephone, intercom, and alarm bells to ensure proper operation as required by code or by the local	ASME A17.1: 8.6.4.15 8.6.4.19.15

	authority having jurisdiction (AHJ).	
Evacuation Device Test - Cat 1 (2013) (If equipped.)	We will test the device designed to restrict hoistway and car door opening.	ASME A17.1: 8.6.4.19.16
Fire Service Annual Test (If equipped.)	We will test the Fire Service Operation Phase 1 and Phase 2 for proper operation. The test will include hall activation and car activation, with car operation on Phase 2 to at least one landing away from the main egress landing. If required by the local AHJ supplemental documentation will be provided.	ASME A17.1: 8.6.4.19.6
Cab Emergency Light & Alarm Bell Test	We will test in-car emergency lighting devices to ensure proper operation as required by code or by the local authority having jurisdiction (AHJ).	ASME A17.1: 8.6.4.15
Hoistway Door Lock Safety Test	We will check all hoistway door gibs and vision panels We will test and confirm door locks to verify an open lock will prevent movement.	ASME A17.1: 8.6.4.13.1

These tests impose much greater stresses on the equipment than those of normal operation. It is agreed that in making inspections or tests, you assume any and all liability for personal injury (including death) or property damage in connection with, related to, or arising out of the action or failure of any part of the elevator equipment and that you agree to defend, indemnify, and hold us harmless from same. If repairs are necessary to obtain proper operation of the equipment to meet the requirements of these tests, such work will be an extra to the Contract.

Material provided shall be installed in accordance with the ASME A17.1 Safety Code for Elevators and Escalators.

The customer will be responsible for paying local inspection fees if applicable.

Your account representative will contact you to schedule the work. All work will be performed during regular working days and hours of the Elevator Trade unless otherwise specified above. The price quoted below does not include sales tax and is valid for 30 days from the date specified above. The work will be scheduled based on the availability of material and manpower to complete the job efficiently.

The scope proposed herein represents the entire scope that we are contracted for, if additional work is required by others to allow for completion of this work and/or for the inspection to occur, that work is not included. If additional labor and material are needed, a supplemental proposal will be sent.

This price is based on a **one hundred** percent (100%) downpayment in the amount of \$1,443.75.

PAYMENT TERMS:

- The downpayment amount is due in full prior to Otis ordering material and/or mobilizing.
- If you choose the alternative downpayment amount listed below, the corresponding adjustment shall be applied to the base contract amount.

Downpayment Percent	Price Adjustment Percentage	Authorization (Initial)
25%	+ 10%	
75%	+ 5%	

In the event 100% of the contract price is not paid up front, we must be paid the remaining balance no later than the completion of work. Final invoice will be submitted once work is scheduled.

This proposal, including the provisions printed on the pages following, shall be a binding contract between you, or the party identified below for whom you are authorized to contract (collectively referred to herein as "you"), and us when accepted by you through execution of this proposal by you and approved by our authorized representative; or by your authorizing us to perform work for the project and our commencing such work.

SUGGESTED BY: KEVIN J PAQUIN

TITLE: Mechanic

Accepted in Duplicate

STUART HOUSE MUSEUM/MACKINACIS	Otis Elevator Company
Date:	Date:
Signed:	Signed:
Print Name:	Print Name: Adam Drake
Title:	Title: Director & GM - Michigan
Email:	Email:
Company Name: STUART HOUSE MUSEUM/MACKINACIS	
 Principal, Owner or Authorized Representative of Principal or Owner 	
 Agent	

TERMS AND CONDITIONS

- 1. This quotation is subject to change or withdrawal by us prior to acceptance by you.
- 2. The work shall be performed for the agreed price plus any applicable sales, excise or similar taxes as required by law. In addition to the agreed price, you shall pay to us any future applicable tax imposed on us, our suppliers or you in connection with the performance of the work described.
- 3. Payments shall be made as follows: A down payment of One Hundred percent (100.0%) of the price shall be paid by you upon your signing of this document. Full payment shall be made on completion if the work is completed within a thirty days period. If the work is not completed within a thirty day period, monthly progress payments shall be made based on the value of any equipment ready or delivered. We reserve the right to discontinue our work at any time until payments shall have been made as agreed and we have assurance satisfactory to us that subsequent payments will be made when due. Payments not received within thirty (30) days of the date of invoice shall be subject to interest accrued at the rate of eighteen percent (18%) per annum or at the maximum rate allowed by applicable law, whichever is less. We shall also be entitled to reimbursement from you of the expenses, including attorney's fees, incurred in collecting any overdue payments.
- 4. Our performance is conditioned upon your securing any required governmental approvals for the installation of any equipment provided hereunder and your providing our workmen with a safe place in which to work. Additionally, you agree to notify us if you are aware or become aware prior to the completion of the work of the existence of asbestos or other hazardous material in any elevator hoistway, machine room, hallway or other place in the building where Otis personnel are or may be required to perform their work. In the event it should become necessary to abate, encapsulate or remove asbestos or other hazardous materials from the building, you agree to be responsible for such abatement, encapsulation or removal, and in such event Otis shall be entitled to delay its work until it is determined to our satisfaction that no hazard exists and compensation for delays encountered if such delay is more than sixty (60) days. In any event, we reserve the right to discontinue our work in the building whenever in our opinion this provision is being violated.
- 5. Unless otherwise agreed in writing, it is understood that the work shall be performed during our regular working hours of our regular working days. If overtime work is mutually agreed upon and performed, an additional charge therefore, at our usual rates for such work, shall be added to the contract price. The performance of our work hereunder is conditioned on your performing the preparatory work and supplying the necessary data specified on the front of this proposal or in the attached specification, if any. Should we be required to make an unscheduled return to your site to begin or complete the work due to your request, acts or omissions, then such return visits shall be subject to additional charges at our then current labor rates.
- 6. Title to any material to be furnished hereunder shall pass to you when final payment for such material is received. In addition, we shall retain a security interest in all material furnished hereunder and not paid for in full. You agree that a copy of this Agreement may be used as a financing statement for the purpose of placing upon public record our interest in any material furnished hereunder, and you agree to execute a UCC -1 form or any other document reasonably requested by us for that purpose.
- 7. Except insofar as your equipment may be covered by an Otis maintenance or service contract, it is agreed that we will make no examination of your equipment other than that necessary to do the work described in this contract and assume no responsibility for any part of your equipment except that upon which work has been done under this contract.
- 8. Otis shall not be liable for any loss, damage or delay due to any cause beyond our reasonable control including, but not limited to, acts of government, strikes, lockouts, other labor disputes, fire, explosion, theft, floods, water damage, weather damage, extreme weather, traffic conditions, epidemic, pandemic, quarantine (including Covid-19), sabotage, cyber security, national emergency, act of terrorism, earthquake, riot, civil commotion, war or insurrection, vandalism, misuse, abuse, mischief, or acts of God or nature.
- 9. We warrant that all services furnished will be performed in a workmanlike manner. We also warrant that any equipment provided hereunder shall be free from defects in workmanship and material. Our sole responsibility under this warranty shall be at our option to correct any defective services and to either repair or replace any component of the equipment found to be defective in workmanship or material provided that written notice of such defects shall have been given to us by you within ninety (90) days after completion of the work or such longer period as may be indicated on the front of this form. All defective parts that are removed and replaced by us shall become our property. We do not agree under this warranty to bear the cost of repairs or replacements due to vandalism, abuse, misuse, neglect, normal wear and tear, modifications not performed by us, improper or insufficient maintenance by others, or any causes beyond our control. We shall conduct, at our own expense, the entire defense of any claim, suit or action alleging that, without further combination, the use by you of any equipment provided hereunder directly infringes any patent, but only on the conditions that (a) we receive prompt written notice of such claim, suit or action and full opportunity and authority to assume the sole defense thereof, including settlement and appeals, and all information available to you for such defense; (b) said equipment is made according to a specification or design furnished by us; and (c) the claim, suit or action is brought against you. Provided all of the foregoing conditions have been met, we shall, at our own expense, either settle said claim, suit or action or shall pay all damages excluding consequential damages and costs awarded by the court therein and, if the use or resale of such equipment is finally enjoined, we shall, at our option, (i) procure for you the right to use the equipment, (ii) replace the equipment with equivalent noninfringing equipment, (iii) modify the equipment so it becomes noninfringing but equivalent, or (iv) remove the equipment and refund the purchase price (if any) less a reasonable allowance for use, damage and obsolescence.

THE EXPRESS WARRANTIES SET FORTH HEREIN ARE THE EXCLUSIVE WARRANTIES GIVEN; WE MAKE NO OTHER WARRANTIES EXPRESS OR IMPLIED, AND SPECIFICALLY MAKE NO WARRANTY OF MERCHANTABILITY OR OF FITNESS FOR ANY PARTICULAR PURPOSE; AND THE EXPRESS WARRANTIES SET FORTH IN THIS ARTICLE ARE IN LIEU OF ANY SUCH WARRANTIES AND ANY OTHER OBLIGATION OR LIABILITY ON OUR PART.

10. Under no circumstances shall either party be liable for special, indirect, liquidated, or consequential damages in contract, tort, including negligence, warranty or otherwise, notwithstanding any indemnity provision to the contrary. Notwithstanding any provision in any contract document to the contrary, our acceptance is conditioned on being allowed additional time for the performance of the Work due to delays beyond our reasonable control. Your remedies set forth herein are exclusive and our liability with respect to any contract, or anything done in connection therewith such as performance or breach thereof, or from

the manufacture, sale, delivery, installation, repair or use of any equipment furnished under this contract, whether in contract, in tort (including negligence), in warranty or otherwise, shall not exceed the price for the equipment or services rendered.

- 11. To the fullest extent permitted by law, you agree to defend, indemnify, and hold Otis harmless against any claim or suit for personal injury or property damage alleged to arise out of this contract, except to the extent that such damage or injury has been adjudicated as having been caused by Otis' sole negligence. In the event that Otis is requested to provide hoistway cartop/pit access to you, and/or to third parties acting at your request, direction, or control, and which may be subject to additional charges at Otis' sole discretion, then in addition to the foregoing defense, indemnity and hold harmless obligations, you shall carry and maintain the following insurance throughout the duration of such work in the hoistway/cartop/pit areas, and will furnish to Otis a certificate of insurance evidencing the following: Commercial General Liability insurance, written on an occurrence basis, with limits on a per occurrence basis of at least \$2,000,000 for personal injury or death, and \$2,000,000 for property damage, naming Otis as additional insured. Such insurance shall be issued by an insurer authorized to do business in the state or province where the property is located and the equipment and/or services are to be rendered, shall contain a clause in the policy setting forth the insurer's acceptance of liability as set forth in this agreement, and a clause pursuant to which the insurer waives any right of subrogation as to Otis. This policy shall be written as a primary policy only, and not contributing to or in excess of any insurance carried by Otis. You shall provide Otis with at least thirty (30) days prior written notice of cancellation or material change in the coverage.
- 12. It is agreed that after completion of our work, you shall be responsible for ensuring that the operation of any equipment being furnished hereunder is periodically inspected. The interval between such inspections shall not be longer than what may be required by the applicable governing safety code.
- 13. In furtherance of OSHA's directive contained in 29 C.F.R. § 1910.147(f)(2)(i), which requires that a service provider (an "outside employer") and its customer (an "on-site employer") must inform each other of their respective lock out/tag out ("LOTO") procedures whenever outside servicing personnel are to be engaged in control of hazardous energy activities on the customer's site, Otis incorporates by reference its mechanical LOTO procedures and its electrical LOTO procedures. These procedures can be obtained at www.otis.com by clicking on "Tools & Resources" on the home page, selecting "Lockout Tagout Policy" under the "Safety Information" column and downloading the "Lockout Tagout Policy Otis 6.0" and "Mechanical Energy Policy Otis 7.0," or the then most current version, both of which are in .pdf format. You agree that you will disseminate these procedures throughout your organization to the appropriate personnel who may interact with Otis personnel while Otis personnel are working on site at your facility and will ensure that such personnel comply with these LOTO procedures while Otis personnel are working on site.
- 14. This Agreement constitutes the entire understanding between the parties regarding the subject matter hereof and may not be modified by any terms on your order form or any other document and supersedes any prior written or oral communication relating to the same subject. Any amendment or modifications to this Agreement shall not be binding upon either party unless agreed to in writing by an authorized representative of each party.
- 15. This Contract will be deemed voidable, even after execution, if it is determined by Otis that performance of the services and/or engagement in the contractual relationship/transaction will violate, or is otherwise restricted by, any and all laws, regulations and/or orders, including sanctions laws, that are applicable to Otis or otherwise apply to Otis' operations.
- 16. By accepting delivery of parts incorporating software, you agree that the transaction is not a sale of such software but merely a license to use such software solely for operating the unit(s) for which the part was provided, not to copy or let others copy such software for any purpose whatsoever, to keep such software in confidence as a trade secret, and not to transfer possession of such part to others except as a part of a transfer of ownership of the equipment in which such part is installed, provided that you inform us in writing about such ownership transfer and the transferee agrees in writing to abide by the above license terms prior to any such transfer.

FRANCHISE AGREEMENT DEVIATION AMENDMENT

This Winter Service Agreement Deviation Amendment (hereafter "Deviation Agreement" made this _____ day of October, 2024, by and between the City of Mackinac Island (City), Shepler's St. Ignace, Inc., d/b/a Shepler's Mackinac Island Ferry (Shepler's) Mackinac Island Ferry Company (MIFC), d/b/a Arnold Transit Co., and the Mackinac Island Transportation Authority (MITA).

Whereas, the City and Shepler's are parties to a Franchise Agreement dated July 1, 2012, as amended, and

Whereas, the City and MIFC are parties to a Franchise Agreement dated July 1, 2012, as amended, and

Whereas, the Franchise Agreements require one of the franchisees to provide winter ferry service to and from the City of Mackinac Island from November 1st through April 20th of any calendar year; and

Whereas, franchisee MIFC is the winter service provider through April 20th 2028 pursuant to an Agreement for Winter Ferry Service dated October 18th, 2023 between the City of Mackinac Island and MIFC ("Winter Service Agreement"); and

Whereas, the City assigned its rights under the Winter Service Agreement to the MITA subject to certain terms and conditions; and

Whereas, MIFC has requested certain changes to the details of the Winter Service Agreement; and

Wherefore, the City of Mackinac Island, Shepler's, MIFC, and MITA hereby agree to the following deviations from the Winter Service Agreement under the following terms and conditions:

- 1. MIFC will add the following ferry boats to be utilized under the Winter Service Agreement:
 - a. Captain Shepler, which has a heated cabin for 150 passengers (265 passengers total) and an aluminum haul.
 - b. Wyandot, which has a heated cabin for 150 passengers (265 passengers total) and an aluminum haul.
 - c. Maverick, which has a heated cabin for 150 passengers and ice breaking capabilities.
 - d. Senator, which has a heated cabin for 55 passengers and ice breaking capabilities.
- 2. MIFC will remove the Chippewa from its listed ferry boats under the Winter Service Agreement.
- 3. MIFC will utilize certain fast boats until ice conditions no longer allow their use.
- 4. MIFC will add the following docks to be utilized under the Winter Service Agreement:
 - a. Shepler's Mackinac Island Dock (Restrooms will remain open and available to the public)

- b. Shepler's St. Ignace Dock located at 601 N. State Street (heated waiting room and restrooms will remain open and available to the public).
- 5. MIFC will utilize Shepler's docks until ice conditions hinder their use, at which time it will utilize Dock 1 in St. Ignace (the old Arnold Main Dock) and the Main Arnold Dock on Mackinac Island.
- 6. MIFC will not offer valet parking options.
- 7. Regarding non-seasonal vehicle parking: While utilizing the Shepler's St. Ignace Dock, there are 740 parking spots available and free daily onsite parking will be available, with overnight onsite parking at a rate of \$20.00 per night. MIFC will also offer free offsite parking at 740 N. State Street, St. Ignace.
- 8. All MIFC/Arnold Transit Co. paid seasonals will continue to park in their current location. MIFC/Shepler's will Shuttle to and from their dock locations.
- 9. MIFC will continue to provide free courtesy shuttle services to and from main land locations including MIFC/ATCO parking lots, Shepler's parking Lots, St. Ignace Airport, area hotels, and other designated locations.
- 10. Passengers with a valid island resident pass, season pass, or commuter card for MIFC/ATCO or Shepler's will have their \$5.00 surcharged fee waived. The \$5.00 surcharge fee will be required with all other types of tickets.
- 11. MIFC will work with Shepler's to provide service under MIFC's control and franchise agreement for part of the 2024-2025 winter season. This may include use of Shepler's docks, vessels, ticketing systems, and work force, but all winter service will be under the control of MIFC.
- 12. MIFC/Shepler's updated ferry schedule provided to the City at its ______, 2024 meeting is accepted by all parties.
- 13. All terms of this Deviation Agreement are conditioned on the services being equal to or better than the services provided in previous years with the normal winter service vessels.

All parties acknowledge that this Deviation Agreement shall not bind or benefit any party regarding future deviations from the Winter Service Agreement or required operations under that Agreement or the Franchise Agreements, nor will any party be compensated or penalized for this Deviation Agreement.

CITY OF MACKINAC ISLAND, By:

Margaret Doud, Its Mayor

SHEPLER'S ST. IGNACE, INC., D/B/A SHEPLER'S MACKINAC ISLAND FERRY, by:

Chris Shepler, Its President

MACKINAC ISLAND FERRY COMPANY, D/B/A ARNOLD TRANSIT COMPANY By:

_____, Its _____

MACKINAC ISLAND TRANSPORTATION AUTHORITY, By:

_____, Its _____

Presented - Oct. 16, 2024 Council r	ntng
	Section XI, Itema.
CONTACT US BRUSH BRISTLE DESCRIPTIONS STREET SWEEPER BRUSH S SHIPPING & RETURNS ABOUT US REQUEST A PART FAO TERMS	
Your Cart (11tem)	Ocarrily To
JD AM128682 Poly Wafer Kit for John Deere (32 pc set)	1\$480.00
Subtotal	2426
Shipping.	<u>\$167.(</u> Addit Denga
Brushes For Power Broom) CHECKOUT
	-
	cityshop@cityofmi.org
	75

Mackinac Island

Planning Commission ***** Historic District Commission ***** Building Department

October 10, 2024



City of Mackinac Island City Council Mayor Margaret M. Doud City Council Members

Dear City Council Members:

At the October 8, 2024 Planning Commission meeting there was a Motion made and supported to pass on the Draft Master Plan to City Council for review and authorization of distribution to other communities in accordance with the Michigan Planning Enabling Act.

Sincerely,

Hate Perency

Katie Pereny Secretary of the City of Mackinac Island Planning Commission

enclosure



Wade Trim Associates, Inc. 500 Griswold Street, Suite 2500 • Detroit, MI 48226 313.961.3650 • www.wadetrim.com

Memorandum

To: City of Mackinac Island City Council
From: Adam Young, AICP, Project Manager
Date: October 11, 2024
Subject: Draft Master Plan – Authorization to Distribute for Review

Background

After a more than year-long planning process that featured surveys, stakeholder discussions, town meeting, public open house, and monthly progress meetings (12 total), the Master Plan Steering Committee prepared a complete draft of the 2024, Master Plan. This draft, dated September 10, 2024, was forwarded to the City Planning Commission for review during their October 8, 2024, meeting. At the meeting, the Planning Commission voted to send the draft Master Plan to the City Council for review.

An electronic copy of the draft Master Plan is available for download from the City website at the following link: <u>https://www.cityofmi.org/community/page/master-plan-update-sept-2024</u>

The draft 2024 Master Plan is an update of the City's previous plan adopted in 2018. Although the overall structure and many elements of the 2018 plan remain in place, the 2024 Master Plan includes numerous changes and additions. The following is a summary of key changes and additions found in this draft:

- The background studies chapters (Chapter 2 through 5) have seen significant revisions to document the many changes that have occurred within the city over the past 5 years.
- Chapter 6 has been updated to document the planning process that was followed and summarize the feedback that was received from citizens and stakeholders during the many engagement opportunities.
- In light of the findings of the background studies and feedback received from citizens and stakeholders, the Steering Committee:
 - Reviewed and incorporated a variety of changes within the Goals and Policies sections of Chapter 6
 - Reviewed and made limited changes to the Future Land Use narrative and map within Chapter 7
 - o Updated the listing of recommended zoning ordinance changes within Chapter 8
 - Established a new Implementation Matrix that serves as a guide for future actions needed to implement the vision of the Master Plan (Chapter 8)

City Council Action Requested

Before a new master plan can be adopted, the Michigan Planning Enabling Act requires the draft plan to be distributed to the surrounding communities, county, and other specified entities for review. To initiate this State-required review process, the City Council must authorize the distribution of the draft plan for review. City of Mackinac Island October 11, 2024 Page 2

The following is a suggested motion for the City Council:

I move to authorize the distribution of the draft Master Plan for review in accordance with the Michigan Planning Enabling Act.

Please note that changes to the draft Master Plan can still be made, based on comments received or as otherwise determined necessary by the City, up to the point of adoption.

Remaining Steps in the Master Plan Process

Once the draft plan is authorized for distribution by City Council, letters will be sent out to the surrounding communities, county, and other specified entities containing a link to the draft plan. These entities will have 63-days to provide comments back to the City in writing. Any comments received are advisory only. After the 63-day review period has ended, the Planning Commission may then hold a legally noticed public hearing. After the public hearing, the Planning Commission may adopt the Master Plan by resolution. After the Planning Commission's adoption, the City Council may choose to pass a resolution concurring with the Planning Commission's action.

If you have any questions, please feel free to reach out to me at 313.961.3651 or ayoung@wadetrim.com.

ACY:Ikf MCK 2013-01D 20241011 City Council Draft Master Plan-Memo.docx



Wade Trim Associates, Inc. 500 Griswold Street, Suite 2500 • Detroit, MI 48226 313.961.3650 • www.wadetrim.com

Memorandum

To: City of Mackinac Island Planning Commission

From: Adam Young, AICP, Project Manager

Date: October 2, 2024

Subject: Master Plan - Complete Draft Plan

Background

After a more than year-long planning process that featured surveys, stakeholder discussions, town meeting, public open house, and monthly progress meetings (12 total), the Master Plan Steering Committee has prepared a complete draft of the 2024 Master Plan. This draft, dated September 10, 2024, is being provided for your review. An electronic copy of the draft report is available for download from the City website at the following link: https://www.citvofmi.org/community/page/master-plan-update-sept-2024

The draft 2024 Master Plan is an update of the City's previous plan adopted in 2018. Although the overall structure and many elements of the 2018 plan remain in place, the 2024 Master Plan includes numerous changes and additions. The following is a summary of key changes and additions found in this draft:

- The background studies chapters (Chapter 2 through 5) have seen significant revisions to document the many changes that have occurred within the city over the past 5 years.
- Chapter 6 has been updated to document the planning process that was followed and summarize the feedback that was received from citizens and stakeholders during the many engagement opportunities.
- In light of the findings of the background studies and feedback received from citizens and stakeholders, the Steering Committee:
 - Reviewed and incorporated a variety of changes within the Goals and Policies sections of Chapter 6
 - Reviewed and made limited changes to the Future Land Use narrative and map within Chapter 7
 - Updated the listing of recommended zoning ordinance changes within Chapter 8
 - Established a new Implementation Matrix that serves as a guide for future actions needed to implement the vision of the Master Plan (Chapter 8)

Planning Commission Action Requested

Before a new master plan can be adopted, the Michigan Planning Enabling Act requires the draft plan to be distributed to surrounding communities, county, and other specified entities for review. To initiate this State-required review process, the City Planning Commission needs to forward the draft plan to the City Council, who must then authorize the distribution of the draft plan for review. City of Mackinac Island October 2, 2024 Page 2

The following is a suggested motion for the Planning Commission:

I move to forward the draft 2024 Master Plan to the City Council for review and request that the Council authorize the distribution of the draft plan for review in accordance with the Michigan Planning Enabling Act.

Master Plan Adoption Process

Once the draft plan is authorized for distribution by City Council, letters will be sent out to the surrounding communities, county, and other specified entities containing a link to the draft plan. These entities will have 63-days to provide comments back to the City in writing. After the 63-day review period has ended, the Planning Commission may hold a legally noticed public hearing. After the public hearing, the Planning Commission may adopt the plan.

If you have any questions, please feel free to reach out to me at 313.961.3651 or ayoung@wadetrim.com.

ACY:Ikf MCK 2013-01D 20241002 Master Plan Complete Draft-Memo.docx

Table of Contents

Draft Report – September 10, 2024

City of Mackinac Island 2024 Master Plan

City of Mackinac Island 2024 Master Plan	Adopted	. 2024
Water Resources		
Soils		
Topography		
Geology		
Climate		
Chapter 3: Natural Resources		
Age of Housing Units		
Housing Values and Rent		
Housing Occupancy Characteristics		
Housing Units and Housing Structure Types		
Employment		
Education		
Income		
Disability Status		
Average Household Size		
Households and Families		
Racial Composition		
Age Distribution		
Seasonal and Tourist Population		
Year-Round Population Trends		
Chapter 2: Demographic and Economic Profile		10
Status of Planning and Zoning for the City of Mackinac Island		9
Government/Community Organization		9
History and Significance		5
Location and Regional Context		2
Purpose and Planning Process		2
Chapter 1: Introduction		1

Floodplains	
Wetlands	
Woodlands and Flora	
Wildlife and Fish	
Sites of Environmental Contamination and Concerns	
Surface Water Discharge Permits	
Air Quality	
Chapter 4: Existing Land Use	34
Patterns of Land Ownership	
Existing Land Use Analysis	
Chapter 5: Community Services, Facilities, and Transportation	46
Water Distribution and Sewage Collection	
Stormwater	50
Solid Waste	
Other Utilities	
Police, Fire, and Emergency Medical Services	
School	
Recreation	
Municipal, State, and Federal Facilities	535
Civic Organizations and Churches	
Transportation	
Airport	59
Chapter 6: Community Goals and Policies	61
Public Input	
Foundational Planning Principles	69
Goals and Policies Introduced	
Planning and Community Engagement	
Community and Development Character	
Historic Preservation	
Housing	
Natural Environment, Public Lands, and Recreation	

Adopted _____, 2024

Transportation	
Infrastructure and Public Services	
Chapter 7: Future Land Use	80
Introduction	
Future Land Use Classifications	
Chapter 8: Zoning Plan, Implementation and Adoption	85
Introduction	
Zoning Plan	
Grants and Capital Improvements Investments	
Recreation Planning	
5-Year Master Plan Review	
Implementation Matrix	

Chapter 1: Introduction

Mackinac Island is a community comfortable with its history. Reminders survive of the Island's heritage as a Native American gathering place, a French missionary settlement, military and fur trading post, fishing station, and a favorite and healthful destination for wealthy Victorian travelers. This unique heritage led to the designation of the entire Island as a National Historic Landmark.

One of the most unique aspects of Mackinac Island is the horse tradition. The horseless carriage was first banned in the village in 1898 and then in the State Park in 1901. The automobile ban carries on to this day. Horses transport goods and people year round. Horse-drawn drays pick up household items, mail, commercial goods, hay and construction material from the ferry docks in the season and the airport in the wintertime. Horse manure, rubbish, and construction debris is hauled by horsepower to the solid waste facility. Some residents keep horses for their own personal use and enjoyment. Horses are also available for rental by visitors. Horses are not only for work, but also for fun. Miles of wooded trails are available for riding. Horse culture is what makes Mackinac Island so special and different from other tourist towns.

> The Island is a small town with close family relationships and a sense of shared history. It is one of the country's premier tourist destinations, and a highly desired location for vacation and retirement homes.

An alternative to horsepower is the bicycle. Residents use bikes daily for work, school, errands, and recreation. It is an essential mode of transportation unique to the Mackinac Island community. Bicycle rental businesses flourish during the Summer season. Visitors often bring their own personal bikes. Competition for the right of way and parking spaces is considerable. The interaction of horses, bikes and pedestrians requires unique planning tools for traffic control.

The City of Mackinac Island is an exceptional Michigan community with special land use circumstances and concerns. The Island is a small town with close family relationships and a sense of shared history. It is one of the country's premier tourist destinations, and a highly desired location for vacation and seasonal living. Business thrives on the island, but is hampered by the lack of housing for employees which directly competes with the need for affordable housing for new island families.

Life on Mackinac Island is not completely unlike that of the mainland. Residents do things in a different way and within the confines of a small island without automobiles.

Mackinac Island Public School holds classes for preschool through high school. Students travel to and from school by foot, bicycle, horse-drawn taxi or snowmobile. School children regularly travel off Island to attend special programs, participate in sports and competitive events. On average, there are 70 students in school per year, with an average graduating class of six.

Employment on the Island consists mainly of hospitality related jobs, as well as important services such as construction, education, administration and medical services. Some residents own and operate their own businesses. The busy tourist season runs from April until November. Wintertime on Mackinac Island is generally quiet and serene and attracts some tourists and visitors; however, significant construction work also

occurs on the Island during the off-season, which can impact the Island's otherwise serene character through construction-related noise and traffic. A few local accommodations and restaurants are open for the entire year to serve residents and welcome visitors. Groomed trails welcome skiers and the many community events are open to all visitors. Island residents relax and enjoy the less hectic season spending time with family and friends and participating in community events.

Life on the Island does present special challenges. About 82 percent of the Island is a State Park under the direction of the Mackinac Island State Park Commission, enacted by legislation in 1895. The remaining 18 percent (less than one square mile) of the Island is privately owned and is in high demand for commercial and residential development. Because of this, affordable housing for the local year-round community is extremely scarce, and housing for seasonal employees is difficult to secure.

Purpose and Planning Process

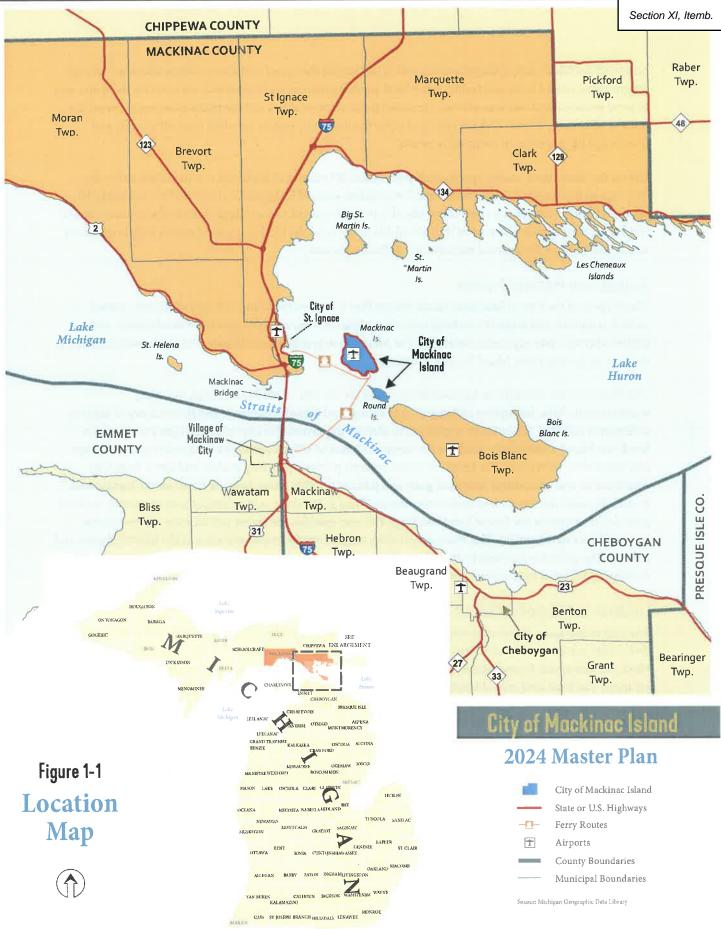
The purpose of the City of Mackinac Island Master Plan is to preserve Island culture and history, protect natural resources, and support a thriving economy, while confronting challenges from development and limited infrastructure expansion capability. The Master Plan provides guidelines for future development and is the basis of the Mackinac Island Zoning Ordinance.

This Plan presents extensive background information for the City of Mackinac Island, including socioeconomic data, description and mapping of natural and historic resources, and an inventory of existing community facilities. Information is analyzed to identify important characteristics, changes and trends for Mackinac Island. Community concerns are identified based on citizen participation in meetings, workshops and stakeholder interviews. The results of recent surveys, previous planning studies, and input from City commissions and committees produced goals and policies to guide future land use based on the background studies, key land use trends, and community issues. These goals, along with a detailed map of existing land use, provided the basis for the Future Land Use Map. The map specifies the extent and location for the various types of future development. This Plan also provides suggestions for implementation of the identified goals and policies. The guidance provided by this Master Plan will be utilized in updating the Zoning Ordinance and developing a Capital Improvement Program.

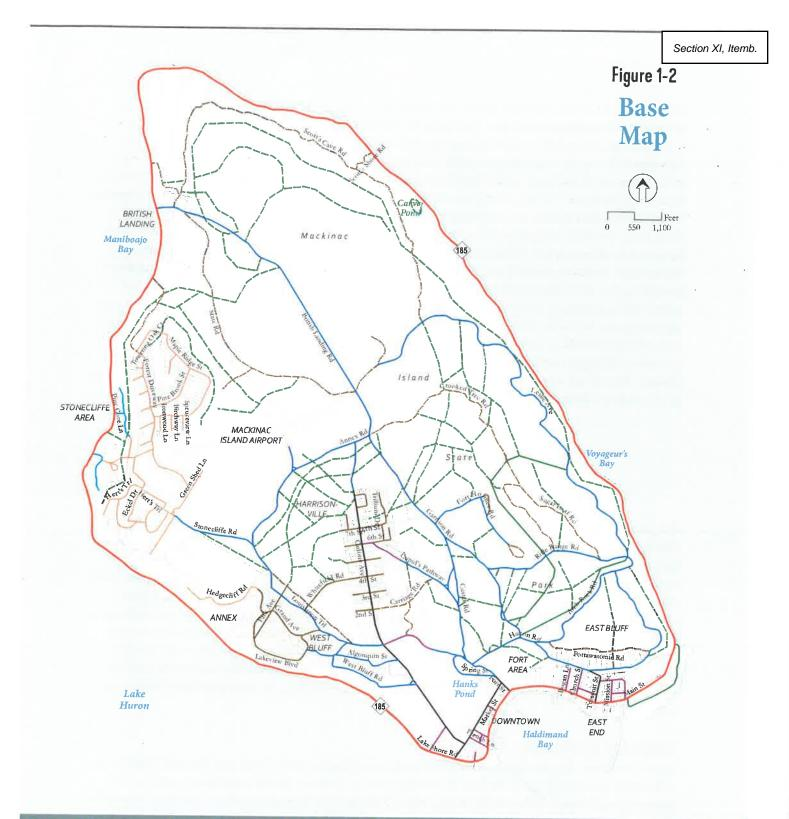
Location and Regional Context

The City of Mackinac Island is located in the Straits of Mackinac between Lake Huron and Lake Michigan, three miles east of the City of St. Ignace. According to the City charter, the City includes the land areas of Mackinac Island and Round Island and the navigable waters adjacent to the islands for a distance of one mile off shore. The total land area of Mackinac Island (not including Round Island) is approximately 2,221 acres (3.5 square miles) including about 8.5 miles of Lake Huron shoreline. Only 400 acres on Mackinac Island are under private ownership, and the remaining 1,821 acres (approximately 82 percent) are owned by the State of Michigan.

For reference, **Figure 1-1** shows the regional location and transportation facilities while **Figure 1-2** provides a parcel line and base map of Mackinac Island.



April 2024



City of Mackinac Island

- State Highway
- City Major (Asphalt)
- City Local Improved (Asphalt)
- State Park Improved (Asphalt)
- Private Improved (Asphalt)
- City Local Unimproved (Gravel)
- ---- State Park Unimproved (Gravel)
- Private Unimproved (Gravel)
- Paved Bike Trail
- -- Footpath/Trail

Property Lines

Water Bodies

Road Source: City of Mackinac Island Master Plan (2018) Property Line Source: Mackinac County Equalization, 2018 July 2024



4241 Old US 27, Suite F Gaylord, MI 49734 www.WadeTrim.com

Mackinac Island is not only a regional tourist destination, but draws visitors from all over the world. The Island has a tremendous appeal, as a community that has changed little since well before the automobile. Mackinac Island is a premier tourist destination and has a significant impact on tourism and economics throughout the region. The economies of the communities in the Straits area are interdependent with the tourist economy of Mackinac Island. Retail businesses, motels, and restaurants have been attracted to both St. Ignace and Mackinaw City to serve the tourists visiting the Island and surrounding areas. Two ferry companies that serve the Island operate out of Mackinaw City and St. Ignace from April until the end of October. One ferry service continues to the Island from St. Ignace, weather and ice permitting. When the boats quit, public access is limited to air travel. North Country Aviation, based in Gaylord, provides year round service to the Island from Charlevoix, Gaylord, and Harbor Springs. Additionally, Fresh Air Aviation, based in Charlevoix provides service to the Island from St. Ignace. Air service is frequently coordinated with commercial and charter flights arriving at the Pellston Regional Airport, as well as other points. Charter flights, instruction and sightseeing also part of the service. Mackinac Island State Park maintains the airport on the Island with private and commercial traffic. A number of people reach the Island by private boat, enjoying the updated facilities at the State of Michigan marina. Mackinac Island is a popular port of call for the growing Great Lakes cruise industry. Ports of call vary from one route to the next, but Mackinac Island presently is a stop for several cruise lines including Viking Cruises, Pearl Seas Cruises, and Victory Cruise Line.

> The economies of the communities in the Straits area are interdependent with the tourist economy of Mackinac Island.

The primary tourist season is the summer months of June, July, and August, with July being the peak. A series of activities and events occur throughout the summer months on the Island. The spring and fall seasons are also popular, but to a lesser extent. Many political, professional, and civic organizations hold working conferences on the Island. State and federal dignitaries are visitors, as well. There are coordinated promotional efforts to boost tourism during the spring and fall, offering packages including reduced hotel rates, ferry tickets, carriage tours, and shopping specials. Packages are also used to promote special events on the Island or in nearby Mackinaw City or St. Ignace. The winter season has its special charm, although accommodations, restaurants and retail services are limited. The beauty and serenity of the Island make for an unforgettable experience. Community events and those sponsored by the State Park are enjoyed by all. Outside activities pursued throughout the winter include cross country skiing, snowshoeing, ice skating and quiet hikes on snow covered trails.

History and Significance

Due to its strategic location in the center of the Great Lakes system and the Straits area, Mackinac Island is one of the oldest inhabited places in the State of Michigan and the Midwest. Before European occupation, the Straits area was home to Ojibwa (Chippewa), Odawa (Ottawa), and Potawatomi tribes. Collectively referred to as the Anishinabeg people, these tribal groups migrated from the Atlantic coast during the Woodland period (1000 B.C. to 1650 A.D.). The Island's name derives from the native word, Michilimackinac, meaning, "Land of the Great Turtle." The name alludes to the Island's humped profile, like a huge turtle rising out of the water The Native American style of life in the Straits was semi-nomadic. Archaeological studies show evidence of summer fishing camps on Mackinac Island, where plentiful stocks of trout, pike, sturgeon, herring, and whitefish were harvested. The Straits also functioned as a center of inter-tribal communication and trade. The

Island is regarded by Native Americans as a place of great spiritual importance; the first land to appear after the Great Flood, and the place of origin for Native peoples.

European settlement in the Straits began in the late seventeenth century, with exploration parties, Jesuit missionary outposts, and French fur trading villages. In 1670, Father Claude Dablon established a mission on Mackinac Island to re-settle and protect his followers, a small band of displaced Hurons. The following year the group relocated to St. Ignace, to take advantage of better agricultural land. In the 1690, the first French fort was constructed in the Straits at St. Ignace to guard French commercial fur trading interests in the region. Throughout the late 1600s and early 1700s, the area grew in military and trade significance. The French built Fort Michilimackinac at what is now Mackinaw City in 1714. In 1761, the British took control of the fort, as a result of the Seven Years' War.

The Island is regarded by Native Americans as a place of great spiritual importance; the first land to appear after the Great Flood, and the place of origin for Native peoples.

By 1781, the British re-located the fort to the more defensible Mackinac Island, on land purchased from the Ojibwa. Ste. Anne's Church, along with other buildings, was hauled to the Island across the frozen Straits, to encourage re-settlement of the non-military mainland community to the Island. The new fort, Ft. Mackinac, was located on the bluffs overlooking the harbor. The civilian community settled below and west of the fort, along what today are Main and Market Streets. A wooden palisade wall was constructed around these streets for further protection.

At the end of the Revolutionary War, the Treaty of Paris, negotiated in 1783 between Great Britain and the new United States, technically ceded Mackinac Island to the Americans. Due to the remote location and lack of adequate troops, Americans did not actually take control of the fort until 1796. Meanwhile, by the 1790s, settlement began to occur beyond the palisade wall perimeter. Several farms were developed on the Island, including the 110 acre farm of Dr. David Mitchell (at what is now Harrisonville and the upper part of the Grand Hotel Jewel Golf Course), the George Schindler farm on the southwest bluff, the Ambrose Davenport farm in the present-day Hubbard's Annex area, and the Simon Champaign farm near the present-day Stonecliffe and Woods Golf Course.

The British captured the fort at the beginning of the War of 1812. The assault was launched by night from the unprotected north side of the Island (British Landing). British cannon were placed on high ground behind the fort. The overwhelming force and strategic location forced a quick American surrender. Several attempts were made by American forces to displace the British. In 1814, the British constructed "Fort George" on the hill north of Ft. Mackinac, to guard against another rear attack. A significant attempt on August 4, 1814, known as the Battle of Mackinac Island, ended in defeat for American forces.

In December 1814, the Treaty of Ghent gave control of the Fort back into American hands. In July 1815, the last British troops left the Island, and "Ft. George" was re-christened "Ft. Holmes."

With military matters resolved, the fur trade at Mackinac Island flourished, under the leadership of John Jacob Astor and the American Fur Company. Astor's warehouse on Market Street (now the Community Hall) functioned as industry headquarters. It is interesting to note that the permanent Island population in the 1820s

City of Mackinac Island 2024 Master Plan

Adopted _____, 2024 Page - 6

was about 500 persons, including French Canadians, Native Americans, Metis (of French and Indian heritage), and Americans; very close to the permanent Island population at the time of the 2010 Census. During the summer trading season, the number increased to approximately 2,000. During the 1820s, a religious revival movement brought about the founding of the Mission School (1823) and Mission House (1825), in an effort to convert French Catholics, Native Americans, and Metis to Protestant Christianity.

In 1836, a U.S. treaty with Ojibwa and Odawa bands specified that payment for purchased Native American lands in Michigan be made over a twenty-year period in provisions as well as cash. Mackinac Island was designated as the payment distribution point, drawing 4,000 Native Americans to the Island each September. This increased the Island's importance as a provisioning center and commercial hub, as well as a focal point for Native American culture and crafts. In turn, this sparked the interest of American and foreign tourists and travelers to the region. The "Indian Dormitory" was built under one clause of the 1836 treaty, intended to serve as temporary Native American housing during provisioning visits. In fact, the structure was largely used as the office for agent Henry Schoolcraft and as a payment distribution center.

By 1840, over trapping and changes in fashion brought the Island's fur era to an end. Gradually, furs were replaced by fish as items of trade. Commercial fishing operations took over harbor dock space, and by 1845 more than 20,000 barrels of processed fish were shipped annually from the Island. The disposal of fish entrails became a major sanitary issue, and ordinances were passed against such disposal in the (then) Village limits. The "Borough Lot," in front of the current Grand Hotel, was designated as the disposal area. Later, this area became a squatter's haven, a so-called "Shanty Town."

The advent of railroads on the mainland increasingly replaced water-born transportation, decreasing the Island's importance as a fishing and general shipping headquarters. Tourism had by then begun to supplement the Island economy. The American Fur Company buildings were converted into the Astor House Hotel as early as 1836; Mission House began accepting tourists by the 1840s; the Island House opened in 1852; and the Lake View House in 1858. But tourism and summer cottage construction really got underway after the Civil War. In 1875, America's second National Park was established on Mackinac Island. That same year, two areas within the park were set aside to lease for cottages and summer homes. These lots on the East and West Bluff were not actually surveyed and available for construction until 1885. Meanwhile, Gurdon S. Hubbard had built "The Lilacs" cottage in 1870. He subdivided and sold adjacent lands as "Hubbard's Annex to the National Park" beginning in 1882. By the late 1800s, Mackinac Island had become a nationally known summer retreat, outstanding for its clean air, beautiful scenery, and high society. As well-to-do families flocked to the island, modest carpenter-gothic cottages were frequently replaced by or remodeled into elaborate Queen Anne style mansions. The signature project of this era was construction of the Grand Hotel in 1887. The Grand joined the Murray (1882), Chippewa (1902), and Iroquois (1902) hotels in hosting an ever-increasing array of summer residents and guests.

Tourism development stimulated a wide variety of support services, both on the Island and mainland. Rail lines and passenger ships increased in number and service frequency. Retail trade adapted quickly to tourism. The Murdick family began making fudge in the 1880s. The decision to ban automobiles from the Village in 1898, and from the Park in 1901, protected the horse-drawn carriage and bicycle businesses that continue to give the Island its special charm and niche in the region's tourism industry. The importance of horses for Island transportation is also discussed in Chapter 5, Community Services, Facilities and Transportation. In 1894, the Federal government decided to close Fort Mackinac. Efforts by Michigan's congressional delegation averted an economic disaster by arranging to transfer the Fort and Park to the State of Michigan. In 1895, Mackinac Island State Park became Michigan's first state park, administered by the newly created Mackinac Island State Park Commission. Early on, the Commission became active in preserving and interpreting the Park's historic resources; its first project was renovating and adapting the Officers' Stone Quarters as a military museum. Marquette Park, an Island focal point, was designated by the Commission in 1898 and landscaped in 1905. The statue of Father Marquette was unveiled in 1909.

In 1895, Mackinac Island State Park became Michigan's first state park, administered by the newly created Mackinac Island State Park Commission.

Although many Island businesses had a difficult time surviving the Depression, post-war economic recovery and construction of the Mackinac Bridge brought new waves of visitors to the Island. The Mackinac Bridge opened to traffic on November 1, 1957, uniting the two peninsulas of Michigan. Increased regional growth in recreation and tourism pose new challenges for the Island. Mackinac Island's long and unique history has left a significant physical legacy.

Historic Sites and Districts

Historic resources are an extremely important factor to consider during the process of preparing the Master Plan. A detailed survey of buildings on Mackinac Island conducted by the State Park in 1970-71 estimated that there were at the time over 120 buildings dating from the latter half of the nineteenth century which had significant architectural and historic value. The walls of Ft. Mackinac are some of the oldest remaining manmade structures in the State of Michigan, and the Island is a location of important Native American archaeological sites. In 2010, Michigan Bureau of History records indicated that there were 32 Island buildings or sites on the State Historic Register. Ten of these sites are also on the National Register of Historic Places and the Island has enjoyed National Landmark status since 1951. A listing of the 32 national and state registered historic sites on the Island is included as **Appendix A** of this Plan.

Created under the authority of the Michigan Local Historic Districts Act, Public Act 169 of 1970, a local historic district is a historically significant area that is protected by a historic district ordinance. The local unit of government appoints a historic district commission to review proposed work to the exterior of resources in the district to determine if the work meets the Secretary of the Interior's Standards and Guidelines for Rehabilitation. Designating an area as a local historic district is one of the few ways a community can provide legal protection for its historic resources.

The City of Mackinac Island currently has five historic districts. In 2010, the City of Mackinac Island formed a Historic District Commission (HDC). Under the Commission's leadership, three historic districts were established covering portions of the Island. The geographic location and extent of these historic districts is shown on **Figure 1-3**. The three initial historic districts were:

- Hubbard's Annex Historic District
- Market & Main Historic District
- West End Historic District

Adopted _____, 2024 Page - 8

The City's Historic District Commission is charged with applying the Secretary of the Interior's Standards and Guidelines for Rehabilitation when evaluating an application for work within one of the City's historic districts. In 2016, the HDC prepared and adopted architectural guidelines to serve as a guide for the Commission when evaluating proposed projects. Design guidelines are necessarily general basic principles, as every historic building is different and each project is unique. The guidelines are general so as to apply to a wide variety of building types and situations.

In 2024, the entire Island was studied to consider whether additional local historic districts should be established, and a Historic District Study Committee was created to lead the effort. The Historic District Study Committee recommended the establishment of two new historic districts on the east end of the island: the Mission Historic District and Small Point Cottage Historic District. These two new historic districts were adopted by City Council on May 1, 2024 and April 17, 2024, respectively. The limits of these new historic districts are shown on **Figure 1-3**.

Government/Community Organization

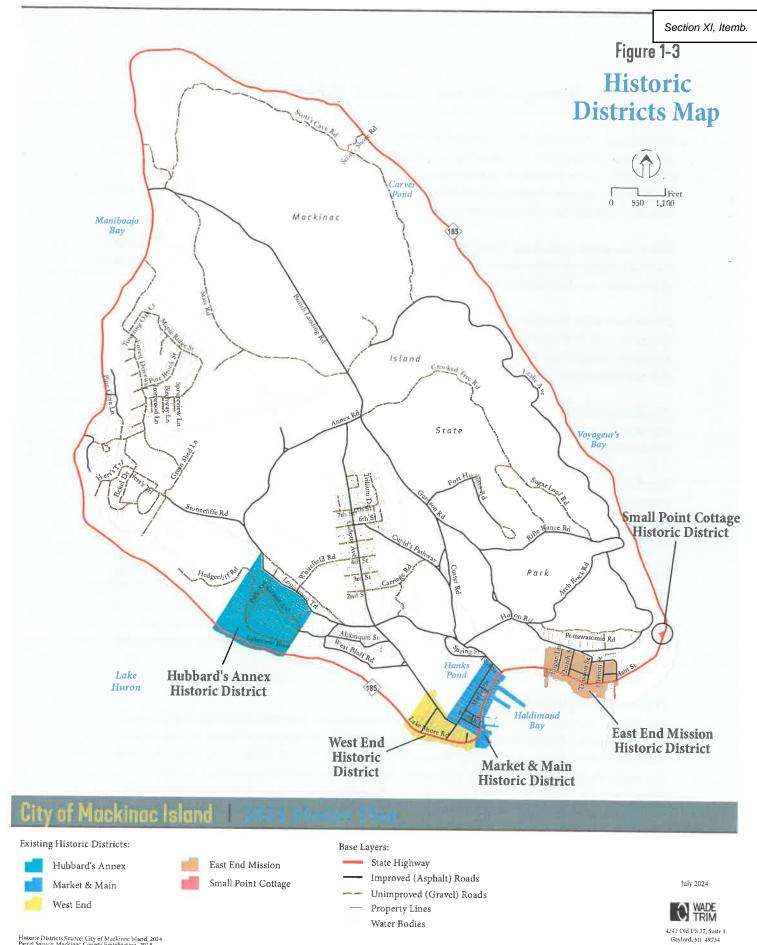
Mackinac Island's first form of governmental organization was that of a military garrison. Although later established as a Borough in 1817 and a Village in 1875, Mackinac Island was established by charter as a City in 1899. The City Council, headed by the mayor, serves as the legislative or governing body for the City. The dayto-day administration of the City is primarily handled by the Mayor, Mayor's Assistant, City Clerk, City Treasurer, and support staff.

Because the majority of Island land area is State owned and designated as State Park, the influence of State policy is great. The Mackinac Island State Park is administered by the seven-member Mackinac Island State Park Commission, with members appointed by the governor. The Park Commission is a key stakeholder on Mackinac Island and was consulted during the development of this Plan. Existing development on State land consists of the State Park Commission offices, residences and support facilities, the Mackinac Island airport, property leased to the City of Mackinac Island for public utilities and recreation (resource recovery center, waste water treatment plant, water reservoirs, Great Turtle Park), Wawashkamo Golf Course, The Greens of Mackinac, Grand Hotel's Jewel Golf Course, Mackinac Community Equestrian Center and approximately forty-three acres of land leased for private residential purposes.

Status of Planning and Zoning for the City of Mackinac Island

The City Council established a Planning Commission in the early 1980s. The Planning Commission serves as the zoning commission and, as such, monitors the implementation of the Zoning Ordinance to ensure that proposed development is consistent with the City's Master Plan.

Mackinac Island is governed by local zoning. The Planning Commission is responsible for the preparation and adoption of the Master Plan to guide development of the City of Mackinac Island. A master plan developed in the mid-1980s was never adopted. The Island's first master plan, City of Mackinac Island Comprehensive Municipal Master Plan, was adopted August 4, 1999. A review and update was completed March 22, 2011. A zoning ordinance review and update was completed November 12, 2013. The most recent Master Plan was adopted October 9, 2018. Michigan law requires that a zoning ordinance correspond with an adopted master plan. After the completion of this Master Plan, the Zoning Ordinance will need to be reviewed to correspond to land use policies established by the Plan.



Historic Districts Source: City of Mackinac Island, 2024 Parcel Source: Mackinac County Equalization, 2018

93

www.WadeTrim.com

Chapter 2: Demographic and Economic Profile

Population and household characteristics are essential components to consider in the development of any master plan. An analysis of a community's population and household characteristics provides a foundation upon which a major portion of a master plan is based. While an evaluation of a community's current characteristics provides insight to immediate needs and deficiencies, population projections provide a basis for determining future land use requirements, public facility needs, and essential services.

Due to the nature of Mackinac Island as a tourist destination, the community receives a significant number of seasonal residents as well as daily visitors. The year-round population and the summer population, consisting of tourist and non-tourist categories, must be considered in the planning process.

This section of the Plan examines several elements that are central to understanding a community's overall population and housing characteristics. These items include population growth patterns and population shifts, age/gender breakdowns, racial composition, household size, housing characteristics, income characteristics, and employment patterns.

This demographic analysis relies on several key data sources. Figures from the decennial U.S. Census reports, including the most recent 2020 Census, are utilized, where available. The decennial census reports from the Census Bureau are 100% counts of every citizen in the country.

Another key data source is Esri (a leader in GIS software, location intelligence and mapping), who produces independent demographic and socioeconomic estimates for the United States using a variety of data sources, beginning with the latest decennial census data as a base and adding a mixture of administrative records and private sources to capture change. Esri data is available for 2023, with 5-year estimates for the year 2028.

Finally, data on certain detailed demographic topics is only available through the American Community Survey (ACS) 5-year estimates, made available by the U.S. Census Bureau. ACS data is derived from a sample survey of citizens by the Census Bureau. It should be noted that, although the ACS data offers valid insights into certain population characteristics, the data contains a margin of error. For smaller sample sizes, such as for a small community like Mackinac Island, the ACS produces larger sampling errors. For this reason, the Census Bureau's decennial census reports and Esri data is used when available.

Year-Round Population Trends

The City of Mackinac Island's year-round population has changed little over the past several decades. U.S. Census figures for 2020 indicate a population of 583 persons. In discussing the Census data for the City, it is important to note that the Census tally, taken on April 1, does not count residents who reside elsewhere on that day (many Mackinac Island residents who spend winter months elsewhere are not back by April 1). The figures presented in the 2020 Census do not reflect the actual number of persons residing on the Island in the Summer months. Although this situation is common throughout northern Michigan recreational/resort areas, the influx of seasonal residents on Mackinac Island during the Summer months is tremendous. This is evident by the fact that more than 70 percent of the City's total housing units were classified as vacant, of which 96 percent were occupied for seasonal, recreational, occasional, or migrant worker use according to the 2020 Census.

According to the 2020 Census, more than 70 percent of the City's total housing units are classified as vacant, of which 96 percent are occupied for seasonal, recreational, occasional, or migrant worker use

Table 2-1, below, highlights population trends for Mackinac Island from 1950 through 2023. The highest population level occurred at the 1960 Census count, but the population dropped significantly by 1970. The high 1960 population can be explained by the temporary presence of Moral Re-Armament (MRA) on the Island at the time the 1960 Census was taken. Between 1970 and 2010, the year-round population of the island fluctuated, with modest declines or increases each decade. Between 2010 and 2020, the year-round population increased by 8.44 percent from 492 to 583.

The 2023 year-round population estimate from Esri suggests that the year-round population has continued to increase and now stands at 640. Esri estimates that the year-round population of Mackinac Island will remain steady through 2028, with a slight decrease of 7 residents over the 5-year span.

			Po	-Table 2 pulation 7					101-
1000			City of Mac	kinac Islaı	nd, 1950 – :	2023			
Year	1950	1960	1970	1980	1990	2000	2010	2020	2023*
Population	572	947	517	510	469	523	492	583	640
Change from Previous Census		65.40%	-45.40%	-1.40%	-8.00%	11.50%	-5.98%	8.44%	

*2023 Estimate per Esri.

Sources: 1950-2020 U.S. Census; 2023 Esri Demographic and Income Profile

It should be noted that the accuracy of the Census is only as complete as information provided by the residents. Some people are leery of answering all the Census questions, such as the number of people living in the house.

Seasonal and Tourist Population

For most communities, a discussion of the year-round population would be sufficient when planning for community needs. The City of Mackinac Island is different from most communities in that respect. Because tourism is the City's central industry, the community experiences a tremendous influx of visitors during the summer months. Without an actual census count, it is difficult to calculate the City's seasonal population. Some factors to consider when determining the seasonal population are tourist related employment, vacation homes, available hotel rooms, State Park attendance, and ferry service to Mackinac Island. Estimates suggest the Island experiences an average daily seasonal population of nearly 22,500 persons, of which roughly 5,000 are seasonal employees. For planning purposes, an attempt has been made to estimate the Island's prime tourist season population without duplication. **Table 2-2** illustrates the calculations used for the estimate.

Seasonal Employees

Most Island businesses, including hotels, restaurants, and retail establishments operate only during the tourist season of May through October. According to the Mackinac Island Tourism Bureau, these seasonal operations employ about 5,000 individuals during the prime tourist time (mid-June through August). Some of the major Island employers are the Mackinac Island State Park, Grand Hotel, Mission Point Resort, and Mackinac Island Carriage Tours.

Table 2-2 Estimated Seasonal Population					
Mackinac Island	والعرب الم				
Category	Number				
Year-round residents (per 2023 Esri Demographic Profile)	640				
Seasonal residents (654 seasonally-occupied housing units * 2.14 persons per household, derived from Esri 2023 estimates)	1,400				
Hotel and lodging @ full occupancy (1,503 rooms @ 2 persons per room, per 2016 survey)	3,006				
Seasonal employees (per Tourism Bureau - February 2023)	5,000				
Daily transient visitors via ferries					
(1.2 million annual visitors 2024 estimate, divided by 100 days)	12,000*				
Daily transient visitors via cruise ships					
(19,148 passengers in 2023 per Tourism Bureau, divided by 100 days)	191*				
Boat slips at full occupancy (80 slips @ 2 persons per boat)	160				
Airport traffic	80				
Total estimated daily population during summer season	22,477				

Data Sources: U.S. Census Bureau; Esri Demographic and Housing Profiles; Mackinac Island Tourism Bureau; ferry service operators. Estimates compiled by Wade Trim.

Note: The estimates above represent a seasonal average, and the population is expected to be even higher on peak days, such as festival or holiday weekends.

*The figures represent an average of the total visitors spread evenly across the 100 days. In reality, certain days, such as holidays and weekends, will feature many more visitors than other days.

Although the two ferry lines employ a significant number of people, the Michigan Department of Labor and Economic Growth lists the number of employees where the main office is located. Consequently, many ferry employees are counted in Mackinaw City or St. Ignace. The employment numbers reported by the State are based on self-reported numbers employers provide on quarterly tax returns. The completeness of the information is reliable.

Seasonal Residents

For some visitors, the Island provides the perfect setting for seasonal or vacation homes. According to the 2020 Census, over 70 percent of housing on the Island is considered vacant, 96 percent of which is occupied for seasonal, recreational, occasional, or migrant worker use. By applying the 96 percent seasonal occupancy rate to the estimated 681 total vacant units (per Esri in 2023), we can assume that roughly 654 units are seasonally occupied. Visitors in this category may stay for as long as the entire summer, while others may only stay for a few weeks. When applying the persons per household average of 2.14 (per Esri in 2023) to the 654 estimated

seasonally occupied units, we can assume that approximately 1,400 additional persons may reside in these units during the summer months. Additionally, the Tourism Bureau estimates roughly 5,000 resident seasonal employees living on the Island during these summer months.

Seasonal Tourism - Lodging

The Tourism Bureau reports that approximately 1,500 hotel rooms are available on the Island. The Island guest room figure includes bed and breakfast facilities as well as hotels. According to the Tourism Bureau, occupancy rates of nearly 100 percent are recorded during the peak months of July and August. The slower months of May, June, September, and October generally experience occupancy rates of 80 to 95 percent.

Seasonal Tourism - Daily Transient Visitor Counts

Another determinant in estimating the summer population is to review attendance figures from the Mackinac Island State Park Commission. Fort Mackinac, one of the Island's major attractions, receives approximately 225,000 visitors during the season. While there has not been any tremendous increase in recent years, the figures show a steady and significant level of tourist attraction to the Island. The number of visitors to the Fort peaks from early July to mid-August.

It is important to look at the number of tourists who use ferry, cruise ship and airport services to visit Mackinac Island. According to the City, approximately 30 planes arrive or depart from the Island each day.

According to the Mackinac Island Tourism Bureau, in 2023, a total of 19,148 visitors came to Mackinac Island via cruise ships. Dividing this number by the approximately 100-day long peak season results in an average of 191 visitors per day.

Although specific figures from the individual passenger ferry service operators are not available, a ferry service operator was contacted in 2024 who estimated that, in total, approximately 1.2 million passengers annually use ferry services. Dividing this number by the approximately 100-day long peak season results in an average of 12,000 visitors per day.

The City collects a "flat rate" franchise fee from each ferry company. This flat rate was established as part of a new agreement in 2012; previous to this agreement, franchise fees were based on ticket sales. The ferry operators indicate that the number of passengers varies year to year. Approximately 55 to 60 percent of the passengers travel from Mackinaw City; the remaining passengers travel from St. Ignace.

While all of these factors still cannot accurately calculate the Island's exact seasonal population, it is important to remember that the figure increases many times over the year-round population. Because tourist and short-time visitors draw on municipal services, the City of Mackinac Island, therefore, needs to continue to provide these services and plan for an estimated daily seasonal population of roughly 22,500 persons.

Age Distribution

Information on age distribution within a population can assist the community in matching public services to community characteristics and in determining what, if any, special needs specific resident groups might have.

The age distribution of the City of Mackinac Island's year-round residents in 2023 is presented in **Table 2-3**, with comparisons to Mackinac County and the State of Michigan.

		Ta	able 2-3			1000
		Popula	ation by Ag	e		
City of Mack	inac Islan	d, Mackina	ic County a	nd State of	Michigan – 2	2023
	Mackina	c Island	Mackina	c County	State of M	ichigan
Age Group		*		%		96
Under 5	29	4.5	377	3.5	528,483	5.2
5-9 years	29	4.5	470	4.3	577,543	5.7
10-14 years	32	5.0	544	5.0	610,784	6.0
15-19 years	28	4.4	519	4.8	639,875	6.3
20-24 years	22	3.4	355	3.3	646,908	6.4
25-34 years	80	12.5	972	9.0	1,286,710	12.7
35-44 years	87	13.6	1,075	9.9	1,236,846	12.2
45-54 years	86	13.4	1,324	12.2	1,237,077	12.3
55-64 years	102	15.9	1,961	18.1	1,398,648	13.9
65-74 years	91	14.2	1,970	18.2	1,164,357	11.5
75-84 years	43	6.7	974	9.0	562,418	5.6
85 years and over	11	1.7	290	2.7	208,391	2.1
Totals	640	100.0	10,831	100.0	10,098,040	100.0
Median Age	46	5.5	5	3.4	41.	1

Source: 2023 Esri Demographic and Income Profile

As **Table 2-3** demonstrates, year-round residents of Mackinac Island in the young adult (25-34), familyforming (35-44), and empty nester (45-54) age categories make up a larger percentage of the total population (39.5 percent) in comparison to both the County (31.1 percent) and the State (37.2 percent). At 21.8 percent, the percentage of younger age groups (age groups 24 years or under) on Mackinac Island is comparable to the County (20.9 percent), but much lower than the State (29.6 percent). The percentage of older age groups (age groups 65 years and over) on Mackinac Island (22.6 percent) is lower than the County (29.9 percent) but higher than the State (19.2 percent).

According to 2023 Esri data, the median age of year-round residents of the City of Mackinac Island is 46.5 years (up from 43.1 years in 2010). Mackinac County's median age is older at 53.4 (up from 49.0 years in 2010). The median age of the State, at 41.1 years (up from 38.8 years in 2010), is younger than both the Island and the County.

According to Esri, the City's median age is anticipated to increase to 47.3 years by 2028. Similarly, both the County and State's median age is also anticipated to increase over the next 5 years.

It is difficult to get an accurate gauge of the age distribution of the tourists and seasonal residents. In the past, the seasonal employee population was primarily comprised of college age persons. However, in recent years, seasonal employees tend to be older, and more often foreign born.

Racial Composition

Mackinac Island's year-round population is somewhat racially diversified. According to Esri estimates, of the 640 permanent residents in 2023, 486 (75.9 percent) are White. Native Americans are an important resident minority group numbering 86 persons or 13.4 percent of the Island's year-round population. A total of 43 residents (6.7 percent) were listed as Two or More Races. The remainder of the population comprised of Black or African American (16 persons), Asian (1 persons), and Some Other Race (8 persons). The racial composition of Mackinac County is similar to that of the Island, with 73.9 percent White, 16.0 percent Native American, and the remainder of the population classified as other races.

Native Americans are an important resident minority group numbering 86 persons or 13.4 percent of the Island's year-round population

Households and Families

Census data for 2020 indicates a total of 293 (year-round) households within the City of Mackinac Island, which is an increase from 240 households in 2010. Esri estimates indicate that the total number of households will remain steady through the year 2028, staying at 293 total households.

Per the 2020 Census, of the City's 293 households, 106 or 36.2 percent were married couple households, while 31 or 10.6 were cohabitating couple households. A total of 124 households (42.3 percent) were comprised of individuals living alone. 52 households (17.7 percent) contained children under the age of 18.

Census data for 2020 indicates a total of 147 (year-round) families within the City of Mackinac Island, which is an increase from 128 families in 2010. Esri estimates indicate that the total number of families will remain steady through the year 2028, staying at 147 total families.

Average Household Size

According to the 2020 Census, the average household size for Mackinac Island is 1.96. However, Esri estimates for 2023 suggest that the average household size is higher at 2.14. This is an increase from the average household size of 2.05 back in 2010. Data from Esri suggests that the average household size on the Island will remain steady over the next 5 years (2.13 by 2028).

In contrast to the average household size on Mackinac Island, which has increased since 2010 and will remain steady over the next 5 years, the average household sizes within Mackinac County and the State of Michigan have decreased since 2010 and are expected to continue to decrease through 2028. For the County, the average household size was 2.19 in 2010, decreased to 2.11 in 2023, and will continue to decrease to 2.07 by 2028. For the State, the average household size was 2.49 in 2010, decreased to 2.42 in 2023, and will continue to decrease to 2.39 by 2028.

Disability Status

According to the 2021 ACS 5-year estimates, zero persons on the Island under the age of 17 are reported to have a major physical disability. In the 18 to 64 years category, 23.4 percent of Islanders are listed with a disability, as compared to 22.4 percent for the State. In the 65 years and over category, 96.5 percent of the Islanders have mobility and self-care limitations, while State statistics are listed as 71.3 percent. The City wishes

to accommodate this special population, as well as the number of visitors from across the State and elsewhere that may have mobility limitations.

Income

Income statistics for year-round residents of Mackinac Island, Mackinac County and the State of Michigan are presented in **Table 2-4** as taken from the 2023 Esri Demographic and Income profiles. 2010 values are from the U.S. Census. Generally, the median household income and per capita income levels for the year-round residents of the City are comparable to the County but below the levels for the State of Michigan as a whole. However, the income levels for the City, County and State have all increased since 2010 and are expected to increase over the next 5 years, from 2023 through 2028.

According to Esri in 2023, 76 or 25.9 percent of the 294 (year-round) households in the City of Mackinac Island are classified as low income, while 188 or 63.9 percent are middle income. The City's low income household percentage is slightly higher than the County (24.8 percent) and is also higher than the State (20.7 percent). However, between 2023 and 2028, the percentage of low income households on the Island is expected to decrease to 23.2 percent, while middle income household percentage is expected to increase to 65.2 percent.

Table 2-4 Income Statistics City, County, and State – 2010, 2023, 2028											
Place	Median	Household	Income	Per Capita Income							
	2010	2023	2028	2010	2023	2028					
Mackinac Island	\$48,594	\$57,911	\$64,787	\$27,451	\$35,295	\$39,531					
Mackinac County	\$39,339	\$57,006	\$63,968	\$22,170	\$37,147	\$43,584					
Michigan	\$48,432	\$65,287	\$75,808	\$25,135	\$38,288	\$44,180					

Source: 2023 Esri Demographic and Income Profile

Education

Education is an important factor in analyzing the capabilities of the local work force and in the economic vitality of a community. The U.S. Census Bureau tracks educational attainment by recording the percentage of citizens who have graduated from high school and who have gone further and obtained a bachelor's degree. Statistics from the 2000 and 2010 Census indicate that a higher proportion of Island residents (25 years of age or older) are high school graduates or higher, as compared to Mackinac County and the State as a whole. Additionally, a higher proportion of Island residents (25 years of age or older) have obtained a bachelor's degree or higher educational level, as compared to Mackinac County and the State as a whole. Although, the 2021 ACS data suggests the amount of high school or higher and bachelor's or higher persons has decreased on the Island. These values may be subject to dispute, seeing as though the margin of error for this data is very high compared to the Island's total population (refer to Table 2-5). It should be noted that these numbers apply only to the Island's year-round population.

				ons 25 Years 2000, 2010,		
Place	High S	ichool Grad Higher %		Bachelor	s Degree or	Higher %
	2000	2010	2021	2000	2010	2021
Mackinac Island	84.1%	94.5%	80.5%	31.1%	29.6%	28.9%
Mackinac County	82.5%	89.1%	91.5%	14.9%	20.1%	24.7%
Michigan	83.4%	89.3%	91.6%	21.8%	28.6%	30.6%

Source: 2000/2010 U.S. Census; 2017-2021 American Community Survey 5-Year Estimates

Employment

The Michigan Department of Technology, Management & Budget (DTMB), regularly publishes employment data. Employment data on the civilian labor force is presented in **Table 2-6**, comparing Mackinac County and the State at regular intervals from 1990 through 2022 (the DTMB does not have this data available for the City). The unemployment rate for Mackinac County has traditionally been higher than that of the State as noted in the table. Additionally, it is notable that, while the unemployment rate for the State has declined since 2014, the unemployment rate for the County has risen since 2014.

	Table 2-6 Labor Market Statistics Mackinac County and Michigan – 1990-2022												
State of MI	1990	1995	2000	2005	2010	2014	2018	2022					
Labor force	4,620,000	4,835,000	5,144,000	5,097,000	4,799,000	4,754,000	4,966,000	4,833,000					
Employed	4,262,000	4,577,000	4,953,000	4,754,000	4,194,000	4,408,000	4,756,000	4,624,000					
Unemployed	358,000	285,000	190,000	344,000	605,000	346,000	210,000	209,000					
Unemployment rate	7.7%	5.3%	3.7%	6.7%	12.6%	7.3%	4.2%	4.3%					
Mackinac Co	1990	1995	2000	2005	2010	2014	2018	2022					
Labor force	6,236	7,274	6,881	6,590	5,560	5,316	4,312	4,223					
Employed	5,343	6,411	6,368	5,938	4,746	4,723	3,550	3,525					
Unemployed	893	863	513	652	814	593	762	698					
Unemployment rate	14.3%	11.9%	7.5%	9.9%	14.6%	11.2%	17.7%	16.5%					

Source: Michigan Department of Technology, Management & Budget

Employment data at the City level for 2023 is available through Esri. Esri estimates that, of the 545 year-round residents of Mackinac Island who are age 16 or older, 524 are participants in the labor force. Of these, 514 are employed and only 10 are unemployed. This results in an unemployment rate of 1.9 percent, which is exceptionally low when compared to both the County and State. This data is evidence of the robust tourist economy on Mackinac Island.

It is also important to remember that the unemployment rate for the Island and similar seasonal communities is higher during the winter months and lower during the summer months, reflecting the nature of tourism's seasonal work. Because of the area's tourism character, the majority of employment is in lower paying service producing industries rather than in goods producing industries. In 2023, based on Esri data, 33.5 percent of Island residents were employed in the service industry (termed "Accommodation/Food Services"), which far exceeded any other industry category. The purpose of reviewing these employment statistics is to stress the important role of the Island as a major employment center for Mackinac County and the region during the summer season.

Housing Units and Housing Structure Types

According to the decennial census reports, the total number of housing units on Mackinac Island increased from 565 in 2000 to 1,002 in 2010. However, the 2020 Census recorded a decrease to 980 total housing units. Overall, however, this is an increase of 73.5 percent between 2000 and 2020. Esri estimates that there are 975 total housing units on the Island in 2023, which will decrease slightly to 963 total housing units by 2028.

Discussion on housing structure types in this section is derived from 2021 ACS information. As **Table 2-7** shows, the distribution of housing structure types for the City of Mackinac Island is considerably different than the County as a whole. Much of this difference can be accounted for in provision of multiple-unit structures for summer employees. For Mackinac Island, there is a much more even distribution of housing unit types compared to the County. The largest percentage of housing structures in the City (as of the 2021 ACS) are 1 unit structures (detached or attached), at 40.0 percent; however, for the County as a whole, more than 80 percent of structures are 1 unit structures (detached or attached). Following closely behind 1 unit structures, the second highest percentage of housing units in the City were 2-4 unit structures at 27.1 percent of total City housing stock. Ten or more unit structures comprise 24.6 percent of total City housing stock, while units in 5-9 unit structures comprise 6.2 percent of City housing stock.

	C	ity of Ma	ckinac	Type of Island ar		ig Struct		000, 201	0, 2021			
1.000			Mackin	ac Island					Mackina	c County		
Structure Type	20	100	20	10	20	21	20	00	20	10	20	24.
	4	16	8	- %	1	16	j#	16		86		16
1 unit attached or detached structures	370	65.3%	428	58.2%	427	40.0%	7,878	83.7%	8,903	82.3%	8,640	81.9%
2-4 unit structures	134	23.6%	138	18.8%	289	27.1%	364	3.9%	437	4.0%	489	4.6%
5-9 unit structures	28	4.9%	62	8.4%	66	6.2%	109	1.2%	164	1.5%	151	1.4%
10 or more unit structures	26	4.6%	95	12.9%	262	24.6%	170	1.8%	235	2.2%	512	4.9%
Mobile home or trailer	9	1.6%	12	1.6%	23	2.2%	892	9.5%	1,080	10.0%	763	7.2%
Totals	567	100%	735	100%	1,067	100%	9,413	100%	10,819	100%	10,555	100%

Source: 2000/2010 U.S. Census; 2017-2021 American Community Survey 5-Year Estimates

Housing Occupancy Characteristics

Housing occupancy characteristics for the City and County are presented in **Table 2-8**. Of the 975 total housing units on the Island per 2023 Esri data, 294 or 30.2 percent were occupied year-round and 681 or 69.8 percent were vacant. In comparison to 2010, the City's occupied housing percentage has increased (from 24.0 percent to 30.2 percent) and conversely, the City's vacant housing percentage has decreased (from 76.0 percent to 69.8 percent).

Of the 294 occupied housing units in 2023, 181 (or 61.6 percent) were renter-occupied, while 113 (or 38.4 percent) were owner-occupied. Since 2010, the number and percentage of renter-occupied housing units has increased significantly, from 104 units (43.3 percent of all occupied units) to 181 units (61.6 percent), while the number and percentage of owner-occupied housing units has decreased significantly, from 136 units (56.7 percent of all occupied units) to 113 units (38.4 percent).

The profile of housing on Mackinac Island is substantially different from the County as a whole. While a significant percentage of Mackinac County's housing units are seasonally occupied, the percentage is not nearly as high as on the Island. In terms of owner and renter occupancy, a much higher percentage of Mackinac County's housing units are owner-occupied and much lower percentage or renter-occupied in comparison to the Island.

Housing occupancy characteristics for the City of Mackinac Island reflect a heavy seasonal population. The lure of island living, along with the abundant recreational opportunities, have attracted people to Mackinac Island, many of whom reside here during the summer months. As mentioned earlier in this section, according to the 2020 Census, of the City's total housing units classified as vacant, 96 percent were occupied for seasonal, recreational, occasional, or migrant worker use.

City	H of Mackin			y Characte) and 202	3		
Mackinac Island Mackinac County									
Category	20	010	2023		2010		2023		
		%		96		56	2	*	
Occupied Housing	240	24.0%	294	30.2%	5,024	46.6%	5,090	48.5%	
Owner - Occupied	136	13.6%	113	11.6%	3,937	35.8%	3,818	36.4%	
Renter - Occupied	104	10.4%	181	18.6%	1,087	9.9%	1,272	12.1%	
Vacant Units	762	76.0%	681	69.8%	5,986	54.4%	5,409	51.5%	
Total Housing	1,002	100%	975	100.0%	11,010	100%	10,499	100.0%	

Source: 2023 Esri Housing Profiles

Housing Values and Rent

One comparative measure of the local housing stock is housing value. In 2000, the median value of owneroccupied housing units on the Island was \$170,000. According to figures compiled by the 2023 Esri housing profile, this median value has sharply increased to \$438,000. The median value of owner-occupied housing units for the County and State, per the 2023 Esri data, is much lower at \$186,229 and \$222,633, respectively.

This sharp increase in housing values on Mackinac Island is reflective of numerous factors, both inside and outside the Island. Local factors include the high desirability of living on the Island, historic significance of housing stock, high construction costs on the Island, waterfront land values, and limited availability of owner-occupied homes. The primary outside factor is the current state of the nation-wide housing market, featuring high demand for housing which has pushed up housing prices. According to Esri, the median value of owner-occupied housing units is expected to increase to \$448,077 by 2028.

Table 2-9 shows the distribution of owner-occupied housing units by value in 2021, based on ACS 5-year estimates. Of the 152 owner-occupied units recorded by the ACS, only 11 were valued at less than \$100,000, and only 10 were valued between \$100,000 and \$200,000. A total of 29 units were valued between \$200,000 and \$300,000. The remainder were valued at more than \$300,000, including 24 units which were valued at more than \$1,000,000.

Also shown in **Table 2-9**, median rental values on the Island (\$908) are notably higher than that of the County (\$649), but are more comparable to State values (\$969). It should be noted that the 2021 ACS data is a sample count and contains margin of error. Further, confidence in the reported value of contract rent is greater than confidence in the reported values of owner-occupied homes. Renters are asked to state a fact -- how much is monthly rent. Homeowners are asked to state an opinion -- how much do they estimate the home would sell for.

Compa	rative Distri City, C				Rent	
Financial	Mackinac Island		Mackinac Co.		Michigan	
Characteristics	-	**		26		*6
VALUE: Owner- Occupied Housing Units	152	100.0	3,741	100.0	2,966,347	100.0
Less than \$50,000	0	0.0	324	8.7	255,911	8.6
\$50,000 - \$99,999	11	7.2	883	23.6	342,898	11.6
\$100,000 - \$149,000	0	0.0	800	21.4	407,304	13.7
\$150,000 - \$199,999	10	6.6	516	13.8	484,498	16.3
\$200,000 - \$299,999	29	19.1	550	14.7	683,100	23.0
\$300,000 - \$499,000	43	28.3	470	12.6	566,674	19.1
\$500,000 - \$999,999	35	23.0	155	4.1	192,293	6.5
\$1,000,000 or more	24	15.8	43	1.1	33,669	1.1
Median Housing Value	\$422,3	700	\$139,2	200	\$199,1	00

City of Mackinge Island 2024 Master Plan

Adopted _____, 2024 Page - 21

RENT: Occupied Units Paying Rent	232	100.0	995	100.0	1,027,094	100.0
Less than \$500	37	15.9	227	27.8	105,122	10.2
\$500 - \$999	101	43.5	546	54.9	444,517	43.3
\$1,000 - \$1,499	78	33.6	127	12.8	348,689	33.9
\$1,500 or More	16	6.9	45	4.5	128,766	12.5
Median Rent	\$908	3	\$649)	\$969	

Source: 2017-2021 American Community Survey 5-Year Estimates

Housing Affordability

The housing stock in a community should be affordable to its residents. If housing costs are prohibitive, housing needs remain unmet in spite of housing unit availability. On the Island, housing affordability is an increasingly important issue for many year-round residents and seasonal employees. Some long-time year-round residents and descendants are finding it difficult to meet rising costs and, combined with other difficulties of Island living, are having to relocate to the mainland. As discussed earlier in this Chapter, the vast majority of the jobs are low paying seasonal service industry jobs, and yet housing costs are significantly above average and continuing to rise.

Total household income determines the price range of affordable housing for virtually all families. One method of determining housing affordability is to correlate housing values to household incomes. It can generally be determined that a household can afford to own a home that is no more than three times the household's yearly gross income. Thus, it is assumed that a household earning \$50,000 per year can afford a home that is \$150,000 or less in value. As noted in earlier in **Table 2-4**, the median household income on Mackinac Island, as recorded by the 2023 Esri profiles, was \$57,911. The median value of owner-occupied housing units was \$438,000. This median housing value is more than 7 times the median household income, suggesting a housing affordability concern on the Island.

According to the Esri Demographic and Income Profiles, the median value of owner-occupied housing units on the Island is more than 7 times the median household income on the Island, suggesting a housing affordability concern

Another method for evaluating housing affordability is the percentage of income a household spends on housing costs. Typically, housing costs should not exceed 30 percent of a household's gross income. According to the 2021 ACS, of the owner-occupied housing units on the Island with a mortgage, 32.2 percent were occupied by households who were paying more than 30 percent of their household income on monthly ownership costs. According to the 2021 ACS, of the occupied housing units on the Island occupied by renters, 27.6 percent were occupied by households who were paying more than 30 percent of their gross income in rental costs. Both of these figures further suggest a housing affordability concern on the Island.

Age of Housing Units

Typically, the economically useful age of residential housing units is approximately 50 years. Due to the historic nature of Mackinac Island and the value of the housing units, it is not surprising that over fifty percent of the total housing units are approaching or are over 50 years old (built earlier than 1970). **Table 2-10**, below, compares residential housing unit age for Mackinac Island, Mackinac County, and the State of Michigan based on data provided by the 2021 ACS. As is shown, the largest percentage (43.2 percent) of housing units on the Island were built in 1939 or earlier. This is reflective of the historic character of the Island, and is a much higher percentage than found in both the County and State. However, due to the care and concern of Island residents, older homes in the community have largely been preserved in good repair.

Compa	rative Age of Structu City, County, an		ig Units
Year Structure	Mackinac Island	Mackinac County	Michigan
	%	*	
2020 or later	0.0%	0.1%	0.1%
2010-2019	1.1%	3.4%	3.7%
2000-2009	11.3%	10.4%	9.9%
1990-1999	9.0%	14.3%	13.0%
1980-1989	17.8%	14.4%	9.8%
1970-1979	7.2%	15.7%	15.3%
1960-1969	8.2%	10.3%	11.8%
1950-1959	1.5%	9.9%	14.6%
1940-1949	0.6%	5.5%	7.2%
1939 or earlier	43.2%	16.0%	14.5%
Totals	100%	100%	100%

Source: 2017-2021 American Community Survey 5-Year Estimates

Chapter 3: Natural Resources

Some of the significant attractions for the residents and visitors of Mackinac Island are the area's natural environment, fresh air, and island setting. The natural environment that attracts people to the area also imposes constraints on the use of the land. Often, the alteration of sensitive environments creates problems that cannot be easily corrected. An analysis of the City of Mackinac Island's physical environment can assist government officials in planning for future use. This Chapter includes resource discussions of climate, geology, topography, soils, water, wetlands, and wildlife.

Climate

The climate of the Island is similar to that of other parts of the Eastern Upper Peninsula, particularly those areas near the Straits of Mackinac. Generally, the summers are very mild and enjoyable, with the average May-September temperature in the 50s (F). The season of above freezing temperatures on the Island typically lasts about four and one-half months, from mid-May to early October. During the winter, the temperature typically hovers around freezing for December, January, and February with temperatures occasionally dropping to 15 to 20 degrees below zero. Snowfall averages about 93 inches annually, with seasonal variation ranging from 40 to 120 inches. Annual precipitation averages about 30 inches. The effects of Lakes Michigan and Huron are somewhat diminished due to the proximity of the Upper and Lower Peninsulas. Lake-effect snow is virtually nonexistent and fall and spring temperatures are also influenced with temperatures staying warmer in the fall and cooler in the spring. Because of this, Mackinac has about 180 frost-free days per year, which is higher than many of the surrounding inland areas.

Table 3-1 Climate Summary Statistics Mackinac Island Area, 1991-2020 Averages			
Category	St. Ignace/Mackinac Bridge		
Avg. Temp January	13.6 deg. F		
Avg. Temp February	13.5 deg. F		
Avg. Temp March	19.9 deg. F		
Avg. Temp April	31.2 deg. F		
Avg. Temp May	41.9 deg. F		
Avg. Temp June	52.4 deg. F		
Avg. Temp July	59.1 deg. F		
Avg. Temp August	59.0 deg. F		
Avg. Temp September	53.1 deg. F		
Avg. Temp October	42.1 deg. F		
Avg. Temp November	31.7 deg. F		
Avg. Temp December	22.8 deg. F		
Average Annual Precipitation	27.9"		
Average Annual Snowfall	93.0"		

Source: National Oceanic and Atmospheric Administration U.S. Climate Normals, 2020

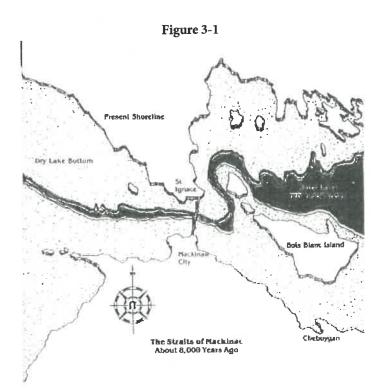
Climatic conditions significantly influence the environment of the area, affecting the operation of municipal services as well as the economic development. The climate is particularly important on Mackinac Island because of its direct bearing on tourism. **Table 3-1** documents some important weather statistics recorded at two weather stations near Mackinac Island: St. Ignace and the Mackinac Bridge.

Geology

According to geologists, the bedrock underlying Mackinac Island was laid down during the Devonian age of the Paleozoic Era. Mackinac Island is part of a bowlshaped bedrock complex called the Michigan Basin. The bedrock on the Island is Garden Island Formation. The limestone features of the Island were formed

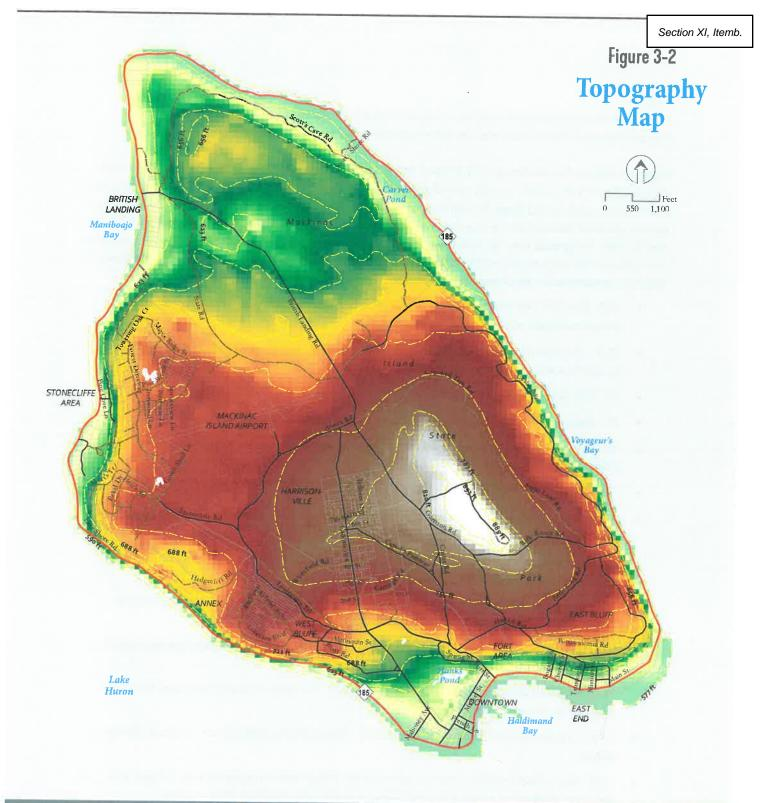
Draft Report - September 10, 2024

approximately 350 million years ago. Mackinac Island first appeared as the last glacier retreated north of the straits about 15,000 years ago. About 9,000 years ago, (over a period of approximately 2,000 years), Lake Algonquin receded to reveal Mackinac Island. The "Island" during this epoch was the tip of the peninsula which extended through Round Island and Bois Blanc Island and connected to the mainland near Cheboygan (see **Figure 3-1**). During the Lake Nipissing period, approximately 4,000 years of relatively high precipitation caused the lake to gradually rise to a level about 50 feet higher than Lake Huron is today. The erosion sensitive nature of limestone, combined with the erosive power of the historic Great Lakes washed away softer materials, resulting in the magnificent limestone formations found on the Island, such as Skull Cave, Sugar Loaf, and Arch Rock.



Topography

The topography of Mackinac Island is wedge shaped, with a high point of greater than 885 feet above sea level (see **Figure 3-2**). The low elevation, located along the shoreline, is about 590 feet, as compared to 577 feet for Lake Huron. The significant bluffs are primarily located on the southwest edge of the Island and along the eastern and southeastern edges of the Island. These bluff areas are comprised of the St. Ignace-Rock Outcrop Complex soil type, with slopes between 35 and 75 percent (see **Figure 3-3**). Round Island's topography is similar to Mackinac Island, with steep slopes on the northeast side of the Island and a single high point with an elevation of approximately 680 feet.



City of Mackinac Island

Digital Elevation Model:

-14K.16

Higher Elevations

Lower Elevations

- Base Layers:
 - State Highway
 - Improved (Asphalt) Roads
- --- Unimproved (Gravel) Roads
- **Property** Lines Water Bodies

Topography Source: Mackinac County Digital Elevation Model, Michigan Geographic Data Library Parcel Source: Mackinac County Equalization, 2018

10 Meter (33 Ft) Contour Lines

July 2024



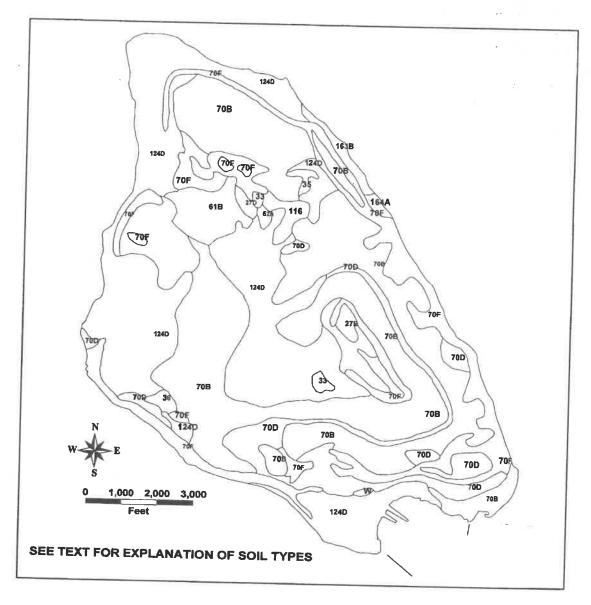
Soils

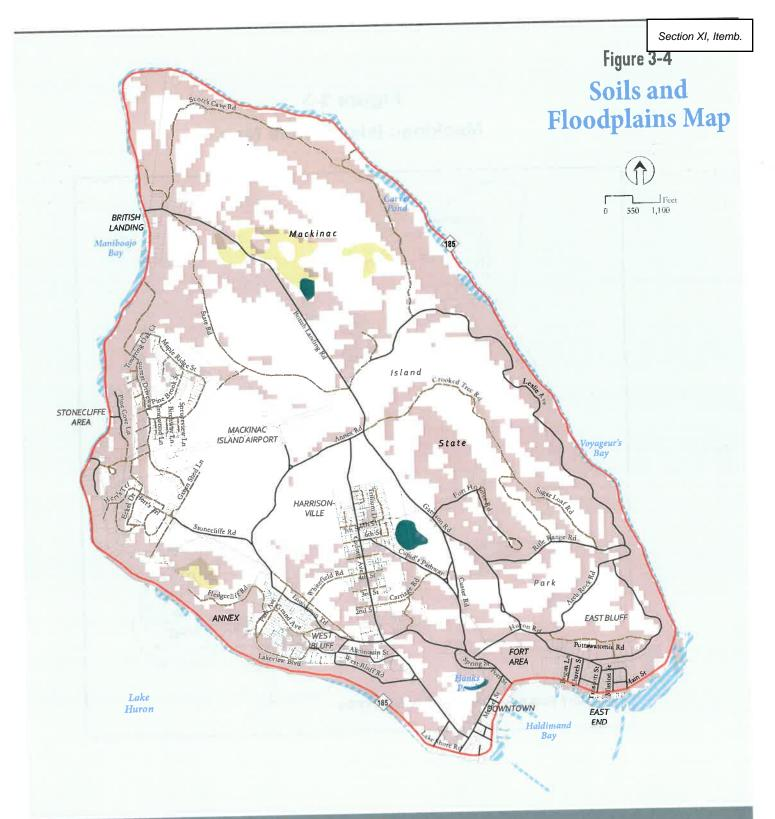
One important determinant of land use is the soil's suitability for a variety of uses. The physical and engineering properties of a soil type should be considered before development occurs.

Figure 3-3 shows the distribution of soil types throughout Mackinac Island. St. Ignace silt loam (70B) and Alpena gravelly loam (124D) are the two most predominant soil types on the Island. While the soil association information presented in **Figure 3-3** and steep slope and hydric soils presented in **Figure 3-4** can be used as a general guide for management of large undeveloped tracts of land, it should not be used for development of specific sites. For specific sites, the Mackinac County Soil Survey should be consulted. The following is a brief description of the soil associations found on Mackinac Island. The soil survey for Mackinac County shows 14 different associations for Mackinac Island.

- 27B Greylock Fine Sandy Loam: (1 to 6 percent slopes) Nearly level and undulating areas on ground moraines, end moraines, and drumlins.
- 27D Greylock Fine Sandy Loam: (6 to 15 percent slopes) Gently rolling and rolling areas on ground moraines, end moraines, and drumlins.
- 33 Pits, Sand and Gravel
- 35 Histosols and Aquents, ponded: Depressions, beaver dam areas, and marshes.
- 36 Markey and Carbondale Mucks: Depressions on ground moraines, lake plains, and outwash plains.
- 52A Ingalls Fine Sand: (0 to 3 percent slopes) Nearly level areas on lake plains and outwash plains.
- 61B Paquin Sand: (0 to 6 percent slopes) Nearly level and undulating areas on outwash plains and lake plains.
- 70B St. Ignace Silt Loam: (0 to 6 percent slopes) Nearly level and undulating areas on bedrockcontrolled ground moraines and lake benches.
- 70D St. Ignace Silt Loam: (6 to 15 percent slopes, rocky) Gently rolling and rolling areas on bedrock-controlled ground moraines and lake benches.
- 70F St. Ignace-Rock Outcrop Complex: (35 to 75 percent slopes) Very steep areas on bedrockcontrolled ground moraines and lake beaches.
- 116 Udipsamments and Udorthents (Nearly Level) Flat areas that were excavated for borrow material, or cut and fill areas.
- 124D Alpena Gravelly Loam: (0 to 15 percent) Nearly level to rolling areas on glacial lake beach ridges.
- 163B Esau-Zela Complex: (0 to 3 percent slopes) Ridge-swale complex on beach ridges; Esau on low ridges with slopes of 0 to 3 percent; Zela in swales with slopes of 0 to 2 percent.
- 164A Moltke Loam: (0 to 3 percent slopes) Nearly level areas on lake plains and outwash plains.







City of Mackinac Island

Base Layers:

State Highway

Improved (Asphalt) Roads

- Soils, Slopes and Floodplains:
- Non-Hydric Soils Hydric Soils
- Soils Not Classified
- Slopes Greater That 10%
- State Flood Hazard Areas
- Unimproved (Gravel) Roads -----Property Lines
- Water Bodies

Soils Source: S\$URGO Soil Data, USDA Natural Resource Conservation Service; Slope Source Derived from Digital Elevation Model Special Flood Hazard Area Source; FEMA, December 15, 2022 Parcel Source: Mackinac County Equalization, 2018 Jaly 2024



Gaylord, MI 49734 www.WadeTrim.com

Water Resources

Although the Island is located in the Lake Huron end of the Straits of Mackinac, there is very little surface water located on the Island. The only surface water visible on the United States Geological Survey topographical maps is a pond associated with Grand Hotel Golf Course. Additionally, a small creek on the west side of the Island, Brown's Brook, is fed by underground springs and flows year-round. There are a number of seeps with water trickling out of the limestone slopes cut on the east and west sides of the island. A small spring also feeds into Croghan Water on the Northwest side of the Island.

The water quality surrounding the Island is considered excellent. The lake water is the source for all drinking water which is filtered for use on the Island (see Chapter 5 – Community Facilities, Services and Transportation).

Floodplains

Floodplain information is made available by the Federal Emergency Management Agency (FEMA) through its National Flood Insurance Program (NFIP) (December 15, 2022 effective date for Mackinac Island). From a planning standpoint, this information is intended to promote floodplain management through implementation of sound land use within floodplain areas. Presently, there are several areas of the island, all of which are located along the shoreline, that fall within a "special flood hazard area." Special flood hazard areas are those having special flood, mudflow or flood-related erosion hazards where the NFIP's floodplain management regulations must be enforced and where the mandatory purchase of flood insurance applies. The special flood hazard areas on Mackinac Island have been determined in consideration of the base flood elevation of 585 feet above sea level. Most of the special flood hazard areas are immediately adjacent to the shoreline. The exceptions are the downtown and east end areas of the island, where floodplains extend slightly further beyond the immediate shoreline. Special flood hazard areas are shown on **Figure 3-4**. Efforts should be made to maintain these floodplain areas in their natural state to assure preservation of natural features and to limit damage to personal property. Some, but not all, of these special flood hazard areas are occupied as public parks or private open spaces.

Wetlands

Wetlands are unique and diverse ecosystems where water is found, either on the surface or near the surface, at various times during the year. These areas often contain poorly drained soils which support water-loving vegetation. Wetlands are also referred to as marshes, swamps or fens. Residents of Michigan are becoming increasingly aware of the value of wetlands. Beyond aesthetic value, wetlands protect the water quality of lakes and streams by filtering polluting nutrients, organic chemicals, and toxic heavy metals. Wetlands are closely related to high groundwater tables and serve to discharge or recharge aquifers.

Residents of Michigan are becoming increasingly aware of the value of wetlands. Beyond aesthetic value, wetlands protect the water quality of lakes and streams by filtering polluting nutrients, organic chemicals, and toxic heavy metals

Croghan Water is an important marsh, located at the north central portion of the Island, along British Landing Road. This area is a natural drainage area for rain and snow melt water. It is also fed by underground springs, which protect it from severe wet and dry cycles.

City of Mackinac Island 2024 Master Plan

Additionally, two wetlands are shown on the Soils Map (**Figure 3-3**). An emergent wetland is located along the shore on the east side of the Island, approximately one third of a mile south of the Wildflower Trail. This wetland (Carver Pond), a calcareous fen, referred to locally as Lone Lake, is dominated by herbaceous hydrophytic plants. A shrub/scrub wetland is located on the west side of the Island, northwest of Devil's Kitchen, and is dominated by woody vegetation less than six meters tall. Another wetland area borders Brown's Brook, especially near the mouth. There are also some less conspicuous wetland areas on both the east and west sides of the island.

Part 303 (Wetlands Protection) of Michigan's Natural Resources and Environmental Protection Act (P.A. 451 of 1994) defines wetlands as "land characterized by the presence of water at a frequency and duration sufficient to support, and that under normal circumstances does support, wetland vegetation or aquatic life, and is commonly referred to as a bog, swamp, or marsh." The act further specifies State jurisdiction depends on proximity to lake, stream, pond, or Great Lake, and/or having a direct hydrological relationship with it. Wetlands that meet the statute criteria are considered regulated and require a permit before draining, filling, dredging, or construction in a wetland.

Woodlands and Flora

The Island provides a variety of habitats and supports a broad diversity of plant species. Island habitats include the northern mixed hardwood forests, upland conifers, lowland conifers, meadows, beaches and marshes. Northern hardwoods are the predominant forest type on the Island, which includes sugar maple, beech, basswood, and red oak. The other forest types include upland conifers, such as white-cedar, white spruce, balsam fir, white pine, red pine, and hemlock. The lowland conifers include northern white-cedar, balsam fir, white spruce, eastern larch, and paper birch. A belt of predominantly northern white-cedar surrounds the Island, as is typical of islands in the Western Great Lakes.

Mackinac Island is located in a floral transition zone, between the boreal forests of the north, and the mixed hardwoods further south. The Island supports over 600 species of plants. A 1995 study of the Island flora found some previously resident native species missing, and many new introduced species.¹ The State of Michigan recognizes rare plants and classifies them according to the level of protection granted: endangered, threatened, or special concern. Some of the protected plants found on the Island include all the orchids, some ground pines (Lycopodium species), and Pitcher's Thistle. Additionally, the Dwarf Lake Iris (Iris lacustris), a State threatened species, is no longer found in the wild on the Island (though the original siting of this species type was found here in 1810). One plant listed as rare is the Twisted Whitlow Grass (Draba arabisans Michaux), which grows on large boulders and outcrops of limestone. Mackinac is one of only four counties in Michigan to have this plant.

Approximately 28 percent of the plant species on the Island are introduced species. Case in point is Norway Maples, which have been brought to the Island over the years and planted as shade trees in yards and along streets. Now, this nonnative species has established itself throughout the Island and is out-competing many of the native trees. Left unchecked, the aggressive Norway Maple may someday replace the native Sugar Maple as the dominant hardwood tree on the Island. In the last few years, great strides have been made in removing them and controlling their spread on State Park land, and individuals on private land are similarly being

Adopted _____, 2024 Page - 31

¹ Martin, Patricia L., A Floristic Study of the Vascular Plants of Mackinac Island, Michigan, Masters Thesis, Central Michigan University, 1995.

encouraged to remove and control their spread. Care should be taken to protect native flora and to eradicate exotic plants on the Island such as the following:

- Japanese Knotweed (Polygonum cuspidata)
- Phragmites (Phragmites australis)
- Common St. John's Wort (Hypercum perforatum)
- Wall Lettuce (Lactuca muralis)
- Golden Lungwort/Wall Hawkweed (Hieracium murorum)
- Purple Loosestrife (Lythrum salicaria)
- Black Spotted Star Thistle/Spotted Napweed (Centaura maculosa)
- Periwinkle/Myrtle (Vinca minor)
- Garlic Mustard (Alliaria petiolata)
- Japanese Knottweed (Fallopia japonica)
- Wild Parsnip (Pastinace satica)
- Common Buckthorn (Ramnus cathartica)
- Glossy Buckthorn (Rhamnus frangula)
- Crown Vetch (Securigera varia)

In addition to invasive species issues, our woodlands face threats from diseases. Beech Bark blight is killing the American Beeches on the Island and will probably claim 85 to 95 percent of these trees. Spruce bud worm is also damaging the White Spruce and Balsam Fir populations. Mackinac State Historic Parks has a checklist of wildflowers found on Mackinac Island, organized by family and specifies which species are introduced. A copy of this list is included in **Appendix B**.

Wildlife and Fish

The wildlife species found on the Island are typically smaller mammals, including squirrels, chipmunks, hares, raccoons, minks, river otters, beaver, coyote, fox and bats, our once most populous mammal. Unfortunately, the bat population has diminished lately due to the presence of White-nose syndrome first found in Mackinac County in the winter of 2013-2014. The disease is caused by the fungus Pseudogymnoascus destructans, which colonizes the bat's skin and usually results in death. It is estimated that 90 to 95 percent of the Little Brown Bat population has already been lost. During the winter, when the Straits of Mackinac is frozen, other larger mammals occasionally cross the ice from the mainland or neighboring islands. Due to the significant influx of summer tourists and the limited amount of wilderness area, very few larger mammals remain on the Island year round. However, since the last Master Plan, the island has seen the establishment of a permanent deer and coyote population. Like the non-native plants introduced to the Island, two non-native mammals were recently introduced to the Island and are now prolific. Gray squirrels were introduced in the 1970s at Fort Holmes, and eastern cottontails were introduced as recently as the 1990s.

A variety of bird species can be viewed on Mackinac Island, including species that reside on the Island yearround, summer breeding and nesting species, and those tha stop briefly during migratory flights. The yearround permanent species include: Chickadees, Nuthatch, and Purple Finch. The summer breeding species include: American Robin, the Yellow Warbler, Black Throated Green Warbler, Indigo Bunting, Ovenbird, American Redstart, Chimney Swift, and many others. Mackinac Island provides the appropriate habitats to support five species of eastern swallows during the summer. Birds that are occasionally spotted on the Island include the Broadwing Hawk, Osprey, and Great Gray Owl. Mackinac is on the flyway for migrating birds, especially hawks and eagles. Thousands pass over every spring and fall and, for the last three years, the Straits Area Raptor Watch has stationed a bird watcher to count the vultures, eagles, falcons, hawks and owls passing over Fort Holmes from March until early June. Mackinac Island State Historic Parks has a checklist of the bird species found on Mackinac Island. This checklist is included in **Appendix B**.

Fishing in the Straits area has been a significant part of the Island's history. Mackinac Island was one of the earliest fisheries in the upper Great Lakes. At the peak, in the middle part of the nineteenth century, the Island exported an estimated 25,000 barrels of fish annually.

Fishing in the Straits area has been a significant part of the Island's history. Mackinac Island was one of the earliest fisheries in the upper Great Lakes. At the peak, in the middle part of the nineteenth century, the Island exported an estimated 25,000 barrels of fish annually. The back bone of the fishing industry was the Lake White Fish, which spawn in abundance in the Straits of Mackinac, and also the Lake Trout. Today, in addition to those two species, there are a number of other fish in the Straits including Perch, Small Mouth Bass, Pike, Walleye, Brown Trout and Chinook salmon. The Chinook were introduced to the Great Lakes in an effort to control the invasive Alewife.

Although the Michigan Department of Natural Resources (MDNR) does not stock the Straits of Mackinac, there are some other stocking programs around the area that may influence the fishing around the Island. The local tribe of Native Americans is stocking one half million Chinook salmon at St. Martin's Bay annually. The MDNR also stocks Chinook salmon and brown trout at Detour. Today fishing from the Island is primarily recreational, with a few companies providing charter fishing excursions in the Straits area. The predominant fish caught is the King Salmon and the season is best during June, July, and early August.

Sites of Environmental Contamination and Concerns

Part 201 (Environmental Remediation) of the Natural Resources and Environmental Protection Act (PA 451 of 1994), as amended, provides for the identification, evaluation, and risk assessment of sites of environmental contamination in Michigan. The Remediation and Redevelopment Division (RRD) of the Michigan Department of Environmental Quality (DEQ) is charged with administering the law. A site of environmental contamination is identified by RRD as "a location at which contamination of soil, groundwater, surface water, air, other environmental resource is confirmed, or where there is potential for contamination of resources due to site conditions, site use, or management practices."

The RRD maintains a database on the agency's website of environmentally contaminated sites by county, showing the sites by name, pollutant(s), and site status. The current list (February 2023) identifies one site on Mackinac Island which qualify as a contaminated site per Part 201. The facility's name is Island Hardware (Facility ID# 00003237).

The current RRD list (February 2023) also includes two sites of environmental contamination which qualify as a result of a Baseline Environmental Assessment (BEA) prepared by a new or prospective property owner and disclosed to the DEQ pursuant to Part 201. One site is located at 6309-66 Main Street and 6550 Wendell Street (Site ID# 49000091). The other is located at 1 Lakeshore Drive (Site ID# 4900007).

A second list for Leaking Underground Storage Tanks (LUST) is also maintained by the RRD and is governed by Part 213 of the Natural Resources and Environmental Protection Act (PA 451 of 1994), as amended. The purpose of the program is to provide remedies for sites posing a threat to the public health, safety, or welfare, or to the environment, regardless of whether the release or threat of release is of a regulated substance. LUSTs are those contaminated sites with leaking petroleum products from underground tanks.

- <u>An Open LUST</u> site means a location where a release has occurred from an underground storage tank system, and where corrective actions have not been completed to meet the appropriate land use criteria. An Open LUST site may have more than one confirmed release.
- <u>A Closed LUST</u> site means a location where a release has occurred from an underground storage tank system, and where corrective actions have been completed to meet the appropriate land use criteria. In accordance with Section 21315(1) of Part 213, the DEQ may audit a closure report, wherein the results of corrective actions are documented, up to six months after receipt of the closure report. This audit window may result in a confirmed release(s) being reopened during the six-month time frame following receipt of a closure report if deficiencies are noted.

Enbridge Line 5 Pipeline

Of particular environmental concern is the nearly 70 year old Enbridge Line 5, a major oil pipeline in the Enbridge Lakehead System, which conveys petroleum from western Canada to eastern Canada via the Great Lakes states. Line 5 is particularly notable for passing under the Straits of Mackinac. Public concerns have focused on the risk of a spill under the Straits of Mackinac, the difficulty of controlling any spill that might occur, and the impact such a spill would have on Mackinac Island. According to Enbridge, the pipes under the straits have never leaked, are monitored 24 hours a day, and are regularly inspected by underwater autonomous vehicles. However, there have been numerous spills elsewhere in Michigan from Enbridge pipelines, including a major Line 5 spill at Crystal Falls in 1999, as well as the 2010 Kalamazoo River oil spill on Line 6.

Anchor strikes to the pipeline have occurred in recent years, including a June 2020 anchor strike that temporary shut down the pipeline to repair significant damage. In November 2020, the Governor of Michigan announced the termination of Enbridge's easement to operate Line 5 in the Straits of Mackinac and requiring them to decommission Line 5 by May 2021. The Governor's action was based on a finding that Enbridge has repeatedly violated the 1953 Easement and that the continued operation of the pipeline violates the state's solemn duty to protect the Great Lakes under the public trust doctrine. Legal battles between Enbridge and the State are ongoing.

Surface Water Discharge Permits

All point source discharges into surface waters are required to obtain a National Pollutant Discharge Elimination System (NPDES) permit, which is issued by the Michigan Water Resources Commission upon recommendation by DEQ, Surface Water Quality Division. Permit requirements generally address discharge limitations, effluent characteristics, monitoring and reporting requirements, along with facility management requirements. The wastewater treatment plant and water filtration plant are the only operations on the Island that currently hold point source discharge permits.

Air Quality

Air Quality is monitored by the Air Quality Division of the DEQ. Standards have been established as acceptable levels of discharge for any of the following air pollutants: particulate matter, sulfur dioxide, nitrogen dioxide, carbon monoxide, ozone, lead, and trace metals. These pollutants are monitored on a continuing basis at selected locations around the state. Monitoring in recent years has shown the level of pollutants in the region to be within the established acceptable standards. Air discharge permits are required for businesses discharging more than the acceptable level of any of the regulated air pollutants. While there are discharge permits issued within Mackinac County, there are no permits issued to businesses located on Mackinac Island.

Patterns of Land Ownership

The patterns of land ownership on Mackinac Island are complicated. At the most basic level, the Island is comprised of privately owned land, State owned land, and State owned land that is leased for private use. Round Island, which according to the City Charter is part of the City of Mackinac Island, is federally owned. On Mackinac Island, most State land is under the jurisdiction of the Mackinac Island State Park Commission, which has been making a concerted effort in recent years to clarify ownership issues resulting from decades of encroachment and lack of accurate survey information. The State Park has acquired some conservation and scenic easements on private property to limit development on those parcels and protect views and has purchased additional properties. The State Park has also granted a number of specific easements for utility lines to traverse State property. The patterns of land ownership are depicted in **Figure 4-1**.

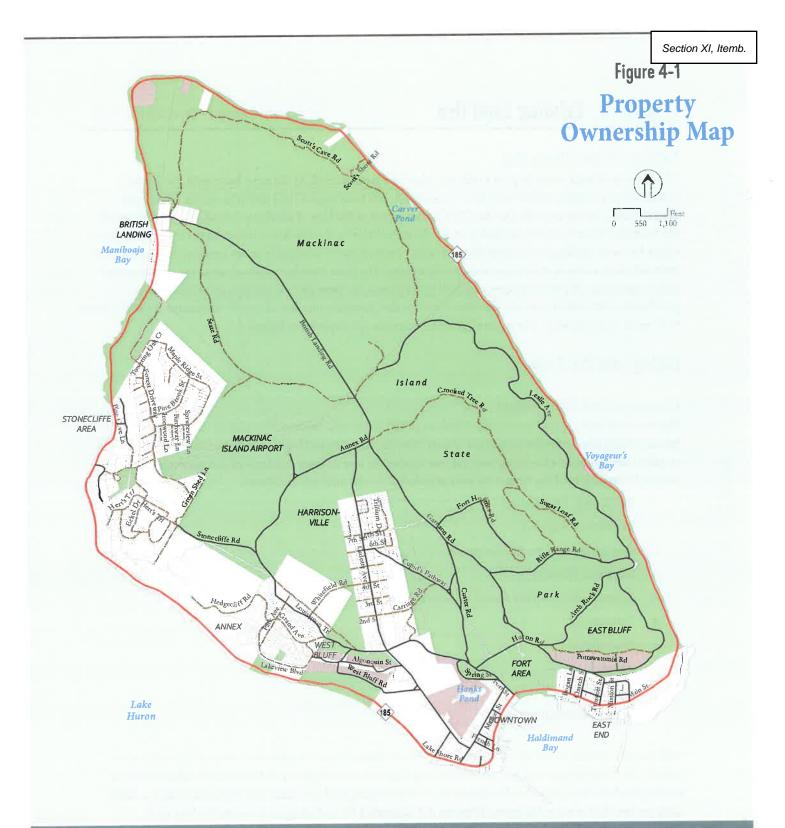
Existing Land Use Analysis

Categories and Methodology

The review of existing land use on the Island (as of Fall 2023) was conducted by a small team of Mackinac Island citizens who were also part of the Master Plan Steering Committee. For each specific area of the Island, an initial identification of existing land use was checked by one or more residents of that particular area. A total of 10 existing land use categories were established for the analysis, as follows:

- Residential, Year-Round
- Residential, Seasonal
- Condominium Attached Structure
- Employee Housing
- Accommodations (For Rental to Guests)
- Commercial
- Institutional
- Museum
- Recreation
- Vacant Land/Rights-of-Way

Additionally, a study of the use of private barns was conducted; however, private barn is not considered an existing land use category. An Island-wide existing land use map (**Figure 4-2**) illustrates the distribution of existing land use for each individual property. Several existing land use maps have been prepared at a larger scale for specified areas of the Island (**Figures 4-3 through 4-6**), including Downtown, the East End, Harrisonville, and Stonecliffe.



City of Mackinac Island | 2024 Master Plan

Ownership:

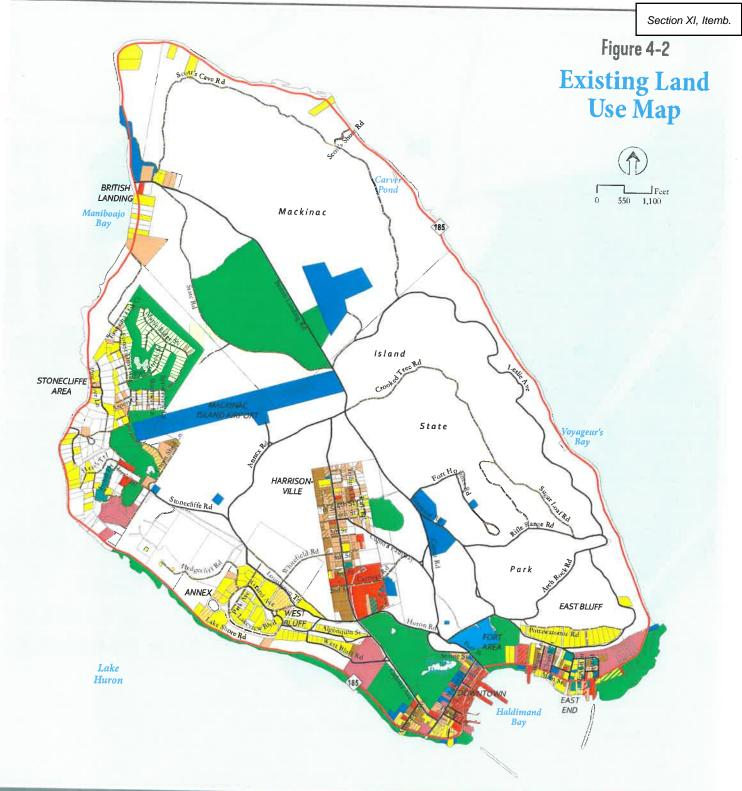
- Private Land
- State
- 21
- State Land
- State Land Leased for Private Use
- Base Layers: State Highway
 - ---- Improved (Asphalt) Roads
 - -- Unimproved (Gravel) Roads
 - Property Lines
 - Water Bodies

July 2024



www.WadeTrim.com

Ownership Source: Wade Trim and the City of Mackinac Island, February 2024 Parcel Source: Mackinac County Equalization, 2018



City of Mackinac Is ian

Existing Land Use Categories:

- Residential, Year-Round ľ
- Residential, Seasonal
- Condominium Attached Structure
- Employee Housing
 - Accomodations (For Rental to Guests)

Existing Land Use Source: Wade Trim and the City of Mackinac Island. February 2024 Parcel Source: Mackinac County Equalization, 2018

Commercial
Institutional



Recreation

Vacant/Rights-of-Way

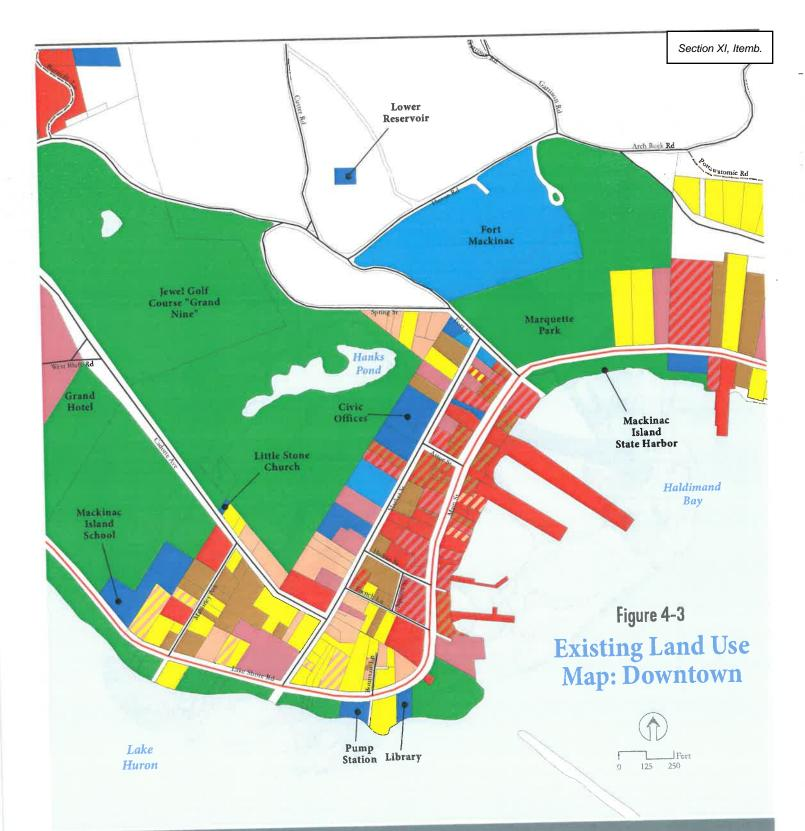
Base Layers:

- State Highway
- Improved (Asphalt) Roads
- -Unimproved (Gravel) Roads
- Property Lines
- Water Bodies

July 2024



121



City of Mackinac Island | 2024 Master Plan

Existing Land Use Categories:

- Residential, Year-Round
- Residential, Seasonal
- Condominium Attached Structure
- Employee Housing
 - Accomodations (For Rental to Guests)

Existing Land Use Source: Wade Trim and the City of Mackinac Island. February 2024 Parcel Source: Mackinac County Equalization, 2018

Commercial

- Institutional Museum
- Recreation

Vacant/Rights-of-Way

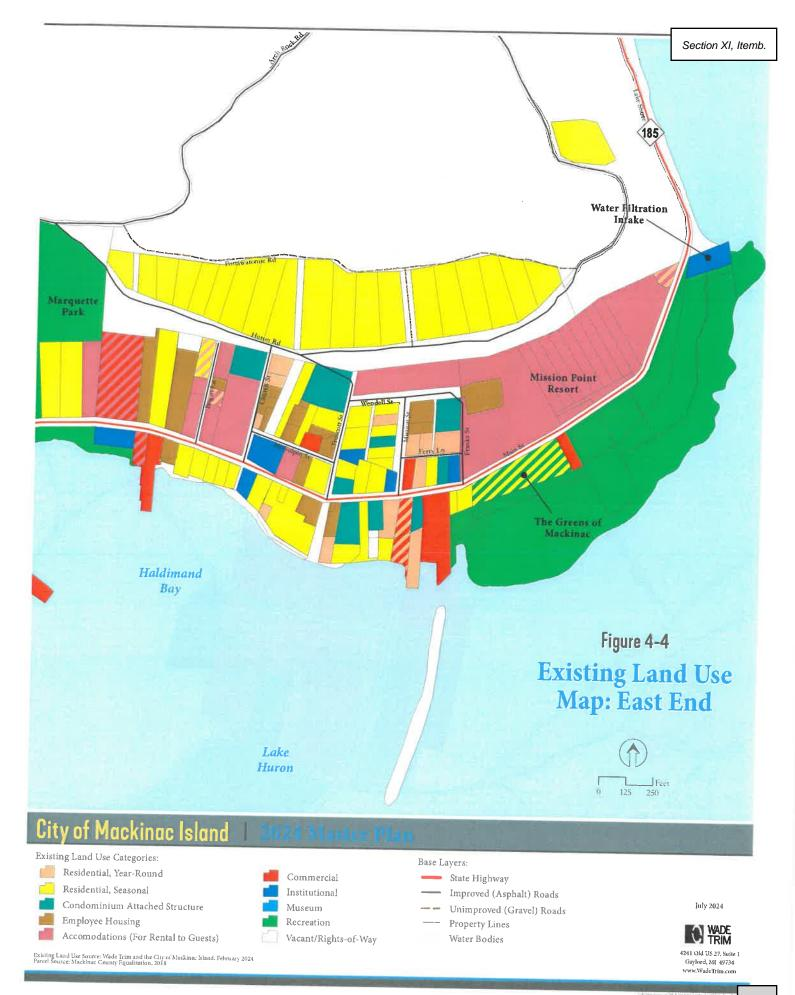
Base Layers:

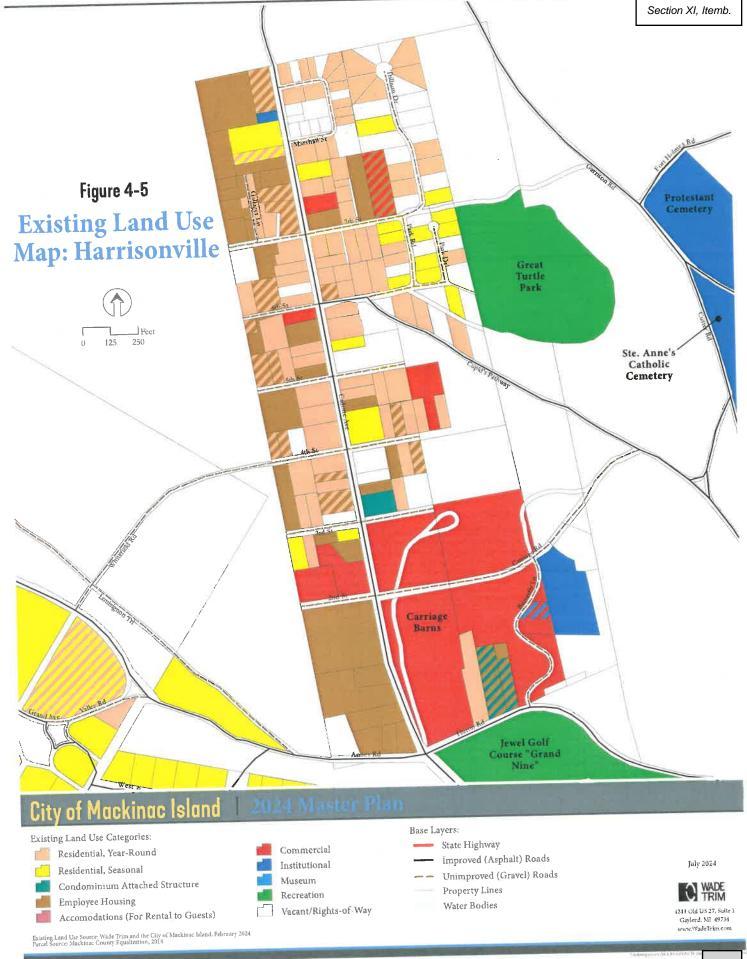
- State Highway
- Improved (Asphalt) Roads
- Unimproved (Gravel) Roads
- Property Lines
- Water Bodies

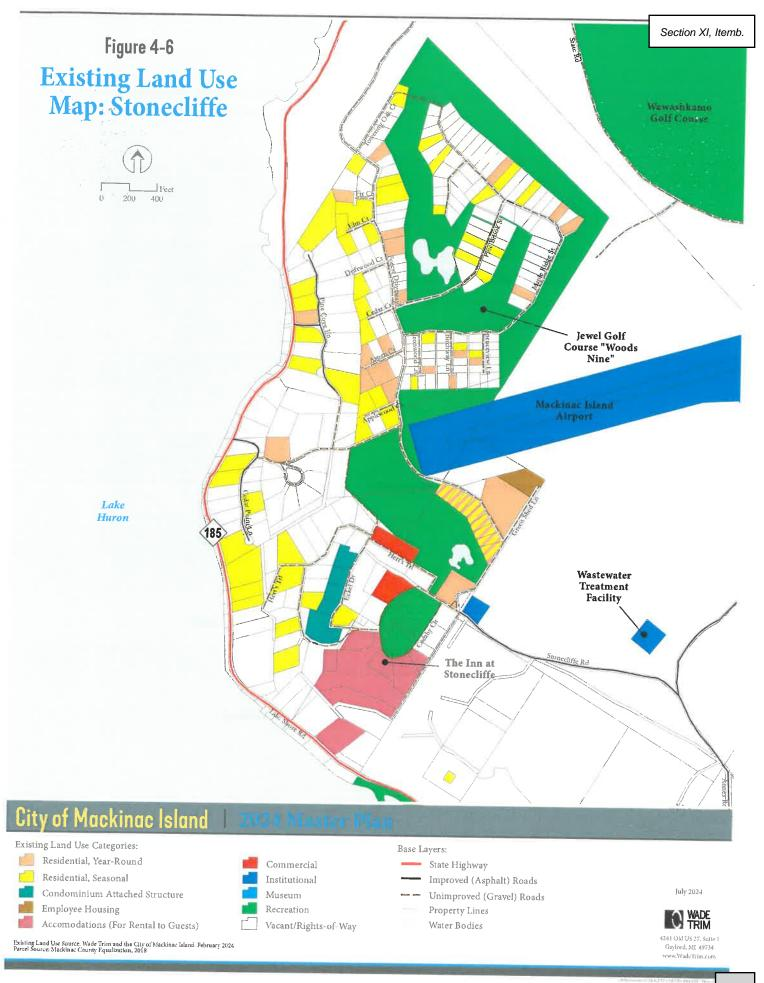
July 2024



4241 Old US 27, Suite 1 Gaylord, MI 49734 www:WadeThim.com







A summary table (**Table 4-1**) lists the distribution and number of uses by land use type for each specified area and subsection of the Island. The following areas and subsections are included in the summary table:

- Downtown, with 4 subsections:
 - o Mackinac Island School to Market Street
 - o Market Street to Hoban Street
 - o Hoban Street to Astor Street
 - o Astor Street to Marquette Park
- East End, with 3 subsections:
 - o Marquette Park to Church Street
 - Church Street to Truscott Street
 - o Truscott Street to Mission Point Resort
- Harrisonville, with 5 subsections:
 - Four Corners (Annex/Huron Roads) to 3rd Street
 - o 3rd Street to 5th Street
 - o 5th Street to 7th Street
 - o North of 7th Street
 - Trillium Heights (Trillium Drive)
- Bluffs, British Landing, and the Lakeshore, with 6 subsections:
 - East Bluff
 - o Fort Area
 - o West Bluff
 - o Annex
 - o British Landing
 - o Beyond British Landing, along Lake Shore Road to Mission Point Resort
- Stonecliffe, with 5 subsections:
 - o Towering Oak Court to Maple Ridge Street
 - Spruceview Lane to Forest Driveway
 - Forest Driveway to Lake Shore Road, North of Stone Brook Road
 - Stone Brook Road to Eckel Drive
 - o Eckel Drive to Green Shed Lane

The following methodology was utilized in the identification of existing land use:

- If a property/structure had two uses (for example, a property containing a structure with commercial on the ground floor and employee housing above), it was shown on the existing land use map with a hatch pattern to represent both existing land use categories. Within the summary table, the use was listed in both existing land use categories (note: this means that the total number of uses listed in the table for a particular area may exceed the actual number of properties in that area).
- A residential property/structure which could be used year-round but was not so used in the Fall of 2023 was counted as seasonal.
- It is understood that some of the "condominium attached structures" have units which can be used, and in some cases are used, year-round. However, no effort was made to determine how many units in each such condominium structure were used year-round or seasonal.
- In the summary table, employee housing structures were subdivided into "small" (3 or fewer units) and "large" (more than 3 units). (Please note that the small or large distinction is based on the number of units, not the number of occupants.)
- In the summary table, buildings not in one of the identified areas of the island were included in the counts of the nearest counted area. As examples, the Wawashkamo area buildings are included in the British Landing area, and the airport and waste water plant's buildings are in the Stonecliffe area.

Existing Land Use Analysis

The summary table of structures by existing land use, for each section and subsection of the Island, is presented as **Table 4-1**. A narrative describing existing land use on the Island is included below.

Residential, Year Round

In general, higher concentrations of residential year-round homes are located in downtown, Harrisonville, and in the Stonecliffe areas, with a small number in the Annex and British Landing area.

Residential, Seasonal

Residential seasonal homes include houses that on Mackinac Island are called "cottages", many of them over 100 years old. They are on both the East Bluff and West Bluff and in the Annex, with a few downtown. Some of them have converted a part of the cottage or barn into a winterized unit which can be used for occasional winter visits.

In the seasonal residential category, there are also homes that have been built so they can be used year-round (some were so used in recent years) and the owners have chosen to leave the Island typically in the fall/winter seasons. This is true for some of the houses identified as "seasonal" in Harrisonville, especially Trillium Heights, or in the Stonecliffe area.

				able 4-1							
		A. 11.		ng Land Use Fall/Winter		A					
		Mackina		mber of Uco			se Categor	v			
Area of Town	Residential, Year-Round	Residential, Sensonal	Candominium Attached Structure	Employee Housing	Total	Accommodations (Fur Rental o to Guesto)	Commercial	Tris Duriformal	Moseum	Totals Uses	Vacant Land
OWNTOWN									-	_	0
ackinac Island School to Market Street	7	17	0	(6 - 5)	11	1	2	2	0		_
arket Street to Hoban Street	9	16	0	(6 - 4)	10	6	3	1	0		0
oban Street to Astor Street	3	0	0	(18 - 2)	20	12	39	3	1		0
stor Street to Marquette Park	0	3	0	(14 - 2)	16	8	20	6	2	010	
otals	19	36	0	n/a	57	27	64	12	3	218	0
AST END		- 51.0 - 2								r r	0
farquette Park to Church Street	2	7	1	(2 - 2)	4	9	3	1	0		_
hurch Street to Truscott Street	4	7	2	(8 - 3)	11	1	1	2	0	-	1
ruscott Street to Mission Point Resort	9	16	7	(1 - 4)	5	2	4	3	0		2
otals	15	30	10	n/a	20	12	8	6	0	101	3
IARRISONVILLE								_		1	
our Corners to 3rd Street	2	2	2	(6 - 4)	10	0	12	2	1		2
rd Street to 5th Street	24	1	1	(8 - 3)	11	0	2	0	0		7
th Street to 7th Street	33	10	0	(6 - 3)	9	0	1	0	0		13
North of 7th Street	27	3	0	(9 - 6)	15	0	1	1	0		11
Subtotals	86	16	3	n/a	45	0	16	3	1	170	33
Frillium Heights	9	1	0	(0 - 1)	1	0	1	0	0		11
l'otals	95	17	3	n/a	46	0	21	2	1	185	44
BLUFFS, BRITISH LANDING, AND THE LA	KESHOR	Е			_						1
East Bluff	0	20	0	(0 - 0)	0	0	0	0	0		1
Fort Area	0	2	0	(0 - 0)	0	1	0	0	1		1
West Bluff	3	27	0	(1 - 0)	1	0	0	0	0		8
Annex	4	15	0	(0 - 0)	0	0	0	0	0		8
British Landing	4	7	0	(0 - 0)	0	0	1	3	0		7
Beyond British Landing, along Lake Shore Road to Mission Point Resort	0	1	0	(0 - 0)	0	0	0	1	0		1
Totals	11	71	0	n/a	1	1	1	3	1	89	25
STONECLIFFE					1					T	65
Towering Oak Court to Maple Ridge Street	8	13	0	(0 - 0)	0	0	0	0	0		32
Spruceview Lane to Forest Driveway	4	4	0	(0 - 0)	0	0	0	0	0	-	-
Forest Driveway to Lake Shore Road, North of Stone Brook Road	8	18	0	(0 - 0)	0	0	0	0	0		39 40
Stone Brook Road to Eckel Drive	0	12	5	(0 - 0)	0	0	0	0	0		17
Eckel Drive to Green Shed Lane	11	10	0	(1 - 0)	1	9	2	1	0	106	193
Totals	31	57	5	n/a	1	9 49	2	1 24	0	699	265

City of Mackinac Island 2024 Master Plan

Adopted _____

, 2024 Page - 45

Condominium Attached Structure

Condominium attached structures have virtually all been built to be usable year-round, but the majority of the units are not so used, being in actual use during the extended season from May to the end of October, both by the owner and rented to others. These condominium attached structures are found in downtown, on the south side of Harrisonville, and in the Stonecliffe area.

Employee Housing

Employee housing is found downtown, in Harrisonville, and in the Stonecliffe area. The structures are converted from former family houses, from former hotels, or are structures purposely built to house employees in single rooms or in units for two or more individuals, owned by one of the Island's employers. Some have kitchen and laundry facilities, and some do not. Their primary occupancy is during "the tourist season" from early May to the end of October.

Accommodations (For Rental to Guests)

Accommodations for rental to guests range from the two large hotels, the Grand and Mission Point, through mid-sized hotels, to smaller hotels, and include bed & breakfasts. They are located in the downtown area with one mid-sized hotel at Stonecliffe. They are all open by the end of May and closed during and by the end of October, while some of the bed & breakfasts are open for guests during the winter months. The Island has an estimated 1,600 rooms available for the many tourists who come for one or more nights (Mackinac Island Tourism Bureau, 2024). On a number of nights in mid-summer, there is not an extra room to be had on the Island.

<u>Commercial</u>

Commercial uses of land include restaurants, gift shops, snack shops, fudge stores, and offices for arranging carriage tours and rental of bikes and horses. There are two year-round banks, a post office, and a grocery store. These uses are found on downtown's Main Street, primarily between French Lane and Fort Street, with occasional isolated commercial uses on the east end of Main Street, in Harrisonville, at Stonecliffe, and at British Landing. While most horses leave at the end of the tourist season, several teams remain on the Island all winter, so that horse-drawn taxis and wagons for deliveries and trash removal can continue year-round.

Institutional

Institutional uses of structures on the Island include the City office, Mackinac Island Medical Center, Police and Fire Department offices and buildings, the Library, the School, a City museum, and several churches. These institutional uses are all in the downtown area. The State Park also operates offices and work buildings in the downtown area, with seven buildings downtown (five museums, one employee housing structure and a visitor's center). The airport with its associated buildings, the water intake/treatment plant, the solid waste and waste water processing areas and buildings, two reservoirs (the lower reservoir and upper reservoir), and three cemeteries, are all located on State Park owned land in the interior of the Island. Near the Fort is a second fire station, and a facility belonging to the electric cooperative that serves the Island (these facilities are also situated on State Park owned land). Other institutional uses on State Park owned land include the State of Michigan's dock at British Landing.

Recreation

A recreation land use category is included on the existing land use maps. This land use category encompasses public or private recreation-related lands on the Island, including three golf courses (Wawashkamo, Jewel "Woods Nine", and Jewel "Grand Nine"), Marquette Park, Great Turtle Park, and the Mackinac Island State Harbor. Some of these recreational lands are privately owned while some are owned by the State Park. As these lands generally do not contain principal structures, the recreation category is not included in **Table 4-1**.

Vacant Land/Rights-of-Way

Lands which are currently vacant or unoccupied, as well as road rights-of-way, are classified into this category. The majority of the State Park owned land on the Island is shown as this category on the existing land use map, reflective of the undeveloped nature of the land. Numerous vacant, privately-owned lots are interspersed within subdivisions amongst otherwise built-up areas, such as in Trillium Heights, British Landing, and the Stonecliffe area (including Woodbluff and Stonebrook).

Private Barns

An inventory of private barns was conducted as part of the 2018 master planning process. Because private barns are accessory to principal uses, such as dwellings, they are not listed in **Table 4-1**. However, it was important to conduct an inventory of them because of the Island's unique horse culture and traditions. A private barn is defined as a structure in which one or more horses were recently stabled. In addition, there were 23 barns that, with some restoration, including clearing out the inevitable "stuff" which accumulates in otherwise empty barns, could return to stabling a horse. In 2018, there was a total of 44 actual or potential private barns on the Island, located in the following areas. (The first number is the current and recent use for one or more horses, the second number is the potential and plausible additional usable barns.)

- Harrisonville: 4 1
- East Bluff: 5 7
- Fort Area: 0 3
- West Bluff: 6 4
- Annex: 3 7
- British Landing: 1 0
- Beyond British Landing, on Lake Shore Road to Mission Point Resort: 2 1

Chapter 5: Community Services, Facilities, and Transportation

Water Distribution and Sewage Collection

Municipal water and sewer systems, maintained by the Department of Public Works (DPW), serve the majority of the water and sewer needs in the downtown area and other developed portions of the Island. While most of the State Park land is not served by water and sewer, many of the support facilities and service lines run through State Park property. City water and sewer does serve all State Park fire suppression and consumer service needs. The DPW has a 40-year franchise agreement (expires 2033) with the Mackinac Island State Park Commission to erect and maintain facilities and distribution systems for water supply and sewage treatment and disposal on Mackinac Island. DPW facilities on State Park property include the water reservoirs, Solid Waste Handling Facility, and Waste Water Treatment Plant, as well as horizontal water and sewer assets.

Sewer service in Harrisonville is limited. The public sewer system does not currently serve the older single family dwellings and residential developments in Harrisonville, although the newer housing developments in the area such as Edgewood and Woodville Court and Iroquois employee housing have installed private sewer mains which connect to the municipal system. Likewise, many of the newer residential developments have been required to install sewer mains which meet the City's specifications and connect to the municipal system. A few scattered single family residences, located on the northern and eastern portions of the Island, either on leased State Park land or private parcels surrounded by State Park land, are not served by municipal sewer. Two single family residences on the far northern portion of the Island are not served by City water and take their supply directly from Lake Huron.

Water System

The following narrative was prepared for the City by Fishbeck, Thompson, Carr & Huber (FTC&H) in April 2022 as part of a Water System Reliability Study. The Water Treatment Plant, including the raw water intake, was originally constructed in 1984 with a conventional filtration system. The raw water intake was installed 783 feet into Lake Huron at a depth of approximately 40 feet. In 1997, the conventional filtration system was replaced with a membrane filtration system.

Raw water is conveyed from the lake through an 18-inch ductile iron pipe to the shorewell at the WTP. Two vertical turbine shorewell pumps with a capacity of 2,000 gallons per minute (gpm) (2.88 MGD) each draw water directly from the shorewell, which causes water to flow from the intake. The shorewell pumps provide a total capacity of 5.76 MGD and a firm capacity of 2.88 MGD.

Water is pumped by the shorewell pumps through two strainers to four continuous microfiltration membrane filtration skids. The original membranes and the skids were installed in 1997; the membranes were then replaced in 2006 and again in 2016 due to their age and reductions in performance. The new membranes are chlorineresistant, which allows the City the ability to, if needed, pre-chlorinate the raw water just prior to filtration. The skids have a total capacity of 2.30 MGD and a firm capacity of 1.73 MGD. The firm capacity of the skids is the limiting factor relative to the WTP capacity, meaning the plant has a firm capacity of 1.73 MGD with one skid out of service. Process air is fed to the membrane skids via two compressors housed within the plant.

Filtered water from the membrane skids flows to the concrete clearwell beneath the plant, where chlorine is added for disinfection. The clearwell has a total capacity of 100,000 gallons. Water is pumped from the clearwell to the distribution system by four vertical turbine pumps: two pumps for the low-pressure district and two for the high-pressure district. The pumps currently in use were installed in 1998. During normal plant operations only the high-pressure district pumps are used. Water is pumped to the high-pressure district and then bleeds down into the low-pressure districts through a series of pressure reducing valves.

The WTP uses chlorine gas for disinfection, which is shipped to the City in 150-pound cylinders. The chlorination equipment is located in the chlorine room at the WTP. Since the water demand varies seasonally, so do the chlorine requirements.

The WTP requires improvements to continue reliable operation. Most of the equipment is 20 to 30 years old, and several items need to be replaced or rehabilitated due to age and condition. The Project Plan from the Water System Reliability Study focuses on the installation of new membrane filtration skids, improvements to the disinfection system, as well as other needs.

A total of about 140 fire hydrants throughout the system are maintained by the DPW. These are used in street washing, horse drawn street sweeping, as well as fire protection.

Leak surveys of the water system are conducted every other year by an outside firm in conjunction with the DPW.

Wastewater

The wastewater treatment facility, which is located near the center of the Island, has a rated capacity of 0.99 MGD. It was built in 1971, with expansions in 1984, 1992 and 2013. In 2024 a total rebuild of the Biddle Point pump station controls, pumps, motors, ventilation, and standby power was completed. Biddle Point handles sewage from the East and West Bluffs, Grand Hotel, Fort Mackinac, and all of the downtown and Mission areas. Pump configuration was changed from two 100 Hp and two 75 Hp pumps to three 75 Hp pumps. While these changes dropped the firm capacity from 1,650 GPM to 1,350 GPM, reliability was improved by having three identical pumps. Power costs were also reduced with the new configuration. If needed, capacity can be increased significantly by changing to higher horsepower pumps and/or the addition of a fourth pump. There are four smaller pumping stations located at Mission Point, Park Avenue in the Annex, near the Airport, and near Stonebrook. Mission Point lift station was refurbished in 2021. The Airport lift station was rebuilt in 2022. Improvements are planned for Stonebrook and Park Avenue. Additionally, newer developments have installed private sewer lines to DEQ specifications and the City has accepted responsibility for some of these lines.

Due to the dwindling capacity of the wastewater treatment facility, the City Council established a policy in June 2004 limiting the number of residential equivalency units (REU's) sold each year, with the goal of extending the life of the wastewater treatment facility. Specifically, the policy limits the number of new REU's issued per year on the Island to 10, on a "first come, first served" basis. These 10 REU's are allocated per year, as follows:

- 3 REU's reserved for residential
- 2 REU's reserved for change of use or small commercial
- 5 REU's open to residential or commercial

In 2023, the Michigan Department of Environment, Great Lakes, and Energy (EGLE) announced the award of a \$15 million Clean Water State Revolving Fund grant to the City of Mackinac Island to support the construction of a new wastewater treatment plant. This grant will be added to other State and local funding sources including low-interest loans. In 2023, Fleis & Vandenbrink Engineering was contracted to construct the new wastewater treatment plant, increasing capacity, addressing ongoing odor issues, and removing Chlorine gas hazards. Once bid, the project cost became \$77.4 million. Additional funds from the State of Michigan totaling \$39.7 million were assigned to this project. Ground was broken in the fall of 2023 for a new Moving Bed Biological Reactor (MBBR) facility with an enclosed headworks, septage receiving station, and UV disinfection. Work is expected to be completed in the fall of 2025.

In 2024, in consideration of the wastewater treatment plant update, secured funding, and construction underway, the City Board of Public works expanded the REU distribution to 20 REU's per year, allocated as follows:

- 3 REUs reserved for strictly residential
- 2 REUs reserved for change of use or small commercial
- 5 REUs reserved for residential OR boardinghouse use
- 10 REUs reserved for commercial

Although the City's REU limitation policy remains in place as of the adoption of this 2024 Master Plan, the need for the policy is likely to end in the fall of 2025 when the new wastewater treatment plant is constructed and begins operations. Over the past 20 years, the City's REU limitation policy has been an influential factor working to limit growth and development on the Island. Other factors, including the City's Master Plan, zoning ordinance, and Historic District standards, play a similarly influential role in managing the character and scale of development on the Island. The potential for the City Council to rescind the REU limitation policy in the near future reinforces the need for the City to proactively plan for its future and ensure that its Master Plan is accompanied by strong regulatory tools such as the zoning ordinance and Historic District standards.

Stormwater

The stormwater collection system is in place in the downtown area and the Mission Area of the City of Mackinac Island. The downtown portion extends west to Mahoney Street. The nutrient load entering the system as debris and manure is minimized by the diligent street sweeping efforts conducted by both the City and the State Park. All portions of the stormwater collection system ultimately drain to Lake Huron. The stormwater system is fully owned by MDOT.

Solid Waste

Solid waste is an especially important function for an island community, and as such, Mackinac Island has developed a state-of-the-art processing and handling operation. The composting program is considered a model program by other communities from around the State.

Residential and commercial pick-up is offered on the Island by Mackinac Island Service Company using horse drawn drays. The dump on the Island was closed and capped in 1993. The Island currently operates an aggressive recycling and composting program, which serves to minimize the amount of solid waste shipped off-island for landfill disposal. Three types of municipal solid waste (compostable, recyclable, and landfill) are

City of Mackinae Island 2024 Master Plan

```
Adopted _____, 2024 Page - 50
```

collected and taken to the Solid Waste Handling Facility, where the different types of waste are processed and sorted. Approximately 85 percent of municipal solid waste collected annually is collected between June 1 and September 30 each year. Approximately 26 percent of this waste is recycled, roughly 24-25 percent is composted on the Island, and the remaining 49-50 percent ends up in an off-island landfill. Single use plastic cups, water bottles, and similar items are among the materials which must be transported off-island. The City should consider whether additional efforts to reduce single use plastic waste are needed, such as providing more water fountains and water bottle filling stations.

Construction debris, such as wood and drywall, is utilized in the composting process. The wood is separated for grinding once a year, and then the woodchips are mixed into the early stages of the compost process or used to cap dumpsters to prevent animal scavenging. Scrap metal, including discarded appliances, is now separated and periodically shipped off-island to a recycler. Much more metal than originally anticipated has been collected. The landfill solid waste collected on Mackinac Island is taken off-island and transported to a landfill in Dafter, Michigan. The recycling program is operated as source separated. Garbage and recyclable wastes are picked up daily from businesses during the summer season (May 1 – November 1) and curbside from residences weekly for garbage and every two weeks for recyclables. For the wintertime season (November 1 - May 1), pickup is twice weekly for commercial and weekly for residential. The City recycles three types of plastics, glass, magazines, tin, aluminum, styrofoam, and cardboard. The City collects newspaper, but due to the small volume and low market value, the City shreds the newspaper and uses it in the composting process.

> The City's composting program is considered a model program by other communities from around the State

The composting program takes yard waste, food and paper waste from restaurants, horse manure from street and stable cleaning. The process involves a number of mixing steps and moving the compost piles. The compost piles are aerated with the leachate collected for treatment. Finally, the material is screened, cured (aged), and ultimately tested by DEQ prior to being sold. This process allows for a considerable amount of the waste to be converted into usable material which is sold on the Island for lawn and garden areas as well as used on the dump for additional cover. This material, once composted, is spread on top of the capped dump. The current composting and recycling facility is meeting the existing needs and is adequate to meet the anticipated needs for the near future. Landfill operations often suffer from transportation delays of empty and full dumpsters. Occasionally, especially in the spring, delays in shipping leave construction projects and City landfill operations unable to meet demand.

Other Utilities

Electric power is provided to Island residents, businesses, and the State Park by Cloverland Electric Cooperative of Dafter. The electricity is provided through lines from St Ignace located under Lake Huron. The electric service is provided throughout the developed portions of the Island via a combination of buried and overhead transmission lines. The reliability of the electric services has been improving, although the Island still experiences occasional short-term power outages. These occasional power outages support the need to have a sufficient number of full-time Island residents as employees of the power company. In the winter of 2015-16, Cloverland Electric upgraded and buried lines in the downtown area. The Island is provided with phone and internet service by AT&T through copper and fiber optic cable. However, only certain portions of the Island, including downtown, have good access to fiber optic service, while other portions of the island have limited access, including many of the residential areas. Cable television service is provided to Island businesses and residents by Astrea. Internet is provided mainly by Astrea and AT&T. Additionally, many on the Island utilize satellite systems for their television reception, which must meet certain Island and State Park regulations.

The Island does not have natural gas service. Rather, propane gas is delivered to the Island via barge in 100, 250 or 400 pound cylinders. Mackinac Island Service Company stores the cylinders at the Coal Dock awaiting enduser delivery. Roughly 50 commercial and residential customers use propane. For commercial customers, propane is typically used for cooking, while residential customers typically use propane for small gas heating units or for cooking alternative. The Service Company delivers propane cylinders by dray or hand-pushed cart using certified installers for hazard prevention. Mission Point uses propane that is stored in two, 30,000 gallon propane tanks on their property, serviced by a propane delivery truck.

Most winter heating on the Island is served by electricity, while a few may heat or supplement with propane, fuel oil, wood pellets or wood.

Police, Fire, and Emergency Medical Services

The full time, year-round Island police force consists of a chief, two corporals, and three officers. During the summer, the staff is supplemented with four seasonal officers, and three traffic interns. The Michigan State Police assign two state troopers to the Island for 16 weeks in the summer. The Police Department operates two, four-wheel drive police vehicles.

The Police Department offices are located downtown on the first floor of the old City Hall building on Market Street. A substation in Harrisonville is also utilized. This facility allows for an increased police presence and greater accessibility for the public in Harrisonville and is used for conducting interviews, writing reports, and has an outside phone that is a direct dial to emergency dispatch.

Since 2006, the Island has had a community-wide addressing system and is participating in the county-wide 911 emergency services.

The year-round Mackinac Island Fire Department currently has a roster of 22 certified volunteer paid firefighters. Fire equipment includes four fire trucks: Squad 1, Engine 1, and Ladder 1 and 2; as well as other rescue vehicles: Rescue 1 (4x4), Battalion Pickup Truck with Wildland Fire Pump, and Ice Rescue Catamaran. This equipment is stored at Fire Station #1 on Market and Fire Station #2 on Edison Road. The department is also equipped for ice and water rescue.

In 2015, the City of Mackinac Island was awarded a Federal Emergency Management Agency (FEMA) port security grant. This grant funded a \$500,000 custom 31 foot vessel constructed by SAFE Boats International in Bremerton, Washington, which created the Mackinac Marine Rescue Team (MMRT). The vessel arrived at the Straits of Mackinac in June of 2015. The MMRT is managed and operated by members of the Mackinac Island community who are paid on call and trained to the United States Coast Guard small boat operators standards. MMRT later became a full Department of the City of Mackinac Island and now goes by Mackinac Marine Rescue (MMR). MMR assists all the Mackinac Island public safety agencies by providing a marine platform

City of Mackinac Island 2024 Master Plan

that works with the Mackinac Island Medical Center and Mackinac Island EMS to provide medical evacuations of critical patients requiring care off the Island. The vessel has firefighting capabilities to assist the Mackinac Island Fire Department and its mutual aid partners. Additionally, the team is trained to carry our hazardous materials screening and search and rescue missions in conjunction with the Mackinac County Sheriff Department, the United States Coast Guard, and other agencies. The vessel is operated from late April until early November each year based on the weather.

Emergency Medical Service (EMS) on the Island operates year-round and is provided under an agreement with Cheboygan Life Support Systems, a non-profit firm from Cheboygan. They are responsible for staffing, equipment, and vehicle maintenance and repair. Emergency medical technicians (EMT) are on call 24 hours per day.

The Mackinac Island Medical Center, affiliated with Mackinac Straits Health System in St. Ignace, provides year round emergency and primary care medicine to Island residents and visitors.

Staffing for both volunteer and paid emergency services personnel continues to be a concern in the community.

School

The Mackinac Island Public School serves grades pre-Kindergarten through twelfth grade, with enrollment for the 2023-2024 school year of approximately 70 students. The school has also instituted a preschool program for 3- and 4-year-old children. The teacher to student ratio for the school is 1 to 6. The school facility is used through the year for volleyball, basketball, and community activities. The school has recently added robotics and e-sports to their curriculum. School students generally score above the state and national averages on standardized tests, with graduates continuing their education or entering the job market or the military. Scholarships are offered to all high school graduates who qualify through Mackinac Island Community Foundation endowments and other scholarship funds. The Mackinac Arts Councils supports the school in numerous ways with field trips, theater productions, and poetic and artistic showcases. The school built a duplex to house their staff in 2017 and is planning on building another duplex in 2024-25.

Recreation

The City of Mackinac Island has a Recreation Master Plan on-file with the Michigan Department of Natural Resources. The current plan was adopted in 2023 and covers calendar years 2024 through 2028. A recreation ordinance was adopted by the City on January 17, 1996. With the acceptance of this ordinance, the City established a recreation department, which is overseen by a five (5) member recreation board, that are appointed by the Mayor. The Board of Recreation hired a full time Recreation Director.

Prior to the formation of a recreation department, any recreational facilities and program developments were carried out by Mackinac Island Recreational Development, Inc, (MIRD). MIRD, an all-volunteer group, was

Recreation Mission Statement: To provide the community of Mackinac Island year-round recreational opportunities that encourage, support and convey a healthy, active lifestyle for all.

City of Mackinac Island 2024 Master Plan

Adopted _____, 2024 Page - 53

incorporated as a non-profit organization in 1979. With the cooperation of the Mackinac Island State Park Commission, the City of Mackinac Island, and Mackinac Island Public School, MIRD designed and implemented long range recreation plans and year round recreation programs. MIRD was a driving force behind the planning and building of Great Turtle Park.

The recreation department is currently running over 50 programs throughout the year for all interests including physical activity, sports arts and crafts.

Currently, the school operates a Play Safe Playground, which includes slides, climbers and swings, all ADA compliant. The City also operates:

- East End Cove open space along the water
- Veterans Memorial City Park memorial display, and benches with ADA compliant restrooms
- Great Turtle Park softball and soccer fields, basketball court, sand volleyball court, horseback riding arena, skate park, disc golf course, covered pavilion, concession stand, park benches, barbeque grills and an ADA compliant playground

Mackinac Island Recreation Department works closely with the Mackinac Island State Park, MIRD and the public school to utilize resources, both in personnel and facilities, in developing programs and activities for all residents of the Island. An example of this would be Great Turtle Park, which was built on property that is leased to the City by the State Park.

The current long range goals for the Recreation Department include:

- Continuation of present recreation programs and activities with the goal of expanding offerings to include a wider variety of activities
- Development of City owned land known as East End Cove for future recreational needs
- Golf driving range
- Restrooms by Burough Lot Playground and Water Filtration Plant
- Design and build a recreational facility
- Build a pool
- Boardwalk maintenance and improvements
- Street end improvements and maintenance
- Playground equipment- upgrades and maintenance
- Workout facilities
- Splash pad
- Greenhouse development, placement and maintenance
- Archery shooting range

• Dog park

The short-term goals of the Recreation Department are as follows:

- Continuation of present recreation programs and activities as well as developing new programs and activities to fill the need of an ever-changing population
- A covered area to accommodate a winter ice skating rink and summer protection from inclement weather or sun
- Great Turtle Park Projects
 - Completion of landscaping and trail ways
 - Finish landscaping sledding hills
 - o Soccer field upgrades
 - Improve signage at entrances to the park
 - Add more gardens
 - o Playground improvements and updates
 - Softball field upgrades
 - o Adding a pickleball court
 - Adding an adult workout area
 - o Improved entrances
- Develop a plan for pool access within the community
- Provide a year-round activity center for the Island youth
- Children's day camps
- Development and maintenance of a kayak/canoe launch

Municipal, State, and Federal Facilities

Many municipal, state, and federal facilities are located on Mackinac Island as follows:

- City Offices and Community Hall 7358 Market Street
- Fire Station 1 7366 Market Street
- Fire Station 2 2290 Edison Road
- Police Station/Courthouse/Police Lockup 7374 Market Street
- Police Substation 3013 Cadotte Avenue
- St. Martin's Place Police Housing- Market Street
- Wastewater Treatment Facility 3134 Stonecliffe Road
- Water Treatment Plant 6602 Main Street

- Solid Waste Facility 3883 Dousman Street
- Mackinac Island Public Library 7549 Main Street
- Mackinac Island Post Office 7316 Market Street
- Mackinac Island Medical Center 7474 Market Street
- State Park Offices 7029 Huron Road
- State Park Visitors Center 7165 Main Street
- Mackinac Island Airport 7700 Annex Road
- State Park British Landing Dock M185

Civic Organizations and Churches

Although private civic organizations on Mackinac Island are not affiliated with any governmental unit, they are listed in this Chapter because of the important services they provide to the community residents. Organizations currently active on Mackinac Island include:

- 4-H
- American Legion
- Condominium Associations
- Cottagers' Association
- Lions Club
- Little Traverse Conservancy
- Mackinac Arts Council
- Mackinac Associates
- Mackinac Connect
- Mackinac Horsemen's Association
- Mackinac Island Community Foundation
- Mackinac Island Recreation Development, Inc.
- Mackinac Island Ski Club
- Mackinac Island Tourism Bureau
- Mackinac Island Yacht Club
- Straits Pride
- Wawashkamo Golf Club
- Women in Hospitality Industry Leadership Alliance

Churches currently active on Mackinac Island include:

- Mackinac Island Bible Church
- Ste: Anne's Roman Catholic Church
- Trinity Episcopal Church
- Union Congregational (Little Stone) Church

Transportation

The transportation system is a key element of the community's infrastructure. As an island, transportation issues are different from mainland communities, and can be discussed in terms of the transportation access to the Island and on-island transportation.

The City of Mackinac Island has, by Charter authority, a 15-year Ferry Boat Franchise agreement (which started in 2012 and will end in 2027) with two private ferry lines to transport passengers to the Island from April 21st- October 31st of each year. These two ferry lines are the Mackinac Island Ferry Company and Shepler's Mackinac Island Ferry. For the winter months, November 1st- April 20th, one ferry line (Mackinac Island Ferry Company) has an exclusive contract with the City of Mackinac Island to provide service. Ferry service is provided from both Mackinaw City and St. Ignace in the summer months and from St. Ignace in the winter weather permitting. In June 2024, Hoffmann Family of Companies, the private company who owns Shepler's Mackinac Island. Freight service is provided by three companies. The Island ferry docks for each of the ferry and freight operators are located in the downtown and are close to each other causing increased congestion in these areas at peak times. Heavy freight and trucks land at the Mackinac Island State Park British Landing Dock.

Air service is available to the Island year-round, using the State Park airport located near the center of the Island.

Motor vehicles have been banned on the Island since before the turn of the 20th century. Due to the lack of cars and trucks, the transportation issues facing the Island are very different from other communities. Horse-drawn carriages, horse-drawn taxis, horseback, foot, and bike are the only means for the movement of people and goods. An exception is made for emergency vehicles, handicap mobility vehicles, and vehicles granted a special permit during limited times of the year. Class 1 electric bicycles are used by some residents with disabilities; use of these bikes requires a personal affidavit of mobility disability. Additionally, during the winter, snowmobiles are allowed by permit in the City streets of the Island and only on some of the roads in the State Park.

Although the Island is without automobile traffic, there are sull traffic-related issues and concerns. The combination of various transportation modes and the significant influx of tourists to the Island on a daily basis, who are not familiar with horses, gives rise to transportation related issues and conflicts. One of the most significant traffic issues is the congestion in the downtown during peak times.

City of Mackinac Island 2024 Master Plan

Adopted ______, 2024 Page - 57

Horses continue to be a significant part of the transportation history on Mackinac Island. According to Mackinac Island Carriage Tours, Inc. website, "Carriage men officially began providing tours of the Island in 1869 when the first city carriage license was issued. In 1948, the carriage men officially established the Mackinac Island Carriage Tours, Inc...Today, Mackinac Island Carriage Tours, Inc. is the world's largest, oldest, and continually operated horse and buggy livery, with approximately 100 freight and passenger carriages put in motion by over 400 horses."

During the summer, Mackinac Island is home to approximately 600 horses. Two-thirds of these are associated with the Mackinac Island Carriage Tours, providing sight-seeing tours, taxi service, deliveries, and shuttle services. The majority of the horses are taken off the Island in the fall to winter on the mainland, leaving a much smaller number of horses on the Island for winter use. However, winter horse use for taxis, tours, and freight is growing, along with the winter tourism business. The horses brought to the Island are specially trained for the unique situation of Island duty. Some residents also own horses for necessary transportation and riding enjoyment.

Although the Island is without automobile traffic, there are still traffic-related issues and concerns. The combination of various transportation modes and the significant influx of tourists to the Island on a daily basis, who are not familiar with horses, gives rise to transportation related issues and conflicts. One of the most significant traffic issues is the congestion in the downtown during peak times. Conflicts between foot, bike, and horse traffic are heightened in the commercial area when multiple ferries arrive and bring thousands of people into the downtown amidst carriages, bike rentals, and pedestrians. The lack of knowledge or understanding about Mackinac Island traffic contributes to the congestion and confusion in the downtown at peak times.

Road/Trail Maintenance

The local street system of any community is a vital part of the total transportation system. The transportation routes are comprised of a variety of roads and trails, as shown in **Figure 1-2**. The responsibility for road construction and maintenance is split between the City and the State Park, based on location. Roads which are located partially in the City and partially in the State Park are maintained accordingly. The perimeter road, Lake Shore Road (M-185) is a state trunkline maintained by the Michigan Department of Transportation (MDOT), and as such is eligible for state funding. The remainder of public roads and trails are maintained by the City and the State Park. **Figure 1-2** distinguishes the major and local City streets, as well as the improved and unimproved roads and trails within the State Park land.

Street maintenance issues are addressed by the entity with jurisdiction over that portion of the street. In summer, a crew of people continually making the rounds sweep and shovel manure off the streets in town, and in other areas of the island, a horse pulled mechanized street sweeper is used. Additionally, every night, selected major streets are washed. Sweeping and shoveling are sporadic on the rest of the Island. In winter, snow plowing of the streets is done by the State Park under an agreement with the City. The construction and repair of streets has a different meaning for this island community with very few motorized vehicles; the roads have an extended life expectancy due to the lower load level. However, the effects of horse shoes and narrow carriage wheels cause rutting and pitting not noted with motorized vehicle traffic. In addition, pavement markings do not last with repeated horse traffic.

Mackinac Island Transportation Authority

The Mackinac Island Transportation Authority (MITA) was created in 2019 by the City of Mackinac Island to provide funding and resources to help insure the safe, reliable and affordable year-round ferry transportation of passengers and goods to and from Mackinac Island, and to operate and maintain of the city-owned Coal Dock.

In December 2021, the MITA completed its first ever extensive Transportation Study and Master Plan for the water ferry system servicing Mackinac Island. This Plan reflects intensive community input on ferry service schedules, terminals, vessels, infrastructure and funding required to sustainably support not only peak season service, but also year-round passenger and freight services. The resulting Master Plan delivers a comprehensive vision for the future of the ferry transportation service in the Straits of Mackinac. Key needs and goals identified through community and stakeholder engagement included:

- Increase number and frequency of winter sailings, including Sunday service
- Increase winter service reliability, including ice and inclement weather capability
- Provide earlier and later sailing times throughout the year
- Improve aging vessel fleet, including winter service vessels
- Increase availability and reduce cost of long-term covered/indoor parking
- Reduce system capital and operating costs through realized efficiencies

Key recommendations of the Master Plan include:

- Expansion of ferry service year-round with earlier morning and later evening sailings
- Expansion of winter ferry service with additional Monday-Saturday daily sailings, and new Sunday sailings
- Modernization of the ferry fleet for increased capability, reliability, and environmental sustainability while reducing operating and maintenance costs
- Potential increase to system efficiency through combined passenger and freight service
- Realize ferry system cost efficiencies through ferry operator collaboration of schedules, staffing, fleet resources, purchasing, and other efficiencies
- Harness financial tools available through MITA governance and public/private partnerships for funding of system improvements and operating costs

Airport

The Mackinac Island Airport is owned and operated by the Mackinac Island State Park and features a paved and lighted 3,500' runway and terminal building. The airport is open year-round and serves as the Island's lifeline to the mainland, especially during the winter months when the ferries do not run.

The Michigan Zoning Enabling Act, Public Act 110 of 2006, includes language that requires the incorporation of an airport approach plan within a Master Plan when an airport is located in the community. This language

was enacted, in part, to ensure that land use policies do not endanger the State's mission to preserve a system of essential public facilities that provide access for all regions of the State to the nation's air transportation system.

The following excerpts are taken from Section 203 of the Michigan Zoning Enabling Act:

If a local unit of government adopts or revises a plan... after an airport layout plan or airport approach plan has been filed with the local unit of government, the local unit of government shall incorporate the airport layout plan or airport approach plan into the plan...

A zoning ordinance adopted after March 28, 2001 shall be adopted after reasonable consideration of both of the following:

- The environs of any airport within a district.
- Comments received at or before a public hearing under section 306 or transmitted under section 308 from the airport manager of any airport.

A zoning ordinance amendment adopted or variance granted after March 28, 2001 shall not increase any inconsistency that may exist between the zoning ordinance or structures or uses and any airport zoning regulations, airport layout plan, or airport approach plan.

The Aeronautic Code of the State of Michigan provides that the Michigan Aeronautics Commission may adopt an approach plan for each licensed airport which describes the airport protection area. Approach protection plans are intended to provide airport sponsors with standards which are reasonable and enforceable under local zoning ordinances. These plans should also provide airport sponsors with sufficient airspace protection according to local needs and conditions. The Airport Layout Plan for the Mackinac Island Airport is included in **Appendix C**.

Local and emergency air service is provided by Fresh Air Aviation, based at the Mackinac County Airport in St. Ignace. This service is available year round, but is especially important to Island residents during the winter months and in case of emergency.

Regional air service is available at Pellston Regional Airport in Emmet County (20 miles from Mackinaw City to Pellston), Alpena County Regional Airport in Alpena (95 miles from Mackinaw City to Alpena), and at Chippewa County Airport, located at Kinross (25 miles from St. Ignace to Kinross). Commercial air service at these facilities is provided by Delta, offering transportation between northern Michigan and Detroit Metro Airport, with regularly scheduled daily flights. United Parcel Service and Federal Express provide air freight service at these airports.

The Cherry Capital Airport in Traverse City (100 miles from Mackinaw City to Traverse City) has commercial passenger service provided by Delta to Detroit Metro Airport, and United and American to Chicago O'Hare Airport. Air freight service at Traverse City includes Federal Express and United Parcel Service.

Chapter 6: Community Goals and Policies

Draft Report – September 10, 2024

Before a community can actively plan for its future growth and development, it must first set certain goals and policies that define the boundaries of its needs and desires. This establishes a basis for the future land use and zoning plan formulation. These goals and policies must reflect the type of community that is desired and the kind of lifestyle its citizens wish to follow, given realistic economic and social constraints. In developing goals and policies, the Master Plan Steering Committee analyzed existing community characteristics, such as social and economic conditions, environmental resources, available services and facilities, and existing land use. In addition, public input and opinions were solicited during the process of developing goals and policies.

Public Input

During the planning process for this Master Plan update, several important engagement activities were employed to gain public input. These included:

- Town Meeting
- Business Stakeholders Virtual Focus Group
- Online Citizen Survey
- Online Student Survey

The results of these public outreach activities helped shape community goals and policies and are summarized below.

Town Meeting

On August 31, 2023, a Town Meeting was held at the Mackinac Island Community Hall in Mackinac Island. Approximately 50 citizens attended the meeting. The purpose of the workshop was to engage community members in the identification of needs and concerns and the establishment of goals and policies for future land use and development. The workshop began with a project overview and background information presentation focusing on the project impetus, requirements, and value. Next, attendees were asked to list Mackinac Island's top three strengths, weaknesses, opportunities, and threats. In total, 43 questionnaires were collected.

Strengths, Weaknesses, Opportunities, and Threats (SWOT) Questionnaire

The following paragraphs list each of the four subjects, followed by the most common topics participants mentioned regarding that subject. Each topic needed a minimum of 5 mentions on separate questionnaires to make the list. Topics are listed with one being the most common.

What are Mackinac Island's greatest strengths?

- 1. Beauty/natural features
- 2. Community involvement
- 3. History
- 4. Residents

What are Mackinac Island's greatest weaknesses?

- 1. Lack of affordable housing
- 2. Communication between the local government and residents
- 3. Boat lines/ferry services
- 4. Infrastructure
- 5. Increasing corporate presence

What are Mackinac Island's biggest opportunities?

- 1. Historic preservation
- 2. Limiting development
- 3. Increased housing
- 4. Acquiring new residents

What are Mackinac Island's most significant threats?

- 1. Excessive tourism/overcrowding
- 2. Overdevelopment
- 3. Pipelines (Line 5)
- 4. Corporate involvement
- 5. Lack of year round housing/unaffordable housing

Creative Solutions Group Exercise

For the second and final exercise, participants were asked to separate into small groups. From there, they were given a background on planning and development issues cited from a 2016 Mackinac Island community survey. Groups were advised to choose a facilitator, recorder, and spokesperson. Next, groups chose at least one topic outlined from the 2016 survey and had to work together to brainstorm potential solutions. After all topics and solutions were noted, the spokesperson shared the table's findings with all participants.

Some of the most common topics included environmental protection and growth management. Popular solutions regarding environmental protection were waste management and expanding the sewer system. Popular solutions regarding growth management included preemptive zoning changes and better communication between the local government and residents.

Business Stakeholders Virtual Focus Group

The City believes it is of great importance to gain input from the business community related to the Master Plan. Therefore, a focus group discussion was held to hear from key stakeholders in the business community. An invitation to participate was sent out to approximately two dozen stakeholders identified by the Master Plan Steering Committee. Those who were both willing and available to participate did so at a virtual meeting on Monday, October 30th at 3pm. The meeting featured a discussion about Mackinac Island's strengths, weaknesses, opportunities, and threats (SWOT).

<u>Strengths</u>

Numerous strengths were identified, which have been generalized and listed below:

- Horse culture
- Historic character and building
- State Park ownership to manage growth and protect island character

Adopted _____, 2024 Page - 62

- Unique destination unlike any other and the strength of the tourism industry
- Active non-profit community and community resources
- Excellent community services, including first responders
- Family owned and multi-generational businesses
- New investments and investors within the community
- Island location and the Great Lakes
- Strong representation in State government

<u>Weaknesses</u>

Numerous weaknesses were identified, which have been generalized and listed below:

- Challenge of attracting new talent and employees
- Economy heavily dependent on tourism
- Our economy is based on one industry. As the tourism industry does well, so do we, but if the tourism industry declines, so will we
- Housing affordability for existing housing, combined with the high cost of construction
- Lack of available land, specifically to accommodate new housing
- Lack of families on the island and lack of children in school
- Need for businesses which employ year-round employees
- Lack of broadband/fiber-optic
- Limited support services in certain areas, such as day care and physical fitness
- Reliability of ferry service during the Winter
- Need for and cost of infrastructure improvements

Opportunities

Numerous opportunities were identified, which have been generalized and listed below:

- Availability of State funding to improve the ferry service
- Island recognition and positive attention can be capitalized upon
- Strong market demand for housing and accommodations
- Recent improvement and growth of the arts council
- Potential opportunity for the construction of new docks

<u>Threats</u>

Numerous threats were identified, which have been generalized and listed below:

- Anything that would change the culture and character of the island
- Revising the ban on automobiles is a threat
- Competition from destinations such as Traverse City
- The temporary work visas/lotter system is a threat and challenge to bringing in needed employees
- Ability to grow is hampered by infrastructure limitations
- The threat of the Line 5 pipeline leaking.
- The cost of doing business on the Island is a threat

As a final wrap-up to the discussion, and to specifically inform the development of the new Master Plan, participants were asked what one or two topics the new Master Plan must address. The following answers were offered:

- The Master Plan must be supportive of major anchors such as the Grand Hotel, Fort Mackinac, Mission Point, Carriage Tours and the ferry lines to ensure they have the flexibility to thrive
- The Master Plan must address how to get more dignified housing for people on the other end of the spectrum (families, the service industry, etc.)
- We need to work with the State and the State Park to tackle the key issues noted such as infrastructure improvements, transportation, and affordable housing
- The City needs to support that growth through infrastructure improvements
- The issue of traffic flow and congestion needs to be addressed
- The Master Plan needs to strike an appropriate balance between historic preservation and economic development, resulting in a win-win for both (one should not come at the expense of the other)

Citizen Survey

An online survey was made available to the general public between July 31 and October 15, 2023. The survey was advertised on the City's website and social media outlets. Hard copies of the survey were also made available at City Hall during business hours. A total of 243 surveys were completed as of October 17, 2023. Citizen surveys help guide the planning process for the future.

Filters were applied to the survey results to evaluate differences in opinion between various segments of respondents. For the purposes of this analysis, the following six respondent segments were considered:

- 1. Younger and Family Formation Respondents (49 years or younger see Question #1 86 total)
- 2. Older Respondents (70 years or older see Question #1 39 total)
- 3. Year Round Residents (see Question #2 103 total)
- 4. **Summer Residents** (see Question #2 86 total)
- 5. Newer Residents (lived on Mackinac Island between 0 and 9 years see Question #3 68 total)
- 6. **Business Stakeholders** (work on the island, own/operate a business on the island, own commercial or industrial property on the island see Question #4 72 total)

The survey summary narrative below identifies instances where differences in the responses across the respondent segments were notable.

A public opinion survey was conducted in the Fall of 2016 during the development of the City's previous Master Plan. The 2016 survey was available only in paper format and was answered by 55 persons. The 2016 survey included some of the same questions which were asked as part of this online survey. Where appropriate, this summary compares responses from the 2016 survey with responses from this new survey.

<u>Age</u>

The age of survey respondents skewed toward an older demographic, with most participants between ages 50 to 69 (49%). The second most common age range was those 30 to 49 years (27%) followed by 70 years or over (16%). Participants under the age of 29 represented 9% of survey-takers.

<u>Residence Status</u>

42% of participants said they live on Mackinac Island full-time, 35% said they were summer residents, 10% said they were seasonal workers, and the remaining 13% identified either as island workers, frequent visitors, or other. There were some distinctions in the answers across the respondent segments, as follows:

- Among Younger and Family Formation Respondents, 50% identified as year-round residents
- Among Older Respondents, 69% identified as summer residents
- Among Newer Residents, 59% indicated that they were year-round residents

Residence Tenure

The majority (53%) of respondents have lived on Mackinac Island for more than 20 years. This was the most common answer among all respondent segments (excluding Newer Residents) except Younger Respondents, whose most common answer was 1 to 4 years (30%). The second highest response overall was those who have lived on the Island between 10 to 19 years (16%). 74% of Older Respondents said they've lived on the Island for 20 years or more.

Relation to Community

Respondents were asked to indicate their relationship to the community, with various answer options presented. Respondents were able to select multiple responses. The following answers were received (all respondents):

- 57% work on Mackinac Island
- 53% own residential property on the island
- 28% own or operate a business on the island
- 24% are retirees
- 17% rent residential property on the island
- 11% own commercial or industrial property on the island
- 3% selected none of the above
- 2% go to school on the island

There were some distinctions in the answers across the respondent segments, as follows:

- A larger percentage of Younger and Family Formation Respondents (82%) and Year Round Residents (76%) work on the island in comparison to the rate indicated by all survey respondents (57%)
- Newer Residents are much more likely to rent residential property (31%) in comparison to the rate indicated by all survey respondents (17%)
- Summer Residents (76%) and Older Respondents are much more likely to own residential property (69%) in comparison to the rate indicated by all survey respondents (53%)

Recent Changes

Survey participants were asked what they thought about the changes that have occurred on Mackinac Island over the past 5 years. This question required an open-ended response. Open-ended responses (from the 114 survey-takers who answered the question) commonly related to concerns that the Island is getting too commercialized and/or over-developed.

<u>Uniqueness</u>

Respondents were asked to indicate what they think makes Mackinac Island a unique experience. This question required an open-ended response. The most common answers (among the 134 survey-takers who answered this question) included natural beauty, lack of cars/horse culture, and history. Respondents were then asked what they believe other people would say when asked what makes the Island unique. Most answers (among the 128 who answered) were similar to the previous, although answers related to the slower pace of living and the Island's natural beauty were also common.

<u>Preservation</u>

When asked what elements of Mackinac Island's heritage are most important to preserve, the 5 most popular answers overall were:

- 1. Ban on motor vehicles (60%)
- 2. Historic buildings and architecture (45%)
- 3. Horse and buggy culture (43%)
- 4. Island history (39%)
- 5. Cultural and natural attractions (36%)

There was broad agreement across the respondent segments, as all six listed these same elements in their top 5 answers. The ban on motor vehicles was the top answer for all six respondent segments. The only distinctions were the varying order of these elements after ban on motor vehicles, as follows:

- Island history was third among Younger Respondents
- Horse and buggy culture was second among Older Respondents, Summer Residents, Newer Residents, and Business Stakeholders
- Cultural and natural attractions was fourth among Year Round Residents

<u>Reasons to Reside, Work or Visit</u>

Respondents were asked to list their top three reasons they love living in, working in or visiting Mackinac Island. The 3 most popular answers overall were:

- 1. Island character (74%)
- 2. Natural features (74%)
- 3. Friendly people (33%)

There was broad agreement across the respondent segments, as all six listed these same answers in their top 3, although Younger Respondents, Older Respondents, and Summer Residents listed natural features above island character.

On the opposite end, the following were the least commonly indicated answer choices for respondents overall:

- 1. Shopping (1%)
- 2. Schools (4%)
- 3. Neighborhoods (8%)

This same question was asked during the 2016 survey. Survey-takers at that time noted the same top two responses as were noted in 2023.

City of Mackinac Island 2024 Master Plan

Adopted _____, 2024 Page - 66

Congestion

Respondents were asked to indicate whether congestion on Mackinac Island is a concern. The majority (80%) of respondents indicated yes, while 14% indicated no and 6% were undecided. All six respondent segments agreed; however, there were some distinctions (varying by more or less than 5% from the overall yes response), as follows:

- 88% of Summer Residents said yes
- 72% of Business Stakeholders said yes
- 69% of Newer Residents said yes

Respondents were given the opportunity to expand on their answer by providing an open-ended response. The most common write-in answer related to concerns about too many bikers and unsafe bikers.

Cost of Living

Participants were asked if the cost of living and/or the cost of visiting the Island was a concern to them. Most (61%) of the respondents said that they were both were a concern, while 19% said that only cost of living was a concern, and 7% said that only cost of visiting was a concern. These answers were generally consistent across all six respondent segments, with the following distinctions:

- Although 65% of Business Stakeholders indicated that both were a concern, a larger percentage of Business Stakeholders (21%) said that neither are a concern in comparison to the overall respondents where only 11% said that neither are a concern
- A higher percentage of Newer Residents (37%) felt that only cost of living is a concern in comparison to the overall results (19%)

What Would You Change?

Participants were asked what one thing they would change about Mackinac Island. This question required an open-ended response. Some of the most common answers (from the 127 respondents who answered this question) included limiting development, too many tourists, lack of affordable housing, and issues with safety specifically related to the use of e-bikes.

Balancing Preservation and Development

Participants were asked how the City can balance preservation and development within the Island. This question required an open-ended response. Of the 116 respondents who answered this question, common answers centered around stopping or restricting development and preserving as much land as possible.

Focus Areas

Participants where given a listing of 10 common planning and development issues and were asked which issues should the new Master Plan focus on. The were allowed to select up to 3 issues. Overall, the five most common responses were:

- 1. Growth management (50%)
- 2. Housing affordability (42%)
- 3. Traffic and congestion (39%)
- 4. Environmental protection (35%)
- 5. Historic preservation (30%)

There was some noteworthy variation across the six respondent segments, as follows:

- Although #2 overall, housing affordability was the top choice for Younger Residents (64%), Year Round Residents (60%) and Newer Residents (67%). Growth management was the top choice for the remaining three respondent segments.
- The answers from the Younger Residents varied most significantly from the overall responses. Growth management was not in the top 5 responses from Younger Residents (growth management was their #7 response at 23%). The following were the top 5 responses of the Younger Residents:
 - Housing affordability (64%)
 - Transportation (40%)
 - Environmental protection (36%)
 - Employee housing (34%)
 - Traffic and congestion (30%)
- Public services and facilities was the #8 issue overall (22%), but was the third highest issue for Newer Residents (36%)
- Transportation was the #6 issue overall (26%), but was a top 5 issue for Younger Residents (40%), Year Round Residents (32%), Newer Residents (36%), and Business Stakeholders (37%)

The 2016 public survey asked this same question. At that time, survey-takers indicated historic preservation, environmental protection, and growth management as their top three issues that needed to be addressed.

Next, participants were asked how Mackinac Island can best address the key issues they identified. This question required an open-ended response. Of the 109 who answered this question, common responses included limiting development, improving boat service, providing more affordable housing mainly for employees, and seeking government funding for improvement projects.

<u>Mackinac's Future</u>

As the survey closed, respondents were asked if they had any other ideas for City leaders concerning the future of Mackinac Island. This question required an open-ended response. Of the 86 who answered, common responses included making more of an effort to involve young people, diversifying committee memberships, and hiring a city manager.

Student Survey

In 2023, a survey was conducted of the students at the Mackinac Island Public School. The survey was administered on September 25th during their social studies class. Six of the seven questions were open ended. A total of 17 surveys were completed. A brief summary is provided below.

Students were asked what they thought the Island's greatest feature or asset was; common answers included arch rock, trails, and fudge. When asked about important elements on the Island which should be preferred, students commonly indicated parks and historical sites. Students' top three reasons why they enjoy living on Mackinac Island were: location (47%), friendly people (35%), and other (29%). Common write-in answers for the "other" category included no cars and the ability to use snowmobiles. Many students indicated that more amenities and activities would make the City more exciting to visitors of all ages. Students were asked what one thing is they would change about Mackinac Island. A common answer was less tourists.

Foundational Planning Principles

Originally developed during the 2018 Master Planning process, a series of foundational planning principles were presented and reviewed. The initial planning principles were generally based on the 10 Principles of Smart Growth, as developed by the Smart Growth Network, and the 6 Livability Principles, as developed by the Partnership for Sustainable Communities. It has been decided that these principles remain relevant and appropriate. Broad and aspirational, these planning principles serve as the foundation for the Goals and Policies presented in this chapter and the Future Land Use planning proposals presented later in this report. A total of 11 principles have been established, which are listed on the next page.

City of Mackinac Island Master Plan Foundational Planning Principles

- 1. Foster a distinctive, attractive community with a strong sense of place. Embrace and uphold the Island's distinctive historical and cultural characteristics, such as its horse culture, which are cherished by citizens and visitors.
- 2. Promote equitable, affordable housing with a range of housing opportunities and choices.
- 3. Invest in healthy, safe, and walkable neighborhoods.
- 4. Allow for a planned mixture of land uses on the Island which are maintained in compatible relationships with each other.
- 5. Enhance and foster a strong economic base.
- 6. Provide a variety of transportation choices as part of a safe and reliable transportation network.
- 7. Take advantage of compact site design to preserve open spaces and natural features.
- 8. Protect open space, natural beauty and critical environmental areas.
- 9. Direct development toward areas where existing infrastructure is available.
- 10. Make development decisions predictable, fair and cost effective.
- 11. Encourage community and stakeholder collaboration in development decisions.



City of Mackinge Island 2024 Master Plan

, 2024 Page - 70

Goals and Policies Introduced

By combining and discussing the outcomes and comparisons of public engagement opportunities, the various planning research efforts, and the foundational planning principles, the Master Plan Steering Committee has established a series of goals and policies to guide the future of Mackinac Island. Organized by category, and listed in no particular order, the specific goals and policies are intended to be more detailed and work to implement the foundational planning principles.

Planning and Community Engagement

GOAL:

Proactively plan for the future of Mackinac Island and utilize all available tools and resources to implement the Master Plan, while coordinating with local and regional partners and encouraging community and stakeholder collaboration in development decisions.

POLICIES:

- 1. Promote an open Island decision-making process and encourage ongoing active citizen involvement.
- 2. Encourage and provide diverse opportunities for the solicitation of community feedback related to City administration.
- Utilize a proactive planning process as a check and balance on decision making. Review and update this Master Plan, when necessary, as required by Michigan Planning Enabling Act.
- 4. Review the Zoning Ordinance upon adoption of the Master Plan and amend as appropriate.
- 5. Establish, maintain, expand, and encourage discussions with State Park officials regarding proposed land acquisitions and/or easements and other aspects of the State Park operations.
- 6. Initiate and maintain proactive conversations with private property owners regarding preferred future land uses.
- 7. Research and utilize solid demographic data to inform local decision-making. Specifically, the City should establish a strategy to better track the number of seasonal residents and visitors to the Island.
- 8. Promote a healthy, balanced, year-round and seasonal economy for the benefit of Island residents and visitors, stressing support for local businesses and employees, in a manner that complements the historic character of Mackinac Island.
- 9. Consider and evaluate the creation of a City Manager staff position to effectively carry out the policies established by City Council and enhance overall City administration.

10. Explore and pursue alternative funding and revenue sources, such as state or federal grant programs, to support planning, historic preservation, environmental preservation, zoning, housing, and other community development related planning initiatives.

Community and Development Character

GOAL

Protect and enhance Mackinac Island's exceptional character by: strengthening the historic downtown core, protecting the residential and historic character of the City's neighborhoods, and preserving the Island's natural beauty and environmentally sensitive areas.

POLICIES:

- 1. Manage the design and location of residential, mixed-use and commercial development on the Island in a manner which:
 - Reinforces the traditional settlement pattern of the Island;
 - Protects important natural and cultural resources;
 - Preserves the character and integrity of downtown Mackinac Island and the Island's historic districts;
 - Creates opportunities for affordable housing; and,
 - Is able to be supported by available infrastructure systems and community services.
- 2. Protect community character by ensuring that new development and redevelopment projects fit their context especially as seen from public places such as roads and public waters.
- 3. Utilize innovative planning and zoning techniques, to allow for mixed land uses and increased employee housing and/or residential (year-round) apartments in the downtown.
- 4. Encourage planned land uses in coordination with public utility, facility, and service improvement programs.
- 5. Review existing zoning district regulations throughout the Island and consider revisions to ensure that the type, scale, height, orientation, density and overall character of development is appropriate given the physical capabilities and characteristics of the land, is compatible with the historical context of area, and is able to be supported by available infrastructure capacities.
- 6. Encourage the use of environmentally sound "green building" techniques and minimize the negative environmental impacts of building and human habitation.

7. Encourage actions to keep construction activity limited, especially during the peak season, to protect peace and quiet and overall quality of life on the Island. Continue to evaluate construction impacts as part of site plan review.

Historic Preservation

GOAL:

Preserve and protect the Island's historic landmark status and historically diverse culture and historic integrity for present and future generations.

POLICIES:

- 1. Protect and preserve Island history, including historic sites, neighborhoods, buildings, structures, and scenic features.
- 2. Encourage creative historic design and planning techniques which produce visual harmony while preserving the significant natural and historic features of Mackinac Island.
- 3. Maintain the City's historic district designations and require adherence to historic preservation and design standards for development within the City's historic districts.
- 4. Consider new or expanded historic district designations, following recommendations of the City's Historic District Study Committee.
- 5. Review existing zoning regulations in historic districts/areas and consider revisions to ensure that new development and redevelopment conforms to historic patterns of development.
- 6. Continue to educate the public on historic districts, their value in protecting the historic landmark status of Mackinac Island, and the availability of programs that assist property owners in maintaining historic structures, including grants and tax deductions.
- Encourage and assist property owners to undertake improvements to historic structures thorough incentives such as local grant programs and making greater use of state and federal historic tax credits.
- 8. Adopt land use policies and regulations that foster the Island's horse tradition.
- Support and encourage the expansion of the Island's fishing industry. Specifically, the City should consider actions which lead to additional opportunities or facilities for seasonal mooring for Island residents.
- 10. Work with the State Park, conservation agencies, and private groups to preserve historically significant structures and buildings.

City of Mackinac Island 2024 Master Plan

11. Work with entities such as the State Park and the DNR Waterways Commission to coordinate the compatible design of improvements within the public right-of-way and on City-owned property. Such improvements may include sidewalks, boardwalk, street lighting, street trees, trash receptacles, benches and wayfinding signs.

Housing

GOALS:

Support a broad range of housing options for all population segments and age groups, including year-round residents, families, resident workforce, seasonal residents, and employees.

Promote housing affordability to support a year-round community.

POLICIES:

- 1. Adopt policies and undertake actions in support of the recommendations of the City of Mackinac Island Housing Strategy.
- 2. Encourage the development of housing to meet the needs of all household types and income groups, with a specific focus and emphasis on providing affordable single-family housing and housing options for the elderly.

Affordable Housing Action Strategies:

- Provide incentives, especially in the downtown and Harrisonville districts, for the development of affordable/workforce housing for individuals and families.
- Consider allowances for higher density for projects that provide permanently affordable housing, if appropriate given the capacity of available infrastructure.
- Develop public/private partnerships to create new housing opportunities for individuals and families committed to year-round residency, dispersed throughout the Island.
- Evaluate the use of public land for new affordable housing.
- Plan and oversee creation of year-round resident rentals of quality housing for low income and workforce residents.
- 3. Review and consider zoning ordinance changes to ensure that ample opportunities and incentives are available to encourage affordable housing for existing and future residents; specific consideration should be given to allowing accessory dwelling units (ADUs) under certain conditions and where appropriately integrated within existing neighborhoods.
- 4. Increase the supply of housing for independent retirees, seniors, and others needing assisted living housing.

City of Mackinan Island 2024 Master Plan

Adopted _____, 2024 Page - 74

- 5. Protect the neighborhood feeling of residential areas, seeking to maintain their viability to support year-round residents. Discourage any plans or projects which would result in the loss of housing units for year-round residents.
- 6. Encourage the maintenance of the existing housing stock and residential neighborhoods in good repair, appearance, usefulness, and safety.
- 7. Identify appropriate development standards, regulations, and locations for employee housing.

Employee Housing Action Strategies:

- Work with businesses to develop a strategy for businesses to adequately house employees.
- Consider requiring new hotels to provide on-site housing for employees
- View the mainland communities of St. Ignace and Mackinaw City as acceptable locations for employee housing
- 8. Match allowable residential densities to the characteristics and available services of proposed sites, considering infrastructure needs such as roads, public water, utilities, and especially the capacity of the Island's public wastewater system.
- 9. Acknowledge and maintain the Island's unique summer cottage community.
- 10. Examine the impacts of the fractional home ownership model on existing neighborhood character and the supply of affordable year-round housing and consider enacting policies that will ensure the model supports the vision for Mackinac Island as established in this Master Plan.

Natural Environment, Public Lands, and Recreation

GOALS:

Preserve, protect, and maintain environmentally sensitive areas, open space, and public parks for the enjoyment of residents, tourists, and future generations.

Maintain and improve the recreational facilities and activities.

Restore the Island's native lands, waters and wildlife to functional and sustainable levels.

Establish and manage an Island-wide network of publicly and privately held open spaces, intended to protect critical land and water resources, habitats, and scenic vistas, while affording reasonable public access, consistent with a policy of wise stewardship.

POLICIES:

1. Preserve the unique beauty of Mackinac Island by protecting natural areas and landmarks, waterfront setting, and historic structures.

- 2. Identify, acquire, and protect desirable open space areas, scenic vistas, and environmentally sensitive lands.
- 3. Partner with State Park, conservation agencies, and private groups to preserve natural areas.
- 4. Encourage a land use pattern that is oriented to and respects the natural features and water resources of the area. Promote the protection of sensitive features including shoreline, wildlife habitat, wildlife corridors, wetlands, water quality, steep slopes, native plants, dark skies, and wooded areas.
- 5. Require an environmental impact review for proposed development during the site plan review or special use permit process.
- 6. Maintain the Island's adopted Recreation Master Plan and update at five-year intervals; dilligently pursue implementation of the plan's recommendations to improve and expand recreational opportunities for all ages.
- 7. Support cooperative recreational planning and development between the City, school, civic groups, and private entities.
- 8. Pursue outside funding sources, such as grants, for land acquisition and/or recreational development.
- 10. Discourage the planting of invasive species and continue efforts to reduce and eliminate invasive species.
- 11. Work to preserve existing and create new private and public greenspace and other public spaces that are attractive, well-maintained, and encourage social interaction.
- 12. Work to establish improved water access points to the Lake, such as a canoe/kayak launch, to encourage water recreation opportunities.
- 13. Review and adopt, as necessary, policies and land development codes that:
 - Minimize the impacts of runoff from new development proposals
 - Require adherence to standards which ensure that erosion and sedimentation, and other forms of contamination, are minimized.
 - Preserve dark skies through appropriate site lighting restrictions
 - Encourage stormwater management controls to improve drainage and reduce contaminants to public utility systems
- 14. Continue to maintain and work to improve the City's historic boardwalk.
- 15. Support state, regional and local efforts to decommission the aging Enbridge Line 5 pipeline, which runs through the Straits of Mackinac.

City of Mackinan Island 2024 Master Plan

Transportation

GOAL.

Provide a transportation system that will move people and goods to, from, and around the Island in a way that is safe, convenient, economical, and sensitive to the character of the various areas of the Island.

POLICIES:

- 1. Preserve and strengthen the ban on "horseless carriages" and promote the use of horses for recreation and transportation.
- 2. Evaluate and implement actions that **enhance safety and reduce conflicts** between different modes of transportation (i.e., horses, bikes, and pedestrians):
 - Encourage the efficient use and maintenance of existing roadways and infrastructure to support safe and convenient access for pedestrians, bicycles and horses/carriages.
 - Establish and implement policies to accommodate persons with disabilities.
 - Improve existing and establish additional crosswalks to facilitate safe pedestrian crossing of busy streets and intersections.
 - Review and consider modifications to improve consistency and effectiveness of existing safety signage.
 - Increase the presence of public safety officers to educate the public and enforce transportation safety policies.
 - Evaluate bicycle and pedestrian safety along Cadotte Avenue ("Grand Hill") and pursue needed improvements, potentially to include a sidewalk or other designated walking area.
- 3. Evaluate and implement actions to reduce congestion on the Island:
 - Continue to work with ferry services and other tourist agencies to provide improved visitor orientation and education about traffic safety rules and considerations.
 - Continue to coordinate with service companies to schedule deliveries, trash removal and similar activities during off-peak times to reduce congestion.
 - Investigate bicycle usage and trends, and consider equitable solutions to reducing bicycle congestion on the Island.
 - Review and consider modifications to improve consistency and effectiveness of existing wayfinding signage.
 - Increase the presence of public safety officers to educate the public and enforce congestion reduction policies.

- 4. Adopt policies and undertake actions in support of the Mackinac Island Transportation Master Plan and the Mackinac Island Transportation Authority's mission to help ensure the safe, reliable, accessible, and affordable year-round transportation of passengers and goods to and from Mackinac Island.
- 5. Continue to cooperate with ferry and air service providers to provide the most affordable and efficient service to and from the Island for residents and tourists alike.

Infrastructure and Public Services

GOALS:

Improve and maintain the transportation systems, community facilities, programs, and public utilities to accommodate the needs of residents and visitors.

Continuously monitor and ensure that the quantity of waste water generated does not exceed the capacity of the treatment plant and that the quality of effluent leaving the treatment plant meets all standards of the regulatory agencies.

POLICIES:

- 1. Provide high-quality educational facilities adequate to meet present and future growth needs.
- 2. Recruit, train, and provide continuing support for Island volunteers who provide emergency services.
- 3. Continue to oversee an assessment, maintenance and improvement program for public water and sewer lines.
- 4. Encourage the placement of utilities underground and the improvement of utilities to coincide with development.
- 5. Provide additional public restrooms, bike parking areas, public seating, trash receptacles, and drinking fountains in the downtown area.
- 6. Maintain dedication to the advanced recycling and composting programs, water filtration, and wastewater treatment and continue public education programs regarding these existing programs and facilities.
- 7. Ensure that new development and redevelopment is adequately served by available and efficient water and wastewater treatment facilities and roads.
- 8. Investigate county and state requirements applicable to private wastewater treatment systems and consider whether local measures should be undertaken for the protection of community health and the natural environment.

City of Mackinac island 2024 Master Plan

- 9. Develop informational brochures and other media for property owners on the benefits of using pervious pavement for parking and driveways and redirecting storm water runoff into natural areas for infiltration into the ground.
- 10. Review land development regulations to ensure appropriate placement and screening of satellite dishes, antennas, mechanical, HVAC and similar equipment.
- 11. Review land development regulations to ensure that service entrances, commercial dumpsters, and mechanical/service equipment, are screened from the public right-of-way and, in downtown, are screened from public view.
- 12. Explore and pursue alternative funding and revenue sources, such as state or federal grant programs, to support infrastructure and public service improvements on the Island.
- 13. Encourage and incentivize improvements to cellular and internet services, particularly within underserved areas, which are supported by outside funding and are sensitive (in terms of design) to the historic and aesthetic character of the Island.

Chapter 7: Future Land Use

Introduction

The City of Mackinac Island is a unique Michigan island community, with limited land available for private development. The future land use plan specifies appropriate land use categories for all land located within the Charter boundaries of the City of Mackinac Island. Through careful land use planning and zoning techniques, the City of Mackinac Island wishes to ensure the protection and preservation of the historic and scenic features and unique neighborhoods of the island, while allowing for some additional development in select areas.

Future Land Use Classifications

The Mackinac Island Master Plan Steering Committee developed the following future land use recommendations. The future land use categories and locations are based on an analysis of several factors, including the pattern of existing land use, local social and economic characteristics, environmental conditions, and available community services and facilities, along with the community's expressed foundational planning principles, goals and policies.

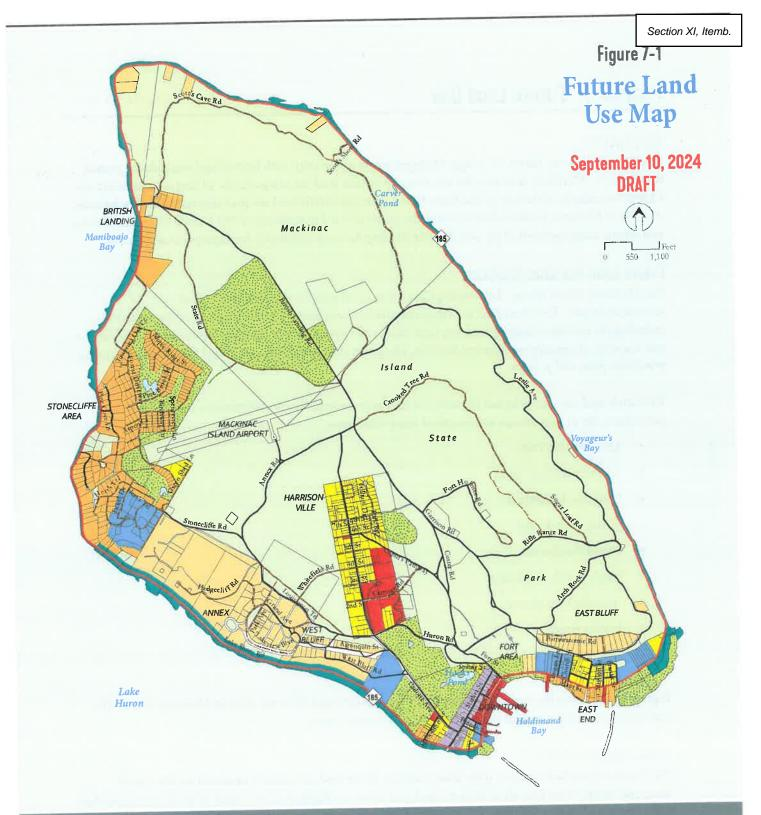
The future land use plan proposes locations for nine primary land use classifications, as listed here in no particular order of importance, and described more fully below.

- Conservation/Park
- Recreation/Open Space
- Shoreline Residential
- Cottage Residential
- Mixed Residential
- Single Family Residential
- Hotel/Boardinghouse
- Market Street
- Commercial

Figure 7-1 illustrates the location and extent of the proposed future land use areas on Mackinac Island. The uses anticipated within each of these categories are discussed below.

Conservation/Park

The Conservation/Park category is the most extensive future land use category proposed for the City of Mackinac Island. It includes all of Round Island (not shown on Figure 7-1) and much of the State Park land on Mackinac Island. It also includes publicly or privately owned properties that are dedicated as permanent conservation/park use, including several lots within the Stonecliffe and Annex areas.



City of Mackinac Island | 2024 Master Plan

Future Land Use Categories:

- Conservation/Park
- Recreation/Open Space
- Shoreline Residential
- Cottage Residential
- Mixed Residential
- Single Family Residential Hotel/Boardinghouse
- Market Street
- Commercial
- State Highway
- ----- Improved (Asphalt) Roads

Base Layers:

- --- Unimproved (Gravel) Roads
- Property Lines
- Water Bodies

July 2024



4241 Old US 27, Suite 1 Gaylord, MI 49734 www;WadeTrim.com Activities proposed to be allowed in the Conservation/Park category include the fostering of wildlife habitat and environmental protection, parks and recreation facilities, cemeteries, and open space. These uses are consistent with the current State Park and Federal Wilderness designation of the properties. The Conservation/Park area is intended to be protected for current and future enjoyment by residents and visitors alike. Only very limited and low intensity development should be allowed to occur, consistent with the recreation and conservation goals.

It is recognized that some property within State Park lands on Mackinac Island is leased for other uses, including scattered residential development and public utilities. The airport, cemeteries and DPW facilities are also shown in this category. It is intended that such existing uses will continue to be accommodated within this planning category. Future development of State Park land for purposes other than conservation or recreation should be carefully examined on a case by case basis. Decisions for any development on State Park property are solely under the jurisdiction of the State. However, this Master Plan urges consultation, cooperation, and interaction between the State and City on planning and development issues on State Park land.

Recreation/Open Space

The Recreation/Open Space category includes both publicly and privately owned properties that are primarily used for active recreational or open space purposes. It is intended that these areas continue to serve as recreational and open space for more active and intense recreational uses. As shown on the Future Land Use Map, this category includes the Mackinac Island School property, Grand Hotel open space and golf courses, Wawashkamo Golf Course, Mackinac Community Equestrian Center, The Greens of Mackinac putting course, Marquette Park, Great Turtle Park, Mackinac Island State Harbor, and the lakeshore open space areas at Windermere Point and in front of Mission Point Hotel.

Shoreline Residential

For historic, environmental, and scenic reasons, exceptional care is needed in the review of any development to be located at or near the shoreline of the Island. It is recommended that a separate planning area be designated for all shoreline property located outside of the downtown area, generally lakeward of Lakeshore Road (in some cases, on both sides of Lakeshore Road). This designation also applies to the steep bluff slope below Stonecliffe, West Bluff and Hubbard's Annex.

Lands in this category may be privately or publicly owned. It is not the intent of this category to prohibit development – low density residential use may be allowed in a manner that protects and is compatible with the unique characteristics of the shoreline. In these designated shoreline areas, special setback, height, and landscape buffer standards are critical to retain scenic views, prevent erosion, and buffer any development from the road and shoreline.

Residential

Proposed residential land uses on Mackinac Island are presented in three sub-categories: Cottage Residential, Mixed Residential, and Single Family Residential. These planning areas are discussed in more detail below.

Cottage Residential

The Cottage Residential category is created to recognize and protect the distinct nature of the historic summer cottages located on the West Bluff, Hubbard's Annex extending to Stonecliffe, East Bluff, Marina District Downtown, and on a few privately held residential properties on the north side of the Island. Many of these cottages are eligible for the National Register of Historic Places and thus constitute an important architectural heritage. Any future development of the area is envisioned to be consistent with density levels and design standards of the existing Cottage Residential development. Low density is important to retaining the special character of the Cottage Residential area.

<u>Mixed Residential</u>

The Mixed Residential category is designed to accommodate both single family and multi-family residential uses, at higher densities than anticipated in the Single Family area. Neighborhoods included in the Mixed Residential future land use category include Harrisonville, the neighborhood around Ste. Anne's Catholic Church, and near the foot (south end) of Cadotte Avenue. Additionally, two small areas located inland from Windermere Point are designated for Mixed Residential use (see Figure 7-1).

The Mixed Residential area is anticipated to incorporate sites for employee housing and for multiple-family units. Ideally, such housing will be integrated in a non-conflicting manner with single family uses also included in this planning area. Reasonable restrictions or conditions may be needed to assure compatibility of single family, multi-family and employee housing uses, and the preservation of the character of the residential neighborhood. Depending on the situation, employee housing occurs in separate structures, or within units initially designed for single family use. The Mixed Residential area is where affordable, workforce housing can most appropriately be accommodated on the Island. It is also envisioned that churches and small-scale home occupations can be successfully integrated into the Mixed Residential neighborhoods.

Single Family Residential

The Single Family Residential use designation is intended to accommodate existing areas developed for residential use, at a relatively low density of approximately three units per acre. Due to the historic nature of Mackinac Island and the limited amount of private land available for development, some existing residential lots in the Single Family Residential planning areas may be platted at a higher density. These smaller existing lots are incorporated as compatible pre-existing uses. Areas designated for Single Family Residential uses are located in two small pockets near downtown on Mahoney Avenue, an area east of the marina on the lake side of Main Street, British Landing, and property within the more recent developments of Woodbluff, Stonecliffe, Stonecliffe Manors, Stonebrook and Forest Ridge (see Figure 7-1).

Hotel/Boardinghouse

The Hotel/Boardinghouse category recognizes the significance of Mackinac Island as a tourist resort destination. The area allows for a wide variety of different land use activities typically associated with and integrated into large resorts, including shops, restaurants, recreation facilities, and semi-public open space. This category is not intended to include all the neighborhood bed and breakfast facilities or hotels located within the downtown, but rather it is intended to demark Hotel/Boardinghouse uses and facilities which occupy large parcels or contiguous areas. Hotel/Boardinghouse areas in this category include Grand Hotel, Stonecliffe, Mission Point Resort, and a number of smaller establishments located along Main Street.

Market Street

Designated as an official historic district in 2013, many of the Island's most historically significant structures are clustered along Market Street (see historic site list and map in **Appendix C**). However, the name "Market Street" itself suggests the street's beginnings as an historic commercial center. While the City wishes to preserve the historic value of structures and sites along Market Street, continuing commercial use there is seen as a vibrant part of the preservation effort. For this reason, small-scale commercial uses are anticipated to remain in the Market Street Historic planning area alongside traditional residential, civic and institutional uses. City Hall is located at the heart of this planning area, and is in itself an admirable example of adaptive re-use of a historic structure. Reasonable restrictions on all uses in the district are desired, to ensure preservation of the area's unique and important cultural and architectural legacy. Such restrictions could include limitations on demolition or structural alterations, standards for repairs or maintenance which are sensitive to historic values, and/or special development review processes focused on historic preservation. Density or height limitations may also be appropriate in certain circumstances, to retain the scenic and historic characteristics of the area.

Commercial

The core of the area designated for Commercial use is located along Main Street, between Windermere Point and Marquette Park. This area not only accommodates the commercial needs of year-round residents, but also serves as the center for most of the Island's tourism activity. The Commercial area includes a variety of retail commercial uses, gift shops, lodging facilities, and restaurants. Transportation-related services, such as carriage and bicycle tour facilities, are appropriate within the Commercial classification, as are civic, office, and institutional uses, such as public restrooms and the island information booth. The ferry docks, another key Island land use, are located in this area and add to the commercial activity level downtown.

A number of residential uses exist downtown in the Commercial area. It is intended that these downtown and above-the-store residential uses will remain. Further, above-the-store residential uses may be added in the future, consistent with the character of the downtown. This type of housing is preferred and encouraged for those employed in the downtown area.

Chapter 8: Zoning Plan, Implementation and Adoption

Introduction

The overall intent of this Master Plan is to identify and develop the most appropriate land use strategies for meeting City needs in a manner which supports the health, safety, and welfare of the current and future residents. These strategies are embodied within this Plan both graphically and in text. However, without the implementation of these strategies, this Master Plan becomes nothing more than a document upon a shelf. A Master Plan is a statement of policy and is ineffective unless acted upon. There are a number of avenues that the City of Mackinac Island can follow to implement this land use plan.

Before implementation can occur, it is critical that the appropriate City governmental bodies recognize and support this Master Plan. Once the Plan is adopted, it is considered official and should be used by the Planning Commission, Historic District Commission, City Council and other City bodies as a guide for future planning and resolving conflicts. Implementation of the Plan may be realized by actively:

- Regulating the use and manner of development of property through up to date reasonable zoning controls, subdivision regulations, and building and housing codes
- Assuring community wide knowledge, understanding, support, and approval of the Plan
- Providing a program of capital improvements and adequate, economical public services by using available governmental financing techniques to encourage desired land development or redevelopment
- Reviewing the plan periodically (at least every five years) to evaluate its consistency with changing trends and citizen desires

This Chapter discusses further the strategies for implementing the goals, objectives and land use recommendations of this Master Plan.

Zoning Plan

Zoning regulations are adopted under the local police power granted by the State for the purpose of promoting community health, safety, and general welfare. Such regulations have been strongly supported by the Michigan courts, as well as by the U.S. Supreme Court. Zoning consists of dividing the community into districts, for the purpose of establishing population density and regulating the use of land and buildings, their height and bulk, and the proportion of a lot that may be occupied by them. The regulations with each zoning district are unique; however, regulations within the same district must be consistently applied throughout the community for that particular district.

The intent of zoning is to assure the orderly development of the community. Zoning is also employed as a means of protecting property values and other public and private investments. Because of the impact that zoning can have on the use of land and related services, it should be based on a comprehensive long-range community plan.

Zoning is an effective tool not only for the implementation of the Plan, but also benefits individual property owners. It protects homes and investments against the potential harmful intrusion of business and industry into residential neighborhoods; requires the spacing of buildings far enough apart to assure adequate light and air; prevents the overcrowding of land; facilitates the economical provision of essential public facilities; and aids in conservation of essential natural resources.

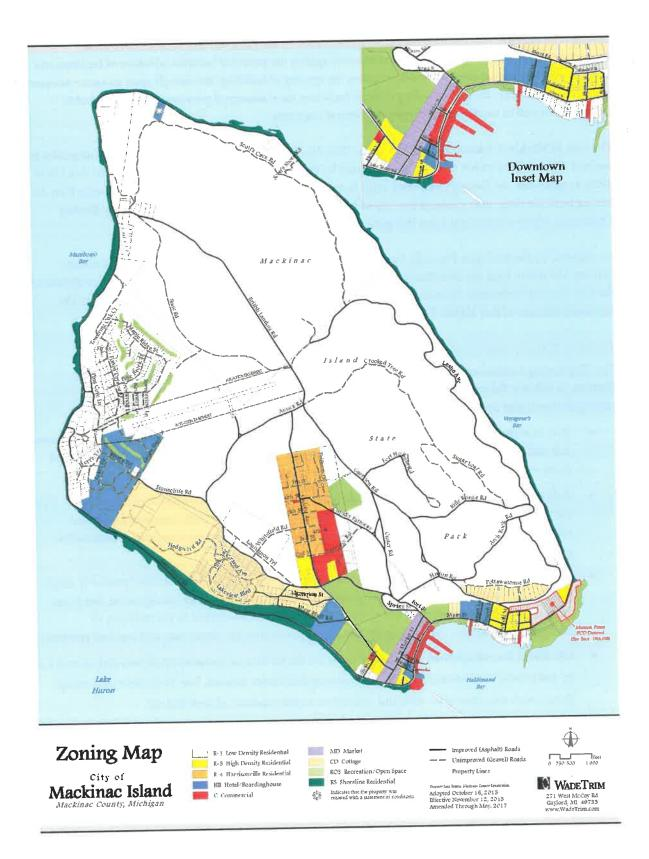
The City of Mackinac Island Zoning Ordinance, Ord. No. 479, as amended, is a regulatory tool that guides land use and development within the City. As stipulated by the Michigan Zoning Enabling Act, Public Act 110 of 2006, as amended, the Zoning Ordinance must be based upon a Master Plan. Therefore, this Master Plan, by setting forth the long-term vision of the City of Mackinac Island, provides the basis for the City Zoning Ordinance, which contains the rules that govern the path to that vision.

As required by the Michigan Planning Enabling Act, the following is an explanation of the relationship between the future land use classifications presented in this Master Plan and the zoning districts established in the City Zoning Ordinance. Potential revisions to the Zoning Ordinance and Zoning Map, based on the recommendations of this Master Plan, are also outlined.

Existing Zoning Districts

The City Zoning Ordinance and its official Zoning Map have established a total of 11 zoning districts, as follows. Taken from the Zoning Ordinance, the intent statement for each zoning district is also provided.

- **R-1, Low Density Residential.** To establish and preserve quiet, low density residential neighborhoods, safe and free from congestion by pedestrians, bicycles and horses, and free from other uses except those which are both compatible with and convenient to the residents of such a district.
- **R-3, High Density Residential.** To establish and preserve quiet neighborhoods of single- and multiple-family homes, free from other uses except those which are both compatible with and convenient to the residents of such a district, and to provide adequate housing opportunities for permanent and seasonal residents.
- **R-4, Harrisonville Residential.** To establish and preserve a quiet neighborhood of primarily singleand two-family homes within the area of the Island commonly known as Harrisonville, free from other uses except those which are both compatible with and convenient to the residents of Harrisonville, and to provide adequate housing opportunities for permanent and seasonal residents.
- **HB, Hotel Boardinghouse.** To establish areas for the housing of seasonal employees and visitors and for the provision of adequate overnight accommodations for tourists, free from other uses except those which are compatible with and convenient to the residents of such district.
- **C, Commercial.** To establish and preserve a cohesive business district suited to the needs of travelers, tourists, vacationers, and seasonal and permanent residents.



City of Mackinac Island 2024 Master Plan

Adopted _____

, 2024 Page - 87

- **MD**, **Market**. To establish and preserve a district (formerly called the Historic District) containing several historically significant structures and other buildings primarily fronting Market Street, which together form a neighborhood with unique historic character.
- **CD**, **Cottage**. To establish and preserve areas of large residential estates characterized by unique Victorian or other style architecture, large landscaped yards, and quiet low density residential use.
- **ROS, Recreation/Open Space.** To establish and preserve public and private areas for outdoor recreation and open space purposes, to provide recreation opportunities for residents and visitors, and to preserve scenic views to Lake Huron which serve to enhance the historic and natural character of the island.
- **RS, Shoreline Residential.** To establish a district which allows for low density residential use in a manner which protects, and is compatible with, the unique characteristics of the Lake Huron shoreline.
- **M, Marine.** To establish a zoning district for the historic harbor area of Mackinac Island encompassing the entire area between the east and west breakwaters lakeward from the ordinary highwater mark. To regulate the necessary uses thereof with recognition of historical uses and further recognizing that this harbor provides the transportation link for most goods and passengers being transported to and from Mackinac Island.
- L, Lake. To establish a zoning district to regulate uses and structures in the water area surrounding Mackinac Island which are outside the historic harbor area ("Marine District"), said water area to be considered those areas lakeward from the ordinary high-water mark, recognizing the historical uses, the need for open viewing areas and scenic atmosphere of Mackinac Island.

Relationship between the Future Land Use Classifications and Zoning Districts

This Master Plan has established a total of nine future land use classifications, as listed below (each classification is described in detail in Chapter 7):

- Conservation/Park
- Recreation/Open Space
- Shoreline Residential
- Cottage Residential
- Mixed Residential
- Single Family Residential
- Hotel/Boardinghouse
- Market Street
- Commercial

Table 8-1 summarizes how the future land use classifications in this Master Plan relate to, or can generally be accomplished by, the various zoning districts from the City Zoning Ordinance.

	Table 8-1	
Future Land U	se and Zoning District Relation	ship Summary
Future Land Use Classification	Primary Zoning District(s) which accomplishes the recommendations of the Future Land Use Classification	Other Zoning District(s) which may accomplish the recommendations of the Future Land Use Classification
Conservation/Park	R-1, Low Density Residential	ROS, Recreation/Open Space
Recreation/Open Space	ROS, Recreation/Open Space	R-1, Low Density Residential
Shoreline Residential	RS, Shoreline Residential	L, Lake - for areas lakeward from the ordinary high-water mark
Cottage Residential	CD, Cottage	
	R-3, High Density Residential	
Mixed Residential	R-4, Harrisonville Residential	
Single Family Residential	R-1, Low Density Residential	
Hotel/Boardinghouse	HB, Hotel/Boardinghouse	
Market Street	MD, Market	
Commercial	C, Commercial	M, Marine - for areas lakeward from the ordinary high-water mark

Potential Zoning Ordinance and Map Changes

To effectively implement the recommendations contained within this Master Plan, various changes to the City Zoning Ordinance and Zoning Map are likely necessary. Therefore, it is recommended that the City initiate a review of the zoning ordinance after the adoption of this Master Plan. Related to the currently adopted Zoning Map, the City should consider the following changes:

- 1. A reduction in the amount of land zoned HB, Hotel/Boardinghouse within the Stonecliffe area, consistent with the limits of the Hotel/Boardinghouse future land use classification.
- 2. An expansion of the RS, Shoreline Residential zoning district to encompass lands in the Windermere Point area and in front of Mission Point Hotel.

Numerous specific policies have been outlined in Chapter 6 of this Master Plan which are related to, or could be accomplished through changes to the City's Zoning Ordinance. A listing of these policies is provided below. The City should review the currently adopted Zoning Ordinance and consider whether changes are necessary and appropriate at this time to implement such policies.

- 1. Review the Zoning Ordinance upon adoption of the Master Plan and amend as appropriate. (*Planning and Community Engagement Policy #4*)
- 2. Utilize innovative planning and zoning techniques, to allow for mixed land uses and increased employee housing and/or residential (year-round) apartments in the downtown. (*Community and Development Character Policy #3*)
- 3. Review existing zoning district regulations throughout the Island and consider revisions to ensure that the type, scale, height, orientation, density and overall character of development is appropriate given the physical capabilities and characteristics of the land, is compatible with the historical context of area, and is able to be supported by available infrastructure capacities. (*Community and Development Character Policy #5*)
- 4. Maintain the City's historic district designations and require adherence to historic preservation and design standards for development within the City's historic districts. (*Historic Preservation Policy #3*)
- 5. Review existing zoning regulations in historic districts/areas and consider revisions to ensure that new development and redevelopment conforms to historic patterns of development. (*Historic Preservation Policy #5*)
- 6. Adopt policies and undertake actions in support of the recommendations of the City of Mackinac Island Housing Strategy. (*Housing Policy #1*)
- 7. Consider allowances for higher density for projects that provide permanently affordable/workforce housing, if appropriate given the capacity of available infrastructure. (*Housing Policy #2*)
- 8. Review and consider zoning ordinance changes to ensure that ample opportunities and incentives are available to encourage affordable housing for existing and future residents; specific consideration should be given to allowing accessory dwelling units (ADUs) under certain conditions and where appropriately integrated within existing neighborhoods. (*Housing Policy #3*)
- Review and revise the zoning ordinance, as necessary, to allow and ultimately increase the supply of housing for independent retirees, seniors, and others needing assisted living housing. (Housing Policy #4)
- 10. Examine the impacts of the fractional home ownership model on existing neighborhood character and the supply of affordable year-round housing and consider enacting policies that will ensure the model supports the vision for Mackinac Island as established in this Master Plan. (*Housing Policy #10*)
- 11. Require an environmental impact review for proposed development during the site plan review or special use permit process. (*Natural Environment, Public Lands and Recreation Policy #5*)
- 12. Review and adopt, as necessary, land development codes that:
 - Minimize the impacts of runoff from new development proposals
 - Require adherence to standards which ensure that erosion and sedimentation, and other forms of contamination, are minimized.

- Preserve dark skies through appropriate site lighting restrictions
- Encourage stormwater management controls to improve drainage and reduce contaminants to public utility systems

(Natural Environment, Public Lands and Recreation Policy #13)

- 13. Review land development regulations to ensure appropriate placement and screening of satellite dishes, antennas, mechanical, HVAC and similar equipment. (*Infrastructure and Public Services Policy* #11)
- 14. Review land development regulations to ensure that service entrances, commercial dumpsters, and mechanical/service equipment, are screened from the public right-of-way and, in downtown, are screened from public view. (Infrastructure and Public Services Policy #12)

Grants and Capital Improvements Investments

A master plan can also be used as a guide for future public investment and service decisions, such as the local budget, grant applications, and administration of utilities and services. Many communities find it beneficial to prioritize and budget for capital improvements projects (such as building expansions, infrastructure improvements, major equipment purchases, park improvements, etc.). A Capital Improvements Program (CIP) is one tool which is often used to establish a prioritized schedule for all anticipated capital improvement projects in the community. A CIP includes cost estimates and sources for financing for each project. Therefore, it can serve as both a budgetary and policy document to aid in the implementation of a community's goals defined in the master plan.

Recreation Planning

A recreation plan is one way to implement important recreation related goals defined in the master plan. By developing a recreation plan consistent with Michigan Department of Natural Resources requirements, a community is eligible for certain MDNR recreation grants. It is recommended the community maintain a recreation plan and keep it updated at five-year intervals, as required by the agency.

5-Year Master Plan Review

The Mackinac Island Master Plan is a flexible document that should be updated periodically to address major changes in the community, such as the addition/loss of a major employer or changing citizen attitudes relating to a controversial issue. At least every five years after the adoption of a Master Plan, the Planning Enabling Act requires that a Planning Commission "review the Master Plan and determine whether to commence the procedure to amend the Master Plan or adopt a new Master Plan." The findings of the review must be recorded in the minutes of the relevant meeting or meetings of the Planning Commission.

Implementation Matrix

In order for the Master Plan to be implemented, the city and community partners must carry out the actions needed to achieve the goals and the community's vision for Mackinac Island's future. To aide the city in implementation of the plan's recommendations, an Implementation Matrix has been prepared (**Tables 8-2 through 8-8**). The Implementation Matrix is organized around the six major themes established in the Goals and Policies section of the Master Plan. These six themes are as follows:

1. Planning and Community Engagement

- 2. Community and Development Character
- 3. Historic Preservation
- 4. Housing
- 5. Natural Environment, Public Lands, and Recreation
- 6. Transportation
- 7. Infrastructure and Public Services

Under each theme, various "actions" are presented. Each action includes a time frame in which the action should be carried out and the task leader(s) most likely to carry out the action. The task leader listed first should be the primary lead on the action item; others listed are recommended collaborators.

Timeframe Key

Now - Begin work immediately upon plan adoption

Near – Begin work within 1 to 2 years. Inform the task leader(s) and initiate a committee if necessary. The committee should meet at least (1) time per year starting now until the time of implementation to ensure any further work and study on the action is completed and implementation begins on time.

Next – Begin work within 3 to 5 years. The Planning Commission should monitor the progress of the near-term action items and be ready to continue progress with these next action items.

Ongoing - Actions that require continuous monitoring or effort.

Responsibility Key

BC -	Business	Community	
------	----------	-----------	--

CA - City Administration/Staff

CC – City Council

HDC – Historic District Commission

- PC Planning Commission
- **RD** Recreation Department

Funding Key

PUB – Includes public funds from the city general operating budget. Public funds may also include local government bonds.

PVT – Includes funds from private sources, such as foundations,

corporations, or personal property owners.

OUT – Includes funds from sources generally outside of the city, such as county, state and federal funds through grants and loan programs and other allocations.

Table 8-2 Implementation Matrix: Planning and Community Engagement			
Action	Timeframe	Responsibility	Funding
Regularly review and update this Master Plan	Ongoing	PĆ	PUB
Review the Zoning Ordinance upon adoption of the Master Plan and undertake amendments as appropriate. (Refer to the Potential Zoning Ordinance and Map Changes section on pages 88-90 of this Master Plan.)	Now	PC, CC, CA	PUB, OUT
Establish a strategy to better track the number of seasonal residents and visitors to the island	Near	PC, CA, BC	PUB
Consider and evaluate the creation of a City Manager, grantwriter, and/or other staff positions necessary to support City administration and initiatives	Near	CC, CA	PUB
Develop a formal Public Participation Strategy which outlines how the public will be engaged throughout the planning, zoning and development process	Next	CC, CA	PUB

Table 8-3 Implementation Matrix: Community and Development Character			
Action	Timeframe	Responsibility	Funding
Use the Goals and Policies of this Master Plan as a guide when reviewing proposals for new development and redevelopment on the island	Ongoing	PC, CC, CA	PUB
Engage with the State Park and the DNR Waterways Commission to make sure they are aware of the need for coordination with the City to ensure their capital improvement projects on the Island are appropriately designed	Now	HDC, CC, CA, PC	PUB
Review the Zoning Ordinance and consider if any changes to the MD Market District are necessary to ensure that the character of Market Street is protected in line with the intent of the Market Street future land use classification	Near	PC, CC, CA	PUB
Investigate the feasibility and potential of a property transfer tax to be used for preservation, housing, infrastructure, and/or other similar community improvement initiatives.	Near	CC, CA, PC, HDC, BC	PUB

Table 8-4 Implementation Matrix: Historic Preservation				
Action	Timeframe	Responsibility	Funding	
Identify and advertise on the city website available incentives				
for private property owners to undertake improvements to	Now	HDC, CA, PC	PUB	
historic properties				
Consider establishing site and architectural design guidelines				
for new development and redevelopment outside of the	Now	PC, CA	PUB, OUT	
Historic Districts				
Review and revise, as necessary, the city's historic district				
design guidelines to ensure that new development and				
redevelopment conforms to historic patterns of development	Near	HDC, CA, PC	PUB	
and the Secretary of Interior's Standards for Historic				
Preservation				
Develop and execute a public education campaign relative to				
the importance of historic districts, historic district design				
guidelines, and the availability of programs that assist property	Next	HDC, CA, PC	PUB, PVT,	
owners in maintaining historic structures, including grants and			OUT	
tax deductions				

Table 8-5 Implementation Matrix: Housing			
Action	Timeframe	Responsibility	Funding
Led by the City's Housing Committee and supported by the Mackinac Island Community Foundation, evaluate and adopt policies and undertake other actions in support of the recommendations of the City of Mackinac Island Housing Strategy	Ongoing	CC, PC, CA	PUB, PVT
Review the Zoning Ordinance and undertake amendments, as necessary, to address housing in line with the recommendations of the City of Mackinac Island Housing Strategy and this Master Plan.	Now	PC, CC, CA	PUB, OUT

Table 8-6 Implementation Matrix: Natural Environment, Public Lands, and Recreation			
Action	Timeframe	Responsibility	Funding
Regularly review and update the island's Recreation Master Plan	Ongoing	RD, CC, CA	PUB
In line with the city's Recreation Master Plan, seek outside funding and undertake needed parks and recreation facility	Ongoing	RD, CC, CA	PUB, OUT
improvements In line with this Master Plan, seek outside funding and undertake needed environmental conservation and protection efforts, including efforts to reduce and eliminate invasive species	Ongoing	RD, CC, PC, CA	PUB, OUT, PVT
Identify best practices for building design, sustainable site design, and stormwater management, and consider actions and policies, including possible zoning changes, that encourage or require their use as part of new development and redevelopment projects	Next	CC, PC, CA, BC	PUB, PVT

Table 8-7 Implementation Matrix: Transportation			
Action	Timeframe	Responsibility	Funding
Identify and seek outside funding in support of traffic safety, congestion, and non-motorized improvements	Ongoing	CC, PC, CA	PUB, OUT
Evaluate and adopt policies and undertake other actions in support of the recommendations of the Mackinac Island Transportation Master Plan	Now	CC, PC, CA	PUB, PVT
Negotiate an appropriate and beneficial fee structure policy for ferry providers, which results in affordable rates and fees and functional schedules for residents and visitors. Engage the State of Michigan in these discussions to ensure public access to and use of State lands.	Now	CC, CA, BC	PUB, OUT
Establish a traffic safety and congestion task force to carry forward actions as recommended in this Master Plan	Near	CC, PC, BC, CA	PUB, PVT
Review and consider modifications to improve consistency and effectiveness of existing safety and wayfinding signage.	Next	CC, CA, BC	PUB

Table 8-8 Implementation Matrix: Infrastructure and Public Services			
Action	Timeframe	Responsibility	Funding
Prepare and annually update a Capital Improvements Plan as a guide for major infrastructure and public service improvements	Ongoing	CC, PC, CA	PUB
Identify and seek outside funding in support of public infrastructure and services improvements	Ongoing	CC, PC, CA	PUB, OUT
Hold an annual joint meeting with City Council, Planning Commission, Historic District Commission and similar bodies to ensure coordination and collaboration on city initiatives	Now	CC, PC, CA	PUB

Appendices

Draft Report – September 10, 2024

City of Mackinac Island 2024 Master Plan

Appendix A: Historic, Geologic and Scenic Sites

Appendix B: Natural Resources (Mackinac Island State Parks Checklists)

Appendix C: Mackinac Island Airport Layout Plan

Appendix A Historic, Geologic and Scenic Sites

- National and State Register Historic Sites
- Selected Geologic and Scenic Sites

NATIONAL AND STATE REGISTER HISTORIC SITES AS OF MARCH, 2010

(Note: Number in parenthesis is a reference to site file information kept at the State Historic Preservation Office, Michigan Historical Center, Michigan Department of State, Lansing Michigan)

- Agency House of the American Fur Company Stuart, Robert, House (P23995) Market Street, Mackinac Island National Register listed 04/16/1971 State Register listed 03/23/1965
- 2. American Fur Company Retail Store (P23996) Market Street, Mackinac Island State Register listed 06/10/1980
- Battlefield of 1814 (P23997) Near Wawashkamo Golf Club, on British Landing Road, Mackinac Island State Register listed 03/19/1958 Marker Erected 06/06/1958
- 4. Beaumont's Medical Discovery/ Beaumont Memorial (P23998) Market Street at Fort Street, Mackinac Island

State Register listed	02/18/1956
Marker Erected	05/10/1982

5. Biddle House (P23999) Market Street, Mackinac Island State Register listed 07/19/1956 Marker Erected 05/13/1960

- British Cannon Site (P24000) Rear of Fort Mackinac Island, high ground north of the fort, Mackinac Island State Register listed 02/12/1959 Marker Erected 06/01/1959
- British Landing (P24001) Northwest shore of Mackinac Island, Mackinac Island State Register listed 03/19/1958 Marker Erected 06/06/1958
- Cudahy Residence/ Williams, G. Mennen, Summer Home (P24002) West Bluff, Mackinac Island State Register listed 01/19/1978
- Davenport, Ambrose R., House (P24004) North Street, Hubbard's Annex, Mackinac Island State Register listed 06/30/1988

NATIONAL AND STATE REGISTER HISTORIC SITES CONTINUED

 Davis-Preston House/ Haan, Joyce and Vernon, House (P24005) Huron Street, east of Saint Anne's Catholic Church, Mackinac Island State Register listed 05/17/1978 	
 11. Early French Missionary Chapel (P24006) Fort Street, north of Main, near sidewalk to fort, Mackinac Island State Register listed 05/01/1959 Marker Erected 05/27/1959 	
12. Fort Holmes (P24007) Fort Holmes Road, north of the business district, Mackinac Island State Register listed 09/25/1956 Marker Erected 05/29/1959	
13. Fort Mackinac (P24008) Huron Road, Mackinac Island National Register listed 07/08/1970 State Register listed 02/19/1958 Marker Erected 06/06/1958	
14. Geary, Mathew, House (P24009) Market Street, Mackinac Island National Register listed 05/06/1971 State Register listed 02/11/1970	
15. Grand Hotel (P188) Grand Hotel Avenue, Mackinac Island National Historic Landmark listed 06/29/1989 State Register listed 07/12/1957 National Register listed 05/05/1972 Marker Erected 1958	
16. Indian Dormitory (P24012) Huron Street, next to Marquette Park, Mackinac Island National Register listed 11/05/1971 State Register listed 02/17/1965 Marker Erected 04/27/1966	
17. Island House (P24013) Huron Street, Mackinac Island State Register listed 03/14/1973 Marker Erected 06/06/1973	

NATIONAL AND STATE REGISTER HISTORIC SITES CONTINUED

18. Lake View House/ Lake SW end of Huron Stre State Register listed Marker Erected Note: As of August 2010, officially started.	et, Mackinac Island	e process was not
Grounds of the Grand State Register listed	formational Site/Grand Hotel (P24015 Hotel, Mackinac Island 08/15/1975 08/28/1975	\$) }
20. Mackinac Island (P200) Mackinac Island National Historic Landma National Register listed State Register listed Marker Erected		
21. Market Street (P24017) Market Street, Mac State Register listed Marker Erected	ckinac Island	
National Register listed State Register listed	er of Truscott Street, Mackinac Island 01/25/1971	
National Register listed State Register listed	Street, Mackinac Island 04/16/1971	
Foot of Huron Stre	se Informational Designation (P24020 eet, next to the Iroquois Hotel, in the mun Lighthouse, Mackinac Island 08/21/1974 04/23/1971 05/18/1978)) icipal park overlooking
(P24021)	mackinac Roman Catholic Church/ Sa le corner of Church Street, Mackinac Isla 12/20/1990 03/03/1992	

NATIONAL AND STATE REGISTER HISTORIC SITES CONTINUED

- 26. Silver Birches (P24022) On M-185, NE part of the island, Mackinac Island State Register listed 09/08/1982
- 27. Skull Cave (P24023) Garrison Road, Mackinac Island State Register listed 01/12/1959 Marker Erected 05/04/1959
- 28. Stuart, Robert, Office Building/ Mackinac Island Town Crier Building (P24024)
 34 Market Street, Mackinac Island
 State Register listed 06/23/1983
- 29. Trinity Episcopal Church (P24025)

Fort Street, I	Mackinac Island
State Register liste	d 07/11/1968
Marker Erected	08/26/1968

30. Union Congregational Church/ Little Stone Church (P24026)

Cadotte Street,	Mackinac Island
State Register listed	03/28/1979
Marker Erected	06/26/1979

31. Wawashkamo Golf Club (P24027)

British Landing Road, Mackinac Island State Register listed 09/08/1982 Marker Erected 04/28/1983

32. Young, Lawrence Andrew, Cottage/ Governor's Summer Residence (P24010)

Huron Road, Mad	ckinac Island
State Register listed	10/21/1975
National Register listed	11/17/1997

SELECTED GEOLOGIC & SCENIC SITES

- Arch Rock Α.
- Sugar Loaf Β.
- Robinson's Folly C.
- Lover's Leap D.
- Sunset Rock E.
- Altar Rock; Tabernacle Rock; Friendship's Altar (alternate names) F.
- Anne's Tablet G.
- Father Marquette Statue Η.
- British Landing Trail ١.
- Wildflower Walk Trail J.
- Devil's Kitchen Κ.
- Brown's Brook L.
- Dwightwood Spring Μ.
- Point Lookout (overlooking Sugar Loaf) N.
- Crack in the Island Ο.
- Pontiac's Lookout Ρ.
- Nicolet's Watch Tower Q.
- Windermere/Biddle Point R.
- S. Point aux Pins
- Boardwalk Τ.
- View of the Harbor & Island from Harbor U.
- Round Island V.
- W. Cave in the Woods
- Croghan's Water Х.
- Fenwick's Cache Υ.
- Pulpit Rock/Vista Rock Ζ.



Mackinac County, Michigan

Master Plan

Kegistered Historic Sites
 Historic, Geologic and Scenic Sites
 hovery Line Source Machine: County Equilibrium;
 Historic Sites Source: City of Machine: Jained Master Fun (1999)

State Highway Improved (Asphalt) Roads Unimproved (Gravel) Roads Property Lines Water Bodies

September 2010

271 West McCoy Rd Gaylord, MI 49735 www.WadeTrim.com

Appendix B Natural Resources

Mackinac Island State Park Checklists

Section XI, Itemb. Erucastrum gallicum (Willd.) Schultz Spiranthes romanzoffiana Cham. Silene vulgaris (Moench) Garcke.' Comandra umbellata (L.) Nutt Claytonia caroliniana Michaux. Hepatica americana (DC.) Ker. Caulophyllum thalictroides (L.) Chenopodium capitatum L.* Dicentra cucullaria (L.) Bernh. Liparis loeselii (L) Richard. Brassica kaber (DC.) Wheeler Goodyera oblongifolia Raf. Polygonum amphibium L.* Barbarea.orthoceras Ledeb. Sangulnaria canadensis L Chenopodium ablum L.* Family Caryophyllacese (Pink Family) Siellaria media (L.) VII.* Actae rubra (Aiton) Willd. Coptis trifolia (L). Salisb. Anemone quinquefolia L. Saponaria officinalis L.* Aquilegia canadensis L Ranunculus abortivus L. Anemone canadensis L Portulace pleracea L.* Silene pratensis (Rafn) Family Polygonaceae (Smartweed or Buckwheat Family) Dianthus barbatus L.* Hepatica acutiloba DC. Barbarea vulgaris A.Br.* Dontaria taciniata Willd. Anemone virginiana L. Rumex acetosella L. Ciaytenia virginica L. Clematis virginiana L. Chelidonium majus L.* Thalictrum diolcum L. Ranunculus acris L.*. Godron & Gren.* Actae pachypoda Ell, Family Fumariaceae (Fumitory or Bleeding Heart Family) Family Ranunculacese (Crowfoot or Buttercup Family) Cantha palustris L Silene armeria L.* Family Brassicaceae (Çruciferae) (Mustard Family) Michaux. Family Chenopodiaceae (Goosefoot family) Family Santalacese (Sandalwood Family) Family Portulacaceae (Pursiane Family) Family Berberidaceas (Barberry Family) Family Papaveraceae (Poppy Family) Orchid, Fen (Loesel's Twayblade)
 Rattlesneke-plantain, Green-ieaved
 Ladiest-Tresses, Hooded Eleid Sorrei (Green or Sheep Sorrei) Yellow: Rocket (Winter Cress)
 Yellow Rocket (Native Winter Cress) Banebory, Mite (Doll's-eyes)
 Banebory, White (Doll's-eyes)
 Goktimead
 Liverlead, Sharp-lobed (Hepatica)
 Liverlead, Round-lobed (Hepatica) . Virgin's Bower (Old Man's Beard) Family Portulacaceae (Pursk Spring-beauty, Broad-leaved Common Pursiane Blue Cohosh (Paponse-root) Lamb's Quarters (pigweed)
 Strawberry Bilght C Buttercup, Small-flowered D Buttercup, Tall Marsh-mangold (Cowslip) Bouncing Bet (Soapwort) Sweet-William Catchfly Chickweed, Common C Toothwort, Cut-leaved Wild Columbine
 Meadow-rue, Early Dutchmän's-breeches Chickweed, Common
 Sweet William
 Bounding Bet (Ssapt)
 Sweet-William Catch
 Campion, Bladder
 Campion, White C Anemone; Canada C Anemone; Wood C Thimbleweed Water Smartweed Bastard-toadflax D Baneberry, Red Cetandine D:Mustard, Dog C Mustard, Wild Bloodroot meadows, wettands and beaches make up Mackinac Istand's 2,100 acres. Mackinac Island State Park covers about 82% of the island, and the wildflowers . today's popular field guides. The common names listed here are those most generally used in Michigan, and the scientific or botanical names are those accepted we included all of the Island's wild plants that are considered to be wildflowers in A variety of habitats including; northern hardwood forests, conifer forests, fleids, Whether a particular wild plant is considered a wildflower is a matter of ophilon. Tofieldia glutinosa (Michaux) Pers. Platanthera orbiculata (Pursh) Lindi. growing in the State Park are protected by law and should not be picked or \cdot Coelogiossum viridis (L.) Hartman A wildflower to one person may be a weed to someone else. In this checklist Streptopus amplexitolius (L.) DC. Sisyrinchium montanum Greene. Platanthera hyperborea.(L.) tindl. Platanthera dilatata (Pursh) Lindi. by botanists worldwide. Introduced species are indicated by an asterisk (")... var Virescens. (Willd.) Gray. .. Epipactis helleborine (L.) Crantz.* •. •. Trillum granditionum (Michaux) Arisaema triphyllum (L) Scott. Zigadenus glacus (Nutt.) Nutt. Erythronlum americanum Ker. Malanthemun canadense Dest. Smilacina racemosa (L.) Desí. Clintonia borealis (Atton) Raf. Streptopus roseus Michaux. Hemerocalits fulva (L) L.* Smilacina stellata (L) Dest. Calypso, bulbosa (L.) Daks Polygonatum pubescens Ullum philadelphicum 🗁 Corallorhiza maculata Raf. Coralionhiza striata Lindley. Cypripedium calceolus L. Allium tricoccum Atton. Corallorhiza trifida Caht. SCIENTIFIC NAME Convaliaria majalis L* **OF WILDELOWERS OF** MACKINAC ISLAND (Wilid.) Pursh. Iris lacustris-Nutt. THE CHECKLIST iris versicptor L. Sallb. Lily, Yellow Trout (Adder's tongue)
Lily, Yellow Trout (Adder's tongue)
Lily, Nood
Lily, Orange Day
Lily, Orange Day
Lily, Bluebead (Clintonia)
Lily-of-the-valley, Wild
Solomon's Seal, False
Solomon's Seal, False
Solomon's Seal, Starry False
Camas, White (Death Camas)
Lily-of-the-valley
Cliry-of-the-valley Family Orchidaceae (Orchid Family) Femily Araceae (Arum Family) Family Lillaceace (Lily Family) Jack-In-the-Pulpit (Indian Tumip) Twisted Stalk, White
 Twisted Stalk, Rose (Rosybells)
 Trillium, Common Family Iridaceae (iris Family) (Large-flowered Trillium) Coral-root, Northern (Early)
 Coral-root, Striped
 Helleborine, Broad-leaved Orchid, Round-leaved
 Orchid, Tall Northern Bog
 Orchid, Tall White Bog Helleborine, Broad-leaved Wild Blue Flag (Blue Iris) : Solomon's Seal, 'Hairy Lady's-slipper, Yellow
 Orchid, Calypso Coral-root, Spotted COMMON NAME Blue-eyed-grass Dwarf Lake Iris C Orchid, Bracted disturbed. plants on Mackinac Island. Less than half of those species botanists have identified more than 600 species of wild are considered wildflowers. This checklist includes 270 OF THE WILDFLOWERS OF MACKINAC ISLAND During the past 200 years amateur and professional CHECALIST species of "wildflowers" that are presently found on Mackinac Island.

Taenidia integerrima (L.). Drude. Heracleum maximum Bartram. Chimaphila umbellata (L) Bart Viola nephrophylla Greene Impatiens capensis Meerb. Epilobium angustifollum L. Pyrola asartfolia Michaux. Euphorbia cyparissias L* Hypericum kalmianùm L. Hypericum perforatum L. Polygala paucitolia Willd. Conium maculatum L.* Viola conspersa Reichb. Epilobium ciliatum Raf. Saniula marilandica L. Viola pubesence Aiton. Viola renifolia A. Gray. Comus canadensis L Family Aplaceae (Umbelifterae) (Parsley or carrot Family) Malva neglecta Wallr.* **Oenothera biennis L.** Monotropa uniflora L. Euphorbia peplus L* Viola selkirki Goldie. Lythrum salicaria L.* Viola rostrata Pursh. Pastinaca saliva L.* Pyrola elliptica Nutt. Malva moschata L. Viola canadensis L. Aralia racemesa L Aralia nudicaulis L. Family Clustaceae (Guttiferae) (St. John's-wort Family) Viola sororia Willd. Cicuta bulbifera L. Pyrola secunda L. Daucius carota L.* Circasa alpina L Viola tricolor L. Osmcrhiza sp. Alcea rosea L[°] Family Onagraceae (Evening-primrose Family) . Family Balsaminaceae (Touch-me-not Family) Family Lythraceae (Loosestrife Family) Family Euphorblaceae (Spurge Family) Family Polygalaceae (Milkwort Family) (continued) Family Cornaceae (Dogwood Family) Family Araliaceae (Ginseng Family) Family Malvaceae (Mallow Family) Jewelweed (Spotted Touch-me-not). Family Ericaceae (Heath Family) Family Violaceae (Violet Family) Wild Carrot (Queen-Anne's-lace) Shinleat, Liver-leat (Pink Pyrola)
 Shinleaf Small Encharter's-nightshade
 Fireweed (Great Willow-herb)
 Northern Willow-herb
 Evening-primrose, Common Shinleaf, One-sided (Sidebells) Mallow, Common (Cheeses) Prince's Pine (Pipsissewa) St.John's-wort, Kalm's
 St.John's-wort, Common Johniny-Jump-up
 Violet, Downy Yeilow
 Violet, Canada
 Violet, Long-spured
 Violet, American Dog
 Violet, Kitinøj leaved
 Violet, Graat spured Cypress Violet, Common Blue Violet, Small Mottled Purple Loosestrife C Yellow-pimpernel Wild Sarsaparilla Black Snakeroot D. Posion-hemlock C Spurge, Petty Water-hemlock .. 🗋 Mallow, Musk Cow-parsnip C Wild Parship D Bunchberry. Sweet-clcely D Indian Pipe Spikenard. Hollyhock Shinjeaf D D Caklie edentula (Bigelow) Hooker. Lepidium campestre (L) R. Br.* Mellotus officinatis (L.) Pallas. Nasturtium-officinale R.Bc* Dentaria diphylla Michaux Agrimonia gryposepala Wallr. Capsella bursa-pastoris (L.) Arabis caucasica Schlecht * Geranium robertianum L. Lathyrus Japonicus Willd. ... Arabis hirsuta (L.) Scop.* Berteroa Incana (L.) DC.* Rubus strigosus Michaux. Hesperis matronalis L. * Rosa acicularis Lindley. Fragaria virginiana Miller. Melilotus alba Medicus." Rosa arkansana Porter. Geum canadensis Jacq. Draba arabisaris Michx. Rosa blanda Alton. Trifolium hybridum L.* Trifolium aureum Poli. Rubus parvitionus Nutt. Spirara alba Du Roi. Geum aleppicum Jacq. nıy) Pamassia glauca Raf. Medicago.lupullna L.* Potentilla norvegica L. Trifolium pratense L* Lady's Sorrei (Creeping Wood-sorrei) Oxalis comiculata L^{*} Lathynus latifollus L.* Potentilla anserina L. Potentilla fruticosa L. Potentilla recta L.* Lathynus palustris L. Lotus comiculata L.* Coronilla varia L. Tiarella cordifolia L. Fragarla vesca L Trifolium repens L Mitella diphylla L Vicia salvia L.* Geum rivale L. Medicus. Sedum acre L Mitella nuda L. 1 Family Crassulaceae (Orpine or Sedum Family) Family Leguminosae (Fabaceae) (Pea Family) Family Oxalidacease (Wood-sorrel Family) Family Saxifragaceae (Saxifrage Family) Family Geraniaceae (Geranium Family) Toothwort, Broadleaf (Pepperviort) Two-leaved Bishop's-Cap (Miterwort)
 Naked Miterwort
 Foamflower (False Miterwort) 1 Cinquefoil, Rough-fruited. (Sulfur)
 Cinquefoil, Rough-fruited. (Sulfur)
 Avens, Water
 Avens, White
 Avens, Yellow
 Tall Hairy Agrimony Dame's Hocket (Sweet Rocket) . ' Family Rosaceae (Rose Family) Triumblebierry
 Raspberry, Wild Red
 Rose, Prairie
 Rose, Wild (Prickly Wild Rose)
 Rose, Mild (Smooth Rose)

Hackelia virginlana (L.) Johnst. Primula mistassinica Michaux. Halenia deflexa (Sm.) Griseb. Arctostaphylos uva-ursi (L) Satureja glabella (Michaux) Satureja vulgaris (L.) Firtsh. Myosotis arvensis (L.) Hill.* Lithospermum officinale L.* Cynoglossum boreal Fern. Gaultheria procumbens L. Cynoglossum officinale L. Blephilia ciliata (L.) Benth. Mimulus glabratus HKB. Gentiana procera Holm. Lappula echinata Gilib.* Giecoma hederacea L.* Solanum duicamara L.* Jocopus americanus L. Verbascum thapsus L.* Trientalis borealis Raf. Lycopus virginicus L. Veronica persica Polr.* Pentstemon barbatus Veronica officinalis L. Family Scrophulariaceae (Figwort or Snapdragon Family) Leonurus cardiaca L. Hyoscyamus niger L. Linaria valgaris Mill.* Galeopsis tetrahit L Asciepias syriaca L Family Boraginaceae (Borage or Forget-me-not Family) Monarda didyma L* Prunella vulgaris L. Wentha arvensis L. Verbena hastata L. Nepeta cataria L.* Epigaea repens L. Mentha spicata L. Mentha piperita L. Echium vulgare L. Vinca minor L.* Family Solanaceae (Nightshade or Tomato Family) Spreg. Briquet. Olgitalis sp. Family Lamlaceae (Lablatae) (Mint Family) Family Asciepidaceae (Milkweed Family) Family Apocynaceae (Dogbane Family) Family Primulaceae (Primrose Family) Family Gentlanaceae (Gentlan Family) Family Verbenaceae (Vervain Family) Family Ericaceae (Heath Family) James' Mimulus (Monkey-flower)
 Mullen, Common O Wintergreen (Checkerberry) Blueweed (Viper's Bugloss) Hound's-tongue
 Northern Wild Comfrey
 Beggar 's-lice
 European Stickseed Gentian, Small Fringed BeeBalm (Oswego-tea) C Bittersweet Nightshade C Black Henbane Bearberry (Kinnlkinick) Hemp-nettle, Common Matherwort, Common Speedwell, Common Dogmint (Wild Basil) Milkweed, Common Bird's-eye Primrose Speedwell, Persian Periwinkle (Myrtle) Selt-heal (Heal-all) Downy Wood Mint Butter-and-Eggs
 Yellow Foxglove
 Speedwett, Persia
 Speedwett, Comm Water-horehound Gentian, Spurred O Trailing Arbutus Forget-me-not D Beard-tongue Low Calamint Blue Vervain **Bugle Weed** Ground-lvy Star-flower Peppermint Spearmint D Mint, Wild Gromwell Cathlp D O 00 D 00 000 Ο **na**aaanuu 00 ۵

Strawberry, Woodland
 Strawberry, Widd
 Cinquefoll, Shrubby
 Silverweed

C Meadow-sweet

Sweet-clover, Yellow

Clover, White Clover, Alsike Black Medick

Clover, Hop D Beach Pea

Clover, Red

Marsh Vetchling C Everlasting Pea Vetch, Common Birdstoot Trefoil.

Crown Vetch

Sweet-clover, White

Mossy Stanecrop (Gold Moss)

Grass-of-Pamassus

Hoary Alyssum
 Twisted Whitiow-grass
 Pepper-grass
 Bear-rocket

C Shephend's purse ,

Matercress

Rock Cress, Halry
 Rock Cress, Wall

Herb Robert (Red Robin)

This checklist is based on the 1995 Masters of Science thesis "A Floristic Study of the Vascular Plants of Mackinac Island, Michigan" by Patricia L. Martin. 4 Mackinac State Historic Parks Michigan Department of Jos-Fye Weed
 Jos-Fye Weed
 Common Burdock
 Thistle, Plui
 Common Burdock
 Thistle, Plui
 Cirslum micura (Savi,) Tenore.
 Thistle, Plui
 Thistle, Plui
 Cirslum pitcheri (Torr.) T& G. Thistle, Fleid
 Cirslum pitcheri (Torr.) T& G. Cirslum discolor (Muhi) Spreng.
 Spotted Knapweed
 Peramial Comflower (Ragged Robin)
 Perataure maculosa Lam.
 Hawkweed, Narrow-leaved
 Hiaraclum gronovii L
 Hawkweed, Orange (Devil's Paintbrush) Hieraclum aurantiacum L.
 Hawkweed, Garada
 Dandellon, Common
 Taraxacum officinale Weber.
 Sowrthistle, Spiney-leaved
 Sowrthistle, Spiney-leaved Cirsium vuigare (Savi.) Tenore. Cirsium pitcheri (Torr.) T.& G. > Cirsium discolor (Muhl.) Spreng. actuca biennis (Moench) Fem. Hieraicum canadense Michaux. STATE + BISTORIC + PARKS Natúral Resources -actuca muralis (L.) Fresen.* Hieracium scabrum Michaux. Taraxacum officinale Weber.* Anaphalis marganitacea (L.) Solidago ohioensis Riddell. Solidago houghtonii T.& G. Erigeron annuus (L.) Pers. Erigerion philadelphicus L Erigeron strigosus Muhl. Solidago graminitolia L. Tragopogon pratensis L. Aster sapittfolius Willd. **H**EKI) Aster macrophyllús L Lactuca canadensis L. Cichorium Intybus L.* Lapsana communis t. Aster ciliolatus Lind. Aster pilosus Willd. : Benth & Hook. Bellis perennis L." Aster puniceus L. Antennaria sp. e Aster, Lindleys
 Aster, Arrow-leaved
 Aster, Arrow-leaved
 Aster, Bog (Purple-sternined Aster)
 Aster, While Possible by a generous Mackinac Associates Sweet Scablous (White-top)
 Dalsy Fleabane
 English Dalsy (Garden Dalsy)
 Pussytoes Printed on recycled paper The production of this Goldenrod, Ohio
 Goldenrod, Grass-leaved
 Goldenrod, Houghton's checklist was made Philadelphia Fleabane C Lettuce, Wild Lettuce, Wild Lettuce, Tall Blue C Lettuce, Wall C Chicory C Nipple-wort C Nipple-wort C Goat's Beard, Yellow grant from C Aster, Large-leaved and the second D Pearly Everlasting Chrysanthemun leucanthemum L. Castilleja coccinea (L) Spring. Senecto pauperculus Michaux. Campanula rapunculoides L.* Epitagus virginiana (L.) Bart. Pendicularis canadensis L. Conpholis americana (L.) Petasites frigidus (L.) Fries. Veronica americana (Raf.) Family Compositae (Asteraceae) (Composite or Daisy Family) Campanula rotundifolia L. Gallum triflorum Michaux. Campanula asparinoides Campanula persicifolia L. Plantago rugelii Decne.* Ambřosla artemislífolia L. Matricaria matricarioldes Plantago lanceolata L.* Hellanthus tuberosus L. Coreopsis lanceolata L. Artemisia campestris L. Achillea miltefolium L* Solidago canadensis L. Orobanche uniflora L Valeriana officinalis L.* Tanacetum vulgare L.* Solidago hispida Muhl. Gerardia purpurea L Solidago flexicaulis L. Senecio vulgaris L.* Solidago altissima L. Anthemis cotula L^{*} Plantago major L.* Mitchella repens L. Linnaea boreails L. Bidens frondosa L. Gallum aparine L Rudbeckla hirta L (Less) Porter* Senecio aureus L. Galium trifidum L. Family Campanulaceae (Harebell or Bluebell Family) Lobelia kalmii L. Schwein. Family Rublacese (Madder or Bedstraw Family) Prush. Wallr. Family Caprofoliaceae (Honeysuckle Family). Family Orobanchaceae (Broomrape Family) Family Plantaginaceae (Plantain Family) Family Valerianaceaie (Valerian Family) Family Lobeliaceae (Lobella Family) 🖂 Garden Valerian (Garden Hellotrope) Mayweed (Chamomile or Dogfennel) Lance-leaved Coreopsis (Tickseed) American Brooklime (Speedwell) Indian Paintbrush (Painted Cup) Palmate-leaved Sweet-colt's Foot Tall Wormwood
 Ragwort, Common (Groundsel)
 Ragwort, Golden Harebell, Creeping (Beliflower)
 Harebell, Marsh (Beliflower) Ragwort, Baisam (Groundsel) Wood Betony (Lousewort) D Bedstraw, Sweet-scented Small-flowered Gerardia Yarrow, Common (Milfoil) Plantain, Common
 Plantain, English
 Plantain, Rugel's Goldenrod, Zigzag
 Goldenrod, Canada
 Goldenrod, Tail Ragweed, Common Jerusalum Artichoke Garden Campanula Harebell (Bluebell) Black-eyed Susan Bedstraw, Small Plantain, Rugel's Goldenrod, Hairy Tansy, Common Partridge Berry D Pineappleweed Goldenrod, Tall Brook Lobelia Cancer-root C Ox-eye Daisy D Beach-drops Beggar-ticks C Twin Flower Cleavers 00

Flovers Sandpipers Sandpipers Flues Teuris Pigeons, Doves Cuckoos Cuckos Cuckoos Cuckoos Cuckoos Cuckoos Cucko
Species Species Red-throated Loon Common Loon Double-created Comorant Double-created Comorant American Bittern Greeni-backed Heron Greeni-backed Heron Greeni-backed Heron Inundra Swan Mute Swan Mute Swan Mute Swan Mute Swan Mute Swan Snow Goose Canada Grebe Mute Swan Mute Swan Mute Swan Mute Swan Mute Swan Snow Goose Connon Goldeneye Malard Blue-winged Teal Red-breasted Duck Malard Blue-winged Teal Red-breasted Duck Greater Scaup Oldsquaw White-winged Scoter Common Megarser Hed-breasted Red-broudered Hawk Sharp-shinned Hawk Red-shuidered Hawk Red-shuidered Hawk Red-shuidered Hawk Red-shuidered Hawk
Comorants Grebes Swans, Bittem

.

CHECALIST

*

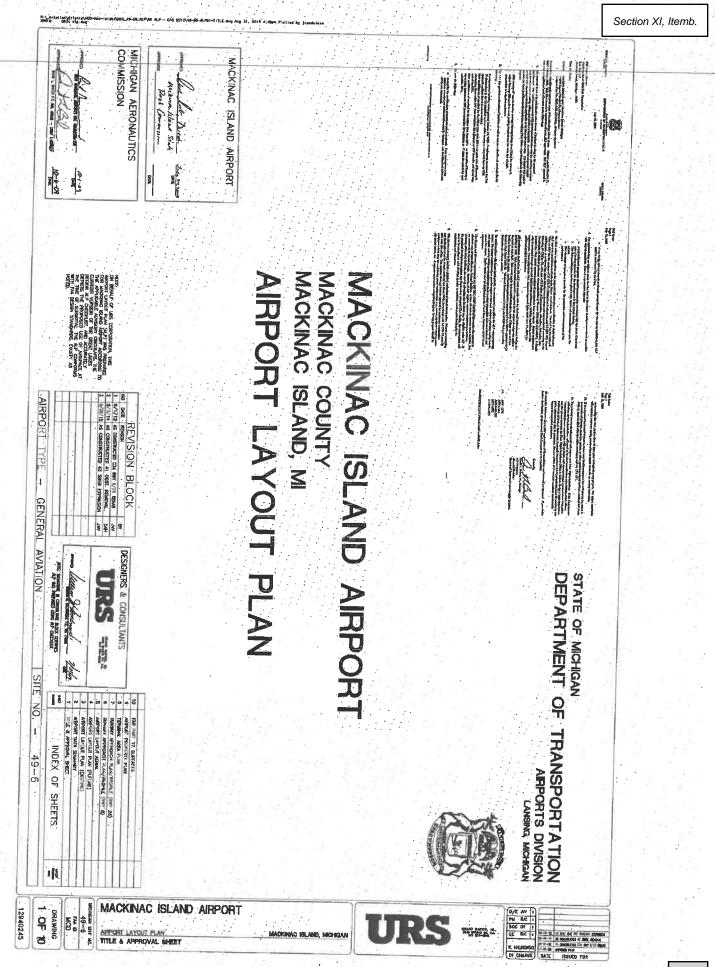
ċ	Species	Purple Martin				American Crow		L Elack-capped Chickadee	Red-breasted Nuthatch		1		וםנ			Swainson's Thrush			Gray Catbird Brown Thrasher	Bohemian Waxwing		1	1	Solitary Vireo				Sectio	on XI,
Eamly	Larks	Swallows	51		Jays,	Crows	Chickedaae	Titmice	Nuthatches	Creepers	Wrens	Kinglets;	Gnatcatchers	Thrishee			R	Mockinchinde	Thrashers	Waxwings	Shrikes		otanings	SOBIA				,	
Family Species	vlarks, Me			Brown-headed Cowbird		וםכ	House Finch Bed Crosshill	White-winged Grossbill			Weaver Finches House Sparrow	may report your findings to the Park Naturalist at the British Landing Nature	Center or to the staff in the Mackinac State Historic Parks Visitor's Center. Sightings of rare or unlisted species should be reported with writhor densite	and/or photographic documentation. Island cottager Hayden Hannabass provided valuable assistance in number ship the structure of the	יומר העיבור אינייט אינייט אינייט איניט אינעט איניט אי איניט איניט אינ	Park Naturalist	Mackinac State Historic Parks P.O. Box 873	Mackinaw City, MI 49701	Date:	Observer	Notes:			D ARKNER,	STATE + HISTORIC + PARKS	Contraction of the second s	Michigan Department of Natural Resources Maciónac Statie Historic Parks	Fight printed on recycled paper	ē
Species	C Golden-winged Warbler	Orange-crowned Warbler Nashville Warbler	Northern Parula Yellow Warbier	Chestnut-sided Warbler Magnolia Warbler	Cape May Warbler		Diack-unoated Green Warbler Blackburnian Warbler	Pine Warbler Prairie Warbler	Palm Warbler Bay-breasted Warbler	Blackpoll Warbier Black-and-white Warbier	American Redstart	Connecticut Waterthrush	Mouming Warbier				Northern Cardinal Rose-breasted Grosbeak	Dickrissed	Rufous-sided Towhee	Chipping Sparrow	L Field Sparrow Vesper Sparrow	Savannah Sparrow		Swamp Sparrow White-throated Sparrow	White-crowned Sparrow	Lapiand Longspur	C Snow Bunting		
	od Warblers		_	Á	K				. <u> </u>	J			ι ω L	J []			arrows									L _			

,

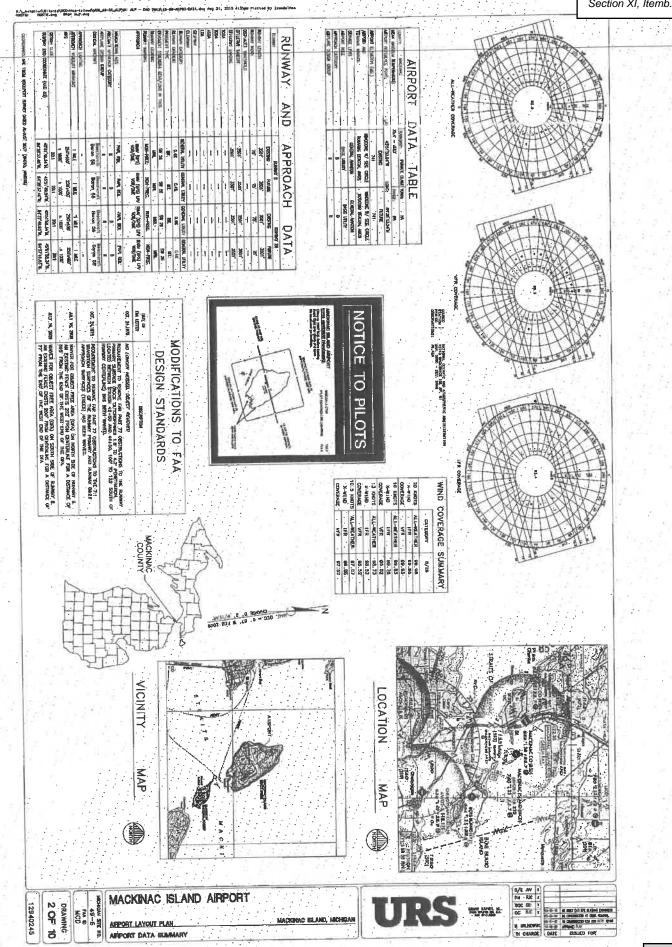
.

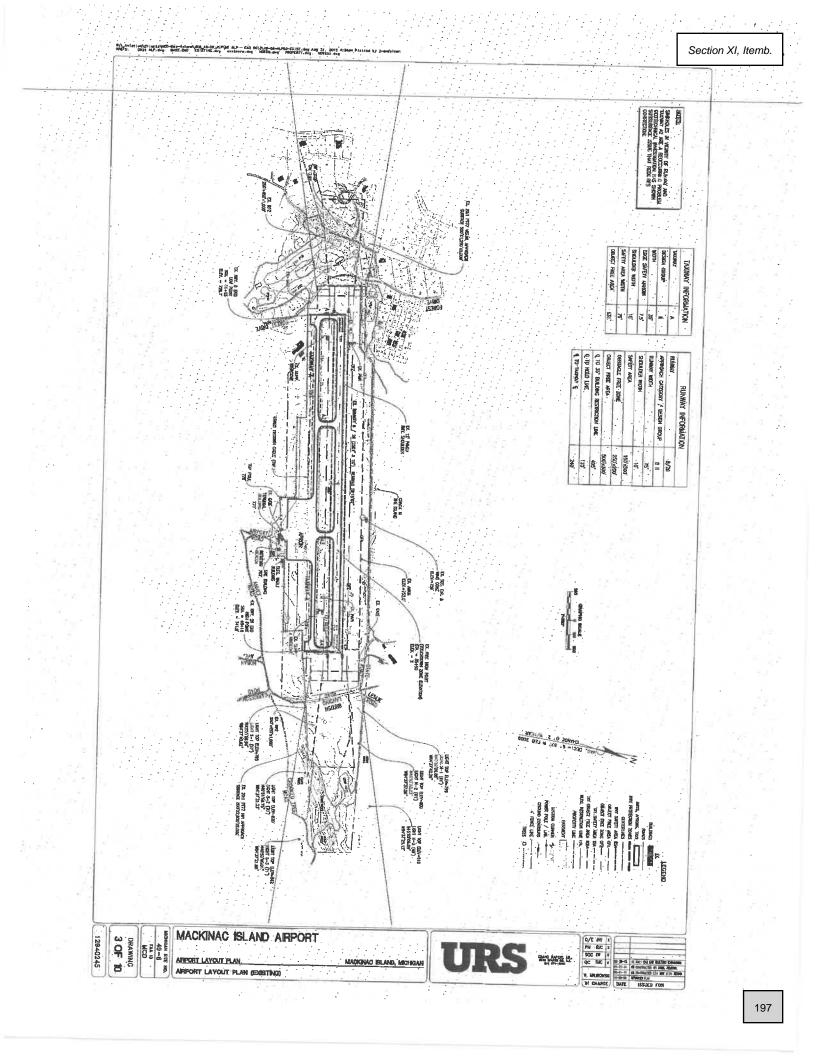
Section XI, Itemb.

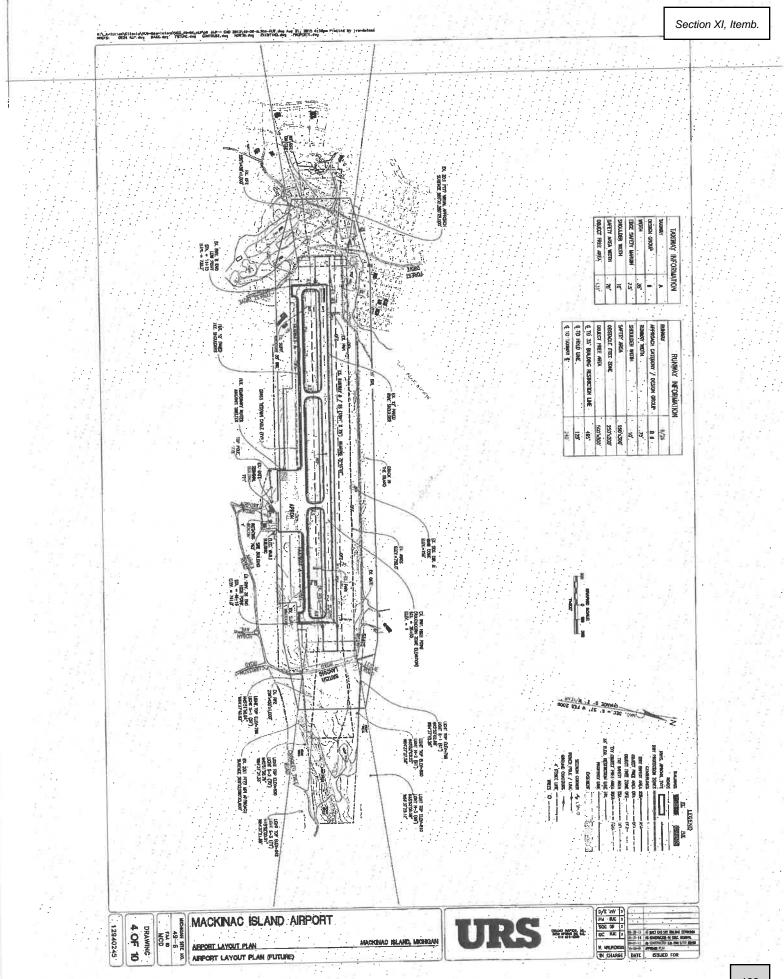
Appendix C Mackinac Island Airport Layout Plan

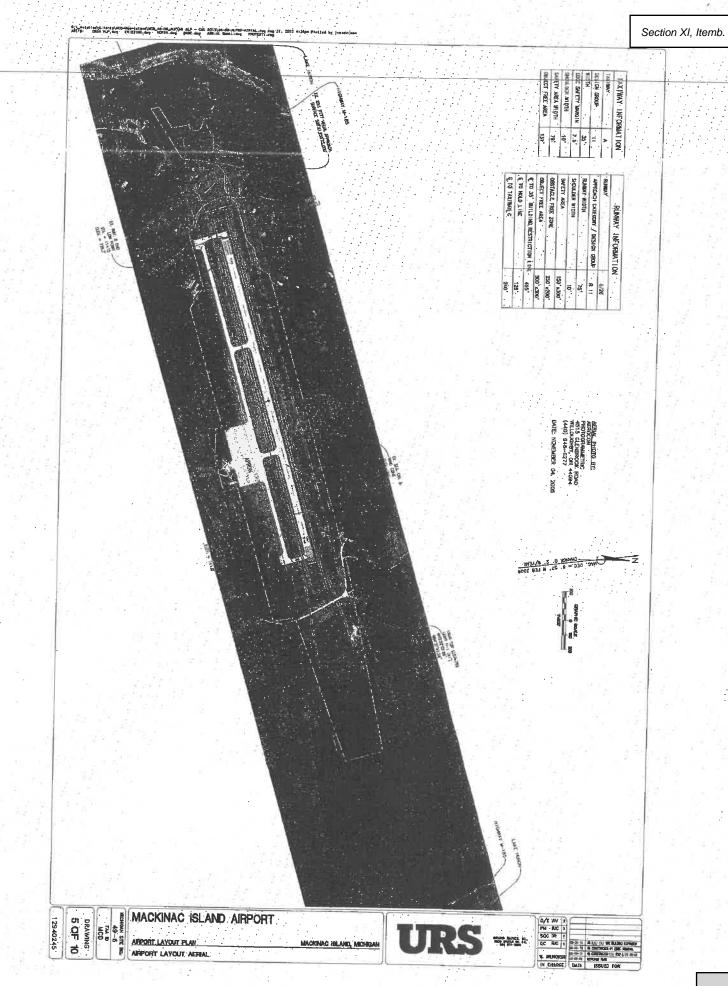


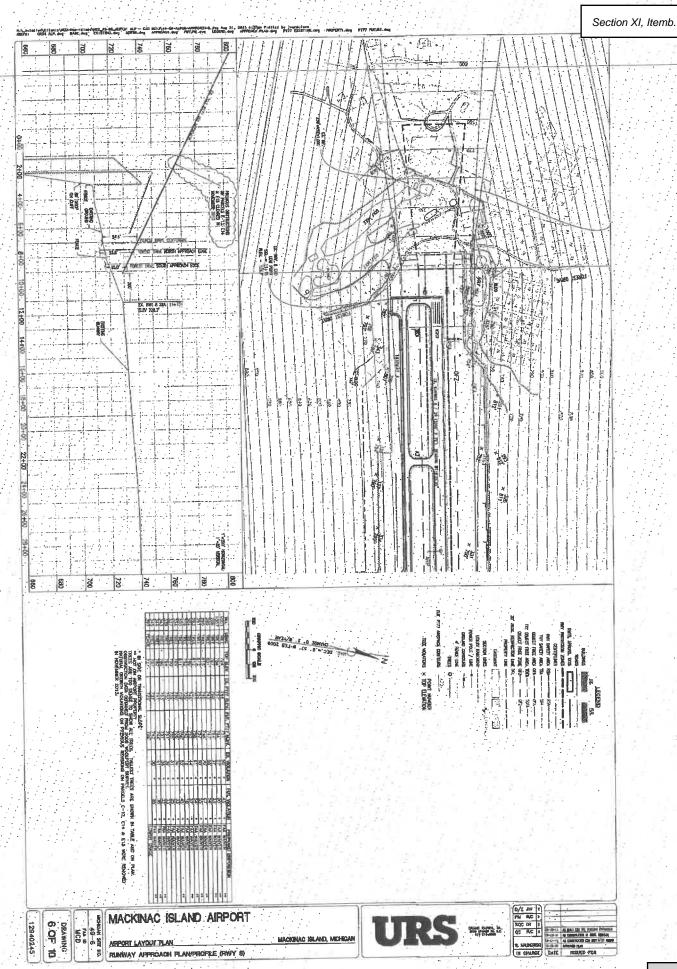
Section XI, Itemb.

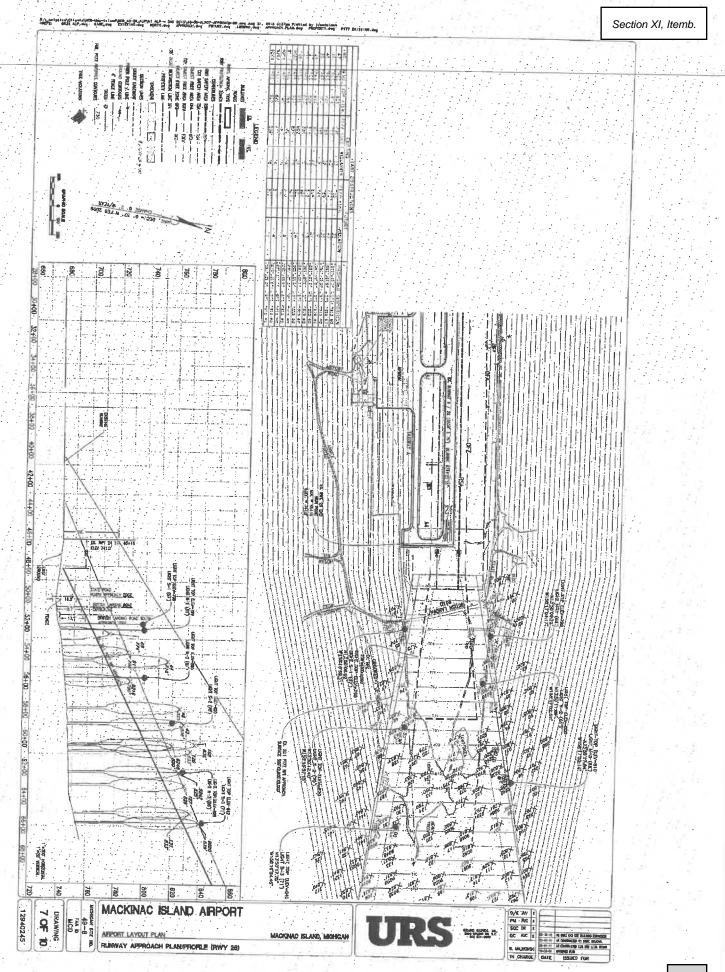


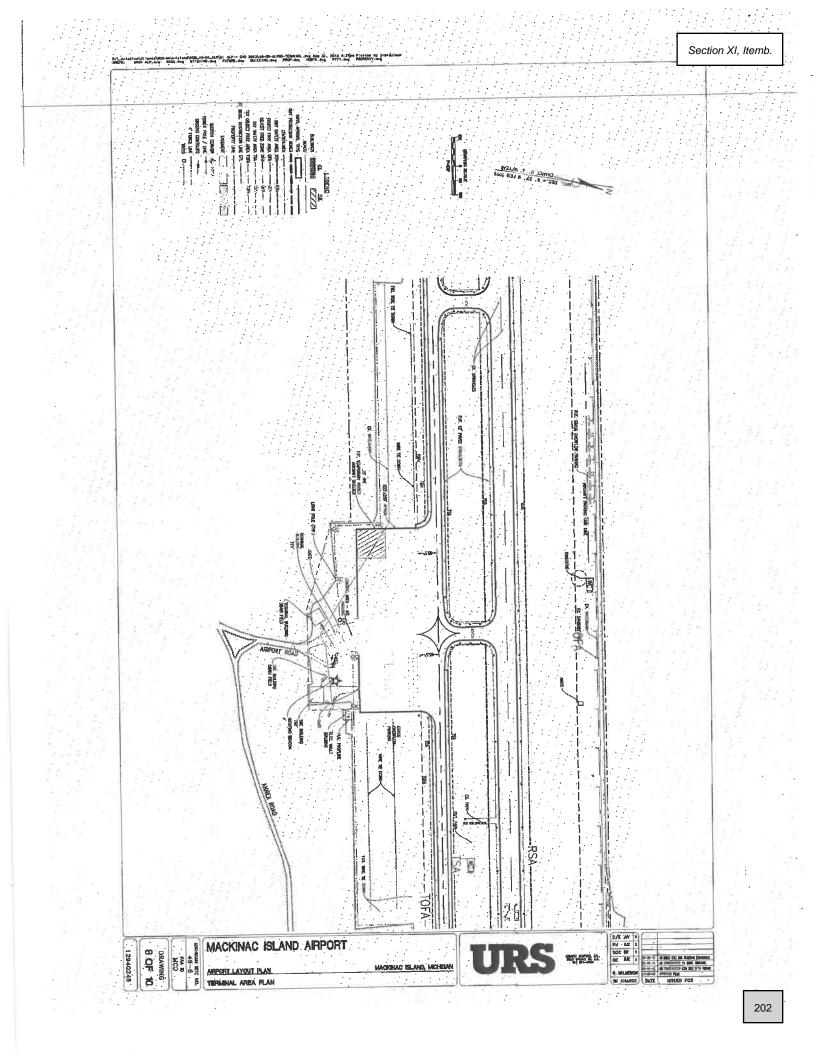


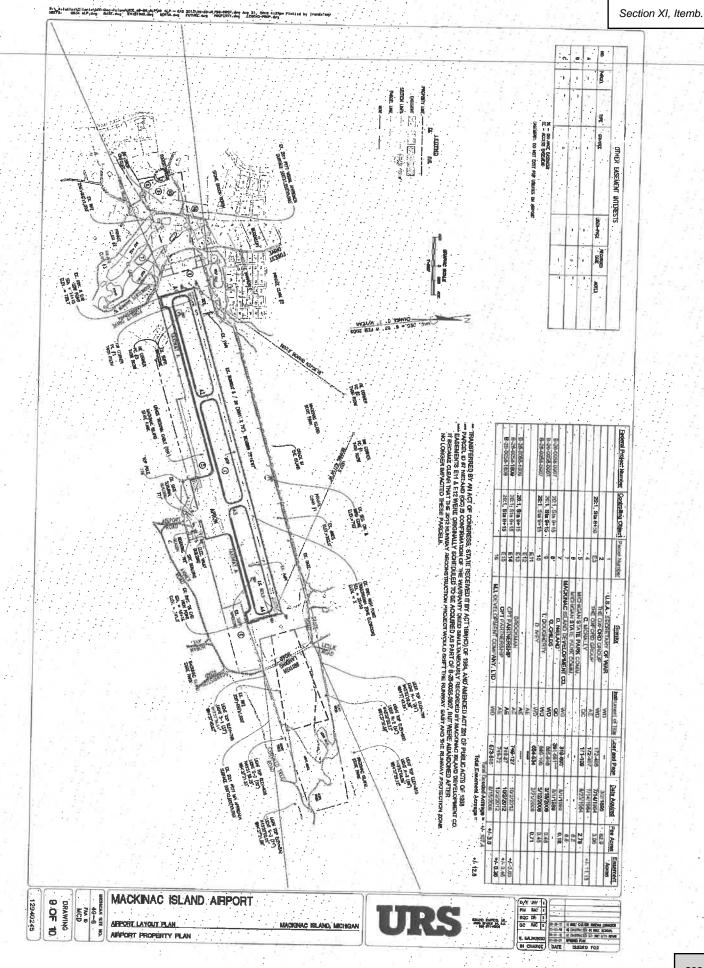













-





October 11, 2024

Mackinac Island City Council P.O. Box 455 Mackinac Island, MI 49757

RE: Lot split for 1274 Mission Street (Parcel # 051-500-008-00)

Dear Council Members:

I represent Mission Street, Mackinac Island, LLC as owner of the above referenced property. The property is also referred to as Lots 13 and 16, Assessors Plat No. 1 per the survey attached. When the owner purchased the property, Lot 13 and Lot 16 were combined for tax purposes which is why the two lots only have one tax identification number.

The City of Mackinac Island Planning Commission reviewed the owner's request to convey Lot 13 to Mission Street Cottage, LLC. The Planning Commission approved the request. We also understand this request was approved by the City Assessor.

The City's Engineer advised that the owner needs the approval of the City Council as does Mackinac County Equalization. We are asking, therefore, to place this matter on the Agenda of the next City Council meeting for its approval. Also, please refer to the attached Petition (Lot Split Form), Resolution, legal descriptions and the Survey.

We thank you for your consideration.

Very truly yours,

PLUNKETT COONEY

un Mum

James J. Murray Direct Dial: 231-348-6413

Open.30255.42118.35296809-1

ATTORNEYS & COUNSELORS AT LAW

Petition for Platted Lot Split

Lots Known As: Lots 13 and 16, Assessor's Plat No. 1, City of Mackinac Island

The undersigned petitions the Council of the City of Mackinac Island to split (reconfigure) a platted lot, pursuant to MCI, 560.263, which lot is solely owned by Mission Street Mackinac Island, LLC.

A.	The Lot owned is described as follows:
	Lots 13 and 16, Assessor's Plat No 1, City of Mackinac Island, MI.

B. A Copy of a drawing showing the lot before and after the split is attached as Exhibit "A"

C. The lot is in the following zone under the City Zoning Ordinance: MD – Market

D. What is the purpose of the request to split the lot? To move the existing structure to Lot 16 and to construct a new residence on Lot 13.

E. The undersigned represents that the land is not encumbered by any lien, mortgage or other interest, and that owner has approved this request to split in writing.

RESOLUTION

At a regular meeting of the City Council of the City of Mackinac Island, held the _____ of October, 2024, the following resolution was offered by Councilperson ______ and seconded by Councilperson______

Pursuant to the request of Mission Street, Mackinac Island, LLC, (owner) for property located on Market Street, Mackinac Island, to split off a portion of Tax Parcel # 051-500-008-00, City of Mackinac Island, Michigan.

BE IT RESOLVED, (if applicable), that pursuant to Section 263 of the Subdivision Control Act (Act 288 of 1967) as amended, (MCLA 560.263), the following parcels, Tax Parcel # 051-500-008-00 City of Mackinac Island, Mackinac County, Michigan, may be split into two parcels. Said new parcels being set forth below:

Lot Remaining with Mackinac Street, Mackinac Island, LLC

Lot 16, Assessor's Plat No 1, City of Mackinac Island, Mackinac County, Michigan. According to the recorded Plat thereof, recorded in Liber 2 of Plats, Page 41. Subject to any Easements, Restrictions or Reservations of Record.

Lot Splitting off to Mission Street Cottage, LLC

Lot 13, Assessor's Plat No 1, City of Mackinac Island, Mackinac County, Michigan. According to the recorded Plat thereof, recorded in Liber 2 of Plats, Page 41. Subject to any Easements, Restrictions or Reservations of Record.

BE IT FURTHER RESOLVED that the authorized split in said Parcel shall not be further split without permission of the City of Mackinac Island.

Those voting yes:

Those voting no: _____

The Resolution was declared: Adopted / Denied.

Danielle Leach, City Clerk

STATE OF MICHIGAN) COUNTY OF MACKINAC) ss.

I, Danielle Leach the duly qualified and acting Clerk of the City of Mackinac Island, do hereby certify that the foregoing is a true and complete copy of a resolution adopted by the City Council at a meeting held on ______, 2024, the original of which is on file in my office. Public notice of said meeting was given pursuant to and in compliance with Act No. 267, Public Acts of Michigan, 1976, as amended.

IN WITNESS WHEREOF, I have veto affixed my official signature this _____ day of_____, 2024.

Danielle Leach ,City Clerk

Lot Split Form

Submitted by: Mission Street, Mackinac Island, LLC

Date Submitted: _____

Owner Name: Mission Street, Mackinac Island, LLC

Parcel Number: 051-500-008-00

Brief Description of Proposed Split: <u>Separate out the two Lots included in this</u> parcel (i.e. Lots 13 and 16), Assessor's Plat No. 1

Parcel Numbers & New Descriptions <u>OR</u> attach documentation of correct description (RE: Survey, Real Estate Summary or Map): Separate parcel nos. for Lot 13, Assessor's Plat No. 1 and Lot 16, Assessor's Plat No. 1. Lot 13 will remain in the same ownership (Mission Street, Mackinac Island, LLC) and Lot 16 will be deeded to Mission Street Cottage, LLC.

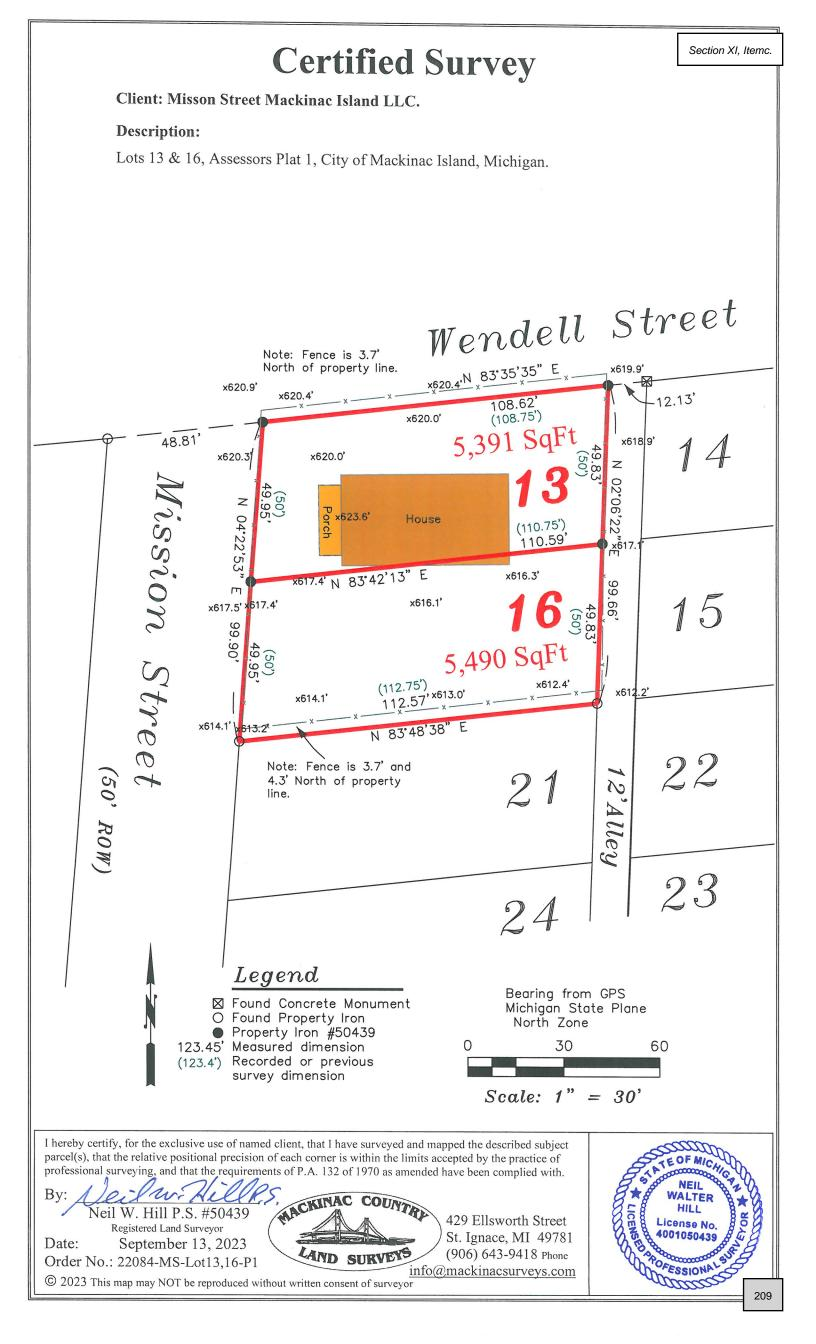
Please check all boxes that apply:

- X 🔲 Retaining Ownership
- X 🗌 Change in ownership/Waiting on deed
 - □ Five Year Property Tax Certificate (preceding the date of the form) from County Treasurer Attached. Per House Bill No. 4055 Effective 09/16/2019

The following section to be completed by the reviewer.

Date Received:	

Date Reviewed: _____



Remaining with Mackinac Street, Mackinac Island, LLC Lot 16, Assessor's Plat No 1, City of Mackinac Island, Mackinac County, Michigan. According to the recorded Plat thereof, recorded in Liber 2 of Plats, Page 41. Subject to any Easements, Restrictions or Reservations of Record.

Splitting to Mission Street Cottage, LLC

Lot 13, Assessor's Plat No 1, City of Mackinac Island, Mackinac County, Michigan. According to the recorded Plat thereof, recorded in Liber 2 of Plats, Page 41. Subject to any Easements, Restrictions or Reservations of Record. 30255.42118.35249529-1

Council date: Oct. 16, 2024
Approved OCT 07 2024
Denied By: D. Leach
CK# 5159 \$ 150.00 10.7. 2024
City of Mackinac Island Telephone: (906 847-3702 P.O. Box 455 Fax: (906)847-6430 Mackinac Island, MI 49757 Email: clerk@cityofmi.org
APPLICATION FOR BUSINESS LICENSE
Please indicate the type of business license you are applying for. Check only one: New Business (A business located within the City which was not licensed the previous year.) Renewal Business (A business licensed the previous year and identical to previously approved license.) Off-Island Business (A business operating within the City but not physically located within the City.)
Name of Business: RNC Paint System 5
Name of Owner, Agent, or Manager: Carolyn McLemore
Location of Business: Mission Church 6670 Lake Shore, Dr., Mackinac Island, MI49757
Mailing Address: 3094 Otter Dr. Telephone No: 734-645-1763
City, State, & Zip: Troy, MI 48083 Fax No.
Type of Business: Commercial Painting Email Address: Vncpaintsystems Ccomcast.net
State of Michigan Sales Tax Number / Social Security or FEIN: 4-5-5190590
Is this business a licensed trade regulated by the State of Michigan (contractor, architect, etc) Yes No (If yes, please include a copy of your state license certificate)
Horse or bicycle related businesses please include a copy of your certificate of liability insurance.
SIGNAGE: NUMBER OF SIGNS -O- List the number and describe the type and location of all signs. (Refer to the City's Sign and Outdoor Merchandise Display Ordinance for guidance.) Also, check whether each sign is new or existing.
NEW EXISTING TYPE & LOCATION
The following information is required for all businesses. If there are any changes to existing signage or new signage, please fill out a Sign Permit
Application and provide drawings, sketches, and/or photos for each sign; showing all pertinent signage details.
I affirm that the information provided in this application is true and I have the authority to provide such information.
Carolyn Mysemore 10/2/24
Applicant's Signature Date Signed 211

Section XI, Iteme.

Permit	No.	24	-21	ez

APPLICATION FOR TEMPORARY MOTOD (ONE APPLICATION FOR EACH VEHICLE AT EACH	
CONDITIONS OF ALL MOTOR VEHICLE PERMITS AI	RE SUBJECT TO CHANGE
Applicant Name: Kryk Ruttic Co	Permit Fee: #275.00
Contact Name: Mission Pourt-Posort	Date: 1014124
Address: One Lakeshore Drive	City: Nacking Skind
State: 11 Zip: 49757 Fax#:	
Phone #: 989-619-3575 Email Address: K	Retticing mismont.
	5- WEST God UL GueSt
Reason Vehicle is Needed: Rasting Project	NOOMS
Vehicle Description: CAT-TELEPRINE	TL G4, A. Model/Description
Proposed Starting & Ending Date: 111 - 1111 T	Total Days of Usage: 10
What Boat Line & Dock: AF Deck St. Januar	to Brin Drk
Proposed Travel Route: Bring Dock - Aver	WINST -> MIP
Winttimal	

The submittal of this application does not imply approval from the City of Mackinac Island. Approved permits are based on the information provided on the application. Any use or purpose which is contrary to approved uses and purposes or violation of any other local ordinances or state law constitutes a violation of permits conditions and will be punishable as a civil infraction and revocation of the permit.

Applicants Signature: Kay Rotting Date: 10/4/24

Applications will not be submitted to City Council for approval until the fee is received.

Please visit: cityofmi.org for council dates & timesMailing address: City of Mackinac Island, P. O. Box 455, Mackinac Island, MI, 49757Phone: 906-847-3702Fax: 906-847-6430Email: clerk weityofmi.org

City Use: Application Received: 10.7.24	Fee Received:	Ck #:
Date of Action on Application: 10.16.24 Approved:	Denied:	By: Council
Comments:		

(11/8/2018)

Permit No. 24-263

APPLICATION FOR TEMPORARY MOTOR VEHICLE PERMIT (ONE APPLICATION FOR EACH VEHICLE AT EACH JOB LOCATION)

CONDITIONS OF ALL MOTOR VEHICLE PERMITS ARE SUBJECT TO CHANGE
Applicant Name: Kaule, Ratticen Permit Fee: #275.00
Contact Name: Mission Pant Resort Date: 1014124
Address: One Lake Shore Drive City: Macking Island
State: 11 Zip: 49757 Fax#:
Phone #: 989-619-3975 Email Address: Krittic COCOSSIONDONT.
Work Site: Remare + Install New Shinelss- West End Licheston
Reason Vehicle is Needed: Rooting Project) Kooms
Vehicle Description: <u>CAT - Telebrinkley</u> TL643 Make Model/Description
Proposed Starting & Ending Date: ///// Total Days of Usage: 10
What Boat Line & Dock: AF Doch Stlence to Becuer Dock
Proposed Travel Route: Becker Dock -> Wendell St -> MPR
Wirelting

The submittal of this application does not imply approval from the City of Mackinac Island. Approved permits are based on the information provided on the application. Any use or purpose which is contrary to approved uses and purposes or violation of any other local ordinances or state law constitutes a violation of permits conditions and will be punishable as a civil infraction and revocation of the permit.

Applicants Signature:	Kayle Ror	there	Date	: 1014124
		X		

Applications will not be submitted to City Council for approval until the fee is received.

Please visit: cityofmi.org for council dates & timesMailing address: City of Mackinac Island, P. O. Box 455, Mackinac Island, MI, 49757Phone: 906-847-3702Fax: 906-847-6430Email: clerkingcityofmi.org

City Use: Application Received: 10.7.24	Fee Received:	Ck #:
Date of Action on Application: 10.16.24 Approved:	Denied: By	· Council
Comments:		

(11/8/2018)

Permit No. 24-264

APPLICATION FOR TEMPORARY MOTOR VEHICLE PERMIT (ONE APPLICATION FOR EACH VEHICLE AT EACH JOB LOCATION)

I vehicle + 2 tra

Section XI, Itemf.

CONDITIONS OF ALL MOTOR VEHICLE PERMITS ARE SUBJECT TO CHANGE Applicant Name: Enterprise Vending Inc. Permit Fee: # 150.00 Contact Name: Joshua P. Feldman Date: 10-4-24 Address: 600 Le Morte Street City: St-Zanace Zip: 49781 Fax#:_____ State: Michzam Phone #: 906-693-8282 Email Address: enterpisevend wincommand. com Work Site: I Lakeshere Drive Mission Point Resord. Reason Vehicle is Needed: Pull Arcase games from MP12 Vehicle Description: Cherry Silverado Model/Description Proposed Starting & Ending Date: 10/28 - 10/31/24 Total Days of Usage: 1 What Boat Line & Dock: Arnold Friend P Bearer Dack Proposed Travel Route: Bearer Dock to Promnade Deck issian Point Resort

The submittal of this application does not imply approval from the City of Mackinac Island. Approved permits are based on the information provided on the application. Any use or purpose which is contrary to approved uses and purposes or violation of any other local ordinances or state law constitutes a violation of permits conditions and will be punishable as a civil infraction and revocation of the permit.

Applicants Signature: Date: 10 - 4-24

Applications will not be submitted to City Council for approval until the fee is received.

Please visit: cityofmi.org for council dates & timesMailing address: City of Mackinac Island, P. O. Box 455, Mackinac Island, MI, 49757Phone: 906-847-3702Fax: 906-847-6430Email: clerk@cityofmi.org

City Use: Application Received: 10.7.24 Fee Received: Ck #: Date of Action on Application: 10.16.24 Approved: _____ Denied: _____ By: Council Comments:

(11/8/2018)

Permit No. 724-134

APPLICATION FOR TEMPORARY TRAILER PERMIT (ONE APPLICATION FOR EACH TRAILER AT EACH JOB LOCATION) CONDITIONS OF ALL MOTOR VEHICLE PERMITS ARE SUBJECT TO CHANGE

Applicant Name: Enterprise Vending Inc. Permit Fee: \$75.00
Contact Name: Joshua Feldman Date: 10-4-24
Address: 600 LeMotte Street City: St-Zgnace
State: Michigun Zip: 49781 Fax#:
Phone #: 906-643-8282 Email Address: enterplise ventryinc @amail.com
Work Site/Destination: I Lake Shere Drive Missien Poht Resort
Reason Trailer is Needed: To Pull Arcade games from Arcade of MPIR
Trailer Description: <u>Stratth</u> <u>32ft enclosed</u> <u>6800/65</u> Make Model/Description Weight
Proposed Starting & Ending Date: 10/28 - 10/31/24 Sotal Days of Usage:
What Boat Line & Dock: Arnold Frieght Beaver Dock
Proposed Travel Route: Brower Dock to Promenade Deck

Trailers pulled by horse and dray CANNOT EXCEED 3000 pounds

The submittal of this application does not imply approval from the City of Mackinac Island. Approved permits are based on the information provided on the application. Any use or purpose which is contrary to approved uses and purposes or violation of any other local ordinances or state law constitutes a violation of permits conditions and will be punishable as a civil infraction of the permit.

Applicants Signature:

Date: 10-4-24

Applications will not be submitted to City Council for approval until the fee is received.

Please visit: cityofmi.org for council dates & times.Mailing address: City of Mackinac Island, P. O. Box 455, Mackinac Island, MI, 49757Phone: 906-847-3702Fax: 906-847-6430Email: clerk@cityofmi.org

City Use: Application Received: 10.7.24	Fee Received:	Ck #:
Date of Action on Application: 10.16.24 Approved	: Denied:	By: Council
Comments:		

11/8/2018

Permit No. 724-135

APPLICATION FOR TEMPORARY TRAILER PERMIT (ONE APPLICATION FOR EACH TRAILER AT EACH JOB LOCATION)

Applicant Name: Enterprise Vendurg Znc. P	ermit Fee: # 75.00
Contact Name: Josh Feileman I	Date: <u>10 - 4 - 24</u>
Address: 600 Le Motte Street City: St.	Zgnace
State: Michigun Zip: 49781 Fax#:	0
Phone #: 906-643-8282 Email Address: enferpise	volugine comella
Work Site/Destination: I Lakeshare Drive Missim Por	A Resort
Reason Trailer is Needed: To Pull Arcude games from 1	
Trailer Description: <u>Stratth</u> <u>Musture 16F1 endere</u> Make Model Description	ed <u>5000165</u> Weight
Proposed Starting & Ending Date: 10-23 -10-31-24 stal Days	of Usage:
What Boat Line & Dock: Arnold Frieght Beaver Dock	
Proposed Travel Route: Beaver Dock to Promenade	Deok MPR

Trailers pulled by horse and dray CANNOT EXCEED 3000 pounds

The submittal of this application does not imply approval from the City of Mackinac Island. Approved permits are based on the information provided on the application. Any use or purpose which is contrary to approved uses and purposes or violation of any other local ordinances or state law constitutes a violation of permits conditions and will be punishable as a civil infraction and revocation of the permit.

Date: 10-4-24 Applicants Signature

Applications will not be submitted to City Council for approval until the fee is received.

Please visit: cityofmi.org for council dates & times.Mailing address: City of Mackinac Island, P. O. Box 455, Mackinac Island, MI, 49757Phone: 906-847-3702Fax: 906-847-6430Email: clerk@cityofmi.org

11/8/2018

City Clerk

From:	Josh Feldman <enterprisevendinginc@gmail.com></enterprisevendinginc@gmail.com>
Sent:	Tuesday, October 15, 2024 10:42 AM
То:	City Clerk
Subject:	Service company

Hey Danielle

In the event that Arnold Freight is unable to bring our truck and trailers to the Beaver Dock we will need the Service Company to bring our trailers to Mission Point. I just spoke with Ray at the Service Company and he informed me that he would not be able to transport our games by drey, as it is too much of a risk. He instead advised that he could pull our trailers down to Mission Point where we can load them as that option would be much safer for the horses and drivers. Please let me know if this works for you.

Thanks,

APPLICATION FOR TEMPORARY MOTOR VEHICLE PERMIT (ONE APPLICATION FOR EACH VEHICLE AT EACH JOB LOCATION)			
CONDITIONS OF ALL MOTOR VEHICLE PERMITS ARE SUBJECT TO CHANGE			
Applicant Name: ROBENKENDORF Permit Fee:			
Contact Name: Date: $\frac{1 \circ / \epsilon / 2 4}{2 4}$			
Address: 26 North CARE CIRCLE City: CALM COAST			
State: <u>Fc</u> Zip: <u>32137</u> Fax#:			
Phone #: 321 537 1602 Email Address: GUMARC CAOL. COM			
Work Site: 4070 PINE LOUE (N STONEBROOK NORTH			
Reason Vehicle is Needed: MOUING INTO HOUSE			
Vehicle Description: <u>Make</u> Van / <u>truck</u> Make Model/Description			
Proposed Starting & Ending Date: Novist Total Days of Usage: 1-3 charps			
What Boat Line & Dock: ARNOLD FREIGHT			
Proposed Travel Route: State Dock to Stonebrook			

The submittal of this application does not imply approval from the City of Mackinac Island. Approved permits are based on the information provided on the application. Any use or purpose which is contrary to approved uses and purposes or violation of any other local ordinances or state law constitutes a violation of permits conditions and will be punishable as a civil infraction and revocation of the permit.

Applicants Signature:

Date: 10/6/24

Ivehick + 1 tr

Section XI, Itemg.

Applications will not be submitted to City Council for approval until the fee is received.

Please visit: cityofmi.org for council dates & timesMailing address: City of Mackinac Island, P. O. Box 455, Mackinac Island, MI, 49757Phone: 906-847-3702Fax: 906-847-6430Email: clerk@cityofmi.org

City Use: Application Received: 10.7.24	Fee Received:	Ck #:
Date of Action on Application: <u>10.16.24</u> Approved:	Denied:	By: Council
Comments:		

APPLICATION FOR TEMPORARY TRAILER PERMIT (ONE APPLICATION FOR EACH TRAILER AT EACH JOB LOCATION)
CONDITIONS OF ALL MOTOR VEHICLE PERMITS ARE SUBJECT TO CHANGE
Applicant Name: ROBERT BENKENDORF Permit Fee: #15.00
Contact Name: Date:
Address: 26 Nort PARK CIRCLE City: PALA COAST
State: Zip: Fax#:
Phone #: 321 537 1602 Email Address: GEMAPC CAOL, Com
Phone #: 321 537 1602 Email Address: GEMARC CAOL, Com Work Site/Destination: 4070 PINE Cove (N STONEBAOOK NORTH
Reason Trailer is Needed: MOUNG INTO HOUSE
Trailer Description: U-4+2 4×7 UTILITY 690 Make Model/Description Weight
Proposed Starting & Ending Date: 10/27 - 10/31 Total Days of Usage:
What Boat Line & Dock: Annow FREIGHT
Proposed Travel Route: per Service Company
Trailers pulled by horse and dray CANNOT EXCEED 3000 pounds

The submittal of this application does not imply approval from the City of Mackinac Island. Approved permits are based on the information provided on the application. Any use or purpose which is contrary to approved uses and purposes or violation of any other local ordinances or state law constitutes a violation of permits conditions and will be punishable as a civil infraction and revocation of the permit.

Applicants Signature:

Applications will not be submitted to City Council for approval until the fee is received.

Please visit: cityofmi.org for council dates & times.Mailing address: City of Mackinac Island, P. O. Box 455, Mackinac Island, MI, 49757Phone: 906-847-3702Fax: 906-847-6430Email: clerk@cityofmi.org

City Use: Application Received: 10.7.24 Fee Received: #15.60 Ck #: Rec# 9269
Date of Action on Application: 10.16.24 Approved: Denied: By: <u>Councip</u>
Comments:

pulled by day

11/8/2018

Date: 10/6/24

APPLICATION FOR TEMPORARY MOTOR VEHICLE PERMIT (ONE APPLICATION FOR EACH VEHICLE AT EACH JOB LOCATION)

Vehicle + 1 traile

Section XI, Itemh.

CONDITIONS OF ALL MOTOR VEHICLE PERMITS ARE SUBJECT TO CHANGE

Applicant Name: Belonga Plumbing & Heating		Permit Fee: Waived-Fw		
Contact Name: Steven Paqui	n		Date: 10-8-2024	
Address: 115 Elliott St.			City: St. Ignace	
State: MI	Zip:49781	Fax#:	906-643-9151	
Phone #: 906-643-9595		Email Address:	spaquinbph18@gmail	
Work Site: Forest Way Duples	(
Reason Vehicle is Needed:	Move trailer to	Forest Way Duple	ex	
Vehicle Description: Chevorlet			2500HD / Grey	
Make			Model/Description	
Proposed Starting & Ending Date: October 22 or 23		Total Days of Usage: 1		
What Boat Line & Dock: Arr	hold Freight / B	ritish Landing		
Proposed Travel Route: Britis	h Landing to F	orest Drive Way		

The submittal of this application does not imply approval from the City of Mackinac Island. Approved permits are based on the information provided on the application. Any use or purpose which is contrary to approved uses and purposes or violation of any other local ordinances or state law constitutes a violation of permits conditions and will be punishable as a civil infraction and revocation of the permit.

Applicants Signature:	Alta Tey	Date: 10/>/J4

Applications will not be submitted to City Council for approval until the fee is received.

Please visit: cityofmi.org for council dates & timesMailing address: City of Mackinac Island, P. O. Box 455, Mackinac Island, MI, 49757Phone: 906-847-3702Fax: 906-847-6430Email: clerk@cityofmi.org

City Use: Application Received: 10.8.2024	Fee Received:	Waived	Ck#: FWT
Date of Action on Application: <u>10.14.24</u> Approved:	Denied:	Ву:О	
Comments:			

CONDITIONS OF ALL MOTOR VEHICLE PERMITS ARE SUBJECT TO CHANGE

Applicant Name:	Belonga Plumbing & Heat	ting	Permit Fee: Waived-Fw
Contact Name: Ste	even Paquin		Date: 10-7-2024
Address: 115 Elliot	: St. / P.O. Box 95	City: St. Igr	
State: MI	Zip: <u>49781</u>	Fax#: 906-643-9151	
Phone #: 906-643-9	595	Email Address: spaquinbph@	2gmail.com
Work Site/Destina	tion: Forest Way Duplex	(
Reason Trailer is N	Needed: Store material	and tools	
Trailer Description		Grey Tandem axle	2665
	Make	Model/Description	Weight
Proposed Starting	& Ending Date: October	r 22 or 23 Total Day	vs of Usage: 1
What Boat Line &	Dock: Arnold Freight / Br		
Proposed Travel Re	oute: British Landing to Fo	orest Drive Way	

Trailers pulled by horse and dray CANNOT EXCEED 3000 pounds

The submittal of this application does not imply approval from the City of Mackinac Island. Approved permits are based on the information provided on the application. Any use or purpose which is contrary to approved uses and purposes or violation of any other local ordinances or state law constitutes a violation of permits conditions and will be punishable as a civil infraction and revocation of the permit.

Applicants Signature:

Date: 10/2/24

Applications will not be submitted to City Council for approval until the fee is received.

Please visit: cityofmi.org for council dates & times.Mailing address: City of Mackinac Island, P. O. Box 455, Mackinac Island, MI, 49757Phone: 906-847-3702Fax: 906-847-6430Email: clerk@cityofmi.org

City Use: Application Received: 10.8.24 Fee Received: Waived Ck #: FWT	
Date of Action on Application: 10.14.24 Approved: Denied: By: Council	
Comments:	

Telephone: (906 847-3702 Fax: (906)847-6430 Email: <u>clerk@cityofmi.org</u>

APPLICATION FOR BUSINESS LICENSE			
Please indicate the type of business license you are applying for. Check only one: New Business (A business located within the City which was not licensed the previous year.) Renewal Business (A business licensed the previous year and identical to previously approved license.) Off-Island Business (A business operating within the City but not physically located within the City.)			
Name of Business: Northern Bear Inc. dba. Stanley Steemer Northurn Michigan Name of Owner, Agent, or Manager: Tesse Niedzwiecki Location of Business: Trc-Verse City, MI Mailing Address: BB Hughe CAr Telephone No: 231-946-5900 City, State, & Zip: TrAVerse City MI 49696 Fax No. 231-943-2330 Type of Business: Carped r Air Auch Cleaning Email Address: Jesse niedzwichic State of Michigan Sales Tax Number / Social Security or FEIN: 38-3229659 Is this business a licensed trade regulated by the State of Michigan (contractor, architect, etc) Yes No (If yes, please include a copy of your state license certificate of liability insurance.			
SIGNAGE: NUMBER OF SIGNS List the number and describe the type and location of all signs. (Refer to the City's Sign and Outdoor Merchandise Display Ordinance for guidance.) Also, check whether each sign is new or existing.			
NEW EXISTING TYPE & LOCATION			
The following information is required for all businesses. If there are any changes to existing signage or new signage, please fill out a Sign Permit Application and provide drawings, sketches, and/or photos for each sign; showing all pertinent signage details.			
The following information is required for all businesses. If there are any changes to existing signage or new signage, please fill out a Sign Permit Application and provide drawings, sketches, and/or photos for each sign; showing all pertinent signage details. I affirm that the information provided in this application is true and I have the authority to provide such information.			

Permit No. 24 - 26le

# 125.00 per loc	ation
# 125.00 per loc 125×3 = #375	Section XI, Itemj.

APPLICATION FOR TEMPORARY MOTOR VEHICLE PERMIT (ONE APPLICATION FOR EACH VEHICLE AT EACH JOB LOCATION)

CONDITIONS OF ALL MOTOR VEHICLE PERMITS	ARE SUBJECT TO CHANGE
Applicant Name: Northern Bear Inc dan Stinley Steener M	Michigm Permit Fee: #375.00
C I IN TOGO VII I I I	Date: <u>10-11-24</u>
Address: <u>SS Hughes</u> Drive	City: Traverie City
State: Zip: Zip: Fax#:	
Phone #: <u>231-976-57900</u> Email Address:	Jesse nielzwiech esterner.com
Work Site: 1366 Church St. 1300 Mitin St.	
Reason Vehicle is Needed: Contrains truck mount	
Vehicle Description: Ford Make	
Proposed Starting & Ending Date: Nov 11, 24 - Nov 16 24	Total Days of Usage:
What Boat Line & Dock: Arnold Freight	
Proposed Travel Route: From MACKINAN City	

The submittal of this application does not imply approval from the City of Mackinac Island. Approved permits are based on the information provided on the application. Any use or purpose which is contrary to approved uses and purposes or violation of any other local ordinances or state law constitutes a violation of permits conditions and will be punishable as a civil infraction and revocation of the permit.

Date: <u>10-11 -24</u> Applicants Signature:

Applications will not be submitted to City Council for approval until the fee is received.

Please visit: cityofmi.org for council dates & times Mailing address: City of Mackinac Island, P. O. Box 455, Mackinac Island, MI, 49757 **Phone:** 906-847-3702 Fax: 906-847-6430 Email: clerk@cityofmi.org

City Use: Application Received: 10.8.24	Fee Received:	#375,00	Ck #: 6437
Date of Action on Application: <u>10.16.24</u> Approved:	Denied:	Ву:Со	nincio
Comments:			

Permit No. 724-137

APPLICATION FOR TEMPORARY TRAILER PERMIT (ONE APPLICATION FOR EACH TRAILER AT EACH JOB LOCATION) CONDITIONS OF ALL MOTOR VEHICLE PERMITS ARE SUBJECT TO CHANGE

Applicant Name: Bob HofFMAN	Permit Fee: # 15.00
Contact Name: BOB HOFFMAN	Date: 10-9-24
Address: 1255 5. Hospital RD	City: WATERFORD
State: MI. Zip: 48377	Fax#:/A
Phone #: 248 343-4554 Emai	Address: hoFFM 2521 @ comeAst, NET
Work Site/Destination: HOFFMAN HAUS @ 9	StanECLIFFE 8704 STONE CLIFFE DR.
Reason Trailer is Needed: HAWLING QUAR	TZ COUNTER TOPS
Trailer Description: Continental CARGO	7×14 ENCLOSED 1505 #
Make	Model/Description Weight
Proposed Starting & Ending Date: 14425 10-1	$7-24 \qquad \text{Total Days of Usage:} \qquad 4$
What Boat Line & Dock: ARNOLD FREIG	HT Dock
Proposed Travel Route:	

Trailers pulled by horse and dray CANNOT EXCEED 3000 pounds

The submittal of this application does not imply approval from the City of Mackinac Island. Approved permits are based on the information provided on the application. Any use or purpose which is contrary to approved uses and purposes or violation of any other local ordinances or state law constitutes a violation of permits conditions and will be punishable as a civil infraction and revocation of the permit.

Applicants Signature:

Date: 10-9-24

Applications will not be submitted to City Council for approval until the fee is received.

Please visit: cityofmi.org for council dates & times.Mailing address: City of Mackinac Island, P. O. Box 455, Mackinac Island, MI, 49757Phone: 906-847-3702Fax: 906-847-6430Email: clerk@cityofmi.org

City Use: Application Received: 10.11.2024 Fee Received: Ck #:	
Date of Action on Application: 10.16.24 Approved: Denied: By: <u>Council</u>	
Comments:	

CONDITIONS OF ALL MOTOR VEHICLE PERMITS ARE SUBJECT TO CHANGE

Applicant Name: BELONGA EXCAVATING		Permit Fee:
Contact Name: CHAD BELONGA		Date: 10/9/2024
Address: 903 CHURCH STRE	ET	City: ST. IGNACE
State: MI	Zip: 49781	Fax#:
Phone #: 906-643-7660	Emai	Address: belongaexcavating@outlook.com
Work Site: 7707 MAHONEY	- ISLAND HOUSE	
Reason Vehicle is Needed: _	REPAIR SEWER -	EMERGENCY
Vehicle Description:		MINI EXCAVATOR Model/Description
Proposed Starting & Ending Date: 10/10/2024		Total Days of Usage: 1 DAY
What Boat Line & Dock: AF	RNOLD FREIGHT	
Proposed Travel Route:	OM COAL DOCK TO	SITE

The submittal of this application does not imply approval from the City of Mackinac Island. Approved permits are based on the information provided on the application. Any use or purpose which is contrary to approved uses and purposes or violation of any other local ordinances or state law constitutes a violation of permits conditions and will be punishable as a civil infraction and revocation of the permit.

Applicants Signature: TRochusto

Date: 10/9/2024

Applications will not be submitted to City Council for approval until the fee is received.

Please visit: cityofmi.org for council dates & timesMailing address: City of Mackinac Island, P. O. Box 455, Mackinac Island, MI, 49757Phone: 906-847-3702Fax: 906-847-6430Email: clerk@cityofmi.org

City Use: Application Received: 10/08/2034	Fee Received:	Ck #:
Date of Action on Application: 10.16.24 Approve	ed: Denied:	By: M. Doud
Comments: preapproved by M.	Drud	

Section XI, Iteml.

City Clerk

From:	Belonga Excavating <belongaexcavating@outlook.com></belongaexcavating@outlook.com>
Sent:	Wednesday, October 9, 2024 4:00 PM
То:	City Clerk
Subject:	RE: Emergency Permit

I'm unsure, but I will tell him to do that.

From: City Clerk <clerk@cityofmi.org> Sent: Wednesday, October 9, 2024 3:51 PM To: Belonga Excavating <belongaexcavating@outlook.com>; City Clerk <clerk@cityofmi.org> Subject: Re: Emergency Permit

Hi Tanya,

Thanks for the info. I've sent it out to council for their information as well.

Do you know if Larry or Chad have talked to anyone from Gough's?

Get Outlook for iOS

From: Belonga Excavating <<u>belongaexcavating@outlook.com</u>> Sent: Wednesday, October 9, 2024 3:34:38 PM To: City Clerk <<u>clerk@cityofmi.org</u>> Subject: Emergency Permit

Hey There,

Larry spoke with Margaret about an emergency sewer repair for the Island House on Mahoney Ave. We will be escorted by the police from the coal dock to the site tomorrow morning.

Let me know if you have any questions.

Thanks,

Tanya Johnston



903 Church Street St. Ignace, MI 49781 906-643-7660

CITY OF MACKINAC ISLAND APPLICATION FOR PERMIT FOR TEMPORARY STREET/SIDEWALK OBSTRUCTION

APPLICANT NAME: RNC Paint Systems ADDRESS: 3094 Ottes Dr., Troy, MI 48083 PHONE NO: 734-645-1763 FAX NO: SPECIFIC LOCATION OF THE PROPOSED OBSTRUCTION: Mission Church 6670 Lake Shore Dr., Mackinac Island, MI 49757 DESCRIBE THE PROPOSED OBSTRUCTION: Use of an 80' boom lift on the Front (south) elevation may require partial parking on the sidewalk or street. DESCRIBE YOUR REASON FOR REQUESTING THE OBSTRUCTION: Exterior Painting of the high portion bell tower on the South elevation of church PROVIDE THE TIMES/DATES/DURATION OF THE PROPOSED OBSTRUCTION: November 4, 2024 through November 11, 2024

The city reserves the right to terminate or revoke this permit at any time, and for any reason. This permit is personal in nature and shall not be assigned by the Permittee to anyone else. The Permittee hereby agrees to pay the city for any and all damage that may be caused to city property by Permittee's temporary obstruction of the street/sidewalk. The Permittee hereby agrees to indemnify and hold harmless the City of Mackinac Island for any and all injuries, losses and/or damages arising out of the Permittee's temporary obstruction of the street/sidewalk allowed by this permit, including actual attorney fees and costs incurred by the city.

10/9/24

Applicant's Signature

Fee Received: 10/9/24 Ck#/Cash: #25.00ck#5	172 Date Permit Issued:
Approved: Denied: Clerk or Mayor Signati	ure:
Conditions of Permit Approval:	(Upon approval of the City Council)

Permit No.	24	-24	8
------------	----	-----	---

CONDITIONS OF ALL MOTOR VEHICLE PERMITS ARE SUBJECT TO CHANGE

Applicant Name: RNC Paint Systems	Permit Fee: \$ 2.75.00
Contact Name: René Cardenas	Date: 10/9/24
Address: <u>3094</u> Otter Dr. City:	Troy
State: Michigan Zip: 48083 Fax#:	/
Phone #: 734-645-1763 Email Address: Incpa	intsystems Ccomcast. net
Phone #: 734-645-1763 Email Address: rncpa, Work Site: 6670 Lake Shore Dr., Mackinac Island,	MI 49757
Reason Vehicle is Needed: Mission Church painting o	Fexterior high portions
Reason Vehicle is Needed: Mission Church painting o Vehicle Description: JLG	so HA
Make Mo	odel/Description
Proposed Starting & Ending Date: $N_{0v} 4 - 11, 2024$ Total	Days of Usage: <u>8</u>
What Boat Line & Dock: Arnold's Freight / Coal Doc	k
Proposed Travel Route: Lake Shore Dr. to Mission Cl	hurch

The submittal of this application does not imply approval from the City of Mackinac Island. Approved permits are based on the information provided on the application. Any use or purpose which is contrary to approved uses and purposes or violation of any other local ordinances or state law constitutes a violation of permits conditions and will be punishable as a civil infraction and revocation of the permit.

L' Curloup

Applicants Signature:

_____ Date: <u>10/9/24</u>

Applications will not be submitted to City Council for approval until the fee is received.

Please visit: cityofmi.org for council dates & timesMailing address: City of Mackinac Island, P. O. Box 455, Mackinac Island, MI, 49757Phone: 906-847-3702Fax: 906-847-6430Email: clerk@cityofmi.org

City Use: Application Received: 10/8/2024 Fee Received:	Ck #:
Date of Action on Application: <u>16 · 16 · 24</u> Approved: Denied: H	By: Council
Comments:	
* will park on the Church lawn overnig - See attached email	lit (11/8/2018)

City Clerk

From:	RNC Paint Systems <rncpaintsystems@comcast.net></rncpaintsystems@comcast.net>
Sent:	Wednesday, October 9, 2024 3:59 PM
То:	City Clerk
Subject:	Re: 2 Permit Applications

Hello City Clerk,

I would prefer not to leave it on the street overnight. It most definitely fits on either the left side or right side of the church's front lawns. It would be parked on the lawn in its stowed position overnight. We would bring plenty of orange pylons to put around it during the day if it happens to be partially parked over the sidewalk or on the street to direct foot, bicycle, horse carriage traffic around it. If there is any other preferred method, please let us know and we will be more than happy to oblige.

Rene Cardenas RNC Paint Systems 3094 Otter Dr. Troy, MI 48083 734-645-1763

On 10/09/2024 3:49 PM EDT City Clerk <clerk@cityofmi.org> wrote:

Hello Rene,

Thank you for sending these over, I will get them added to our October 16th agenda. Is your plan to leave the lift on the street each night?

Get Outlook for iOS

From: RNC Paint Systems <rncpaintsystems@comcast.net> Sent: Wednesday, October 9, 2024 3:18:26 PM To: clerk@cityofmi.org <clerk@cityofmi.org> Subject: 2 Permit Applications

Hello City Clerk,

Attached are two Permit Applications. We are painting the exterior of Mission Church and these permits are just so that we can reach the high portions of the South facing elevation and the bell tower. 1 permit is for the use of an 80' boom lift to get to the high portions and the other permit for the boom lift being potentially parked on the sidewalk or on the street in front of Mission Church. The proposed dates are between November 4 and November 11, 2024. We may be done quicker than the proposed dates so we can remove the boom lift off the island. We are overnighting the Permits along with the Permit Fees to your address. Please let me know if I am missing anything.

Rene Cardenas RNC Paint Systems 3094 Otter Dr.

APPLICATION FOR TEMPORARY TRAILER PERMIT

(ONE APPLICATION FOR EACH TRAILER AT EACH JOB LOCATION)

CONDITIONS OF ALL MOTOR VEHICLE PERMITS ARE SUBJECT TO CHANGE

Applicant Name: Fabcon Precast Permit Fee: Waived - Dr	Pre
Contact Name: Ray Simmons Date: 10/10/2024	
Address: 3373 Busch Dr City: Grandville	
State: MI Zip: 49428 Fax#:	
Phone #: 616-490-4568 Email Address: Ray.Simmons@Fabconprecast.com	
Work Site/Destination: Mackinac Island WWTP	
Reason Trailer is Needed: Product transportation	
Trailer Description:FontaineFlatbed / F11016,340 Lbs.MakeModel/DescriptionWeight	
Proposed Starting & Ending Date: 10/21/2024 Total Days of Usage: 1	
What Boat Line & Dock: Arnold Freight to British Landing	
State Rd. to British Landing Rd. to Annex Rd. to Stonecliff Rd. to WWTP Trailers pulled by horse and dray CANNOT EXCEED 3000 pounds The submittal of this application does not imply approval from the City of Mackinac Island. Approved permits are based on the information provided on the application. Any use or purpose which is contrary to approved uses and purposes or violation of any other local ordinances or state law constitutes a violation of permits conditions and will be punishable as a civil infraction and revocation of the permit.	
Applicants Signature: Date:	
Applications will not be submitted to City Council for approval until the fee is received.	
Please visit: cityofmi.org for council dates & times.Mailing address: City of Mackinac Island, P. O. Box 455, Mackinac Island, MI, 49757Phone: 906-847-3702Fax: 906-847-6430Email: clerk@cityofmi.org	
City Use: Application Received: 10.11.24 Fee Received: Waived Ck #: Dfw Date of Action on Application: 10.16.24 Denied:By:By:	

11/8/2018

Section XI, Itemo.

7 trailers

APPLICATION FOR TEMPORARY TRAILER PERMIT (ONE APPLICATION FOR EACH TRAILER AT EACH JOB LOCATION)

CONDITIONS OF ALL MOTOR VEHICLE PERMITS ARE SUBJECT TO CHANGE

Applicant Name:Fabcon Precast	Permit Fee: Waived-DPw
Contact Name: Ray Simmons	Date: 10/10/2024
Address: 3373 Busch Dr.	City: Grandville
State: Zip:49428 Fax#:	
Phone #: 616-490-4568 Email Address:	Ray.Simmons@Fabconprecast.com
Work Site/Destination: Mackinac Island WWTP	
Reason Trailer is Needed: Product transportation	
Trailer Description: Fontaine Flatbe Make Model/I	
Proposed Starting & Ending Date: 10/21/2024	
What Boat Line & Dock: Arnold Freight to British Landi	ng
Proposed Travel Route: <u>British Landing Dock to Lake Shorn</u> State Rd. to British Landing Rd. to Annex Rd. to Stonec Trailers pulled by horse and dray CANNO The submittal of this application does not imply approval from the are based on the information provided on the application. Any use uses and purposes or violation of any other local ordinances or state conditions and will be punishable as a civil infraction and revocation	liff Rd. to WWTP T EXCEED 3000 pounds City of Mackinac Island. Approved permits or purpose which is contrary to approved a law constitutes a violation of permits
Applicants Signature:	Date:
Applications will not be submitted to City Council forPlease visit: cityofmi.org for council dates & times.Mailing address: City of Mackinac Island, P. O. Box 45:Phone: 906-847-3702Fax: 906-847-6430	r approval until the fee is received.
City Use: Application Received: $10 \cdot 11 \cdot 24$ Fee Received: Date of Action on Application: $10 \cdot 16 \cdot 24$ Approved: D Comments:	

Permit No. <u>724-140</u>

APPLICATION FOR TEMPORARY TRAILER PERMIT

(ONE APPLICATION FOR EACH TRAILER AT EACH JOB LOCATION)

CONDITIONS OF ALL MOTOR VEHICLE PERMITS ARE SUBJECT TO CHANGE

Applicant Name: Fabcon Precast Permit Fee: Waived-DPW
Contact Name: Ray Simmons Date: 10/10/2024
Address: 3373 Busch Dr. City: Grandville
State: MI Zip: 49428 Fax#:
Phone #: 616-490-4568 Email Address: Ray.Simmons@Fabconprecast.com
Work Site/Destination: Mackinac Island WWTP
Reason Trailer is Needed: Product transportation
Trailer Description: Fontaine Flatbed / F97 15,000 Lbs. Make Model/Description Weight
Proposed Starting & Ending Date: 10/21/2024 Total Days of Usage: 1
What Boat Line & Dock: Arnold Freight to British Landing
State Rd. to British Landing Rd. to Annex Rd. to Stonecliff Rd. to WWTP Trailers pulled by horse and dray CANNOT EXCEED 3000 pounds The submittal of this application does not imply approval from the City of Mackinac Island. Approved permits are based on the information provided on the application. Any use or purpose which is contrary to approved uses and purposes or violation of any other local ordinances or state law constitutes a violation of permits conditions and will be punishable as a civil infraction and revocation of the permit.
Applicants Signature: Date:
Applications will not be submitted to City Council for approval until the fee is received.
Please visit: cityofmi.org for council dates & times.Mailing address: City of Mackinac Island, P. O. Box 455, Mackinac Island, MI, 49757Phone: 906-847-3702Fax: 906-847-6430Email: clerk@cityofmi.org
City Use: Application Received: 10.11.24 Fee Received: Waived Ck #: DPW Date of Action on Application: 10.16.34 Denied: By: Council Comments:

Permit No. 124-141

CONDITIONS OF ALL MOTOR VEHICLE PERMITS ARE SUBJECT TO CHANGE

Applicant Name: Fabcon Precast Permit Fee: Muived-DPu
Contact Name: Ray Simmons Date: 10/10/2024
Address: 3373 Busch Dr. City: Grandville
State: MI Zip: 49428 Fax#:
Phone #: 616-490-4568 Email Address: Ray.Simmons@Fabconprecast.com
Work Site/Destination: Mackinac Island WWTP
Reason Trailer is Needed: Product transportation
Trailer Description:ReitnouerFlatbed / F879,000 Lbs.MakeModel/DescriptionWeight
Proposed Starting & Ending Date: 10/21/2024 Total Days of Usage: 1
What Boat Line & Dock: Arnold Freight to British Landing
State Rd. to British Landing Rd. to Annex Rd. to Stonecliff Rd. to WWTP Trailers pulled by horse and dray CANNOT EXCEED 3000 pounds The submittal of this application does not imply approval from the City of Mackinac Island. Approved permits are based on the information provided on the application. Any use or purpose which is contrary to approved uses and purposes or violation of any other local ordinances or state law constitutes a violation of permits conditions and will be punishable as a civil infraction and revocation of the permit.
Applicants Signature: Date:
Applications will not be submitted to City Council for approval until the fee is received.
Please visit: cityofmi.org for council dates & times.Mailing address: City of Mackinac Island, P. O. Box 455, Mackinac Island, MI, 49757Phone: 906-847-3702Fax: 906-847-6430Email: clerk@cityofmi.org
City Use: Application Received: 10.11.24 Fee Received: Waived Ck#: DPw Date of Action on Application: 10.16.24 Approved: Denied: By: Council Comments:

APPLICATION FOR TEMPORARY TRAILER PERMIT (ONE APPLICATION FOR EACH TRAILER AT EACH JOB LOCATION)

CONDITIONS OF ALL MOTOR VEHICLE PERMITS ARE SUBJECT TO CHANGE

Applicant Name: Fabcon Precast	Permit Fee: Waived - DPW
Contact Name: Ray Simmons	Date: 10/10/2024
Address: 3373 Busch Dr.	City: Grandville
State: MI Zip: 49428 Fax#:	
	Ray.Simmons@Fabconprecast.com
Work Site/Destination: Mackinac Island WWTP	
Reason Trailer is Needed: Product transportation	
Trailer Description: Great Dane Flatbe Make Model/	ed / F69 9,120 Lbs. Description Weight
Proposed Starting & Ending Date: 10/21/2024	Total Days of Usage:1
What Boat Line & Dock: Arnold Freight to British Landi	
Proposed Travel Route: <u>British Landing Dock to Lake Sho</u> State Rd. to British Landing Rd. to Annex Rd. to Stoned Trailers pulled by horse and dray CANNO The submittal of this application does not imply approval from the are based on the information provided on the application. Any use uses and purposes or violation of any other local ordinances or state conditions and will be punishable as a civil infraction and revocation	cliff Rd. to WWTP T EXCEED 3000 pounds City of Mackinac Island. Approved permits or purpose which is contrary to approved blaw constitutes a violation of permits
Applicants Signature:	Date:
Applications will not be submitted to City Council fo Please visit: cityofmi.org for council dates & times.	
Mailing address:City of Mackinac Island, P. O. Box 45.Phone:906-847-3702Fax:906-847-6430	5, Mackinac Island, MI, 49757 Email: clerk@cityofmi.org
City Use: Application Received: $10 \cdot 11 \cdot 24$ Fee Received: Date of Action on Application: $10 \cdot 11 \cdot 24$ Approved: Decomments:	ved: <u>Waived</u> Ck #: <u>DPw</u> enied: <u>By:</u> <u>Council</u>

APPLICATION FOR TEMPORARY TRAILER PERMIT

(ONE APPLICATION FOR EACH TRAILER AT EACH JOB LOCATION)

CONDITIONS OF ALL MOTOR VEHICLE PERMITS ARE SUBJECT TO CHANGE

Applicant Name: Fabcon Precast Permit Fee: Waived-DPw
Contact Name: Ray Simmons Date: 10/10/2024
Address: 3373 Busch Dr. City: Grandville
State: MI Zip: 49428 Fax#:
Phone #: 616-490-4568 Email Address: Ray.Simmons@Fabconprecast.com
Work Site/Destination: Mackinac Island WWTP
Reason Trailer is Needed: Product transportation
Trailer Description:BensonFlatbed / F910,860 Lbs.MakeModel/DescriptionWeight
Proposed Starting & Ending Date: 10/21/2024 Total Days of Usage: 1
What Boat Line & Dock: Arnold Freight to British Landing
State Rd. to British Landing Rd. to Annex Rd. to Stonecliff Rd. to WWTP Trailers pulled by horse and dray CANNOT EXCEED 3000 pounds The submittal of this application does not imply approval from the City of Mackinac Island. Approved permits are based on the information provided on the application. Any use or purpose which is contrary to approved uses and purposes or violation of any other local ordinances or state law constitutes a violation of permits conditions and will be punishable as a civil infraction and revocation of the permit.
Applicants Signature: Date:
Applications will not be submitted to City Council for approval until the fee is received.
Please visit: cityofmi.org for council dates & times.Mailing address: City of Mackinac Island, P. O. Box 455, Mackinac Island, MI, 49757Phone: 906-847-3702Fax: 906-847-6430Email: clerk@cityofmi.org
City Use: Application Received: 10.11.24 Fee Received: Waived Ck #: DPw Date of Action on Application: 10.16.24 Approved: Denied: By: Council Comments:

APPLICATION FOR TEMPORARY TRAILER PERMIT (ONE APPLICATION FOR EACH TRAILER AT EACH JOB LOCATION)

CONDITIONS OF ALL MOTOR VEHICLE PERMITS ARE SUBJECT TO CHANGE

Applicant Name: Fabcon Precast	Permit Fee:
Contact Name: Ray Simmons	Date: 10/10/2024
Address: 3373 Busch Dr.	City: Grandville
State: MI Zip: 49428	_Fax#:
Phone #: 616-490-4568 Email	Address: Ray.Simmons@Fabconprecast.com
Work Site/Destination: Mackinac Island WWTP	3
Reason Trailer is Needed: Product transportation	n
Trailer Description: Thruway Make	Flatbed / F8816,500 Lbs.Model/DescriptionWeight
Proposed Starting & Ending Date: 10/21/2024	4 Total Days of Usage:1
What Boat Line & Dock:Arnold Freight to Brit	ish Landing
Proposed Travel Route: <u>British Landing Dock to L</u> State Rd. to British Landing Rd. to Annex Rd. t Trailers pulled by horse and dray The submittal of this application does not imply approval are based on the information provided on the application. uses and purposes or violation of any other local ordinance conditions and will be punishable as a civil infraction and	to Stonecliff Rd. to WWTP CANNOT EXCEED 3000 pounds I from the City of Mackinac Island. Approved permits Any use or purpose which is contrary to approved ces or state law constitutes a violation of permits
Applicants Signature:	Date:
Applications will not be submitted to City Co	ouncil for approval until the fee is received.
Please visit: cityofmi.org for council dates & timMailing address: City of Mackinac Island, P. OPhone: 906-847-3702Fax: 906-847-6	. Box 455, Mackinac Island, MI, 49757
City Use: Application Received: 10.11.24 Date of Action on Application: 10.16.24 Approved Comments:	

APPLICATION FOR TEMPORARY MOTOR VEHICLE PERMIT (ONE APPLICATION FOR EACH VEHICLE AT EACH JOB LOCATION)

CONDITIONS OF ALL MOTOR VEHICLE PERMITS ARE SUBJECT TO CHANGE

Applicant Name: O'Boyle and Company	Permit Fee: <u>Waived - Fwi</u>
Contact Name: Kyle O'Boyle	Date:
Address: 1 Arrowhead Drive	City: Marquette
State: <u>Michigan</u> Zip: <u>49855</u> Fax#:	
Phone #: (906) 251-1202 Email Address:	ooyleandcompany@gmail.com
Work Site: Forest Way Duplexes	
Reason Vehicle is Needed: To haul the trusses (roof system)	
Vehicle Description: Kenworth	Tractor and Trailer
Make	Model/Description
Proposed Starting & Ending Date:	Total Days of Usage:1
What Boat Line & Dock: Arnold Freight Co., British Landing	
Proposed Travel Route: State Rd to Annex to Stoncliff Rd to Forest	way drive

The submittal of this application does not imply approval from the City of Mackinac Island. Approved permits are based on the information provided on the application. Any use or purpose which is contrary to approved uses and purposes or violation of any other local ordinances or state law constitutes a violation of permits conditions and will be punishable as a civil infraction and revocation of the permit.

Applicants Signature:	Kyle P. O'Boyle	Date:	10-11-24

Applications will not be submitted to City Council for approval until the fee is received.

Please visit: cityofmi.org for council dates & timesMailing address: City of Mackinac Island, P. O. Box 455, Mackinac Island, MI, 49757Phone: 906-847-3702Fax: 906-847-6430Email:clerk@cityofmi.org

City Use: Application Received: 10.14.2024	Fee Received:	waived	_Ck#:_FWT_
Date of Action on Application: 10.16.24 Approved:	Denied:	By:	uncil
Comments:			

City of Mackinac Island P.O. Box 455 Mackinac Island, MI 49757

APPLICATION FOR BUSINESS LICENSE

 Telephone:
 (906 847-3702

 Fax:
 (906)847-6430

 Email:
 Section XI, Itemq.

Please indicate the type of business license you are applying for. Check only one: New Business (A business located within the City which was not licensed the previous year.) Renewal Business (A business licensed the previous year and identical to previously approved license.) Off-Island Business (A business operating within the City but not physically located within the City.)				
Name of Business: Crosscut Concrete Cutting In Name of Owner, Agent, or Manager: Richard Boerman				
Location of Business: Petis Key				
Mailing Address: PO Box 631 Telephone N	No: 231-529-3021			
City, State, & Zip: Petoskey MI 49770 Fax No.				
Type of Business: Concrete cotting Email Addre	ess: Crosscut concrete @gmail.co.			
State of Michigan Sales Tax Number / Social Security or FEIN: 30 003 1664				
Is this business a licensed trade regulated by the State of Michigan (contrac (If yes, please include a copy of your state license certificate)	etor, architect, etc) Yes No			
Horse or bicycle related businesses please include a copy of your certificate	e of liability insurance.			
SIGNAGE: NUMBER OF SIGNS O List the number and describe the type and location of all signs. (Refer to the City's Sign and Outdoor Merchandise Display Ordinance for guidance.) Also, check whether each sign is new or existing. NEW EXISTING TYPE & LOCATION				
List the number and describe the type and location of all signs. (Refer to the City' Ordinance for guidance.) Also, check whether each sign is new or existing.				
List the number and describe the type and location of all signs. (Refer to the City' Ordinance for guidance.) Also, check whether each sign is new or existing.				
List the number and describe the type and location of all signs. (Refer to the City' Ordinance for guidance.) Also, check whether each sign is new or existing.	TION ge or new signage, please fill out a Sign Permit			
List the number and describe the type and location of all signs. (Refer to the City' Ordinance for guidance.) Also, check whether each sign is new or existing. NEW EXISTING TYPE & LOCA Image: I	TION ge or new signage, please fill out a Sign Permit nage details.			
List the number and describe the type and location of all signs. (Refer to the City' Ordinance for guidance.) Also, check whether each sign is new or existing. NEW EXISTING TYPE & LOCA TYPE & LOCA The following information is required for all businesses. If there are any changes to existing signa Application and provide drawings, sketches, and/or photos for each sign; showing all pertinent signal I affirm that the information provided in this application is true and I have the author Manual Manual Manu	TION ge or new signage, please fill out a Sign Permit nage details. Drity to provide such information. <u>IO/I4/2 y</u> e Signed			
List the number and describe the type and location of all signs. (Refer to the City' Ordinance for guidance.) Also, check whether each sign is new or existing. NEW EXISTING TYPE & LOCA	TION ge or new signage, please fill out a Sign Permit nage details. Drity to provide such information. <u>IO/I4/2 y</u> e Signed			

Permit No.	24-	2	70
------------	-----	---	----

* *375.00 per 3 Section XI, Itemr. 375 x 2 = *750.00

The submittal of this application does not imply approval from the City of Mackinac Island. Approved permits are based on the information provided on the application. Any use or purpose which is contrary to approved uses and purposes or violation of any other local ordinances or state law constitutes a violation of permits conditions and will be punishable as a civil infraction and revocation of the permit.

Date: 10/9/24 her Comes Applicants Signature:

Applications will not be submitted to City Council for approval until the fee is received.

Please visit: cityofmi.org for council dates & timesMailing address: City of Mackinac Island, P. O. Box 455, Mackinac Island, MI, 49757Phone: 906-847-3702Fax: 906-847-6430Email: clerk@cityofmi.org

City Use: Application Received: 10/15/24 Fee Received:Ck#:_Ck#:	2
Comments:	
	(11/8/2018)

Permit No. 724-145

The submittal of this application does not imply approval from the City of Mackinac Island. Approved permits are based on the information provided on the application. Any use or purpose which is contrary to approved uses and purposes or violation of any other local ordinances or state law constitutes a violation of permits conditions and will be punishable as a civil infraction and revocation of the permit.

Date: 10/9/24 Applicants Signature:

Applications will not be submitted to City Council for approval until the fee is received.

Please visit: cityofmi.org for council dates & timesMailing address: City of Mackinac Island, P. O. Box 455, Mackinac Island, MI, 49757Phone: 906-847-3702Fax: 906-847-6430Email: clerk@cityofmi.org

City Use: Application Received: 10/15/24 Fee Received: Date of Action on Application: 10/16/24 Approved: Denied:	Ck#: By: Council
Comments:	
* to be pulled by the dray	(11/8/2018

3 vehicles	+	/	trailor
	-	(Section XI, Items.

APPLICATION FOR TEMPORARY MOTOR VEHICLE PERMIT (ONE APPLICATION FOR EACH VEHICLE AT EACH JOB LOCATION)

CONDITIONS OF ALL MOTOR VEHICLE PERMITS ARE SUBJECT TO CHANGE

Applicant Name: BELONGA EXCAVATING	Permit Fee:
Contact Name: CHAD BELONGA	Date: 10/15/2024
Address: 903 CHURCH STREET	City: ST. IGNACE
State: <u>MI</u> Zip: <u>49781</u> Fax#:	
Phone #: <u>906-643-7660</u> Email Address:	belongaexcavating@outlook.com
Work Site: MACKINAC ISLAND SCHOOL, 7846 MAIN ST	REET
Reason Vehicle is Needed: EXCAVATE FOR CONDUIT IN	ISTALL
Vehicle Description:	MINI EXCAVATOR
Make	Model/Description
Proposed Starting & Ending Date:	Total Days of Usage:
What Boat Line & Dock: ARNOLD FREIGHT	
Proposed Travel Route: FROM BRITISH LANDING TO JO	B SITE
The submittal of this application does not imply approval from the C are based on the information provided on the application. Any use c uses and purposes or violation of any other local ordinances or state conditions and will be punishable as a civil infraction and revocation	or purpose which is contrary to approved law constitutes a violation of permits
Applicants Signature: TRJohnsto	Date:10/15/2024
Applications will not be submitted to City Council for	approval until the fee is received.
Please visit: cityofmi.org for council dates & timesMailing address: City of Mackinac Island, P. O. Box 455Phone: 906-847-3702Fax: 906-847-6430	
City Use: Application Received: 10.15.24 Fee Received: Date of Action on Application: 10.16.24 Approved: Der Comments:	

CONDITIONS OF ALL MOTOR VEHICLE PERMITS ARE SUBJECT TO CHANGE

Applicant Name: BELONGA EXCAVATING	Permit Fee:
Contact Name: CHAD BELONGA	Date: 10/15/2024
Address: 903 CHURCH STREET	City: ST. IGNACE
State: <u>MI</u> Zip: <u>49781</u>	Fax#:
Phone #: 906-643-7660 Email A	
Work Site: MACKINAC ISLAND SCHOOL, 7846 M	IAIN STREET
Reason Vehicle is Needed: EXCAVATE FOR CON	DUIT INSTALL
Vehicle Description:	SKID STEER
Make	Model/Description
Proposed Starting & Ending Date:	Total Days of Usage:
What Boat Line & Dock: ARNOLD FREIGHT	
Proposed Travel Route: FROM BRITISH LANDING	TO JOB SITE
The submittal of this application does not imply approval fraction are based on the information provided on the application. A uses and purposes or violation of any other local ordinances conditions and will be punishable as a civil infraction and re-	any use or purpose which is contrary to approved or state law constitutes a violation of permits
Applicants Signature: TRJohnsto	Date: 10/15/2024
Applications will not be submitted to City Cou	ncil for approval until the fee is received.
Please visit: cityofmi.org for council dates & timesMailing address: City of Mackinac Island, P. O. EPhone: 906-847-3702Fax: 906-847-643	30x 455, Mackinac Island, MI, 49757
City Use: Application Received: $10.15.24$ F Date of Action on Application: $10.16.24$ Approved: Comments:	

Permit No. 24-273

APPLICATION FOR TEMPORARY MOTOR VEHICLE PERMIT

(ONE APPLICATION FOR EACH VEHICLE AT EACH JOB LOCATION)

CONDITIONS OF ALL MOTOR VEHICLE PERMITS ARE SUBJECT TO CHANGE

Applicant Name: BELONGA EXCAVA	TING Permit Fee:
Contact Name: CHAD BELONGA	Date: 10/15/2024
Address: 903 CHURCH STREET	City: ST. IGNACE
State: MI Zip: 4	9781 Fax#:
Phone #: 906-643-7660	Email Address: belongaexcavating@outlook.com
Work Site: MACKINAC ISLAND SC	100L, 7846 MAIN STREET
Reason Vehicle is Needed: EXCAVA	TE FOR CONDUIT INSTALL - MOVE MINI EXCAVATOR
Vehicle Description:	TRUCK #08 Model/Description
Proposed Starting & Ending Date:	BD Total Days of Usage: TBD
What Boat Line & Dock: ARNOLD	REIGHT
Proposed Travel Route: FROM BRIT	ISH LANDING TO JOB SITE

The submittal of this application does not imply approval from the City of Mackinac Island. Approved permits are based on the information provided on the application. Any use or purpose which is contrary to approved uses and purposes or violation of any other local ordinances or state law constitutes a violation of permits conditions and will be punishable as a civil infraction and revocation of the permit.

Applicants Signature:	TREChuston	Date:	10/15/2024

Applications will not be submitted to City Council for approval until the fee is received.

Please visit: cityofmi.org for council dates & timesMailing address: City of Mackinac Island, P. O. Box 455, Mackinac Island, MI, 49757Phone: 906-847-3702Fax: 906-847-6430Email: clerk@cityofmi.org

City Use: Application Received: 10.15.24	Fee Received:	Ck #:
Date of Action on Application: 10.14.24 Approved:	Denied:	By: Council
Comments:		

Permit No. 124-146

APPLICATION FOR TEMPORARY TRAILER PERMIT

(ONE APPLICATION FOR EACH TRAILER AT EACH JOB LOCATION)

Applicant Name: BELONGA EXCAVATING	Permit Fee:
Contact Name:CHAD BELONGA	Date: 10/15/2024
Address: 903 CHURCH STREET	City: ST. IGNACE
State: <u>MI</u> Zip: <u>49781</u>	Fax#:
Phone #: 906-643-7660 Emai	1 Address: belongaexcavating@outlook.com
Work Site/Destination: MACKINAC ISLAND SC	CHOOL, 7846 MAIN STREET
Reason Trailer is Needed: MOBILIZE MINI EX	CAVATOR
Trailer Description:	TAG TRAILER
Make	Model/Description Weight
Proposed Starting & Ending Date:	Total Days of Usage:
What Boat Line & Dock: ARNOLD FREIGHT	
Proposed Travel Route: FROM BRITISH LANE	DING TO JOB SITE

Trailers pulled by horse and dray CANNOT EXCEED 3000 pounds

The submittal of this application does not imply approval from the City of Mackinac Island. Approved permits are based on the information provided on the application. Any use or purpose which is contrary to approved uses and purposes or violation of any other local ordinances or state law constitutes a violation of permits conditions and will be punishable as a civil infraction and revocation of the permit.

Applicants Signature:

TRochusto

Date: 10/15/2024

Applications will not be submitted to City Council for approval until the fee is received.

Please visit: cityofmi.org for council dates & times.Mailing address: City of Mackinac Island, P. O. Box 455, Mackinac Island, MI, 49757Phone: 906-847-3702Fax: 906-847-6430Email: clerk@cityofmi.org

Date of Action on Application: <u>10.16.24</u> Approved: Denied:	By: Council
Comments:	

11/21/16

CONDITIONS OF ALL MOTOR VEHICLE PERMITS ARE SUBJECT TO CHANGE	
Applicant Name: <u>Chifferic Hote/Schwab</u> Permit Fee: #275. Contact Name: <u>Roy Shryock</u> Contracting Date: <u>10-15-24</u>	50
<u></u>	-
Address: 6904 Main street City: Machinae Island	-
State: <u><i>WI</i></u> Zip: <u>49757</u> Fax#:	-
Phone #: 231-881-6860 Email Address: Maintona 1971@ Line. Con	-
Work Site: Millewinn Having - 6918 Main St.	-
Reason Vehicle is Needed: New Roof	_
Vehicle Description: JCB TelleHardler Model/Description	
Proposed Starting & Ending Date: 10/21->10/27 Total Days of Usage:	_
What Boat Line & Dock: Acubel Freight	
Proposed Travel Route: East ON Main To ST Clare Drive way	-

The submittal of this application does not imply approval from the City of Mackinac Island. Approved permits are based on the information provided on the application. Any use or purpose which is contrary to approved uses and purposes or violation of any other local ordinances or state law constitutes a violation of permits conditions and will be punishable as a civil infraction and revocation of the permit.

Applicants Signature:

Applications will not be submitted to City Council for approval until the fee is received.

Date: 10-15-24

Please visit: cityofmi.org for council dates & timesMailing address: City of Mackinac Island, P. O. Box 455, Mackinac Island, MI, 49757Phone: 906-847-3702Fax: 906-847-6430Email: clerk@cityofmi.org

City Use: Application Received: $10.15.24$ Date of Action on Application: $10.16.24$ Approved:	Fee Received: Denied:	Ck#:
Comments:		
		(11/8/2018)

CONDITIONS OF ALL MOTOR VEHICLE PERMITS ARE SUBJECT TO CHANGE
Applicant Name: Chippella Hotel Schwab Permit Fee: #275.00 Contact Name: Roy Shrvock Contracting Date: 10-15-24
Address: 6904 Main Street City: Mackinac Island
State: Michigan Zip: 19757 Fax#:
Phone #: 231-881-6860 Email Address: MaintMan1971 @ Live. Com
Work Site: Millennium Housing -6918 Main St.
Reason Vehicle is Needed: Neil Roof
Vehicle Description: <u>JL6</u> <u>Gal</u> Make <u>Model/Description</u>
Proposed Starting & Ending Date: 10-21 - 10-27 Total Days of Usage: 7
What Boat Line & Dock:
Proposed Travel Route: From COMMUNITY Hall to Millennium
East on Marker, Jown Fort, East on Main
The submittal of this application does not imply approval from the City of Mackinac Island. Approved permits are based on the information provided on the application. Any use or purpose which is contrary to approved uses and purposes or violation of any other local ordinances or state law constitutes a violation of permits conditions and will be punishable as a civil infraction and revocation of the permit.
Applicants Signature: Date: 10-15-24

Applications will not be submitted to City Council for approval until the fee is received.

Please visit: cityofmi.org for council dates & times Mailing address: City of Mackinac Island, P. O. Box 455, Mackinac Island, MI, 49757 Fax: 906-847-6430 Email: clerk@cityofmi.org Phone: 906-847-3702

City Use: Application Received:		Fee Received:		Ck #:	-
Date of Action on Application:	Approved:	Denied:	By:		1
Comments:					
				(11/8/20)	18)