

A regular meeting of the City Parks and Trails Committee Meeting Committee has been scheduled for May 24, 2023, at 6:00-7:30 PM in Community Room, City/County Complex, and by Zoom. This meeting will be facilitated by Connor Cavili.

Join this meeting:

https://us02web.zoom.us/j/81984467996?pwd=TW1RRSs1aGlNZnJUWXlueXJyRkkzUT09 Meeting ID: 819 8446 7996 Passcode: 944192 Call in: (669) 900-6833

AGENDA

- 1. Roll Call
- 2. Approval of Minutes
- 3. New Business
 - A. National Trails Day planning
 - B. Rotary Club water fountain discussion
 - C. Discussion on Meyer's Bench single track
 - D. Collaboration with County Fairgrounds and Parks Board
 - E. Alpenglow Paving
 - F. Bee City USA update
- 4. Old Business
 - A. No Mow May
 - B. Adopt-a-Trail updates
 - **<u>C.</u>** Map printing updates
 - D. Social Media Updates
 - E. Park Street crossing updates
- 5. Public Comments
- 6. Board Comments
- 7. Adjournment

File Attachments for Item:

A. Parks & Trails Meeting Minutes



A regular meeting of the City Parks and Trails Committee Meeting Committee has been scheduled for April 26, 2023, from 6:00-8:00 PM in Community Room, City/County Complex, and by Zoom. This meeting will be facilitated by Connor Cavigli.

https://us02web.zoom.us/j/84505367510?pwd=UXBPYWRpTVVJVGtHYmQ10Fl6cys5QT09

Meeting ID: 845 0536 7510 Passcode: 839170 Call in: (669) 900-6833

1. ROLL CALL

The meeting was called to order at 6:07pm

Conor Cavigli, Robert Ballard, Clay Bolt, Sarah Hubbart, Sarah Stands and Jeanne Souvigney were present. Grant Gager and Mike Skaggs from the City were also present.

2. APPROVAL OF MINUTES

A. Approve minutes from March 22, 2023, regular meeting.

Souvigney moved to approve, seconded by Sarah. Motion passed unanimously.

3. NEW BUSINESS

A. Parks & Trails Budget priorities discussion and update from Grant. (Tabled from 3/22/23 meeting)

The Chair introduced the item and the City Manager requested the priorities of the Committee. The Committee reviewed the status of current projects and also their budget priorities and provided advice based on the Trails and Active Transportation Plan.

B. Update from Grant on discussion with Livingston Rotary Club. (Tabled from 3/22/23 meeting)

The chair introduced the item and the City Manager discussed the recent updates related to Reservoir Park.

C. Discuss Memorial Bench Policy Recommendation to the City Commission (from 3/22/23 meeting)

The Chair introduced the item and the City Manager and Parks Superintendent reviewed the current policy with the Committee. The location of new benches was discussed. No changes to the policy were recommended.

D. No Mow May

The Chair introduced the item and the City Manager provided the list of parks that will be included in this year's No Mow May program.

E. Community Garden Discussion

The Chair introduced the item and the City Manager provided an update on the community garden discussion and path forward.

4. OLD BUSINESS

A. Adopt-A-Trail Updates

Clay Bolt provided an update on the Adopt-a-Trail program.

B. Alpenglow paving updates

Sarah Stands provided an update on the Alpenglow paving project.

C. Bee City USA discussion

Clay Bolt introduced the item and the City Manager discussed the designation in relation to the Growth Policy and other City goals.

Clay Bolt motioned to recommend to the City Commission that the City apply for Bee City USA Status, Seconded by Sarah Stands. Motion passed unanimously.

D. Map printing updates

The City Manager provided an update on the new map. The Committee provided some guidance to the City Manager on the map and items to include in the update. The map material and printing was discussed.

E. Park Street Crossing Updates

The City Manager provided an update on the crossings and issues with the Transportation Alternatives grant program. The City Manager offered that there are upcoming grant programs that will be reviewed.

F. National Trails Day Planning for June 3rd

The Chair introduced the item and Jeanne Souvigney discussed the National Trails Day event and inquired if the City would like to participate. General promotion of City trails,

including a possible newspaper article, was discussed by the Committee. Sarah Stands, Sarah Hubbart and Clay agreed to meet outside the meeting to discuss plans.

G. Social Media Updates

Sarah Hubbart introduced the item and recent social media posts were discussed.

H. Tree placement and planting discussion

The Chair introduced the item and the City Manager discussed the City practices of tree planting and placement along with Mike Skaggs.

I. Update on the County's Active Transportation Plan

Sarah Stands provided an update and it was discussed in relation to the City's Wellness Center project and special district. The City parks master plan was also discussed.

5. Public Comments

There was no public comment.

6. Board Comments

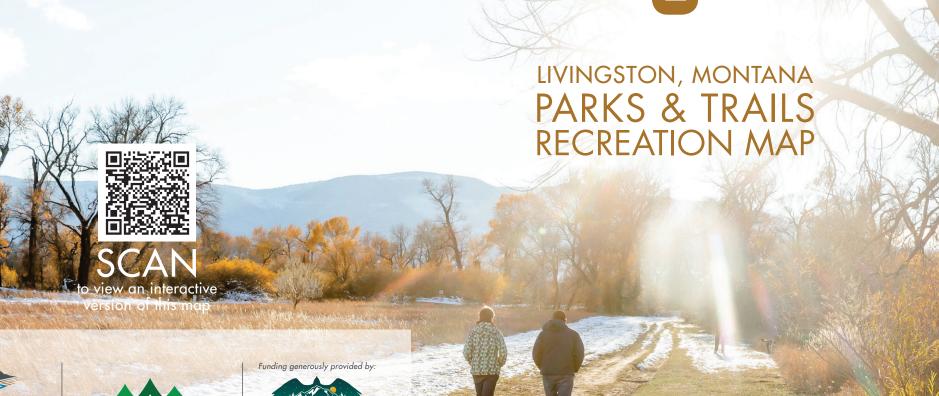
There were no additional public comments

7. Adjournment

Motion by Stands, second by Hubbart. Motion passed unanimously.

File Attachments for Item:

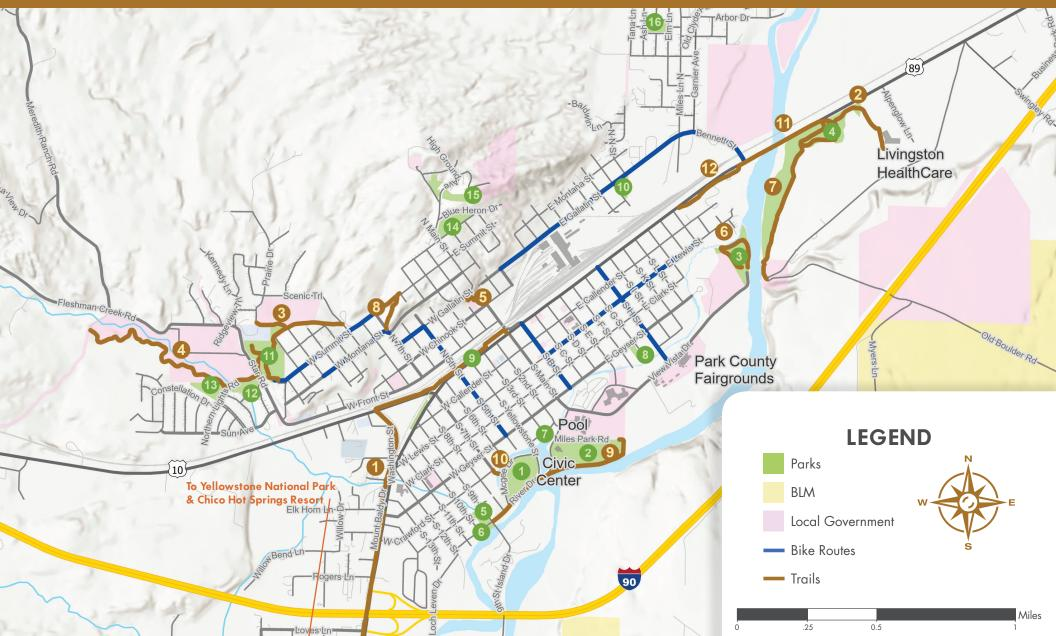
C. Map printing updates







LIVINGSTON PARKS & TRAILS



PARKS

🕕 Sacajawea Park 🚯 🚯 谷 🗐 🕲 🕲 🕲 2 Miles Park 🚯 🚯 🕾 🕲 🚯 🚱 3 Mayors Landing/Moja Park 🛽 🕅 🤀 🗢 😒 ④ Myers' River View Park 働 ♀ 5 Water Plant Park 🛚 🕄 🙆 Riverside Park 🗢 🕾 🔽 Firefighter Park 🗢 🕑 🛽 Mike Webb Park 🕕 🕄 🕦 🚭 🥑 Depot Park 🚯 🕾 🔟 Katie Bonnell Memorial Park 🕾 🕄 🚇 🕕 North Side Soccer Park 🚯 🚯 🕑 Mars Park 🚯 🕾 😫 🔞 Jack Weimar Memorial Park 🕼 🛈 Reservoir Park () 15 Highground Public Use 🚯 🔞 Green Acres Park 🕾 🕄 🕦 🕥

 TRAILS Highway 89 South Bike Path P Alpenglow Trail P Bitterroot Trail Bozeman Connector Trail S Hopa Mountain Trail S Moja Park Trail P S Myers' River View Trail P Summit Trail Sacajawea Trail P 	MILES 5.77 0.37 0.40 0.84 0.09 0.82 1.05 0.24 0.75
• • • • • • • • • • • • • • • • • • • •	

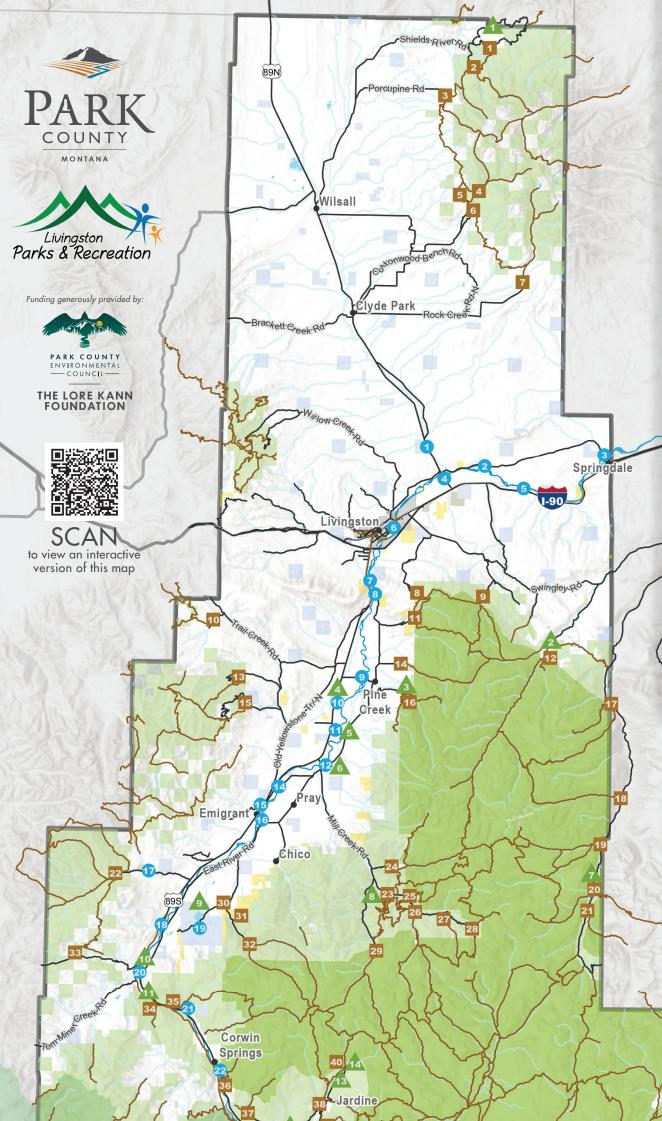
Trails Restrooms Picnic Tables Parking Playground Fishing Boat Ramp Soccer Tennis

AMENITY KEY

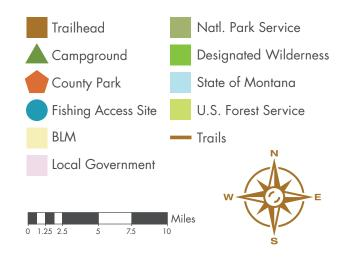
Baseball
Basketball
Climbing Boulder
Horseshoe Pits
Leash-free zone
No dogs allowed
Skate Park
Spray Park
Sledding

This map is for informational purposes only and not for legal, engineering, surveying or navigation purposes. Please follow all rules posted at trailheads, this map does not supersede posted rules. Please consult the U.S. Forest Service for the most current information and conditions on trails in Custer-Gallatin National Forest. Park County and the City of Livingston assume no legal responsibility for this information and shall not be liable for any claims or damages arising out of the use of this information.

PARK COUNTY, MT TRAILS, CAMPGROUNDS & RECREATION



LEGEND



RECREATION INFORMATION



CUSTER GALLATIN NATIONAL FOREST Yellowstone Ranger District 5242 Hwy 89 S | Livingston, MT 59047 | 406.222.1892

Gardiner Ranger District 805 Scott St. | Gardiner, MT 59030 | 406.848.7375



MONTANA FISH, WILDLIFE & PARKS **Region 3 Headquarters** 1400 S 19th Ave. | Bozeman, MT 59718 | 406.577.7900





TRAILHEADS

1 Bennett Creek ² Sunlight Creek ³ Porcupine 4 Cottonwood Lake 5 lbex 6 Cottonwood 7 Rock Creek ⁸ Livingston Peak 9 Mission Creek ¹⁰ Trail Creek Suce Creek 12 West Boulder ¹³ West Pine 14 Deep Creek ¹⁵ Eightmile

¹⁶ Pine Creek 77 Great Falls Creek ¹⁸ Speculator Creek ¹⁹ Fourmile 20 Hicks Park ²¹ Box Canyon 22 Big Creek 23 Wicked Creek 24 East Fork Mill Creek 25 East Dam Creek **26** Passage Falls 27 Colley Creek 28 Lambert Creek ²⁹ Thompson Lake 30 Dailey Lake

31 Emigrant Peak 32 Sixmile Creek 33 Donahue 34 Sphinx 35 Joe Brown 36 Laduke 37 Little Trail Creek 38 Bear Creek ³⁹ Palmer Creek 40 Knox Lake 41 Lake Abundance 42 Old Yellowstone Trail South 43 Abondoned Railroad Bed Trail

CAMPGROUNDS

A Shields River West Boulder A Pine Creek 🛕 Mallard's Rest 🛕 Eagle Creek 🛕 Loch Leven 🛕 Dan Bailey Hicks Park Snowbank Colter

COUNTY PARKS

- 1 Arch Park 2 Confluence Park
- 3 Silvergate Park

Dailey Lake 🛕 Carbella Canyon Timber Camp A Bear Creek

soda Butte

FISHING ACCESS SITES

Grannis 2 Sheep Mountain 3 Springdale Bridge 4 Highway 89 Bridge 5 Pig Farm 6 Mayors Landing **7** Free River 8 Carter's Bridge 9 Pine Creek Mallard's Rest Loch Leven 12 Dan Bailey 13 Grey Owl ¹⁴ Chicory

15 Emigrant West 16 Emigrant **V** Sunny Brook Springs 18 Point of Rocks 19 Dailey Lake 20 Crystal Cross 2) Slip & Slide 22 Brogan's Landing 23 Queen of the Waters 24 Confluence Park

This map is for informational purposes only and not for legal, engineering, surveying or navigation purposes. Please follow all rules posted at trailheads, this map does not supersede posted rules. Please consult the U.S. Forest Service for the most current information and conditions on trails in Custer-Gallatin National Forest. Park County and the City of Livingston assume no legal responsibility for this information and shall not be liable for any claims or damages arising out of the use of this information