

# JACKSON PARISH POLICE JURY

Jackson Parish Administrative Building 160 Industrial Drive Jonesboro, Louisiana 71251-3446 Phone: (318) 259-2361 www.jacksonparishpolicejury.org

Notice Posted:

Wednesday, January 13, 2021, 10:00 AM January 19, 2021 Public Hearing: Road Reviews

#### MEMBERS

District 1 TODD CULPEPPER P. O. Box 323 Quitman, LA. 71268 (318) 259-4184 (Work) (318) 243-1084

District 2 LEWIS CHATHAM 1575 Mariah Road Chatham, LA. 71226 (318) 235-0254

District 3 AMY C. MAGEE 2332 Walker Road Jonesboro, LA. 71251

(318) 235-0002

District 4 JOHN W MCCARTY 2766 Hwy 155 Quitman, LA 71268 (318) 259-9694

District 5 TARNESHALA COWANS 598 Beech Springs Road Jonesboro, LA. 71251 (318) 475-0893

> **District 6** REGINA H. ROWE 159 Hughes Rd. Jonesboro, LA 71251 (318) 259-7923

> **District 7** LYNN TREADWAY 505 Fifth Street Jonesboro, LA 71251 (318) 259-7673 (318) 680-8510

MEETING DATE: MEETING TIME: PLACE OF MEETING: Tuesday, January 19, 2021 5:15 PM Jackson Parish Police Jury Administrative Building Nathanial Zeno Jr. Meeting Room 160 Industrial Drive Jonesboro, LA 71251

# AGENDA:

# Call to Order Invocation & Pledge of Allegiance

### Public Comments

- <u>1.</u> Hear comments from the public on the following road recommendations:
  - a. William Shows Road: adjust the parish maintenance to end at the Westbrook property line
  - b. Choctaw Road: adjust the parish maintenance to end at the Robert Moore property line
  - c. McKeaver Road: remove from the Parish Road System if not found to serve the public
  - d. Springfield Road: adjust the parish maintenance to end at the Winter's property line
  - e. St. Clair Road: remove from the Parish Road System if not found to serve the public

# <u>Adjourn</u>

Gina M. Thomas, Secretary-Treasurer Jackson Parish Police Jury 500 E. Court Street, Room 301, Jonesboro, LA. 71251 (318) 259-2361 extension 3

In accordance with the Americans with Disabilities Act, if you need special assistance, please contact Gina Thomas at (318) 259-2361, extension 203 describing the assistance that is necessary.


### Report for: William Shows Road Reference to: Revocation of Public Road Policy

- 1. Color printout from the tax assessor see attached.
- 2. Tax assessment for each landowner adjacent to roadway see attached.
- 3. Number of houses or businesses 1
- 4. The estimated cost to maintain This road is approximately 0.3 miles long and is gravel. In the last four years the Police Jury has only done minor maintenance. The total spent on this road in the last four years is \$1,245.17.
- 5. Any other matters as may be requested by the committee This road has 3 landowners and ends at a house. If the road remains in the system, it should end at the Westbrook property line.



William Shows



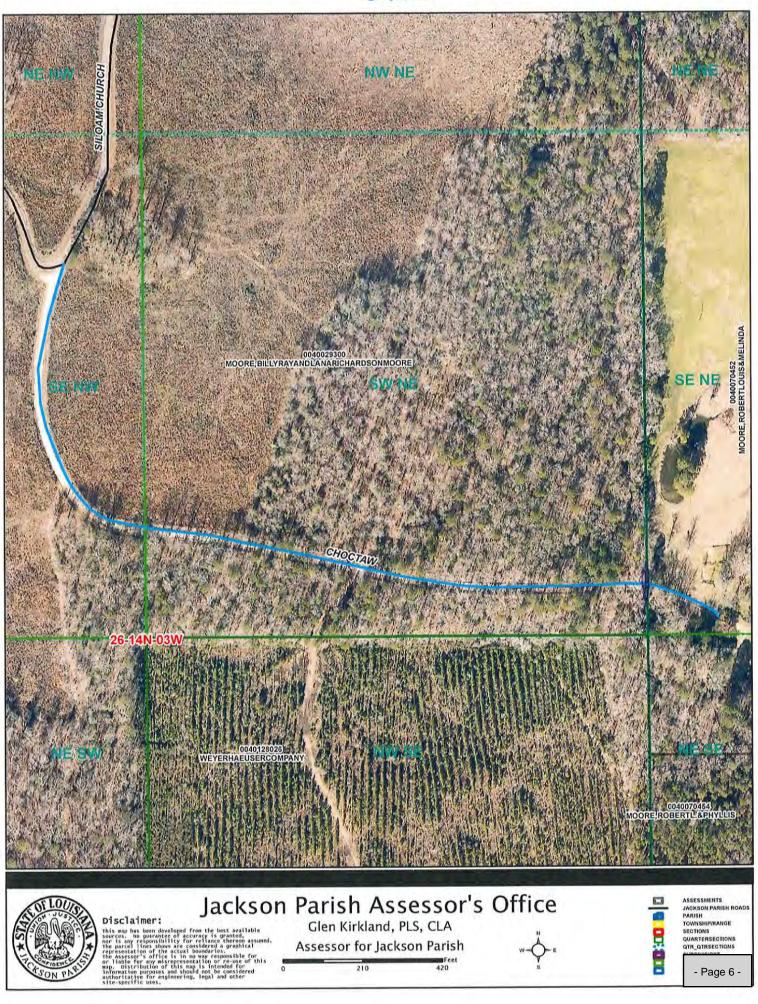



### Report for: Choctaw Road Reference to: Revocation of Public Road Policy

- 1. Color printout from the tax assessor see attached.
- 2. Tax assessment for each landowner adjacent to roadway see attached.
- 3. Number of houses or businesses 1
- 4. The estimated cost to maintain The Jury has spent \$14,048.54 on this road in the last four years.
- Any other matters as may be requested by the committee There appears to be two landowners and one house on this road. If this road is to stay in the system, it would need to end at the Robert Moore property line.



Chotaw






### Report for: McKeaver Road Reference to: Revocation of Public Road Policy

- 1. Color printout from the tax assessor see attached.
- 2. Tax assessment for each landowner adjacent to roadway see attached.
- 3. Number of houses or businesses -1
- 4. The estimated cost to maintain This road is a gravel road that is approximately 0.1 miles long. In the past four years, the Jury has spent \$6,368.37 on this road.
- 5. Any other matters as may be requested by the committee This road is a one landowner, one house road.



mª Keaver



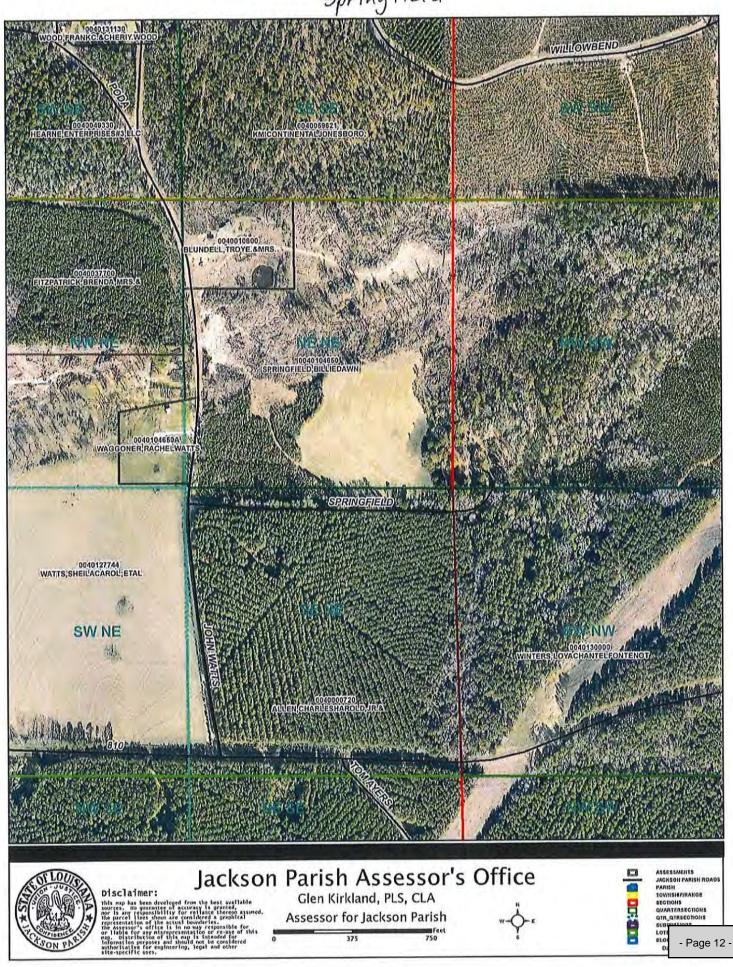



### Report for: Springfield Road Reference to: Revocation of Public Road Policy

- 1. Color printout from the tax assessor see attached.
- 2. Tax assessment for each landowner adjacent to roadway see attached.
- 3. Number of houses or businesses 1
- The estimated cost to maintain This road is gravel and approximately 0.3 miles. In the past four years, the Jury has spent \$7,758.58 on this road.
- 5. Any other matters as may be requested by the committee This road appears to have between 2-3 landowners and a house at the end of this road. The two landowners that don't have a house on it can access off John Watts Road.



Spring field





#### Report for: St. Clair Road Reference to: Revocation of Public Road Policy

- 1. Color printout from the tax assessor see attached.
- 2. Tax assessment for each landowner adjacent to roadway see attached.
- 3. Number of houses or businesses 0
- The estimated cost to maintain The Police Jury has not spent any money on this road in the last four years.
- 5. Any other matters as may be requested by the committee This road is listed as being a 0.5 mile gravel road. However, there is a gate across the road a couple of hundred feet from the highway. I do not consider the roadway past the gate to be a Parish road. The portion of the road not gated has one landowner and no houses.



St. Clair

