

HOOPER CITY CITY COUNCIL AGENDA - AMENDED MARCH 7, 2024 7:00PM

COUNCIL CHAMBERS 5580 W. 4600 S. Hooper, UT 84315

Notice is hereby given that the Hooper City Council will hold a work meeting at 6:00pm and their regularly scheduled meeting at 7pm on Thursday, March 7, 2024, at the Hooper Municipal Building located at 5580 W 4600 S Hooper, UT 84315.

Work Meeting – 6:00pm

- 1. Discussion on Agenda Items
- 2. City Council Reports
- 3. Public Works Truck

Regular Meeting - 7:00pm

- 1. Meeting Called to Order
- 2. Opening Ceremony
 - a. Pledge of Allegiance Council member Marigoni
 - b. Reverence Mayor Bingham
- 3. Upcoming Events
 - a. Hop in the Park March 30, 2024
- 4. Public Comments
- 5. Consent Items
 - a. Motion Approval of Minutes dated February 15, 2024
- 6. Discussion Items, Reports, and/or Presentations
 - a. Discussion TextmyGov updates
 - b. Discussion City Property management and maintenance
 - c. Discussion Veteran names for Cemetery
 - d. Discussion TITLE X Review of ADU definitions
 - e. Discussion Board of Adjustments

7. Public Hearings

- a. Surplus of home on Hooper City property located at 6240 W 5600 S.
- b. Ordinance No. 2024-01; An Ordinance Regulating Wireless Telecommunication Structures and Facilities in the City of Hooper

8. Action Items

- a. Discussion/Motion Proposal to alter grading and drainage plan for RFR located approximately at 5100 W 3150 S
- b. Discussion/Motion (Roll call vote) Surplus of home on Hooper City property located at 6240 W
- c. Motion (Roll call vote) Ordinance No. 2024-01; An Ordinance Regulating Wireless Telecommunication Structures and Facilities in the City of Hooper
- 9. Public Comments
- 10. Adjournment

<u>Morghan Yeoman</u> Morghan Yeoman, City Recorder

*Please see notes regarding public comments and public hearings

In compliance with the American with Disabilities Act, persons needing special accommodations, including auxiliary communicative aids and services, for this meeting should notify the city recorder at 801-732-1064 or admin@hoopercity.com at least 48 hours prior to the meeting.

CERTIFICATE OF POSTING

The undersigned, duly appointed City Recorder, does hereby certify that the above notice and agenda was posted within the Hooper City limits on this 7th day of March, 2024 at Hooper City Hall, on the City Hall Notice Board, on the Utah State Public Notice Website, and at https://www.hoopercity.com/meetings.

- Time is made available for anyone in the audience to address the City Council during public comment and through public hearings.

 a. When a member of the audience addresses the council, they will come to the podium and state their name and address.

 - Each person will be allotted three (3) minutes for their remarks/questions. The City Recorder will inform the speaker when their allotted time is up.



HOOPER CITY CITY COUNCIL MEETING MINUTES THURSDAY, FEBRUARY 15, 2024, 7:00PM

COUNCIL CHAMBERS 5580 W. 4600 S. Hooper, UT 84315

The Hooper City Council held a work meeting at 6:00pm and their regular meeting at 7pm on February 15, 2024, at the Hooper City Civic Center located at 5580 W. 4600 S, Hooper, UT 84315.

COUNCIL MEMBERS PRESENT:

Sheri Bingham – Mayor Dale Fowers – Mayor Pro Tem Bryce Wilcox Debra Marigoni Ryan Hill Lisa Northrop

CITY STAFF & PLANNING COMMISSION PRESENT:

Morghan Yeoman - City Recorder Reed Richards - City Attorney

COUNCIL MEMBERS EXCUSED:

AUDIENCE PRESENT:

Madison Aviles, Amanda Prince, Travis Bates, Jennifer Stanger, Cami Moss, Merlynn Fowers, Margaret Rose, Ron Stuart, Brian Stecklen, Bryce Widdison, Christy Call, Bridger Call, Judd Bennett, Amber Kelso, Jake Kelso, Cindy Cox, Sheldon Greener

6:00PM WORK MEETING

1. Discussion on Agenda Items

At 6:00pm the City Council held a work meeting where agenda items, Council Member reports, and Wasatch Front Regional Council opportunities were discussed.

7:00PM REGULAR MEETING

1. Meeting Called to Order – Mayor Bingham

At 7:00 pm Mayor Sheri Bingam called the meeting to order.

- 2. Opening Ceremony
 - a. Pledge of Allegiance

Mayor Bingham led in the Pledge of Allegiance.

b. Reverence

Council Member Hill offered reverence.

3. <u>Upcoming Events</u>

- a. Emergency Preparedness Meeting February 21, 2024 @ 6:30 pm
- b. Hop in the Park March 30, 2024

4. Citizen Comment(s) on Agenda Items

(Residents attending this meeting were allotted 3 minutes to express a concern or question about any issue)

Amanda Prince located at 6093 W 5300 S stated her concern for the Board of Adjustments to be voted on tonight. Explained that they serve for five (5) years and were upset that they did not know the names beforehand.

Cindy Cox located at 3781 S 5100 W stressed her concerns for the agenda item, Zoning ordinance amendments. Questioned if it was for business or residential.

The Mayor, Sheri Bingham explained that we are going to only discuss the Zoning Ordinance Amendments and not make a motion. Was unaware that we needed to public notice the action item, so there will just be discussion. Sheri also explains that it is just for clarification on the zoning ordinance.

Mayor excused Council Member Marigoni for being absent.

5. Consent Items

a. Motion – Approval of Minutes dated February 1, 2024

Changes have been made.

COUNCIL MEMBER WILCOX MOTIONED TO APPROVE THE MINUTES DATED FEBRUARY 1, 2024 WITH THE CHANGE OF MOTION FOR HL PARKER SUBDIVISION. COUNCIL MEMBER HILL SECONDED THE MOTION. VOTING AS FOLLOWS:

COUNCIL MEMBER:VOTE:WILCOXAYEMARIGONIAYEFOWERSAYENORTHROPAYEHILLAYE

MOTION PASSED.

- 6. <u>Discussion Items, Reports, and/or Presentations</u>
 - a. YCC Presentation
 - i. Margaret Rose came to represent YCC and gave a presentation. Margaret explained that they are a non-profit organization and their purpose. She mentioned that they are additional funding from each city (based on population) for \$5,175.08 per year. Council Member Hill asked if Weber County helps with funds. Margaret confirmed that they aren't doing funding right now, but working on it.
 - b. December Financial Reports for Fiscal Year 2024
 - i. December financials were reviewed.
 - c. January Financial Reports for Fiscal Year 2024
 - i. January financials were reviewed.

7. Action Items

- a. Motion- Audit Presentation by Child and Richards FY 2023
 - i. Ron Stuart explained what he does as an Auditor and what their 3-step process looks like. Assured the council members that they do multiple testing of financial statements that are correct and finding any minor or major finance issues.
 - ii. Cami Moss from Child Richards CPA & Advisors reviewed the Financials with the council.

COUNCIL MEMBER HILL MOTIONED TO APPROVE THE AUDIT BY CHILD AND RICHARDS FOR FY 2023. COUNCIL MEMBER FOWERS SECONDED THE MOTION. VOTING AS FOLLOWS:

COUNCIL MEMBER:	<u>VOTE</u>	
WILCOX	AYE	
MARIGONI	AYE	
FOWERS	AYE	
NORTHROP	AYE	
HILL	AYE	

MOTION PASSED.

b. <u>Motion – Ordinance No. 2024-01, An Ordinance Regulating Wireless</u>
<u>Telecommunication and Facilities in the City of Hooper</u>

i. Mayor Bingham explained that this will only be a discussion item with not having it public noticed 10 days prior to the meeting. Reed Richards, our city attorney, goes over the changes that were discussed at the last city council meeting.

c. Discussion/Motion - 10-5-4 Zoning Ordinance Amendments

i. Mayor Bingham explained that this will only be a discussion item with not having it public noticed 10 days prior to the meeting. Reed Richards, our city attorney, stated that it will need to be publicly noticed to Planning Commission. Council Member Hill asked if the Planning Commission will be doing a yearly review of the General Plan, which was decided by the Planning Commission to have it done every March. Ryan feels that we should have a set time frame to request changes.

d. <u>Discussion/Motion – Board of Adjustment Members</u>

i. The Mayor, Sheri Bingham, explained that we have an Ordinance (HCC 10-5-5) but the city does not have any current members for Board of Adjustments. Sheri read off five (5) names that she thought would represent Hooper from all areas. Paul Becraft, Travis Bates, Jenny Stanger, Brian Stecklen, and Bret Buchanan. Council Member Fowers explained that the Board of Adjustments can change anything that City Council and Planning Commissioners decides. Council Member Fowers does not feel right that they did not know the names prior to the meeting. Council Member Wilcox agrees with Fowers. Reed Richards, our city attorney, explained that we can appoint an officer, which could be Brandon Richards. The Mayor, Sheri Bingham, explains why the urgency to get this board created.

COUNCIL MEMBER HILL MOTIONED TO APPROVE THE RECOMMENDED BOARD OF ADJUSTMENTS MEMBERS PAUL BECRAFT, TRAVIS BATES, JENNY STANGER, BRIAN STECKLEN AND BRET BUCHANAN. MOTION DIED.

Councilmember Hill and Councilmember Fowers has more discussion on whether to approve those five (5) names. Councilmember Fowers would feel more comfortable to table this motion until next meeting to ponder on those names. Reed Richards, our city attorney, gave is interpretation on the ordinance and state law.

COUNCIL MEMBER FOWERS MOTIONED TO SELECT FIVE MEMBERS FOR THE BOARD OF ADJUSTMENTS IN THE NEXT COUNCIL MEETING, MARCH 7. COUNCIL MEMBER WILCOX SECONDED THE MOTION. VOTING AS FOLLOWS:

COUNCIL MEMBER:
WILCOX
AYE
MARIGONI
FOWERS
NORTHROP
HILL
NAY
MOTION PASSED.

e. Discussion/Motion - EZ Ramp Grants

i. The Mayor explained that we need to get some ideas for the EZ Ramp Grants that are due in March. They discussed applying for the Halloween Haunt, Large Pavilion electrical upgrade, and Solar light for the cemetery flag. Councilmember Fowers asked if we compete with other cities, Sheri confirmed yes. They also discussed on Sheri cannot score our cities Ramp Grant applications. Reed Richards, our city attorney, explains that the county tries to keep everyone accountable.

COUNCIL MEMBER NORTHROP MOTIONED TO APPROVE THE EZ RAMP GRANTS. COUNCIL MEMBER FOWERS SECONDED THE MOTION.

VOTING AS FOLLOWS:

COUNCIL MEMBER:VOTE:WILCOXAYEMARIGONIAYEFOWERSAYENORTHROPAYEHILLAYE

MOTION PASSED.

8. <u>Public Comments on items not on the agenda.</u> No public comments.

9. Adjournment

AT APPROXIMATELY 8:51 PM COUNCIL MEMBER FOWERS MOVED TO ADJOURN THE MEETING. COUNCIL MEMBER WILCOX SECONDED THE MOTION. VOTING AS FOLLOWS:

VOTE:
AYE

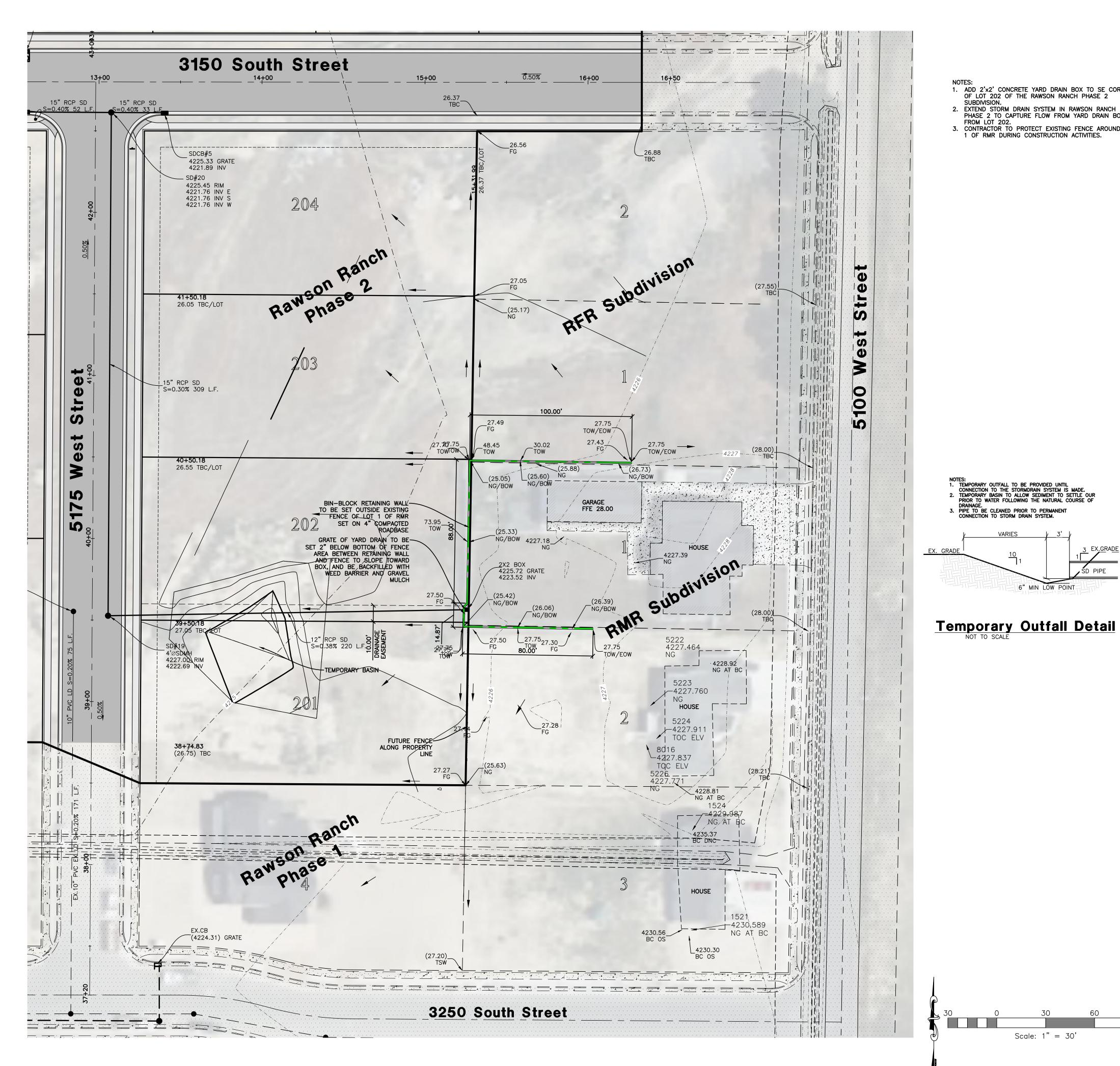
MOTION PASSED.

Date Approved:	

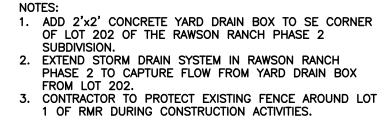
Morghan Yeoman, City Recorder

The following proposed wording would be added to the definition section of Title X under Dwelling, Secondary Attached and Dwelling, Secondary Detached. It would also be added to 10-2B-6 (H). The purpose of this addition would be to clarify the owner occupancy requirement already in place in the ordinance:


For the duration of time that either the primary residence or the detached accessory dwelling unit is being rented, the dwelling not being rented must be occupied by the owner of the property. Proof of occupancy must be provided to the city annually. The city may also require proof of occupancy at any point in time. In the event of a violation of this requirement, a fine may be issued and/or the property owner charged with a misdemeanor.

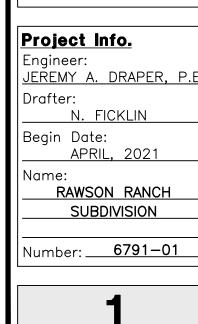


Bin Block Retaining Wall









1 Total Sheets

Scale: 1" = 30'

THESE PLANS AND SPECIFICATIONS ARE THE PROPERTY OF REEVE & ASSOCIATES, INC., 5160 SOUTH 1500 WEST, RIVERDALE, UTAH 84405, AND SHALL NOT BE PHOTOCOPIED, RE-DRAWN, OR USED ON ANY PROJECT OTHER THAN THE PROJECT SPECIFICALLY DESIGNED FOR, WITHOUT THEIR WRITTEN PERMISSION. THE OWNERS AND ENGINEERS OF REEVE & ASSOCIATES, INC. DISCLAIM ANY LIABILITY FOR ANY CHANGES OR MODIFICATIONS MADE TO THESE PLANS OR THE DESIGN THEREON WITHOUT THEIR CONSENT.

(Draft) ORDINANCE NO. _____AN ORDINANCE REGULATING WIRELESS TELECOMMUNICATION STRUCTURES AND FACILITIES IN THE CITY OF HOOPER

WHEREAS, wireless communications have become the normal method of communicating between individuals in Hooper City and across the country; and

WHEREAS, good wireless communication reception is essential for day-to-day communication, interaction, and conducting business; and

WHEREAS, the citizens of Hooper benefit greatly from having options for wireless communication; and

WHEREAS, wireless communication providers require facilities from which to transmit signals.

NOW, THEREFORE, be it ordained by the City Council of Hooper City, that the following ordinance be adopted to regulate and encourage placement, construction, and modification of personal wireless communication equipment, as follows:

TITLE V

CHAPTER 7

WIRELESS TELECOMMUNICATIONS, STRUCTURES, AND FACILITIES

SECTIONS:

- 5-7-1 Purpose
- 5-7-2 Siting alternatives hierarchy
- 5-7-3 Definitions
- 5-7-4 Site plan requirements
- 5-7-5 Building permits
- 5-7-6 Antenna site locations
- 5-7-7 Co-location requirement
- 5-7-8 Lease agreements for use of City land
- 5-7-9 Standards for antennas and antenna support structures
- 5-7-10 Additional conditional use permit considerations

- 5-7-11 Additional regulations for monopoles and towers
- 5-7-12 Safety requirements
- 5-7-13 Site requirements
- 5-7-14 Pre-existing wireless communication facilities
- 5-7-15 Abandonment

5-7-1: PURPOSE

- A. The purposes of this chapter are to:
 - 1. Provide specific regulations for the placement, construction, and modification of personal wireless communication facilities.
 - 2. Minimize the impacts of wireless communications facilities on surrounding areas by establishing standards for location, structural integrity, and area compatibility.
 - 3. Encourage the location and co-location of wireless communication equipment on existing structures, thereby minimizing new visual, aesthetic, and public safety impacts, effects upon the natural environment, and the need for additional antenna-supporting structures.
 - 4. Encourage coordination between suppliers of wireless communication services in the City.
 - 5. Respond to the policies embodied in the Telecommunications Act of 1996 in such a manner as to avoid unreasonable discrimination between providers of functionally equivalent personal wireless services and to allow and encourage personal wireless services in the City.
 - 6. Protect the neighborhood character and values of the City's residential zoning districts while meeting the needs of its citizens to enjoy the benefits of wireless communication services.
 - 7. Encourage the use of public lands, buildings, and structures as locations for wireless telecommunications infrastructure as a method to establish a precedence of concealment that minimizes the aesthetic impact of related infrastructure and that generates beneficial revenue to the City and its citizens.

5-7-2: SITING ALTERNATIVES HIERARCHY

- A. Siting of a wireless communications facility shall be in accordance with HCC 5-7-6 and the following siting alternatives hierarchy:
 - 1. Concealed attached wireless communications facility on:

- a. City-owned property.
- b. Other publicly owned property.
- c. Privately owned property.
- 2. Co-location or combining on an existing antenna supporting structure facility on:
 - a. City-owned property.
 - b. Other publicly owned property.
 - c. Privately owned property.
- 3. Freestanding, concealed or nonconcealed wireless communications facility on:
 - a. City-owned property.
 - b. Other publicly owned property.
 - c. Privately owned property.
- B. The order of ranking preference, from highest to lowest, shall be (1), (2), and (3) and then (a), (b), and (c) within each preference. When proposing a lower-ranked alternative, the applicant shall file relevant information by affidavit by a radio-frequency engineer demonstrating that, despite diligent efforts to adhere to the established hierarchy within the Hooper City boundaries, higher-ranked options are not technically feasible, practical, or justified given the location of the proposed wireless communications facility and the existing uses for the subject and surrounding properties within 500 feet of the subject property.
- C. Zoning Hierarchy. Zoning preference are as follows:
 - 1. City and publicly owned property;
 - 2. Industrial;
 - 3. Commercial:
 - 4. Residential.
- D. Exemptions. Noncommercial amateur radio antennas, ham radios, or citizens' band antenna-supporting structures, satellite-dish antennas, government-owned wireless communications facilities (upon declaration of a state of emergency by federal, state, or local government), antenna- supporting structures, antennas, and/or antenna arrays for AM/FM/TV/HDTV broadcasting transmission facilities licensed by the FCC.
- E. The City Council reserves the right to deny the use of any or all City owned property by any applicants.

5-7-3: DEFINITIONS

- The following words shall have the described meaning when used in this chapter, unless a contrary meaning is apparent from the context of the word.
- "Antenna" means any apparatus designed for the transmitting and/or receiving of electromagnetic waves including but not limited to telephonic, radio, Internet, or television communications. Types of elements include, but are not limited to: omni-directional antennas, sectorized (panel) antennas, multi or single bay, yagi, or parabolic dish or ball antennas.
- "Antenna support structures" means any structure used for the purpose of supporting antenna(s).
- "City" means Hooper City, Utah.
- "City-owned property" means real property owned, leased, or controlled by or for the City.
- "Co-location" means the location of an antenna on an existing structure, tower, or building that is already being used for personal wireless services facilities.
- "Guyed tower" means a tower that supports an antenna or antennas and requires guy wires or other stabilizers for support.
- "Lattice tower" means a self-supporting, three- or four-sided, open steel- or wood-frame structure used to support telecommunications equipment.
- "Monopole" means a single, self-supporting cylindrical pole, constructed without guy wires or ground anchors, that acts as the support structure for antennas.
- "Monopole antenna with no platform" means a monopole with antennas and an antenna-support structure that does not exceed three feet in width or 10 feet in height.
- "Monopole antenna with platform" means a monopole with antennas and an antenna support structure that exceeds three feet in width or 10 feet in height.
- "Personal wireless services" means commercial mobile telecommunications services, unlicensed wireless telecommunications services, common carrier wireless telecommunications exchange access services, and commercial wireless computer-Internet services provisions.
- "Personal wireless services antenna" means an antenna used in connection with the provision of personal wireless services.
- "Personal wireless services facilities" means facilities for the provision of personal wireless services, which include transmitters, antennas, structures supporting antennas, associated wiring and connections, and electronic equipment typically installed in close proximity to a transmitter or receiver.

- "Private property" means any real property not owned by the City, even if the property is owned by another public or governmental entity.
- "Roof-mounted antenna" means an antenna or series of individual antennas mounted on a roof, mechanical room, or penthouse of a building or structure.
- "Stealth facilities" means personal wireless services facilities designed to be compatible with the natural setting and surrounding structures and which camouflage or conceal the presence of antennas and/or towers. The term includes, but is not limited to, clock towers, church steeples, light poles, flagpoles, signs, electrical transmission facilities, and water tanks.
- "Tower" means a freestanding structure, such as a monopole tower, lattice tower, or guyed tower, used as a support structure for antenna(s).
- "Wall-mounted tower" means an antenna or series of individual antennas mounted on the vertical wall of a building or structure.
- "Whip antenna" means an antenna that is cylindrical in shape. Whip antennas can be directional or omni-directional and vary in size depending on the frequency and gain for which they are designed.
- "Wireless communications" means any personal wireless service that includes, but is not limited to, cellular, personal communication services (PCS), specialized mobile radio (SMR), enhanced specialized mobile radio (ESMR), unlicensed spectrum services utilizing Part 15 devices (i.e., wireless Internet), and paging.

5-7-4: SITE PLAN REQUIREMENTS

Any person desiring to develop, construct, or establish a personal wireless service facility in the City shall submit a conditional use application and site plan to the City for approval. The City shall only consider complete applications, which shall include the following:

- A. A conditional use and site plan review fee that has been established by the City's schedule of fees.
- B. Site plan, as described in HCC 10-6-4.5, which shall include the following:
 - 1. Vicinity map containing sufficient information to accurately locate the property shown on the plan.
 - 2. Footprints of existing and proposed buildings and structures, including a notation of each unit's height above the grade.
 - 3. Location and size of existing and proposed buildings and structures, including a notation of each unit's height above the grade and dimensions of space, cabinets, or rooms within residential structures used to provide computer-Internet service provisions or equipment.

- 4. Location and size of existing and proposed antennas with dimensions to property lines.
- 5. Location of existing or proposed fire protection devices.
- 6. Location and description (height, materials) of existing and proposed fences.
- 7. Location and description (dimensions, distance to property lines, and type) of lighting (direct or indirect).
- 8. A security lighting plan, if proposed.
- 9. A signed lease agreement with the City if the site is located on City property.
- C. The application shall include written descriptions regarding:
 - (1) Maintenance. A description of the anticipated maintenance needs for the facility, including frequency of service, personnel needs, equipment needs, and traffic ingress and egress points for the facility.
 - (2) Service Area. A description of the service area for the antenna or tower and a statement as to whether the antenna or tower is needed for coverage or capacity.
 - (3) Location. A map showing the site and the nearest telecommunications facility sites within the network, a description of the distance between the telecommunications facility sites, and a description of how this service area fits into the service network.
 - (4) Liaison. The name, address, telephone number, and fax number of a contact person who can respond to questions concerning the application and the proposed facility.

5-7-5: BUILDING PERMITS

- A. General Requirements. Applicants shall obtain a building permit from the City prior to the construction of any tower or antenna support structure. The City shall not issue a building permit for any project requiring a site plan, amended site plan, or conditional use permit until after the approval of such site plan, amended site plan, or conditional use permit by the appropriate authority.
- B. Requirements for Monopoles and Towers. If the applicant is constructing a monopole or other tower-type structure, the applicant shall submit a written report from a qualified structural engineer, licensed in the state of Utah, documenting the following:
 - 1. Height and design of the monopole or tower, including technical and engineering factors governing the selection of the proposed design.
 - 2. Seismic-load design and wind-load design for the monopole or tower.

- 3. Total anticipated capacity of the monopole or tower, including number and type of antennas it could accommodate.
- 4. Structural failure characteristics of the monopole or tower and a demonstration that the site and setbacks are of adequate size to contain debris.
- 5. Soil investigation report, including structural calculations.
- 6. Electrical design end loads provided according to the electrical code as adopted by state law.

5-7-6: ANTENNA SITE LOCATIONS

The City Council shall authorize the location of wireless service antennas on public or private property within designated industrial, commercial, or residential zones of the City at said site as indicated in the siting alternatives hierarchy section contained herein.

5-7-7: CO-LOCATION REQUIREMENT

Unless otherwise authorized by the City Council for good cause shown, the design and construction of every new monopole shall be of sufficient size and capacity to accommodate at least one additional wireless telecommunications provider on the structure in the future. Any conditional use permit for the monopole may require an agreement of the applicant to allow co-location of other personal wireless providers on such terms as are common in the industry.

5-7-8: LEASE AGREEMENTS FOR USE OF CITY LAND

The City shall enter into a standard lease agreement with the applicant for any facility built on City property. The Mayor or the Mayor's designee shall have the authority to execute the standard lease agreement on behalf of the City. The lease shall contain the condition that applicant acquire site plan and/or conditional use permit approval from the City Land Use Authority before the lease can take effect and that failure to obtain such approval renders the lease null and void.

5-7-9: STANDARDS FOR ANTENNAS AND ANTENNA SUPPORT STRUCTURES

The type or location of the antenna structure characterizes personal wireless services facilities.

There are five general types of antenna structures contemplated by this chapter: wall-mounted antennas; roof-mounted antennas; monopoles with no platform; monopoles with a platform; and stealth facilities. If this chapter allows a particular type of antenna structure as a permitted or conditional use, the minimum standards for that type of antenna are as follows, unless otherwise provided in a conditional use permit:

A. Wall-Mounted Antennas.

- 1. Maximum Height. Wall-mounted antennas shall not extend above the roof line of the building or structure or extend more than four feet horizontally from the face of the building.
- 2. Setback. Wall-mounted antennas shall not locate within 100 feet of any residence.
- 3. Mounting Options. Antennas mounted directly on existing parapet walls, penthouses, or mechanical-equipment rooms are considered wall-mounted antennas if no portion of the antenna extends above the roof line of the parapet wall, penthouse, or mechanical-equipment room. Whip antennas are not allowed on a wall-mounted antenna structure.

B. Roof-Mounted Antennas.

- 1. Maximum Height. The maximum height of a roof-mounted antenna shall be 10 feet above the roof line of the building.
- 2. Setback. Roof-mounted antennas shall be located at least five feet from the exterior wall of the building or structure and at least 50 feet from any neighboring residential structure.

C. Monopoles with No Platform.

- 1. Maximum Height and Width. The maximum height of the monopole antenna shall be 75 feet, although the approving body may allow an antenna or antenna-support structure up to 100 feet in height if the applicant demonstrates to the satisfaction of the approving body that the additional height is necessary to obtain coverage or allow co-location and that the applicant has taken steps to mitigate adverse effects on the surrounding neighborhood. The entire antenna structure mounted on the monopole shall not exceed three feet in width. The antenna itself shall not exceed 10 feet in height.
- 2. Setback. Monopoles shall be set back a minimum 200 percent of the height of the monopole from any lot line, measured from the base of the monopole to the nearest residential lot line. Exceptions to this setback requirement may be approved by the Planning Commission conditioned upon the acquisition of an equivalent fall zone easement on the adjacent property. Under no circumstances shall residential structures or otherwise occupied structures be permitted within the fall zone easement. Construction of nonoccupied accessory structures maybe permitted within the easement at the sole risk of the property owner.

D. Monopoles with Platform.

1. Maximum Height and Width. The maximum height of the monopole antenna shall be 75 feet, although the approving body may allow an antenna or antenna-support structure up to 100 feet in height if the applicant demonstrates to the satisfaction of the approving body that the additional height is necessary to obtain coverage or allow co-location and that the applicant has taken steps to mitigate adverse effects

- on the surrounding neighborhood. The antennas and antenna-mounting structures on the monopole shall not exceed eight feet in height or 15 feet in width. The antenna itself shall not exceed 10 feet in height.
- 2. Setback. Monopoles shall be set back a minimum 200 percent of the height of the monopole from any lot line, measured from the base of the monopole to the nearest residential lot line. Exceptions to this setback requirement may be approved by the Planning Commission conditioned upon the acquisition of an equivalent fall zone easement on the adjacent property. Under no circumstances shall residential or otherwise occupied structures be permitted within the fall zone easement. Construction of nonoccupied accessory structures may be permitted within the easement at the sole risk of the property owner.
- E. Stealth Facilities Maximum Height. The maximum height of a stealth facility shall be the maximum structure height permitted in the zoning district wherein the stealth facility will be located. The applicant may exceed the maximum structure height if allowed pursuant to a conditional use permit.

5-7-10: ADDITIONAL CONDITIONAL USE PERMIT CONSIDERATIONS

In addition to the City's standard conditional use permit considerations, the City shall consider the following factors when deciding whether to grant a conditional use permit for a personal wireless services facility:

- A. Compatibility. The facility or antenna shall be compatible with the height, mass, and design of buildings, structures, neighborhood aesthetics, and uses in the vicinity of the facility.
- B. Screening. The facility or antenna shall use existing or proposed vegetation, topography, or structures in a manner that effectively screens the facility.
- C. Disguise. The facility or antenna shall include a disguise that mitigates potential negative impacts on surrounding properties.
- D. Parcel Size. The parcel upon which the facility or antenna will be located shall be of sufficient size to adequately support the facility.
- E. Location on Parcel. The structure or antenna shall be located on the parcel in a manner that can best protect the interests of surrounding property owners but still accommodate other appropriate uses of the parcel.
- F. Co-Location. The applicant shall be willing to allow co-location on its facility by other personal wireless services providers on such terms as are common in the industry.

5-7-11: ADDITIONAL REGULATIONS FOR MONOPOLES AND TOWERS

A. Distance from Other Monopoles. Monopoles and towers shall be located at least one-half of a mile from each other except upon showing of necessity by the applicant, or upon a

finding by the City that a closer distance would adequately protect the health, safety, and welfare of the community. This distance requirement shall apply to stealth facilities or to antennas attached to lawful structures such as transmission towers, utility poles, outdoor lighting structures, and water tanks.

B. Location on Parcel. Monopoles shall be located as unobtrusively on a parcel as possible, given the location of existing structures, nearby residential areas, and service needs of the applicant. Monopoles shall not be located in a required landscaped area, buffer area, or parking area.

5-7-12: SAFETY REQUIREMENTS

- A. Regulation Compliance with FCC and FAA Regulations. All operators of personal wireless services facilities shall demonstrate compliance with applicable Federal Communication Commission (FCC) and Federal Aviation Administration (FAA) regulations, including FCC radio frequency regulations, at the time of application and periodically thereafter as requested by the City. Failure to comply with the applicable regulations shall be grounds for revoking a site plan or conditional use permit approval.
- B. Protection Against Climbing. Monopoles shall be protected against unauthorized climbing by removal of the climbing pegs from the lower 20 feet of the monopole.
- C. Fencing. Applicant shall fully enclose all monopoles and towers with a minimum six-foot-tall fence or wall, as directed by the City.
- D. Security Lighting Requirements. Monopoles and towers shall comply with the FAA requirements for lighting. As part of the conditional use permit consideration, the City may also require security lighting for the site. If using security lighting, the applicant shall minimize the lighting impact on surrounding residential areas by using indirect lighting, where appropriate.

5-7-13: SITE REQUIREMENTS

- A. Regulations for Accessory Structures.
 - 1. Storage Areas and Solid Waste Receptacles. The site shall not permit any outside storage of solid waste receptacles.
 - 2. Equipment Enclosures. All electronic and other related equipment and appurtenances necessary for the operation of any personal wireless services facility shall, whenever possible, be located within a lawfully pre-existing structure or completely below grade. When a new structure is necessary to house such equipment, the structure shall blend with the natural features, buildings, and structures in the zone wherein the facility will be located.
 - 3. Accessory Buildings. Freestanding accessory buildings used with a personal wireless services facility shall not exceed 450 square feet and shall comply with

the setback requirements for structures in the zone wherein the facility will be located.

- B. Parking. The City may require a minimum of one parking stall for sites containing a monopole, tower, and/or accessory buildings, if there is insufficient parking available on the site.
- C. Landscaping. Applicants shall landscape all sites with personal wireless services facilities per conditions of approval by the City Planning Commission.
- D. Maintenance Requirements. Applicants shall maintain all personal wireless services facilities and sites in a safe, neat, and attractive manner.

5-7-14: PRE-EXISTING WIRELESS COMMUNICATION FACILITIES

A. Pre-existing wireless communication facilities shall be allowed to continue their current usage as they presently exist. Routine maintenance shall be permitted in such pre-existing facilities. Construction of additional antennae or other equipment on pre-existing facilities shall comply with the requirements of this chapter.

5-7-15: ABANDONMENT

The City may require the removal of all antennas and monopoles if the facility has been inoperative or out of service for more than 3 consecutive months.

- A. Notice. Notice to remove shall be given in writing by personal service or by certified mail addressed to the last known applicant.
- B. Violation. Failure to remove the antennas and monopoles as instructed within 3 months after receiving written notice to remove the same is a violation of the terms of this chapter. The City may initiate criminal and/or civil legal proceedings against any person, firm, or corporation, whether acting as principal, agent, property owner, lessee, lessor, tenant, landlord, employee, employer, or otherwise, for failure to remove antennas and monopoles in accordance with this chapter. Any lease agreement with the City shall also stipulate that failure to remove the antennas and monopoles after receiving written notice to do so pursuant to this chapter automatically transfers ownership of the antennas, monopoles, support buildings, and all other structures on the site to the City.
- C. Bonding. Prior to construction of any tower or antenna support structure, the applicant shall provide the City with an insurance bond of 150 percent of the city engineer's estimated cost to remove the facility and restore the site to its original condition. As needed, the bond amount may be increased to reflect current costs.

This Ordinance shall become effective final passage on	ve upon publication as required by law	fifteen (15) days after
illiai passage oii,	2024.	
PASSED this day of	, 2024.	
Sheri Bingham, Mayor	Voting: Council Member Fowers	YES NO
ATTEST:	Council Member Hill Council Member Northrop Council Member Wilcox	
City Recorder	Council Member Marigonie	