



CITY COUNCIL REGULAR MEETING

Monday, June 26, 2023 at 7:00 PM

City Hall

AGENDA

1. Call to Order
2. Flag Salute
3. Roll Call
4. Presentation
5. Approval of Agenda
6. Consent Agenda

A. June 12th, 2023 Workshop Minutes

June 12th, 2023 Council Minutes

B. Audit of Reports

1. Claims #112987 - #113011 = \$126,438.75

June 26, 2023

2. Payroll #61550 - #61553 = \$107,391.00

June 23, 2023

7. Reports

8. Audience Participation

The City Council encourages public participation during meetings of the City Council and welcomes your comments. This time is set-aside for you to speak to the City Council on any issue. The Council ordinarily takes non-agenda matters under advisement before taking action. You are also invited to comment on action items as they are considered during the meeting. Individual speakers will be limited to three (3) minutes each in addressing the City Council. When addressing the Council, please speak clearly and audibly and state your name and address for the record.

9. Discussion

- [A.](#) Hazardous Waste Program Agreement
- [B.](#) Ordinance 1223-23, Municipal Code Drug Law Update
- [C.](#) ESA 2023 Fee Schedule

10. New Business

11. Old Business

- [A.](#) Gray & Osborn Proposal and Contract, Comprehensive Flood Hazard Management Plan Update

12. Ordinances & Resolution

- [A.](#) Ordinance 1222-23, Budget Amendment
- [B.](#) Resolution 1257-23, Housing Action Plan

13. Next Workshop

14. Adjournment



CITY COUNCIL WORKSHOP MEETING

Monday, June 12, 2023 at 6:00 PM

City Hall

MINUTES

1. Call to Order

Mayor Pro Tem Brenna Franco called the meeting to order at 6:00 PM.

2. Roll Call

PRESENT

Council Member Brenna Franco
 Council Member Gordon Cook
 Council Member Timothy Fairley
 Council Member Lynda Osborn
 Council Member William Thomas

3. Approval of Agenda

Motion made by Council Member Cook, Seconded by Council Member Fairley.
 Voting Yea: Council Member Cook, Council Member Fairley, Council Member Osborn,
 Council Member Thomas

4. Presentations

5. Discussion

A. SCRTS Project, Traffic Mitigation

Chief Schrimpscher provided information on the traffic diversion during West Valley Hwy closure for the South County Regional Transfer Station project. There was discussion around adding stop signs on Algona Blvd to help mitigate the additional traffic.

B. Code Enforcement Board

Chief Schrimpscher brought forward the idea to utilize a code enforcement board. The board would hear cases and appeals and render decisions on civil violations around code enforcement. This gives citizens the opportunity to be involved in the process.

6. Audience Participation

The City Council encourages public participation during meetings of the City Council and welcomes your comments. This time is set-aside for you to speak to the City Council on any issue. The Council ordinarily takes non-agenda matters under advisement before taking action. You are also invited to comment on action items as they are considered during the meeting. Individual speakers will be limited to three (3) minutes each in addressing the City Council. When addressing the Council, please speak clearly and audibly and state your name and address for the record.

7. Adjournment

Mayor Pro Tem Franco adjourned the meeting at 6:26 PM.

ATTEST:

Jessica Griess, City Clerk

Brenna Franco, Mayor Pro Tem



CITY COUNCIL REGULAR MEETING

Monday, June 12, 2023 at 7:00 PM

City Hall

MINUTES

1. Call to Order

Mayor Troy Linnell called the meeting to order at 7:00 PM.

2. Flag Salute

3. Roll Call

PRESENT

Mayor Troy Linnell

Council Member Brenna Franco

Council Member Gordon Cook

Council Member Timothy Fairley

Council Member Lynda Osborn

Council Member William Thomas

Staff Present: Chief James Schrimpsher, Public Works Director Russ Avery, Deputy City Clerk Dana Parker, and City Attorney Zach Lell.

4. Presentation

A. 6 Year Transportation Improvement Plan

Mayor Linnell opened the hearing at 7:01 PM. There were no comments. The hearing was closed at 7:02 PM.

5. Old Business

A. RE+ Program presented by Dorian Waller

Dorian Waller presented on the RE+ Program and its recycling efforts.

6. Approval of Agenda

Motion made by Council Member Cook, Seconded by Council Member Osborn.

Voting Yea: Council Member Franco, Council Member Cook, Council Member Fairley, Council Member Osborn, Council Member Thomas

7. Consent Agenda

Motion made by Council Member Thomas, Seconded by Council Member Fairley.

Voting Yea: Council Member Franco, Council Member Cook, Council Member Fairley, Council Member Osborn, Council Member Thomas

- A. May 22nd, 2023 Workshop Minutes
- May 22nd, 2023 Council Meeting Minutes

B. Audit of Reports

Claims	#112952 - #112986 =	\$155,859.46
Payroll	#61545 - #61549 =	\$193,283.67

8. Reports

Council Member Franco - None.

Council Member Cook - None.

Council Member Fairley – Replaced a flag that fell down on Main St and met the neighbors.

Council Member Osborn - None.

Council Member Thomas - We have a VRFA meeting tomorrow. Finance Committee meeting next week.

Russ Avery, Public Works Director - Mowed the west side of the 167 ditch and looking into renting equipment to mow the east side. Plan on renting an excavator to start mucking out the ditch after that. Working on a CDBG grant for the water main replacement between 4th and 5th on Tacoma Blvd. This will result in temporary services above ground to allow the change from 4 inch pipe to 8 inch. Shooting to do bids in August. Pot hole repair on 1st and Pacific completed and hoping to do striping updates since we have a machine to do so. We'll start training on the machine next week. We are creating a surplus list that you'll see soon.

James Schrimpsker, Police Chief - Our newest officers are moving forward to the next phase of field training. Both are going swing shifts. We were asked to take part in a street racing emphasis next weekend. National Night Out is August 1st. Cari is working on coordinating some neighborhood block parties. After two years, we are finally get our new vehicle. We'll then move the Malibu to the City Admin. since there are still miles left on it. The Mayor and I have been attending regional events. Working on getting Algona back on the map.

Mayor Linnell - Russ and I went to the Good Eggs breakfast put on by Council Member Pete von Reichbauer. We also met with King County to go over the work to be don eon the trail. Looks like next summer that will be done. Chief Schrimpsker and I attended the Sound Cities Association networking dinner. Virtually attended the King County health update and they talked about a new variant of COVID and a lot about fentanyl. Bike Rodeo went well and had a good turnout.

9. Audience Participation

The City Council encourages public participation during meetings of the City Council and welcomes your comments. This time is set-aside for you to speak to the City Council on any issue. The Council ordinarily takes non-agenda matters under advisement before taking

action. You are also invited to comment on action items as they are considered during the meeting. Individual speakers will be limited to three (3) minutes each in addressing the City Council. When addressing the Council, please speak clearly and audibly and state your name and address for the record.

Chris Gomez, 527 Main St - There has been an increase in ATV's going down Main St. Called the non-emergency line and they took all the information, but by that time they were gone. There's a car sitting across the street from my house and someone at the non-emergency line told me to file an online report. There were a few different cars and a trailer that sat there for a few days. The trash service continues to provide poor customer service.

10. Discussion

- A. Gray & Osborn Proposal and Contract, Comprehensive Flood Hazard Management Plan Update

Public Works Director gave the second review. The last plan was done in 1997 and needs to be updated.

- B. RE+ Pledge

The Council agreed to move forward with taking the RE+ Pledge. It is required as part of the RE+ grant application.

- C. Ordinance 1221-23, AMC 2.52.040 Salaries Update

Chief Schrimpsheer provided the second review. This ordinance would allow the Mayor's salary to be adjusted with a budget amendment.

- D. Ordinance 1222-23, Budget Amendment

Chief Schrimpsheer provided background during this second review. This budget amendment includes the 5% COLA for the non-uniform union as well as a .5% increase to the City Clerk salary to keep the position at a 5% differential between the clerk and highest subordinate, the elimination of the Public Works Supervisor funds to be reallocated to the Code Enforcement/Permit Tech position, the addition of a Police Office Manager, and the reallocating the Mayor's benefits to the salary.

- E. Draft Ordinance, Blake Decision

Chief Schrimpsheer discussed the latest legislature changes around drug laws. An ordinance will be drafted to allow enforcement of the new state law and to cover any nuances at the city level.

11. New Business

12. Ordinances & Resolution

- A. Resolution 1258-23, Transportation Improvement Plan

Motion made by Council Member Fairley, Seconded by Council Member Franco.
Voting Yea: Council Member Franco, Council Member Cook, Council Member Fairley,
Council Member Osborn, Council Member Thomas

Resolution 1258-23 approved.

B. Resolution 1257-23, Housing Action Plan

The Housing Action Plan was tabled to allow for the SEPA notice period before adoption.

Motion made by Council Member Thomas, Seconded by Council Member Fairley.
Voting Yea: Council Member Franco, Council Member Cook, Council Member Fairley,
Council Member Osborn, Council Member Thomas

C. Ordinance 1220-23, Allocation of Investment Interest

Motion made by Council Member Franco, Seconded by Council Member Cook.
Voting Yea: Council Member Franco, Council Member Cook, Council Member Fairley,
Council Member Osborn, Council Member Thomas

Ordinance 1220-23 passed.

13. Old Business

- A. For the purpose of discussing personnel issues with legal counsel pursuant to RCW 42.30.110(1)(g)

For the purpose of discussing personnel issues with legal counsel pursuant to RCW 42.30.110(1)(g). Session will last for 15 minutes unless extended by the Council.

14. Next Workshop

The Council asked that there be no workshop on June 26th.

15. Adjournment

Mayor Linnell adjourned the meeting at 8:34 PM.

ATTEST:

Jessica Griess – City Clerk

Troy Linnell – Mayor



CITY COUNCIL

AGENDA BILL # AB23-0085

**City of Algona
200 Washington Blvd.
Algona, WA 98001**

ITEM INFORMATION

SUBJECT: King County Hazardous Waste Program Agreement	Agenda Date: June 26th, 2023		
	Department/Committee/Individual	Created	Reviewed
	Mayor		
	City Administrator		
	City Attorney	x	x
	City Clerk		x
	Finance Dept		
	PW/Utilities		
	Planning Dept		
	Community Services		
Cost Impact:	Police Dept		x
Fund Source:	Finance Committee		
Timeline: 1st review – 6/26/23	Planning Commission		
	Civil Service Committee		

Staff Contact: Jessica Griess, City Clerk
Attachments: Agreement

SUMMARY STATEMENT:
This agreement is for the Hazardous Waste Management Program through King County. It is part of the funding for our recycling events for 2023-2025 in the amount of \$11,867.10.

COMMITTEE REVIEW AND RECOMMENDATION:

RECOMMENDED ACTION:

RECORD OF COUNCIL ACTION

<i>Meeting Date:</i>	<i>Action:</i>	<i>Vote:</i>

 <p>Hazardous Waste Management Program GOVERNMENTS WORKING TOGETHER FOR A HEALTHIER AND CLEANER KING COUNTY</p>	<p>GRANT AGREEMENT</p>
---	-------------------------------

This Agreement is between King County and the Recipient identified below. The County department overseeing the work to be performed in this Agreement is the Department of Natural Resources and Parks (DNRP), Water and Land Resources Division (WLRD).

RECIPIENT NAME

City of Algona

RECIPIENT ADDRESS

200 Washington Blvd.
Algona, WA 98001

RECIPIENT CONTACT & EMAIL ADDRESS

Jessica Griess
jessicag@algonawa.gov

PROJECT TITLE

Local Hazardous Waste Management Program Grant Funds for 2023 and 2024

AGREEMENT START DATE	AGREEMENT END DATE	AGREEMENT MAXIMUM AMOUNT
January 1, 2023	March 31, 2025	\$11,867.10

EXHIBITS. The following Exhibits are attached and are incorporated into this Agreement by reference:

- Exhibit A – Scope of Work
- Exhibit B – Budget
- Exhibit C – Invoice Template
- Exhibit D – Certificate/Evidence of Insurance

**AGREEMENT FOR AWARD OF
LOCAL HAZARDOUS WASTE MANAGEMENT GRANT FUNDS FOR 2023 and 2024**

Between

KING COUNTY and the CITY OF ALGONA

This Agreement for Award of Local Hazardous Waste Management Grant Funds “Agreement” is made by and between King County, a charter county and political subdivision of the State of Washington, acting through its Department of Natural Resources, Water and Land Resources Division and the City of Algona, a municipal corporation of the State of Washington, hereinafter referred to as the “County” and the “City” respectively. The County and City may be referred to individually as a “Party” and collectively as the “Parties.”

1. RECITALS

1.1 The Local Hazardous Waste Management Plan (hereafter referred to as the “Plan”) as updated in 1997, 2010, and 2021, was adopted by the participating agencies (the King County Solid Waste Division, the Seattle Public Utilities, the King County Water and Land Resources Division, and Public Health – Seattle and King County) and the cities located in King County. The Washington State Department of Ecology in accordance with RCW 70A.300.350 subsequently approved the Plan. The City is an active and valued partner in the regional Local Hazardous Waste Management Program (hereafter referred to as the “Program”).

1.2 The Plan authorizes Local Hazardous Waste Management Funds to be provided to partner cities located in King County to help fund those cities’ activities associated with hazardous waste collection and/or educational outreach and educational services.

1.3 King County has received a proposed scope of work and budget from the City and has determined that the scope of work and budget, attached hereto and incorporated herein as Exhibit A (“Scope of Work”) and Exhibit B (“Budget”), respectively, are consistent with the Plan’s and Program’s policies, goals, and objectives.

1.4 King County and the City desire to enter into this Agreement for the purpose of establishing the terms and conditions under which King County will provide an award of Local Hazardous Waste Management Funds to the City.

NOW THEREFORE, in consideration of mutual promises and covenants contained herein, the Parties hereby agree to the terms and conditions as follows:

2. AWARD OF GRANT; CONDITIONS OF GRANT

2.1 The Recitals are an integral part of this Agreement and are incorporated herein by this reference.

2.2 King County agrees to grant the City an award of Local Hazardous Waste Management Funds not to exceed \$11,867.10 (the "Award") on a reimbursement basis as described in Section 2.5. The Award shall be used by the City solely for the performance of the activities described in this Agreement.

2.3 The City shall use the grant of Local Hazardous Waste Management Funds to provide hazardous waste collection and/or education services or programs as described in Exhibit A. The total amount of funds available from this grant in 2023 and 2024 shall not exceed \$11,867.10.

2.4 This Agreement provides for distribution of 2023 and 2024 grant funds to the City. Reimbursement for activities carried out and expenses incurred by the City may predate the execution date of this Agreement provided that (a) the activities have been identified by the City as being within the Scope of Work and have been approved by King County as being within such Scope of Work; (b) the expenses are incurred in carrying out the Scope of Work and are authorized by the Award; and (c) such activities and expenses otherwise comply with all other terms of this Agreement. Reimbursements shall be paid to the City only after this Agreement has been fully executed.

2.5 During this two-year grant program, the City will submit a minimum of two (2), but no more than eight (8), progress reports, which include the City's reimbursement requests, to the County in a form determined by the County. Reports must be signed by a City official. These reports shall include all of the following:

- a. A description of each activity accomplished pertaining to the scope of work.
- b. Copies of invoices for expenditures or a financial statement prepared by the City's finance department. The financial statement should include vendor names, a description of services provided, date paid, and a check or warrant number.
- c. Reimbursement requests with an Invoice Form and an Invoice Detail Form, which is attached hereto as Exhibit C and incorporated herein by reference, unless the City has a spreadsheet similar to the Invoice Detail Form already in use, in which case the City may use that spreadsheet instead of the Invoice Detail Form. The City will submit the form or similar spreadsheet and submit backup documentation for grant expenses.
- d. If the City receives funding from sources other than the Local Hazardous Waste Management Program for any of the activities set forth in Exhibit A, then the City's reimbursement request shall acknowledge these other sources and the reimbursement request to the County shall include only a pro-rata share of the expenses.

2.5.1 If the City chooses to submit up to the maximum of eight (8) progress reports and requests for reimbursement during the two-year grant program, the reports shall be due to the County on the last day of the month following the end of each quarter (April 30, July 31, October 31, January 31), except for the final progress report and request for reimbursement, which shall be due by February 29, 2024, and February 28, 2025.

2.5.2 Regardless of the number of progress reports the City chooses to submit, in order to secure reimbursement, the City must provide in writing to the County by the December 14, 2023,

and December 12, 2024, an estimate or final invoice for activities completed in that calendar year for which the City has not yet submitted a reimbursement request.

2.5.3 If the City accepts funding through this grant program for the provision of hazardous waste collection or education programs and projects for other incorporated areas of King County, the City shall explain the relationship with the affected adjacent city or cities that allows for acceptance of this funding and the specifics of the proposed programs and projects within the scope of work document related thereto.

2.5.4 Within forty-five (45) days of receiving a request for reimbursement from the City, the Program's contract administrator shall either notify the City of any exceptions to the request which have been identified or shall process the request for payment. If any exceptions to the request are made, this shall be done by written notification to the City providing the reason for such exception. The contract administrator will not authorize payment for activities and/or expenditures which are not included in the scope of work and budget attached as Exhibits A and B unless the scope has been amended according to Section 5 of this Agreement. The contract administrator retains the right to withhold all or partial payment if the City's report(s) and reimbursement request(s) are incomplete (i.e., do not include proper documentation of expenditures and/or adequate description of each activity described in the scope of work for which reimbursement is being requested), and/or are not consistent with the scope of work and/or budget attached as Exhibits A and B.

2.6 The City shall be responsible for following all applicable federal, state, and local laws, ordinances, rules, and regulations in the performance of the Scope of Work described herein. The City warrants and represents that its procedures are consistent with federal, state, and local laws relating to public contract and bidding procedures. The County neither incurs nor assumes any responsibility for the City's bid, award, or contracting process.

2.7 The City shall use recycled paper for the production of all printed and photocopied documents related to the fulfillment of this Agreement. The City shall use both sides of paper sheets for copying and printing and shall use recycled/recyclable products wherever practical.

2.8 The City shall maintain accounts and records, including personnel, financial, and programmatic records, and other such records as may be deemed necessary by the County, to ensure proper accounting for all project funds and compliance with this Agreement. All such records shall sufficiently and properly reflect all direct and indirect costs of any nature expended and service provided in the performance of this Agreement.

2.8.1 These records shall be maintained for a period of six (6) years after termination hereof unless permission to destroy them is granted by the Office of the State Archivist in accordance with RCW Chapter 40.14. These accounts shall be subject to inspection, review, or audit by the County and/or by federal or state officials as so authorized by law.

2.8.2 The City shall maintain a record of the use of any equipment that costs more than \$1,000 and is purchased with grant funds from King County for a total period of three (3) years. The records shall be compiled into a yearly evaluation report, a copy of which shall be submitted to King County by March 31 of each year through the year 2025.

2.9 The City agrees to appropriately acknowledge the Program in all media produced – in part or in whole – with Program funds. Where feasible, the City will use the Program’s logo. The intent of this provision is to further strengthen this regional partnership in the public’s mind.

2.9.1 The City agrees to provide the Program with copies of all media material produced for local hazardous waste management events or activities that have been funded by the Program. The City also agrees to allow the Program to reproduce media materials created with Program money provided that the Program credits the City as the originator of that material.

2.9.2 The Program agrees to credit the City on all printed materials provided by the City to the Program, which the Program duplicates, for distribution. Either the City’s name and logo will appear on such materials (including fact sheets, case studies, etc.), or, at a minimum, the Program will credit the City for artwork or text provided by the City as follows: “artwork provided courtesy of the City of Algona” and/or “text provided courtesy of the City of Algona.”

2.9.3 The Program retains the right to share the written material(s) produced by the City, which have been funded through this grant, with other King County cities for them to duplicate and distribute. In so doing, the Program will encourage other cities to credit the City on any pieces that were produced by the City.

2.10 The City designates Jessica Griess, City Clerk/Treasurer; 200 Washington Blvd., Algona, WA 98001; 253-833-2897; jessicag@algonawa.gov, or designee, as the administrator of this Agreement for the City.

2.11 Questions or concerns regarding any issue associated with this agreement that cannot be handled by the Program’s Contract Administrator should be referred to the Local Hazardous Waste Management Program Director for resolution.

3. DURATION OF AGREEMENT

This Agreement shall become effective on either January 1, 2023, or the date of execution of the Agreement by both the County and the City and shall terminate on March 31, 2025. The City shall not incur any new charges after December 31, 2024. However, if execution by either Party does not occur until after January 1, 2023, this Agreement allows for disbursement of grant funds to the City for County-approved programs initiated between January 1, 2023, and the later execution of the Agreement provided that the City complies with the reporting requirements of Section 2.5 of the Agreement.

4. TERMINATION

4.1 King County may terminate this Agreement in whole or in part, for convenience, without cause prior to the termination date specified in Section 3, upon thirty (30) days advance written notice.

4.2 King County may also terminate this Agreement, in whole or in part, for lack of appropriation, upon thirty (30) days prior written notice to the City. In accordance with King County Code 4A.100.070, if King County terminates this Agreement for non-appropriation, then King County’s costs associated

with such termination, if any, shall not exceed the appropriation for the biennium in which termination occurs.

4.3 This Agreement may be terminated by either Party, in whole or in part, for cause prior to the termination date specified in Section 3, upon thirty (30) days advance written notice. Reasons for termination for cause may include but not be limited to nonperformance, misuse of funds, and/or failure to provide grant related reports/invoices/statements as specified in Section 2.5.

4.4 If the Agreement is terminated as provided in this section: (a) the County will be responsible to reimburse the City only for allowable expenses, in accordance with the terms of this Agreement for expenses incurred prior to the effective date of termination; and (b) the City shall be released from any obligation to provide further services pursuant to this Agreement.

4.5 Nothing herein shall limit, waive, or extinguish any right or remedy provided by this Agreement or law that either Party may have in the event that the obligations, terms, and conditions set forth in this Agreement are breached by the other Party.

5. AMENDMENTS

This Agreement may be amended only by written agreement of both Parties. Amendments to scopes of work will only be approved if the proposed amendment is consistent with the most recently adopted Hazardous Waste Management Plan. Amendments will only be approved if the proposed change(s) is (are) consistent with and/or achieves the goals stated in the scope and falls within the activities described in the scope. Funds may be moved between tasks in the scope of work, attached as Exhibit A, upon written notification by the City to King County and written approval by the County.

6. HOLD HARMLESS AND INDEMNIFICATION

6.1 The City agrees to indemnify, defend, and hold harmless King County, and its elected or appointed officials, employees and agents, from all suits, claims, alleged liability, actions, losses, costs, expenses (including reasonable attorney's fees), penalties, settlements and damages of whatsoever kind or nature arising out of, in connection with, or incident to any acts or omissions of the City, its employees, agents, contractors or subcontractors in performing its obligations under this Agreement, except of the County's sole negligence.

6.2 The City's obligations under this section shall include, but not be limited to all of the following: (a) The duty to promptly accept tender of defense and provide defense to the County with legal counsel acceptable to the County and at the City's own expense; (b) Indemnification of claims made by the City's own employees or agents; and (c) Waiver of the City's immunity under the industrial insurance provisions of Title 51 R.C.W. but only to the extent necessary to indemnify the County, which waiver has been mutually negotiated by the Parties. In the event it is necessary for the County to incur attorney's fees, legal expenses, or other costs to enforce the provisions of this section, all such fees, expenses, and costs shall be recoverable from The City. The provisions of this Section 2.12 shall survive the expiration, abandonment, or termination of this Agreement.

7. INSURANCE

7.1 The City, at its own cost, or its contractor(s)/subcontractor(s) at their own cost, shall procure by the date of execution of this Agreement and maintain for the duration of the Agreement, insurance against claims for injuries to persons or damages to property which may arise from or in connection with performance of work pursuant to this Agreement by the City, its agents, representatives, employees, contractors, and/or subcontractors. The minimum limits of Commercial General Liability insurance shall be \$1,000,000 per occurrence and \$2,000,000 in the aggregate for bodily injury, personal and advertising injury, and property damage. Such insurance shall include coverage for, but not be limited to, premises liability, ongoing operations, products and completed operations, advertising injury, and contractual liability. The minimum limit of Automobile Liability insurance shall be \$1,000,000 combined single limit per accident for bodily injury and property damage. If the work involves the transport of pollutants (as defined by the standard auto policy exclusion of pollution) the auto policy shall be endorsed to include endorsement CA 9948 (or its equivalent) and MCS 90, or auto pollution coverage. The minimum limit of Pollution Liability insurance shall be \$1,000,000 per occurrence and in the aggregate to cover sudden and non-sudden bodily injury and/or property damage to include the destruction of tangible property, loss of use, clean-up costs and the loss of use of tangible property that has not been physically injured or destroyed. Coverage shall include non-owned disposal sites. Any deductible or self-insured retention(s) shall be the sole responsibility of the City or its contractor(s)/subcontractor(s). Such insurance shall cover King County, its officials, employees, and agents as additional insured for full coverage and policy limits against liability arising out of activities performed by or on behalf of the City pursuant to this Agreement. A valid Certificate of Insurance and additional insured endorsement is attached to this Agreement as Exhibit D unless Section VII.B. applies. Evidence of required coverage maintained by the contractor(s)/subcontractor(s) must be provided to the County prior to the commencement of any work.

7.2 If the Agency is a Municipal Corporation or an agency of the State of Washington and is self-insured for any of the above insurance requirements, a written acknowledgement of self-insurance is attached to this Agreement as Exhibit D.

7.3 If the Agency is a Municipal Corporation or an agency of the State of Washington and is a member of the Association of Washington Cities Risk Management Service Agency (AWC RMSA), a written acknowledgement/certification of current membership is attached to this Agreement as Exhibit D.

8. ENTIRE CONTRACT; NO WAIVER OF DEFAULT

This Agreement is the complete expression of the agreement of the County and City hereto, and any oral or written representations or understandings not incorporated herein are excluded. Waiver of any default shall not be deemed to be a waiver of any subsequent default. Waiver of breach of any provision of this Agreement shall not be deemed to be waiver of any other or subsequent breach and shall not be construed to be a modification of the terms of this Agreement unless stated to be such through written approval by the County, which shall be attached to the original Agreement.

9. TIME IS OF THE ESSENCE

The County and City recognize that time is of the essence in the performance of this Agreement. The Scope of Work set forth in Exhibit A shall be completed by the City no later than December 31, 2024. In the event that the scope of work is not completed by this date, then King County shall retain any unexpended Award funds.

10. SEVERABILITY

If any section, subsection, sentence, clause, or phrase of this Agreement is, for any reason, found to be unconstitutional or otherwise invalid by a court of competent jurisdiction, such decision shall not affect the validity of the remaining portions.

11. NOTICE

Unless otherwise specified in the Agreement, all notices or documentation required or provided pursuant to this Agreement shall be in electronic form and shall be deemed duly given when received at the addresses first set forth below via electronic mail. A copy of any notice shall also be sent via first class mail to the address listed below.

Joy Carpine-Cazzanti, Contract Administrator, or a provided designee
King County Department of Natural Resources and Parks
Water and Land Resources Division
Hazardous Waste Management Program
201 S. Jackson Street, Suite 5600
Seattle, WA 98104
hazwastegovrelations@kingcounty.gov or jcarpine@kingcounty.gov

If to the City:

Jessica Griess, City Clerk/Treasurer, or a provided designee
City of Algona
200 Washington Blvd.
Algona, WA 98001
jessicag@algonawa.gov

Either Party hereto may, at any time, by giving ten (10) days written notice to the other Party, designate any other address in substitution of the foregoing address to which such notice or communication shall be given.

12. GENERAL PROVISIONS

12.1 This Agreement shall be binding upon and inure to the benefit of the Parties and their respective successors and assigns.

12.2 Each Party warrants and represents that such Party has full and complete authority to enter into this Agreement and each person executing this Agreement on behalf of a Party warrants and represents that

he/she has been fully authorized to execute this Agreement on behalf of such Party and that such Party is bound by the signature of such representative.

12.3 None of the funds, materials, property, or services provided directly or indirectly under this Agreement shall be used for any partisan political activity or to further the election or defeat of any candidate for public office.

12.4 This Agreement may be signed in multiple counterparts each of which shall be deemed an original, and all counterparts together shall constitute but one and the same instrument.

12.5 This Agreement is for the benefit of the Parties hereto only and is not intended to benefit any other person or entity, and no person or entity not a party to this Agreement shall have any third-party beneficiary or other rights whatsoever hereunder.

12.6 This Agreement shall be governed by and construed according to the laws of the State of Washington. Actions pertaining to this Agreement will be brought in King County Superior Court, King County, Washington.

IN WITNESS WHEREOF this Agreement has been executed by each Party on the date set forth below:

City of Algona

King County

BY _____
Jessica Griess, City Clerk/Treasurer
City of Algona

BY _____
Josh Baldi, Director
Water and Land Resources Division

For Dow Constantine, King County Executive

Date

Date

Exhibit A

**LOCAL HAZARDOUS WASTE MANAGEMENT PROGRAM
CITY OF ALGONA
2023-24 SCOPE OF WORK AND BUDGET**

1. PROJECT OVERVIEW:

A) Algona Recycling Collection Events

B) Event Dates: Spring, 2023 and 2024

C) Event Hours: 9 am to 3 pm

D) Event Location: Algona City Hall

E) Project Managers:

1) City Contact: Jessica Griess
City Clerk/Treasurer
City of Algona
200 Washington Blvd
Algona, WA 98001
TEL - 253-833-2897
FAX - 253-833-5019
Email – jessicag@algonawa.gov

2) Outside Consultant: Olympic Environmental Resources
4715 SW Walker Street
Seattle, WA 98116
TEL - (206) 938-8262
Email – pauldevine@msn.com

F) Event Activities - materials to be collected:

- 1) Lead Acid Batteries
- 2) Household Batteries
- 3) Computer Monitors*
- 4) TV Sets*
- 5) CFC Appliances

*Will be collected if the material is paid for by Washington Materials Management & Financing Authority.

G) Event Educational Activities - the following educational materials will be distributed:

- 1) Information on City recycling programs
- 2) Local Hazardous Waste Management Plan educational materials produced by King County.
- 3) Other appropriate educational materials.

H) Event Promotion-event promotion will be accomplished by one or more of the following ways:

- 1) By distributing a promotional flyer through direct mailings to Algona and Pacific households. Flyers will state that the events are hosted by Algona or Pacific and all City residents are invited.
- 2) By including notices in City/community newsletters.
- 3) By posting a bulletin at City Hall, on the City web site, and on the City cable channel (if available).
- 4) By publicizing the events through the King County promotional activities, including County websites.

I) Two Year Budget: \$11,867.10

Estimated Costs	2023	2024	2023	2023	2023 TOTAL
	LHWMP	LHWMP	WRR	DOE	
City Staff Salary and Benefits	\$200.00	\$200.00	\$400.00	\$0.00	\$600.00
Consultant Services - Management/Staffing/Admin/Graphics	\$4,372.64	\$4,372.64	\$4,600.00	\$1,000.00	\$9,972.64
Collection/Hauling Costs					
Batteries	\$400.00	\$400.00	\$0.00	\$0.00	\$400.00
Other Material Costs	\$100.00	\$100.00	\$3,000.00	\$1,000.00	\$4,100.00
Flyer Printing and Mailing	\$550.00	\$550.00	\$550.00	\$0.00	\$1,100.00
Event Supplies	\$150.00	\$150.00	\$500.00	\$0.00	\$650.00
Other Expenses - rentals and mileage, etc	\$160.91	\$160.91	\$950.00	\$500.00	\$1,610.91
TOTALS	\$5,933.55	\$5,933.55	\$10,000.00	\$2,500.00	\$18,433.55

2. PERFORMANCE OBJECTIVES:

The City plans to send out approximately 3,100 promotional flyers per event to Algona and Pacific households and publicize the events through King County promotional activities, including County websites and telephone assistance. The City anticipates collecting 8-12 tons of material from the local waste stream over two years.

The annual expected volumes of material collected, based on past events, are as follows:

<u>Type of Material</u>	<u>Total Volume</u>
Lead Acid Batteries	10-15
Household Batteries	1,000-2,000
CFC Appliances	8-10

The benefits expected by the collection of these materials will be to divert them from the waste stream where they could damage the environment and pose health risks to Algona and Pacific residents. The volume of materials collected and diverted will be reported to the King County Health Department at the conclusion of each event. These events will also provide an

opportunity to recycle solid waste. The King County Solid Waste Division and Washington State Department of Ecology will pay for the solid waste element.

3. IMPACT OBJECTIVES:

By hosting two Recycling Collection Events, Algona can further reduce the amount of environmentally damaging materials finding their way to the landfills, storm drains, streams, and other isolated sites in our City. The City of Algona has a population of approximately 3,300. The City expects, based on past events, that 550–650 households will actively participate in the annual events by bringing the materials listed above to the events for proper disposal and recycling over two years. This will result in 8-12 tons of material diverted from the local waste stream for recycling over two years.

In addition to diverting materials from the City waste stream, attracting residents to these events provides an opportunity to distribute educational material on City recycling programs and the Local Hazardous Waste Management Program in King County. The educational materials can enhance the knowledge of residents and improve behavior in purchase, handling, and disposal of hazardous materials.

Algona will provide the following information to the County for project evaluation after each event:

- 1) The number of participating vehicles.
- 2) The volume of each material collected.
- 3) Actual event cost by budget category.
- 4) Documentation of the materials collected for recycling by the respective service provider.

Agreement # HW1001

EXHIBIT B

2023-2024 BUDGET

LOCAL HAZARDOUS WASTE MANAGEMENT PROGRAM

City of Algona
200 Washington Blvd.
Algona, WA 98001

Component Description	2023-24 Budget
Hazardous Waste Collection Activities	\$11,867.10
Total	\$11,867.10

Footnote: The 2023-2024 budget can be partly or totally spent in either 2023 and/or 2024 but cannot exceed the budget total in these two years.

INVOICE DETAIL

Salaries & Wages- List by Employee	Hours	Rate of Pay/ Hr	Budget	Previously Billed	Current Expenditure	Cumulative (Previous + Current)	Balance (Budget less Cumulative)
------------------------------------	-------	-----------------	--------	-------------------	---------------------	---------------------------------	----------------------------------

Subtotal			\$ -	\$ -	\$ -	\$ -	\$ -
-----------------	--	--	------	------	------	------	------

Fringe Benefits	Base	Rate	Budget	Previously Billed	Current Expenditure	Cumulative (Previous + Current)	Balance (Budget less Cumulative)
-----------------	------	------	--------	-------------------	---------------------	---------------------------------	----------------------------------

Subtotal			\$ -	\$ -	\$ -	\$ -	\$ -
-----------------	--	--	------	------	------	------	------

Consultant Costs- Itemize by consultant below	Unit of measure	Rate	Budget	Previously Billed	Current Expenditure	Cumulative (Previous + Current)	Balance (Budget less Cumulative)
---	-----------------	------	--------	-------------------	---------------------	---------------------------------	----------------------------------

			\$ -	\$ -	\$ -	\$ -	\$ -
			\$ -	\$ -	\$ -	\$ -	\$ -
			\$ -	\$ -	\$ -	\$ -	\$ -
Subtotal			\$ -	\$ -	\$ -	\$ -	\$ -

Supplies- Please detail below	Budget	Previously Billed	Current Expenditure	Cumulative (Previous + Current)	Balance (Budget less Cumulative)
-------------------------------	--------	-------------------	---------------------	---------------------------------	----------------------------------

Subtotal	\$ -	\$ -	\$ -	\$ -	\$ -
-----------------	------	------	------	------	------

Travel	Budget	Previously Billed	Current Expenditure	Cumulative (Previous + Current)	Balance (Budget less Cumulative)
--------	--------	-------------------	---------------------	---------------------------------	----------------------------------

In State Travel	Total # of Miles	Rate			
Out of State Travel	# of People	Rate			
Per Diem and Lodging	# of People	# of Units	Unit Cost		

Subtotal	\$ -	\$ -	\$ -	\$ -	\$ -
-----------------	------	------	------	------	------

Other Costs- Please detail below	Budget	Previously Billed	Current Expenditure	Cumulative (Previous + Current)	Balance (Budget less Cumulative)
----------------------------------	--------	-------------------	---------------------	---------------------------------	----------------------------------

	\$ -	\$ -	\$ -	\$ -	\$ -
	\$ -	\$ -	\$ -	\$ -	\$ -
Subtotal	\$ -	\$ -	\$ -	\$ -	\$ -

Overhead Costs- Please detail below	Budget	Previously Billed	Current Expenditure	Cumulative (Previous + Current)	Balance (Budget less Cumulative)
-------------------------------------	--------	-------------------	---------------------	---------------------------------	----------------------------------

	\$ -	\$ -	\$ -	\$ -	\$ -
	\$ -	\$ -	\$ -	\$ -	\$ -
Subtotal	\$ -	\$ -	\$ -	\$ -	\$ -

Direct Costs Total	Budget	Previously Billed	Current Expenditure	Cumulative (Previous + Current)	Balance (Budget less Cumulative)
--------------------	--------	-------------------	---------------------	---------------------------------	----------------------------------

	\$ -	\$ -	\$ -	\$ -	\$ -
Grand Total	\$ -	\$ -	\$ -	\$ -	\$ -

Notes regarding this Invoice



Certificate of Coverage

Certificate holder: City of Algona 200 Washington Blvd Algona, WA 98001	Policy number: None Term of certificate: 1/1/2023 – 1/1/2024 Annual re-issue: Yes
---	--

RE: Local Hazardous Waste Management Grant 2023-24 Cycle

Please be advised that the **City of Algona** is a member of the Association of Washington Cities Risk Management Service Agency (AWC RMSA) and participates in the self-insured and loss-pooling programs checked below, which are administered by the AWC RMSA for its members.

Type of coverage	Limits	Deductible
<input checked="" type="checkbox"/> All risk property coverage	\$250 million per occurrence	\$0
<input checked="" type="checkbox"/> Liability coverage	\$15 million per occurrence	\$0
<input checked="" type="checkbox"/> Employee fidelity blanket coverage	\$1 million per occurrence	\$0
<input checked="" type="checkbox"/> Comprehensive auto liability	\$15 million per occurrence	\$0
<input checked="" type="checkbox"/> Cyber liability	\$3 million per occurrence	\$0
<input checked="" type="checkbox"/> Pollution liability	\$2 million per occurrence	\$0

Under the AWC RMSA Coverage Agreement issued to the member referenced above, and within the limits and provisions of the above program, AWC RMSA has agreed to provide, to the certificate holder named above, defense, payment, and loss or indemnification funding in accordance with the terms of the Coverage Agreement, with the exception that no defense or indemnity is available for claims arising from the sole negligence of the certificate holder with respect to the referenced operations or activities.

AWC RMSA is not an insurance company and therefore cannot name an additional insured or loss payee.

Cancellation: Should the above described coverage be cancelled before the expiration date thereof, the AWC RMSA will provide notice to its members in accordance with its Coverage Agreement. Failure to provide such notice to the certificate holder shall impose no obligation or liability of any kind upon the AWC RMSA.

This certificate is issued for information only and gives no rights to the certificate holder. This certificate does not amend, extend, or alter the coverage provided by the AWC RMSA.

Carol Wilmes
Director of Member Pooling Programs

cc: **City of Algona**



CERTIFICATE OF LIABILITY INSURANCE

Section 9, Item A.

THIS CERTIFICATE IS ISSUED AS A MATTER OF INFORMATION ONLY AND CONFERS NO RIGHTS UPON THE CERTIFICATE HOLDER. THIS CERTIFICATE DOES NOT AFFIRMATIVELY OR NEGATIVELY AMEND, EXTEND OR ALTER THE COVERAGE AFFORDED BY THE POLICIES BELOW. THIS CERTIFICATE OF INSURANCE DOES NOT CONSTITUTE A CONTRACT BETWEEN THE ISSUING INSURER(S), AUTHORIZED REPRESENTATIVE OR PRODUCER, AND THE CERTIFICATE HOLDER.

IMPORTANT: If the certificate holder is an ADDITIONAL INSURED, the policy(ies) must have ADDITIONAL INSURED provisions or be endorsed. If SUBROGATION IS WAIVED, subject to the terms and conditions of the policy, certain policies may require an endorsement. A statement on this certificate does not confer rights to the certificate holder in lieu of such endorsement(s).

PRODUCER Hylant - Toledo 811 Madison Avenue Toledo OH 43604	CONTACT NAME: Courtney Cox PHONE (A/C, No, Ext): 419-724-8725 E-MAIL ADDRESS: OnPointCertificates@Hylant.com	FAX (A/C, No): 419-255-7557													
	<table border="1"> <thead> <tr> <th>INSURER(S) AFFORDING COVERAGE</th> <th>NAIC #</th> </tr> </thead> <tbody> <tr> <td>INSURER A : Travelers Prop Cas Co of Amer</td> <td>25674</td> </tr> <tr> <td>INSURER B : Charter Oak Fire Insurance Co</td> <td>25615</td> </tr> <tr> <td>INSURER C : Allied World Assurance Co Inc (US)</td> <td>19489</td> </tr> <tr> <td>INSURER D : Indian Harbor Insurance Co</td> <td>36940</td> </tr> <tr> <td>INSURER E :</td> <td></td> </tr> <tr> <td>INSURER F :</td> <td></td> </tr> </tbody> </table>		INSURER(S) AFFORDING COVERAGE	NAIC #	INSURER A : Travelers Prop Cas Co of Amer	25674	INSURER B : Charter Oak Fire Insurance Co	25615	INSURER C : Allied World Assurance Co Inc (US)	19489	INSURER D : Indian Harbor Insurance Co	36940	INSURER E :		INSURER F :
INSURER(S) AFFORDING COVERAGE	NAIC #														
INSURER A : Travelers Prop Cas Co of Amer	25674														
INSURER B : Charter Oak Fire Insurance Co	25615														
INSURER C : Allied World Assurance Co Inc (US)	19489														
INSURER D : Indian Harbor Insurance Co	36940														
INSURER E :															
INSURER F :															

COVERAGES **CERTIFICATE NUMBER:** 944100845 **REVISION NUMBER:**

THIS IS TO CERTIFY THAT THE POLICIES OF INSURANCE LISTED BELOW HAVE BEEN ISSUED TO THE INSURED NAMED ABOVE FOR THE POLICY PERIOD INDICATED. NOTWITHSTANDING ANY REQUIREMENT, TERM OR CONDITION OF ANY CONTRACT OR OTHER DOCUMENT WITH RESPECT TO WHICH THIS CERTIFICATE MAY BE ISSUED OR MAY PERTAIN, THE INSURANCE AFFORDED BY THE POLICIES DESCRIBED HEREIN IS SUBJECT TO ALL THE TERMS, EXCLUSIONS AND CONDITIONS OF SUCH POLICIES. LIMITS SHOWN MAY HAVE BEEN REDUCED BY PAID CLAIMS.

INSR LTR	TYPE OF INSURANCE	ADDL INSD	SUBR WVD	POLICY NUMBER	POLICY EFF (MM/DD/YYYY)	POLICY EXP (MM/DD/YYYY)	LIMITS
B	<input checked="" type="checkbox"/> COMMERCIAL GENERAL LIABILITY <input type="checkbox"/> CLAIMS-MADE <input checked="" type="checkbox"/> OCCUR <input checked="" type="checkbox"/> XCU Coverage <input checked="" type="checkbox"/> Contractual Liab GEN'L AGGREGATE LIMIT APPLIES PER: <input type="checkbox"/> POLICY <input checked="" type="checkbox"/> PRO-JECT <input type="checkbox"/> LOC <input type="checkbox"/> OTHER:	Y	Y	Y-630-2J330306-COF-23	3/14/2023	3/14/2024	EACH OCCURRENCE \$ 1,000,000 DAMAGE TO RENTED PREMISES (Ea occurrence) \$ 500,000 MED EXP (Any one person) \$ 10,000 PERSONAL & ADV INJURY \$ 1,000,000 GENERAL AGGREGATE \$ 10,000,000 PRODUCTS - COMP/OP AGG \$ 2,000,000 \$
A	<input checked="" type="checkbox"/> AUTOMOBILE LIABILITY <input checked="" type="checkbox"/> ANY AUTO <input type="checkbox"/> OWNED AUTOS ONLY <input type="checkbox"/> SCHEDULED AUTOS <input checked="" type="checkbox"/> HIRED AUTOS ONLY <input checked="" type="checkbox"/> NON-OWNED AUTOS ONLY	Y	Y	810-9G392756-23-14	3/14/2023	3/14/2024	COMBINED SINGLE LIMIT (Ea accident) \$ 1,000,000 BODILY INJURY (Per person) \$ BODILY INJURY (Per accident) \$ PROPERTY DAMAGE (Per accident) \$ \$
A	<input checked="" type="checkbox"/> UMBRELLA LIAB <input checked="" type="checkbox"/> OCCUR <input type="checkbox"/> EXCESS LIAB <input type="checkbox"/> CLAIMS-MADE <input type="checkbox"/> DED <input checked="" type="checkbox"/> RETENTION \$ 0	Y		ZUP-71N50062-23	3/14/2023	3/14/2024	EACH OCCURRENCE \$ 10,000,000 AGGREGATE \$ 10,000,000 \$
A	<input checked="" type="checkbox"/> WORKERS COMPENSATION AND EMPLOYERS' LIABILITY ANY PROPRIETOR/PARTNER/EXECUTIVE OFFICER/MEMBER EXCLUDED? <input type="checkbox"/> Y <input checked="" type="checkbox"/> N (Mandatory in NH) If yes, describe under DESCRIPTION OF OPERATIONS below		Y	UB-0K639277-23-14-G	3/14/2023	3/14/2024	<input checked="" type="checkbox"/> PER STATUTE <input type="checkbox"/> OTH-ER E.L. EACH ACCIDENT \$ 1,000,000 E.L. DISEASE - EA EMPLOYEE \$ 1,000,000 E.L. DISEASE - POLICY LIMIT \$ 1,000,000
C D	Pollution Liability Contractors Professional and Pollution Liability			0311-7536 PEC2000246	3/14/2023 5/3/2022	3/14/2024 5/3/2023	Each Condition/Agg \$ 5,000,000 Per Claim/Agg \$ 5,000,000

DESCRIPTION OF OPERATIONS / LOCATIONS / VEHICLES (ACORD 101, Additional Remarks Schedule, may be attached if more space is required)
Commercial general liability and automobile policies include a blanket additional insured on a primary and non-contributory basis where required by contract. Umbrella coverage includes additional insureds if provided in the underlying coverage. Umbrella policy is follow form. A separate \$10,000,000 General Aggregate Limit applies on a Per Project basis when required by written contract. 30 days notice of cancellation applies to designated entities. Waiver of subrogation applies per the general liability, automobile and workers compensation policies when required by written contract. Entities listed below are included as additional insured when required by written contract.

CERTIFICATE HOLDER King County DNRP Water and Land Resources Division Hazardous Waste Management Program Attn: Joy Carpine-Cazzanti 201 S. Jackson Street, Suite 5600 Seattle WA 98104	CANCELLATION SHOULD ANY OF THE ABOVE DESCRIBED POLICIES BE CANCELLED BEFORE THE EXPIRATION DATE THEREOF, NOTICE WILL BE DELIVERED IN ACCORDANCE WITH THE POLICY PROVISIONS. AUTHORIZED REPRESENTATIVE 
--	--

Y6302J330306COF23
COMMERCIAL GENERAL LIABILITY

THIS ENDORSEMENT CHANGES THE POLICY. PLEASE READ IT CAREFULLY.

BLANKET ADDITIONAL INSURED
(Includes Products-Completed Operations If Required By Contract)

This endorsement modifies insurance provided under the following:
COMMERCIAL GENERAL LIABILITY COVERAGE PART

PROVISIONS

The following is added to **SECTION II – WHO IS AN INSURED**:

Any person or organization that you agree in a written contract or agreement to include as an additional insured on this Coverage Part is an insured, but only:

- a. With respect to liability for "bodily injury" or "property damage" that occurs, or for "personal injury" caused by an offense that is committed, subsequent to the signing of that contract or agreement and while that part of the contract or agreement is in effect; and
- b. If, and only to the extent that, such injury or damage is caused by acts or omissions of you or your subcontractor in the performance of "your work" to which the written contract or agreement applies. Such person or organization does not qualify as an additional insured with respect to the independent acts or omissions of such person or organization.

The insurance provided to such additional insured is subject to the following provisions:

- a. If the Limits of Insurance of this Coverage Part shown in the Declarations exceed the minimum limits required by the written contract or agreement, the insurance provided to the additional insured will be limited to such minimum required limits. For the purposes of determining whether this limitation applies, the minimum limits required by the written contract or agreement will be considered to include the minimum limits of any Umbrella or Excess liability coverage required for the additional insured by that written contract or agreement. This provision will not increase the limits of insurance described in Section III – Limits Of Insurance.
- b. The insurance provided to such additional insured does not apply to:

- (1) Any "bodily injury", "property damage" or "personal injury" arising out of the providing, or failure to provide, any professional architectural, engineering or surveying services, including:

- (a) The preparing, approving, or failing to prepare or approve, maps, shop drawings, opinions, reports, surveys, field orders or change orders, or the preparing, approving, or failing to prepare or approve, drawings and specifications; and
- (b) Supervisory, inspection, architectural or engineering activities.

- (2) Any "bodily injury" or "property damage" caused by "your work" and included in the "products-completed operations hazard" unless the written contract or agreement specifically requires you to provide such coverage for that additional insured during the policy period.

- c. The additional insured must comply with the following duties:

- (1) Give us written notice as soon as practicable of an "occurrence" or an offense which may result in a claim. To the extent possible, such notice should include:
 - (a) How, when and where the "occurrence" or offense took place;
 - (b) The names and addresses of any injured persons and witnesses; and
 - (c) The nature and location of any injury or damage arising out of the "occurrence" or offense.
- (2) If a claim is made or "suit" is brought against the additional insured:

COMMERCIAL GENERAL LIABILITY

Y6302J330306COF23

- (a) Immediately record the specifics of the claim or "suit" and the date received; and
 - (b) Notify us as soon as practicable and see to it that we receive written notice of the claim or "suit" as soon as practicable.
- (3) Immediately send us copies of all legal papers received in connection with the claim or "suit", cooperate with us in the investigation or settlement of the claim or defense against the "suit", and otherwise comply with all policy conditions.
- (4) Tender the defense and indemnity of any claim or "suit" to any provider of other insurance which would cover such additional insured for a loss we cover. However, this condition does not affect whether the insurance provided to such additional insured is primary to other insurance available to such additional insured which covers that person or organization as a named insured as described in Paragraph 4., Other Insurance, of Section IV – Commercial General Liability Conditions.

5. The following is added to the **DEFINITIONS** Section:

"Incidental medical services" means:

- a. Medical, surgical, dental, laboratory, x-ray or nursing service or treatment, advice or instruction, or the related furnishing of food or beverages; or
- b. The furnishing or dispensing of drugs or medical, dental, or surgical supplies or appliances.

6. The following is added to Paragraph 4.b., **Excess Insurance**, of **SECTION IV – COMMERCIAL GENERAL LIABILITY CONDITIONS**:

This insurance is excess over any valid and collectible other insurance, whether primary, excess, contingent or on any other basis, that is available to any of your "employees" for "bodily injury" that arises out of providing or failing to provide "incidental medical services" to any person to the extent not subject to Paragraph 2.a.(1) of Section II – Who Is An Insured.

K. MEDICAL PAYMENTS – INCREASED LIMIT

The following replaces Paragraph 7. of **SECTION III – LIMITS OF INSURANCE**:

7. Subject to Paragraph 5. above, the Medical Expense Limit is the most we will pay under Coverage C for all medical expenses because of "bodily injury" sustained by any one person, and will be the higher of:

- a. \$10,000; or
- b. The amount shown in the Declarations of this Coverage Part for Medical Expense Limit.

L. BLANKET WAIVER OF SUBROGATION

The following is added to Paragraph 8., **Transfer Of Rights Of Recovery Against Others To Us**, of **SECTION IV – COMMERCIAL GENERAL LIABILITY CONDITIONS**:

If the insured has agreed in a contract or agreement to waive that insured's right of recovery against any person or organization, we waive our right of recovery against such person or organization, but only for payments we make because of:

- a. "Bodily injury" or "property damage" that occurs; or
- b. "Personal and advertising injury" caused by an offense that is committed; subsequent to the execution of the contract or agreement.

M. CONTRACTUAL LIABILITY – RAILROADS

1. The following replaces Paragraph c. of the definition of "insured contract" in the **DEFINITIONS** Section:
 - c. Any easement or license agreement;
2. Paragraph f.(1) of the definition of "insured contract" in the **DEFINITIONS** Section is deleted.

c. Method Of Sharing

If all of the other insurance permits contribution by equal shares, we will follow this method also. Under this approach each insurer contributes equal amounts until it has paid its applicable limit of insurance or none of the loss remains, whichever comes first.

If any of the other insurance does not permit contribution by equal shares, we will contribute by limits. Under this method, each insurer's share is based on the ratio of its applicable limit of insurance to the total applicable limits of insurance of all insurers.

d. Primary And Non-Contributory Insurance If Required By Written Contract

If you specifically agree in a written contract or agreement that the insurance afforded to an insured under this Coverage Part must apply on a primary basis, or a primary and non-contributory basis, this insurance is primary to other insurance that is available to such insured which covers such insured as a named insured, and we will not share with that other insurance, provided that:

- (1) The "bodily injury" or "property damage" for which coverage is sought occurs; and
- (2) The "personal and advertising injury" for which coverage is sought is caused by an offense that is committed;

subsequent to the signing of that contract or agreement by you.

5. Premium Audit

- a. We will compute all premiums for this Coverage Part in accordance with our rules and rates.
- b. Premium shown in this Coverage Part as advance premium is a deposit premium only. At the close of each audit period we will compute the earned premium for that period and send notice to the first Named Insured. The due date for audit and retrospective premiums is the date shown as the due date on the bill. If the sum of the advance and audit premiums paid for the policy period is greater than the earned premium, we will return the excess to the first Named Insured.
- c. The first Named Insured must keep records of the information we need for premium computation, and send us copies at such times as we may request.

6. Representations

By accepting this policy, you agree:

- a. The statements in the Declarations are accurate and complete;
- b. Those statements are based upon representations you made to us; and
- c. We have issued this policy in reliance upon your representations.

The unintentional omission of, or unintentional error in, any information provided by you which we relied upon in issuing this policy will not prejudice your rights under this insurance. However, this provision does not affect our right to collect additional premium or to exercise our rights of cancellation or nonrenewal in accordance with applicable insurance laws or regulations.

7. Separation Of Insureds

Except with respect to the Limits of Insurance, and any rights or duties specifically assigned in this Coverage Part to the first Named Insured, this insurance applies:

- a. As if each Named Insured were the only Named Insured; and
- b. Separately to each insured against whom claim is made or "suit" is brought.

8. Transfer Of Rights Of Recovery Against Others To Us

If the insured has rights to recover all or part of any payment we have made under this Coverage Part, those rights are transferred to us. The insured must do nothing after loss to impair them. At our request, the insured will bring "suit" or transfer those rights to us and help us enforce them.

9. When We Do Not Renew

If we decide not to renew this Coverage Part, we will mail or deliver to the first Named Insured shown in the Declarations written notice of the nonrenewal not less than 30 days before the expiration date.

If notice is mailed, proof of mailing will be sufficient proof of notice.

SECTION V – DEFINITIONS

1. "Advertisement" means a notice that is broadcast or published to the general public or specific market segments about your goods, products or services for the purpose of attracting customers or supporters. For the purposes of this definition:
 - a. Notices that are published include material placed on the Internet or on similar electronic means of communication; and
 - b. Regarding websites, only that part of a website that is about your goods, products or services for the purposes of attracting customers or supporters is considered an advertisement.

THIS ENDORSEMENT CHANGES THE POLICY. PLEASE READ IT CAREFULLY.

BUSINESS AUTO EXTENSION ENDORSEMENT

This endorsement modifies insurance provided under the following:

BUSINESS AUTO COVERAGE FORM

GENERAL DESCRIPTION OF COVERAGE – This endorsement broadens coverage. However, coverage for any injury, damage or medical expenses described in any of the provisions of this endorsement may be excluded or limited by another endorsement to the Coverage Part, and these coverage broadening provisions do not apply to the extent that coverage is excluded or limited by such an endorsement. The following listing is a general coverage description only. Limitations and exclusions may apply to these coverages. Read all the provisions of this endorsement and the rest of your policy carefully to determine rights, duties, and what is and is not covered.

- A. BROAD FORM NAMED INSURED**
- B. BLANKET ADDITIONAL INSURED**
- C. EMPLOYEE HIRED AUTO**
- D. EMPLOYEES AS INSURED**
- E. SUPPLEMENTARY PAYMENTS – INCREASED LIMITS**
- F. HIRED AUTO – LIMITED WORLDWIDE COVERAGE – INDEMNITY BASIS**
- G. WAIVER OF DEDUCTIBLE – GLASS**
- H. HIRED AUTO PHYSICAL DAMAGE – LOSS OF USE – INCREASED LIMIT**
- I. PHYSICAL DAMAGE – TRANSPORTATION EXPENSES – INCREASED LIMIT**
- J. PERSONAL PROPERTY**
- K. AIRBAGS**
- L. NOTICE AND KNOWLEDGE OF ACCIDENT OR LOSS**
- M. BLANKET WAIVER OF SUBROGATION**
- N. UNINTENTIONAL ERRORS OR OMISSIONS**

PROVISIONS

A. BROAD FORM NAMED INSURED

The following is added to Paragraph A.1., **Who Is An Insured**, of SECTION II – COVERED AUTOS LIABILITY COVERAGE:

Any organization you newly acquire or form during the policy period over which you maintain 50% or more ownership interest and that is not separately insured for Business Auto Coverage. Coverage under this provision is afforded only until the 180th day after you acquire or form the organization or the end of the policy period, whichever is earlier.

B. BLANKET ADDITIONAL INSURED

The following is added to Paragraph c. in A.1., **Who Is An Insured**, of SECTION II – COVERED AUTOS LIABILITY COVERAGE:

Any person or organization who is required under a written contract or agreement between you and that person or organization, that is signed and executed by you before the "bodily injury" or "property damage" occurs and that is in effect during the policy period, to be named as an additional insured is an "insured" for Covered Autos Liability Coverage, but only for damages to which

this insurance applies and only to the extent that person or organization qualifies as an "insured" under the Who Is An Insured provision contained in Section II.

C. EMPLOYEE HIRED AUTO

1. The following is added to Paragraph A.1., **Who Is An Insured**, of SECTION II – COVERED AUTOS LIABILITY COVERAGE:

An "employee" of yours is an "insured" while operating an "auto" hired or rented under a contract or agreement in an "employee's" name, with your permission, while performing duties related to the conduct of your business.

2. The following replaces Paragraph b. in B.5., **Other Insurance**, of SECTION IV – BUSINESS AUTO CONDITIONS:

b. For Hired Auto Physical Damage Coverage, the following are deemed to be covered "autos" you own:

- (1) Any covered "auto" you lease, hire, rent or borrow; and
- (2) Any covered "auto" hired or rented by your "employee" under a contract in an "employee's" name, with your

You agree to maintain all required or compulsory insurance in any such country up to the minimum limits required by local law. Your failure to comply with compulsory insurance requirements will not invalidate the coverage afforded by this policy, but we will only be liable to the same extent we would have been liable had you complied with the compulsory insurance requirements.

- (d) It is understood that we are not an admitted or authorized insurer outside the United States of America, its territories and possessions, Puerto Rico and Canada. We assume no responsibility for the furnishing of certificates of insurance, or for compliance in any way with the laws of other countries relating to insurance.

G. WAIVER OF DEDUCTIBLE – GLASS

The following is added to Paragraph D., **Deductible**, of **SECTION III – PHYSICAL DAMAGE COVERAGE**:

No deductible for a covered "auto" will apply to glass damage if the glass is repaired rather than replaced.

H. HIRED AUTO PHYSICAL DAMAGE – LOSS OF USE – INCREASED LIMIT

The following replaces the last sentence of Paragraph A.4.b., **Loss Of Use Expenses**, of **SECTION III – PHYSICAL DAMAGE COVERAGE**:

However, the most we will pay for any expenses for loss of use is \$65 per day, to a maximum of \$750 for any one "accident".

I. PHYSICAL DAMAGE – TRANSPORTATION EXPENSES – INCREASED LIMIT

The following replaces the first sentence in Paragraph A.4.a., **Transportation Expenses**, of **SECTION III – PHYSICAL DAMAGE COVERAGE**:

We will pay up to \$50 per day to a maximum of \$1,500 for temporary transportation expense incurred by you because of the total theft of a covered "auto" of the private passenger type.

J. PERSONAL PROPERTY

The following is added to Paragraph A.4., **Coverage Extensions**, of **SECTION III – PHYSICAL DAMAGE COVERAGE**:

Personal Property

We will pay up to \$400 for "loss" to wearing apparel and other personal property which is:

- (1) Owned by an "insured"; and

- (2) In or on your covered "auto".

This coverage applies only in the event of a total theft of your covered "auto".

No deductibles apply to this Personal Property coverage.

K. AIRBAGS

The following is added to Paragraph B.3., **Exclusions**, of **SECTION III – PHYSICAL DAMAGE COVERAGE**:

Exclusion 3.a. does not apply to "loss" to one or more airbags in a covered "auto" you own that inflate due to a cause other than a cause of "loss" set forth in Paragraphs A.1.b. and A.1.c., but only:

- a. If that "auto" is a covered "auto" for Comprehensive Coverage under this policy;
- b. The airbags are not covered under any warranty; and
- c. The airbags were not intentionally inflated.

We will pay up to a maximum of \$1,000 for any one "loss".

L. NOTICE AND KNOWLEDGE OF ACCIDENT OR LOSS

The following is added to Paragraph A.2.a., of **SECTION IV – BUSINESS AUTO CONDITIONS**:

Your duty to give us or our authorized representative prompt notice of the "accident" or "loss" applies only when the "accident" or "loss" is known to:

- (a) You (if you are an individual);
- (b) A partner (if you are a partnership);
- (c) A member (if you are a limited liability company);
- (d) An executive officer, director or insurance manager (if you are a corporation or other organization); or
- (e) Any "employee" authorized by you to give notice of the "accident" or "loss".

M. BLANKET WAIVER OF SUBROGATION

The following replaces Paragraph A.5., **Transfer Of Rights Of Recovery Against Others To Us**, of **SECTION IV – BUSINESS AUTO CONDITIONS**:

5. Transfer Of Rights Of Recovery Against Others To Us

We waive any right of recovery we may have against any person or organization to the extent required of you by a written contract signed and executed prior to any "accident" or "loss", provided that the "accident" or "loss" arises out of operations contemplated by

COMMERCIAL AUTO

810-9G392756-23-14

such contract. The waiver applies only to the person or organization designated in such contract.

N. UNINTENTIONAL ERRORS OR OMISSIONS

The following is added to Paragraph **B.2., Concealment, Misrepresentation, Or Fraud, of SECTION IV – BUSINESS AUTO CONDITIONS:**

The unintentional omission of, or unintentional error in, any information given by you shall not prejudice your rights under this insurance. However this provision does not affect our right to collect additional premium or exercise our right of cancellation or non-renewal.

THIS ENDORSEMENT CHANGES THE POLICY. PLEASE READ IT CAREFULLY.

BLANKET ADDITIONAL INSURED – PRIMARY AND NON-CONTRIBUTORY WITH OTHER INSURANCE

This endorsement modifies insurance provided under the following:
BUSINESS AUTO COVERAGE FORM


PROVISIONS

- 1. The following is added to Paragraph A.1.c., Who Is An Insured, of SECTION II – COVERED AUTOS LIABILITY COVERAGE:**

This includes any person or organization who you are required under a written contract or agreement between you and that person or organization, that is signed by you before the "bodily injury" or "property damage" occurs and that is in effect during the policy period, to name as an additional insured for Covered Autos Liability Coverage, but only for damages to which this insurance applies and only to the extent of that person's or organization's liability for the conduct of another "insured".

- 2. The following is added to Paragraph B.5., Other Insurance of SECTION IV – BUSINESS AUTO CONDITIONS:**

Regardless of the provisions of paragraph a. and paragraph d. of this part **5. Other Insurance**, this insurance is primary to and non-contributory with applicable other insurance under which an additional insured person or organization is the first named insured when the written contract or agreement between you and that person or organization, that is signed by you before the "bodily injury" or "property damage" occurs and that is in effect during the policy period, requires this insurance to be primary and non-contributory.



**WORKERS COMPENSATION
AND
EMPLOYERS LIABILITY POLICY**

ENDORSEMENT WC 00 03 13 (00) - 001

POLICY NUMBER: UB-0K639277-23-14-G

WAIVER OF OUR RIGHT TO RECOVER FROM OTHERS ENDORSEMENT

We have the right to recover our payments from anyone liable for an injury covered by this policy. We will not enforce our right against the person or organization named in the Schedule. (This agreement applies only to the extent that you perform work under a written contract that requires you to obtain this agreement from us.)

This agreement shall not operate directly or indirectly to benefit any one not named in the Schedule.

SCHEDULE

DESIGNATED PERSON:

DESIGNATED ORGANIZATION:

ANY PERSON OR ORGANIZATION FOR WHICH THE INSURED HAS AGREED BY WRITTEN CONTRACT EXECUTED PRIOR TO LOSS TO FURNISH THIS WAIVER.

Any person or organization for which the employer has agreed by written contract, executed prior to loss, may execute a waiver of subrogation. However, for purposes of work performed by the employer in Missouri, this waiver of subrogation does not apply to any construction group of classifications as designated by the waiver of right to recover from others (subrogation) rule in our manual.

POLICY NUMBER. Y6302J330306COF23

COMMERCIAL GENERAL LIABILITY
ISSUE DATE:

THIS ENDORSEMENT CHANGES THE POLICY. PLEASE READ IT CAREFULLY

**TOTAL GENERAL AGGREGATE LIMIT
DESIGNATED PROJECT(S) – GENERAL
AGGREGATE LIMIT**

This endorsement modifies insurance provided under the following:

COMMERCIAL GENERAL LIABILITY COVERAGE PART

SCHEDULE

Total General Aggregate Limit: \$ 10,000,000

Designated Project(s): EACH "PROJECT" FOR WHICH YOU HAVE AGREED, IN A WRITTEN CONTRACT WHICH IS IN EFFECT DURING THIS POLICY PERIOD, TO PROVIDE A SEPARATE GENERAL AGGREGATE LIMIT, PROVIDED THAT THE CONTRACT IS SIGNED AND EXECUTED BY YOU BEFORE THE "BODILY INJURY" OR "PROPERTY DAMAGE" OCCURS.

(If no entry appears above, information required to complete this endorsement will be shown in the Declarations as applicable to this endorsement.)

- A. The Total General Aggregate Limit stated in the Schedule above is the most we will pay for the sum of all:
 - 1. Medical Expenses under COVERAGE C (SECTION I);
 - 2. Damages under COVERAGE A (SECTION I), except damages because of "bodily injury" or "property damage" included in the "products-completed operations hazard"; and
 - 3. Damages under COVERAGE B (SECTION I) regardless of the number of:
 - a. Insureds;
 - b. Claims made or "suits" brought;
 - c. Persons or organizations making claims or bringing "suits"; or
 - d. Designated "projects" listed in the SCHEDULE above.
- B. For all sums which the insured becomes legally obligated to pay as damages caused by "occurrences" under COVERAGE A (SECTION I), and for all medical expenses caused by accidents under COVERAGE C (SECTION I), which can be attributed only to operations at a single designated "project" shown in the Schedule above:
 - 1. A separate Designated Project General Aggregate Limit applies to each designated "project", and that limit is equal to the amount of the General Aggregate Limit shown in the Declarations.
 - 2. Subject to the Total General Aggregate Limit stated in the Schedule above, the Designated Project General Aggregate Limit is the most we will pay for the sum of all damages under COVERAGE A, except damages because of "bodily injury" or "property damage" included in the "products-completed operations hazard", and for medical expenses under COVERAGE C regardless of the number of:
 - a. Insureds;
 - b. Claims made or "suits" brought; or
 - c. Persons or organizations making claims or bringing "suits".

COMMERCIAL GENERAL LIABILITY

Y6302J330306COF23

- 3. Any payments made under COVERAGE A for damages or under COVERAGE C for medical expenses shall reduce both the Total General Aggregate Limit stated in the Schedule above, and the Designated Project General Aggregate Limit for that designated "project". Such payments shall not reduce the General Aggregate Limit shown in the Declarations nor shall they reduce any other Designated Project General Aggregate Limit for any other designated "project" shown in the Schedule above.
 - 4. The limits shown in the Declarations for Each Occurrence, Damage To Premises Rented To You and Medical Expense continue to apply. However, instead of being subject to the General Aggregate Limit shown in the Declarations, such limits will be subject to both the Total General Aggregate Limit stated in the Schedule above, and the applicable Designated Project General Aggregate Limit.
- C. For all sums which the insured becomes legally obligated to pay as damages caused by "occurrences" under COVERAGE A (SECTION I), and for all medical expenses caused by accidents under COVERAGE C (SECTION I), which cannot be attributed only to operations at a single designated "project" shown in the Schedule above:
- 1. Any payments made under COVERAGE A for damages or under COVERAGE C for medical expenses shall reduce the amount available under the Total General Aggregate Limit stated in the Schedule above and the General Aggregate Limit, or the Products-Completed Operations Aggregate Limit, whichever is applicable; and
 - 2. Such payments shall not reduce any Designated Project General Aggregate Limit.

As respects this Provision C., the limits shown in the Declarations for Each Occurrence, Damage

- To Premises Rented To You and Medical Expense continue to apply.
- D. Part 2. of SECTION III – LIMITS OF INSURANCE is deleted and replaced by the following:
- 2. The General Aggregate Limit is the most we will pay for the sum of:
 - a. Damages under Coverage B; and
 - b. Damages from "occurrences" under COVERAGE A (SECTION I) and for all medical expenses caused by accidents under COVERAGE C (SECTION I) which cannot be attributed only to operations at a single designated "project" shown in the SCHEDULE above.
 - E. When coverage for liability arising out of the "products-completed operations hazard" is provided, any payments for damages because of "bodily injury" or "property damage" included in the "products-completed operations hazard" will reduce the Products-Completed Operations Aggregate Limit, and not reduce the Total General Aggregate Limit stated in the Schedule above, the General Aggregate Limit, or the Designated Project General Aggregate Limit.
 - F. For the purposes of this endorsement the Definitions Section is amended by the addition of the following definition:

"Project" means an area away from premises owned by or rented to you at which you are performing operations pursuant to a contract or agreement. For the purposes of determining the applicable aggregate limit of insurance, each "project" that includes premises involving the same or connecting lots, or premises whose connection is interrupted only by a street, roadway, waterway or right-of-way of a railroad shall be considered a single "project".
 - G. The provisions of LIMITS OF INSURANCE (SECTION III) not otherwise modified by this endorsement shall continue to apply as stipulated.

UMBRELLA

- b. You have paid all premiums due for this policy at the time you make such request;
 - c. You promptly pay the additional premium we charge for the Extended Reporting Period endorsement for this insurance when due. We will determine that additional premium after we have received your request for the Extended Reporting Period endorsement for this insurance. That additional premium is not subject to any limitation stated in the "underlying insurance" on the amount or percentage of additional premium that may be charged for the "extended reporting period" in such "underlying insurance"; and
 - d. That Extended Reporting Period endorsement is issued by us and made a part of this policy.
3. Any Extended Reporting Period endorsement for this insurance will not reinstate or increase the Limits of Insurance or extend the policy period.
 4. Except with respect to any provisions to the contrary contained in Paragraphs 1., 2. or 3. above, all provisions of any option to purchase an "extended reporting period" granted to you in the "underlying insurance" apply to this insurance.

J. INSPECTIONS AND SURVEYS

1. We have the right but are not obligated to:
 - a. Make inspections and surveys at any time;
 - b. Give you reports on the conditions we find; and
 - c. Recommend changes.
2. Any inspections, surveys, reports or recommendations relate only to insurability and the premiums to be charged. We do not make safety inspections. We do not undertake to perform the duty of any person or organization to provide for the health or safety of workers or the public. We do not warrant that conditions:
 - a. Are safe or healthful; or
 - b. Comply with laws, regulations, codes or standards.

K. LEGAL ACTION AGAINST US

1. No person or organization has a right under this insurance:
 - a. To join us as a party or otherwise bring us into a "suit" asking for damages from an insured; or

- b. To sue us on this insurance unless all of its terms have been fully complied with.

2. A person or organization may sue us to recover on an agreed settlement or on a final judgment against an insured. We will not be liable for damages that:
 - a. Are not payable under the terms of this insurance; or
 - b. Are in excess of the applicable limit of insurance.

An agreed settlement means a settlement and release of liability signed by us, the insured and the claimant or the claimant's legal representative.

L. MAINTENANCE OF UNDERLYING INSURANCE

1. The insurance afforded by each policy of "underlying insurance" will be maintained for the full policy period of this Excess Follow-Form And Umbrella Liability Insurance. This provision does not apply to the reduction or exhaustion of the aggregate limit or limits of such "underlying insurance" solely by payments as permitted in Paragraphs 4.a.(1), (2) and (3) of **COVERAGE A – EXCESS FOLLOW-FORM LIABILITY of SECTION I – COVERAGES**. As such policies expire, you will renew them at limits and with coverage at least equal to the expiring limits of insurance. If you fail to comply with the above requirements, Coverage A is not invalidated. However, in the event of a loss, we will pay only to the extent that we would have paid had you complied with the above requirements.
2. The first Named Insured shown in the Declarations must give us written notice of any change in the "underlying insurance" as respects:
 - a. Coverage;
 - b. Limits of insurance;
 - c. Termination of any coverage; or
 - d. Exhaustion of aggregate limits.
3. If you are unable to recover from any "underlying insurer" because you fail to comply with any term or condition of the "underlying insurance", Coverage A is not invalidated. However, we will pay for any loss only to the extent that we would have paid had you complied with that term or condition in that "underlying insurance".

M. OTHER INSURANCE

This insurance is excess over any valid and collectible "other insurance" whether such "other insurance" is stated to be primary, contributing,

excess, contingent or otherwise. This provision does not apply to a policy bought specifically to apply as excess of this insurance.

However, if you specifically agree in a written contract or agreement that the insurance provided to any person or organization that qualifies as an insured under this insurance must apply on a primary basis, or a primary and non-contributory basis, then insurance provided under Coverage A is subject to the following provisions:

1. This insurance will apply before any "other insurance" that is available to such additional insured which covers that person or organization as a named insured, and we will not share with that "other insurance", provided that the injury or damage for which coverage is sought is caused by an "event" that takes place or is committed subsequent to the signing of that contract or agreement by you.
2. This insurance is still excess over any valid and collectible "other insurance", whether primary, excess, contingent or otherwise, which covers that person or organization as an additional insured or as any other insured that does not qualify as a named insured.

N. PREMIUM

1. The first Named Insured shown in the Declarations is responsible for the payment of all premiums and will be the payee for any return premiums.
2. If the premium is a flat charge, it is not subject to adjustment except as provided in Paragraph 4. below.
3. If the premium is other than a flat charge, it is an advance premium only. The earned premium will be computed at the end of the policy period, or at the end of each year of the policy period if the policy period is two years or longer, at the rate shown in the Declarations, subject to the Minimum Premium.
4. Additional premium may become payable when coverage is provided for additional insureds under the provisions of **SECTION II – WHO IS AN INSURED.**

O. PREMIUM AUDIT

The premium for this policy is the amount stated in Item 5. of the Declarations. The premium is a flat charge unless it is specified in the Declarations as adjustable.

P. PROHIBITED COVERAGE – UNLICENSED INSURANCE

1. With respect to loss sustained by any insured in a country or jurisdiction in which we are not licensed to provide this insurance, this insurance does not apply to the extent that insuring such loss would violate the laws or regulations of such country or jurisdiction.
2. We do not assume responsibility for:
 - a. The payment of any fine, fee, penalty or other charge that may be imposed on any person or organization in any country or jurisdiction because we are not licensed to provide insurance in such country or jurisdiction; or
 - b. The furnishing of certificates or other evidence of insurance in any country or jurisdiction in which we are not licensed to provide insurance.

Q. PROHIBITED COVERAGE – TRADE OR ECONOMIC SANCTIONS

We will provide coverage for any loss, or otherwise will provide any benefit, only to the extent that providing such coverage or benefit does not expose us or any of our affiliated or parent companies to:

1. Any trade or economic sanction under any law or regulation of the United States of America; or
2. Any other applicable trade or economic sanction, prohibition or restriction.

R. REPRESENTATIONS

By accepting this insurance, you agree:

1. The statements in the Declarations and any subsequent notice relating to "underlying insurance" are accurate and complete;
2. Those statements are based upon representations you made to us; and
3. We have issued this insurance in reliance upon your representations.

S. SEPARATION OF INSURED

Except with respect to the Limits of Insurance, and any rights or duties specifically assigned in this policy to the first Named Insured shown in the Declarations, this insurance applies:

1. As if each Named Insured were the only Named Insured; and
2. Separately to each insured against whom claim is made or "suit" is brought.

T. WAIVER OR TRANSFER OF RIGHTS OF RECOVERY AGAINST OTHERS TO US

1. If the insured has rights to recover all or part of any payment we have made under this insurance, those rights are transferred to us and the insured must do nothing after loss to impair them. At our request, the insured will bring suit or transfer those rights to us and help us, and with respect to Coverage A, the "underlying insurer", enforce them.

If the insured has agreed in a contract or agreement to waive that insured's right of recovery against any person or organization, we waive our right of recovery against that person or organization, but only for payments we make because of an "event" that takes place or is committed subsequent to the execution of that contract or agreement by such insured.

2. Reimbursement of any amount recovered will be made in the following order:
 - a. First, to any person or organization (including us or the insured) who has paid any amount in excess of the applicable limit of insurance;
 - b. Next, to us; and
 - c. Then, to any person or organization (including the insured and with respect to Coverage A, the "underlying insurer") that is entitled to claim the remainder, if any.
3. Expenses incurred in the process of recovery will be divided among all persons or organizations receiving amounts recovered according to the ratio of their respective recoveries.

U. TRANSFER OF YOUR RIGHTS AND DUTIES UNDER THIS INSURANCE

1. Your rights and duties under this insurance may not be transferred without our written consent except in the case of death of an individual Named Insured.
2. If you die, your rights and duties will be transferred to your legal representative but only while acting within the scope of duties as your legal representative. Until your legal representative is appointed, anyone having proper temporary custody of your property will have your rights and duties but only with respect to that property.

V. UNINTENTIONAL OMISSION OR ERROR

The unintentional omission of, or unintentional error in, any information provided by you which we relied upon in issuing this policy will not prejudice your rights under this insurance. However, this

provision does not affect our right to collect additional premium or to exercise our rights of cancellation or nonrenewal in accordance with applicable insurance laws or regulations.

W. WHEN LOSS IS PAYABLE

If we are liable under this insurance, we will pay for injury, damage or loss after:

1. The insured's liability is established by:
 - a. A court decision; or
 - b. A written agreement between the claimant, the insured, any "underlying insurer" and us; and
2. The amount of the "applicable underlying limit" or "self-insured retention" is paid by or on behalf of the insured.

SECTION VI – DEFINITIONS

A. With respect to all coverages of this insurance:

1. "Applicable underlying limit" means the sum of:
 - a. The applicable limit of insurance stated for the policies of "underlying insurance" in the Schedule Of Underlying Insurance subject to the provisions in Paragraphs 4.a.(1), (2) and (3) of **COVERAGE A – EXCESS FOLLOW-FORM LIABILITY OF SECTION I – COVERAGES**; and
 - b. The applicable limit of insurance of any "other insurance" that applies.

The limits of insurance in any policy of "underlying insurance" will apply even if:

- a. The "underlying insurer" claims the insured failed to comply with any term or condition of the policy; or
 - b. The "underlying insurer" becomes bankrupt or insolvent.
2. "Auto hazard" means all "bodily injury" and "property damage" to which liability insurance afforded under an auto policy of "underlying insurance" would apply but for the exhaustion of its applicable limits of insurance.
 3. "Electronic data" means information, facts or programs stored as or on, created or used on, or transmitted to or from computer software (including systems and applications software), hard or floppy disks, CD-ROMs, tapes, drives, cells, data processing devices or any other media which are used with electronically controlled equipment.
 4. "Event" means an "occurrence", offense, accident, act, error, omission, wrongful act or loss.

- iv. Cooperate with us with respect to coordinating other applicable insurance available to the indemnitee; and
- (b) Provides us with written authorization to:
 - i. Obtain records and other information related to the **suit**; and
 - ii. Conduct and control the defense of the indemnitee in such **suit**.

So long as the above conditions are met, attorneys' fees incurred by us in the defense of that indemnitee, necessary litigation expenses incurred by us and necessary litigation expenses incurred by the indemnitee at our request will be paid as Supplementary Payments as provided under Paragraph 2. Supplementary Payments of SECTION I – COVERAGES of this policy. Notwithstanding the provisions of Paragraph 1. Contractual Liability of SECTION III – EXCLUSIONS of this policy, such payments will not be deemed to be damages for **bodily injury, property damage, environmental damage and emergency response expense** and will not reduce the limits of insurance.

Our obligation to defend an insured's indemnitee and to pay for attorneys' fees and necessary litigation expenses as Supplementary Payments, as provided under Paragraph 2. Supplementary Payments of SECTION I – COVERAGES of this policy, ends when we have used up the applicable limit of insurance in the payment of judgments or settlements; or the conditions set forth above, or the terms of the agreement described in paragraph (6) above, are no longer met.

SECTION II – WHO IS AN INSURED

1. If you are designated in the Declarations as:
 - a. An individual, you and your spouse are insureds, but only with respect to the conduct of a business of which you are the sole owner.
 - b. A partnership or joint venture, you are an insured. Your members, your partners, and their spouses are also insureds, but only with respect to the conduct of your business.
 - c. A limited liability company, you are an insured. Your members are also insureds, but only with respect to the conduct of your business. Your managers are insureds, but only with respect to their duties as your managers.
 - d. An organization other than a partnership, joint venture or limited liability company, you are an insured. Your **executive officers** and directors are insureds, but only with respect to their duties as your officers or directors. Your stockholders are also insureds, but only with respect to their liability as stockholders.
 - e. A trust, you are an insured. Your trustees are also insureds, but only with respect to their duties as trustees.
2. Each of the following is also an insured:
 - a. Your **volunteer workers** only while performing duties related to the conduct of your business, or your **employees**, other than either your **executive officers** (if you are an organization other than a partnership, joint venture or limited liability company) or your managers (if you are a limited liability company), but only for acts within the scope of their employment by you or while performing duties related to the conduct of your business. However, none of these **employees** or **volunteer workers** are insureds for:

(1) **Bodily injury:**

- (a) To you, to your partners or members (if you are a partnership or joint venture), to your members (if you are a limited liability company), to a co-**employee** while in the course of his or her employment or performing duties related to the conduct of your business, or to your other **volunteer workers** while performing duties related to the conduct of your business;
- (b) To the spouse, child, parent, brother or sister of that co-**employee** or **volunteer worker** as a consequence of Paragraph (1)(a) above;
- (c) For which there is any obligation to share damages with or repay someone else who must pay damages because of the injury described in Paragraphs (1)(a) or (1)(b) above; or
- (d) Arising out of his or her providing or failing to provide professional health care services.

(2) **Property damage** to property:

- (a) Owned, occupied or used by,
 - (b) Rented to, in the care, custody or control of, or over which physical control is being exercised for any purpose by

you, any of your **employees, volunteer workers**, any partner or member (if you are a partnership or joint venture), or any member (if you are a limited liability company).
- b. Any person (other than your **employee** or **volunteer worker**), or any organization while acting as your real estate manager.
 - c. Any person or organization having proper temporary custody of your property if you die, but only:
 - (1) With respect to liability arising out of the maintenance or use of that property; and
 - (2) Until your legal representative has been appointed.
 - d. Your legal representative if you die, but only with respect to duties as such. That representative will have all your rights and duties under this policy.
 - e. Any subsidiary, associated, affiliated or allied company or corporation, including subsidiaries thereof, of which you have more than 50% ownership interest at the inception of the **policy period**.
3. Any organization you newly acquire or form, other than a partnership, joint venture or limited liability company, and over which you maintain ownership or majority interest, will qualify as a Named Insured if there is no other similar insurance available to that organization. However:
- a. Coverage under this provision is afforded only until the 90th day after you acquire or form the organization or the end of the **policy period**, whichever is earlier; and

- b. Coverage under this policy does not apply to **bodily injury, property damage, environmental damage or emergency response expense** that took place before you acquired or formed the organization;
- 4. Any person or organization with whom you agree to include as an insured in a written contract or written agreement, but only with respect to **bodily injury, property damage, environmental damage or emergency response expense** arising out of **your work**.
- 5. Any person or organization that has at least a 50% controlling interest in you but only with respect to **bodily injury, property damage, environmental damage or emergency response expense** arising out of their financial control of you.

No person or organization is an insured with respect to the conduct of any current or past partnership, joint venture or limited liability company that is not shown as a Named Insured in the Declarations.

SECTION III – EXCLUSIONS

This insurance does not apply to:

1. Contractual Liability

Bodily injury, property damage, environmental damage or emergency response expense for which the insured is obligated to pay damages by reason of the assumption of liability in a contract or agreement. This exclusion does not apply to liability for damages:

- a. That the insured would have in the absence of the contract or agreement; or
- b. Assumed in a contract or agreement that is an **insured contract**, provided the **bodily injury, property damage, environmental damage or emergency response expense** occurs subsequent to the execution of the contract or agreement. Solely for the purposes of liability assumed in an **insured contract**, reasonable attorneys' fees and necessary litigation expenses incurred by or for a party other than an insured are deemed to be damages because of **bodily injury, property damage, environmental damage or emergency response expense**, provided:
 - (1) Liability to such party for, or for the cost of, that party's defense has also been assumed in the same **insured contract**; and
 - (2) Such attorneys' fees and litigation expenses are for defense of that party against a civil or alternative dispute resolution proceeding in which damages to which this insurance applies are alleged.

2. Criminal Fines, Penalties and Assessments

Any criminal fines, criminal penalties or criminal assessments.

3. Damage to Conveyance

Property damage to any **conveyance** utilized during **transportation**. This exclusion does not apply to **claims** made by third-party carriers for such **property damage** arising from the insured's negligence.

4. Damage to Property



CITY COUNCIL

AGENDA BILL # AB23-0084

**City of Algona
200 Washington Blvd.
Algona, WA 98001**

ITEM INFORMATION

SUBJECT: Ordinance 1223-23, Municipal Code Drug Law Update	Agenda Date: June 26th, 2023		
	Department/Committee/Individual	Created	Reviewed
	Mayor		
	City Administrator		
	City Attorney	x	x
	City Clerk		x
	Finance Dept		
	PW/Utilities		
	Planning Dept		
	Community Services		
Cost Impact:	Police Dept		x
Fund Source:	Finance Committee		
Timeline: 1st review – 6/12/23	Planning Commission		
2nd review – 6/26/23	Civil Service Committee		

Staff Contact: James Schrimpsher, Chief of Police

Attachments: Ordinance 1223-23

SUMMARY STATEMENT:

Zach Lell, City Attorney, prepared this ordinance in coordination with the City Prosecutor and Chief Schrimpsher.

Effective July 1, 2023, provisions of the new legislation prohibits knowingly possessing and knowingly using in a public place a controlled substance and a counterfeit substance. This ordinance amends the current AMC to include this new legislation.

COMMITTEE REVIEW AND RECOMMENDATION:

RECOMMENDED ACTION:

RECORD OF COUNCIL ACTION

<i>Meeting Date:</i>	<i>Action:</i>	<i>Vote:</i>

CITY OF ALGONA, WASHINGTON

ORDINANCE NO. 1223-23

AN ORDINANCE OF THE CITY COUNCIL OF THE CITY OF ALGONA, WASHINGTON, REPEALING AND REPLACING CHAPTER 9.12 AMC DANGEROUS DRUGS; REPEALING CHAPTER 9.16 AMC MARIJUANA; ADOPTING BY REFERENCE THE CURRENT WASHINGTON STATUTES GOVERNING CONTROLLED SUBSTANCES, INCLUDING WITHOUT LIMITATION RECENT STATUTORY AMENDMENTS ADDRESSING THE USE AND POSSESSION IN PUBLIC PLACES OF CONTROLLED SUBSTANCES, DRUG PARAPHERNALIA, DIVERSION AND SENTENCING; PROVIDING FOR SEVERABILITY; DECLARING A PUBLIC EMERGENCY; AND ESTABLISHING AN IMMEDIATE EFFECTIVE DATE.

WHEREAS, the City of Algona protects the public health, safety, and welfare through the adoption by reference and enforcement of numerous Washington criminal statutes, including without limitation applicable provisions of the Uniformed Controlled Substances Act (UCSA) codified at Chapter 69.50 RCW; and

WHEREAS, on February 25, 2021, the Washington Supreme Court issued its decision in *State v. Blake*, 197 Wn.2d 170, 481 P.3d 521 (2021), holding that RCW 69.50.4013(1), the Washington statute that criminalized the possession of a controlled substance without a prescription, exceeded the State’s police power and violated the due process clauses of the Washington and United States Constitutions by creating a strict-liability felony offense; and

WHEREAS, on May 16, 2023, the Washington State Legislature passed, and Governor Inslee subsequently signed, Second Engrossed Second Substitute Senate Bill (2E2SSB) 5536, which permanently addresses the criminality of drug possession and use in Washington in the wake of the Washington Supreme Court’s *State v. Blake* decision; and

WHEREAS, 2E2SSB 5536, the resulting session law for which has been encapsulated as Laws of 2023, Ch. 1, establishes a July 1, 2023 effective date for provisions of the legislation prohibiting knowing possession and knowing use in a public place of a controlled substance and a counterfeit substance; and

WHEREAS, the Algona City Council finds that it is in the interest of the public health, safety and welfare to provide the Algona Police Department with the ability, to the fullest extent of the law, to enforce the prohibitions against knowing possession and knowing public use of controlled and counterfeit substances contained in 2E2SSB 5536, by adopting by reference the pertinent provisions of 2E2SSB 5536 into the Algona Municipal Code (AMC);

WHEREAS, the Algona City Council further finds that in order to protect the public health, public safety, public property, and public peace, it is necessary that the amendments set forth herein be in effect and fully enforceable simultaneously with the above-referenced effective date of 2E2SSB 5536, and therefore that a public emergency exists requiring this ordinance to take effect immediately upon passage;

NOW, THEREFORE, THE CITY COUNCIL OF THE CITY OF ALGONA DO ORDAIN AS FOLLOWS:

Section 1. Repeal and Replacement of Chapter 9.12 AMC. Chapter 9.12 of the Algona Municipal Code is hereby repealed and replaced to provide in its entirety as contained in Exhibit A, attached hereto and incorporated herein by this reference as if set forth in full.

Section 2. Repeal of Chapter 9.16 AMC. Chapter 9.16 of the Algona Municipal Code is hereby repealed in its entirety.

Section 3. Severability. Should any section, paragraph, sentence, clause or phrase of this ordinance, or its application to any person or circumstance, be declared unconstitutional or otherwise invalid for any reason, or should any portion of this ordinance be pre-empted by state or federal law or regulation, such decision or pre-emption shall not affect the validity of the remaining portions of this ordinance or its application to other persons or circumstances.

Section 4. Declaration of Emergency; Effective Date. Based upon the findings set forth above, the City Council hereby declares a public emergency requiring this ordinance to take effect immediately. This ordinance shall accordingly be in full force

and effect immediately upon passage; provided, that the provisions of Section 1 and Section 2 hereof shall take effect on July 1, 2023, concurrently with the above-referenced effective date of 2E2SSB 5536. This ordinance or a summary thereof consisting of the title shall be published in the City's official newspaper.

PASSED BY THE CITY COUNCIL AT A REGULAR MEETING THEREOF THIS _____ DAY OF _____ 2023.

Troy Linnell, Mayor

ATTEST:

Jessica Griess, City Clerk

APPROVED AS TO FORM:

J. Zachary Lell
City Attorney

Filed with the City Clerk:
Passed by the City Council:
Ordinance No.: XXXX-____
Date of Publication:

Exhibit A

Chapter 9.12 DANGEROUS DRUGS

Sections:

9.12.010 Adoption by reference of sections of state statute, Uniform Controlled Substances Act.

9.12.020 Violation of AMC 9.12.010—Penalty.

9.12.030 Adoption by reference of sections of state statute—Legend drugs.

9.12.040 Violation of AMC 9.12.030—Penalty.

9.12.010 Adoption by reference of sections of state statute, Uniform Controlled Substances Act.

The following sections of Chapter 69.50 RCW relating to drugs and other controlled substances, defining crimes and prescribing penalties, are adopted by this reference:

RCW 69.50.101, RCW 69.50.102, RCW 69.50.202, RCW 69.50.203, RCW 69.50.204, RCW 69.50.205, RCW 69.50.206, RCW 69.50.207, RCW 69.50.208, RCW 69.50.209, RCW 69.50.210, RCW 69.50.211, RCW 69.50.212, RCW 69.50.302, RCW 69.50.306, RCW 69.50.307, RCW 69.50.308, RCW 69.50.309, RCW 69.50.401, RCW 69.50.4011, RCW 69.50.4013, RCW 69.50.4014, RCW 69.50.4121, Laws of 2023, ch. 1, § 9,* Laws of 2023, ch. 1, § 10,* RCW 69.50.402, RCW 69.50.403, RCW 69.50.404, RCW 69.50.405, RCW 69.50.406, RCW 69.50.408, RCW 69.50.412, RCW 69.50.500, RCW 69.50.505, RCW 69.50.506, RCW 69.50.509 and RCW 69.50.601.

*As of the date of adoption of this ordinance, Laws of 2023, ch. 1, § 9 (diversion) and Laws of 2023, ch. 1, § 10 (sentencing) have not yet been assigned permanent Revised Code of Washington (RCW) section numbers by the Washington State Code Reviser. The City Clerk and Code Publisher are hereby authorized and directed to update and replace the session law citations set forth in this ordinance with the applicable corresponding RCW section numbers after they have been assigned by the Washington State Code Reviser.

9.12.020 Violation of AMC 9.12.010—Penalty.

Any person convicted under this chapter of violation of any of the provisions adopted in AMC 9.20.010 is guilty of a crime and subject to penalties as prescribed by state law.

9.12.030 Adoption by reference of sections of state statute—Legend Drugs.

The following sections of Chapter 69.41 RCW relating to drugs and other controlled substances, defining crimes and prescribing penalties, are adopted by this reference:

RCW 69.41.010, RCW 69.41.030, RCW 69.41.050, RCW 69.41.300, RCW 69.41.320, and RCW 69.41.350.

9.12.040 Violation of AMC 9.12.030—Penalty.

Any person convicted under this chapter of violation of any of the provisions adopted in AMC 9.20.030 is guilty of a crime and subject to penalties as prescribed by state law.



CITY COUNCIL

AGENDA BILL # AB23-0086

**City of Algona
200 Washington Blvd.
Algona, WA 98001**

ITEM INFORMATION

SUBJECT: ESA 2023 Rate Schedule	Agenda Date: June 26th, 2023		
	Department/Committee/Individual	Created	Reviewed
	Mayor		
	City Administrator		
	City Attorney	x	x
	City Clerk		x
	Finance Dept		
	PW/Utilities		
	Planning Dept		
	Community Services		
Cost Impact:	Police Dept		x
Fund Source:	Finance Committee		
Timeline: 1st review – 6/26/23	Planning Commission		
	Civil Service Committee		

Staff Contact: Jessica Griess, City Clerk

Attachments: 2023 Rate Schedule

SUMMARY STATEMENT:

Environmental Science Associates (ESA) have updated their rates. ESA provides the City with environmental reviews as needed for planning and various projects.

COMMITTEE REVIEW AND RECOMMENDATION:

RECOMMENDED ACTION:

RECORD OF COUNCIL ACTION

<i>Meeting Date:</i>	<i>Action:</i>	<i>Vote:</i>

Environmental Science Associates & Subsidiaries: 2023 Schedule of Fees

I. Personnel Category Rates

Charges will be made at the Category hourly rates set forth below for time spent on project management, consultation or meetings related to the project, field work, report preparation and review, travel time, etc. Time spent on projects in litigation, in depositions and providing expert testimony will be charged at the Category rate times 1.5.

LABOR CATEGORY	BILLING STEP I	BILLING STEP II	BILLING STEP III	BILLING STEP IV	BILLING STEP V	BILLING STEP VI
Senior Principal Consultant	250	279	308	338	367	397
Principal Consultant	202	229	255	282	309	336
Managing Consultant	180	201	223	244	265	286
Senior Consultant	142	161	181	200	220	239
Associate Consultant	128	141	153	165	178	190
Consultant	98	110	122	135	147	159
Project Technician	75	97	119	142	164	186

- (a) The range of rates shown for each staff category reflects ESA staff qualifications, expertise and experience levels. These rate ranges allow our project managers to assemble the best project teams to meet the unique project requirements and client expectations for each opportunity.
- (b) From time to time, ESA retains outside professional and technical labor on a temporary basis to meet peak workload demands. Such contract labor may be charged at regular Employee Category rates.
- (c) ESA reserves the right to revise the Personnel Category Rates periodically to reflect changes in its operating costs.

**PROPOSAL AND CONTRACT
FOR
PROFESSIONAL ENGINEERING SERVICES**

**CITY OF ALGONA
WASHINGTON**

APRIL 2023

G&O Job. No. PR224.67

**GRAY & OSBORNE, INC.
CONSULTING ENGINEERS**

**CONTRACT FOR
PROFESSIONAL ENGINEERING SERVICES**

THIS Contract between the CITY OF ALGONA, Washington, hereinafter called the "Agency"; and GRAY & OSBORNE, INC., Consulting Engineers, Seattle, Washington, hereinafter called the "Engineer".

WITNESSETH:

WITNESSETH THAT, the Agency now finds that it is in need for the engagement of professional engineering services. The purpose of this Contract is to define the scope of work to be performed, the conditions under which it shall be performed, and method of payment for professional engineering services authorized by the Agency.

NOW, THEREFORE, in consideration of the mutual covenants and agreements herein contained, the parties hereto do mutually agree as follows:

ARTICLE 1

EMPLOYMENT OF THE ENGINEER

The Agency, acting pursuant to its vested authority, does hereby engage the Engineer and the Engineer agrees to furnish the engineering services as requested by the Agency in connection with the Comprehensive Flood Hazard Management Plan Update, hereinafter also called the "Project." These services are outlined in this Contract and shall be undertaken upon request by the Agency to the Engineer.

ARTICLE 2

CHARACTER & EXTENT OF ENGINEERING SERVICES

Upon execution of this Contract, and authorization of the Agency to proceed, the Engineer shall provide engineering services more fully described in Exhibit "A."

SPECIAL SERVICES

The Engineer may employ competent professionals to assist in the completion of the work as described as scope of work and budget herein.

The information so secured shall be made available to the Agency and the Engineer for the use and development of the Agency's projects.

ARTICLE 3

SCOPE OF OWNER SERVICES

The AGENCY shall provide or perform the following:

Provide full information as to the Agency's requirements for the Project. Assist the Engineer by placing at his disposal all available information pertinent to the site of the Project, including previous reports, drawings, plats, surveys, utility records, and any other data relative to the Project. Absent specific written direction to the contrary, the Engineer shall be entitled to rely upon the completeness and accuracy of such documentation.

Examine all studies, reports, sketches, estimates, specifications, drawings, proposals, and other documents presented by the Engineer.

ARTICLE 4

COMPENSATION

It is mutually agreed that the Agency will compensate the Engineer for services furnished based on the cost reimbursement method.

The total cost of these services shall not exceed the amount shown in Exhibit "B" without further written authorization by the Agency.

Total compensation is based on the following:

- (a) Cost Ceiling: The total amount of compensation for engineering services as described herein, and as further defined in letters or exhibits to this Contract including profit (fee), out-of-pocket expenses, direct labor costs, direct overhead and indirect overhead shall not exceed the total dollar cost agreed upon, without a formal amendment to this Contract.

- (b) Compensation Determination: Payment for work accomplished is on the basis of the Engineer's fully burdened labor cost plus direct non-salary costs.
 - 1. Fully burdened labor costs are determined by multiplying the hours spent by employees on the project, times the employee's fully burdened billing rate. The fully burdened billing rates are identified on Exhibit "C" and include direct salary cost, overhead, and profit. Overhead includes federal, state, and local taxes; insurance and medical; professional development and education; vacations and holidays; secretarial and clerical work; GIS, CADD,

and computer equipment; owned survey equipment and tools; attendance at non-project-specific public meetings for the purpose of keeping the public informed in regard to infrastructure improvements in the community and how the public will be affected; rent, utilities, and depreciation; office expenses; recruiting; professional services; incentive and retirement; and facilities cost of capital.

- 2. The direct non-salary costs are those costs directly incurred in fulfilling the terms of this Contract including, but not limited to travel, reproduction, supplies and fees for special professional services of outside consultants. If the Engineer is directed to employ special, professional expertise, the Agency will be billed by the Engineer for the special service invoiced amount plus ten percent (10%) for administrative overhead.

Payment of compensation shall be upon submittal to the Agency of a bill by the Engineer at approximate monthly intervals for services rendered during the preceding time period.

The cost records and accounts pertaining to this Contract are to be kept available for inspection by representatives of the Agency for a period of three (3) years after final payment. In the event any audit or inspection identifies any discrepancy in the financial records, the Engineer shall provide clarification and/or make adjustments accordingly.

ARTICLE 5

ADDITIONAL WORK

If during the performance of this contract, or subsequent to completion of the work under this contract, other or additional services other than those previously specified, including but not limited to additions or revisions by the Agency are ordered in writing by the Agency, the Engineer agrees to provide the services and the Agency agrees to compensate the Engineer under the same method of Compensation Determination described herein, to be determined at the time the additional services are ordered. The Engineer agrees not to proceed with the additional services until such time as the costs for the additional services have been approved by the Agency.

ARTICLE 6

PUBLIC RECORDS REQUESTS

The Engineer shall comply with Agency requests for documents which are the result of public records requests made under the Public Records Act. The Agency hereby acknowledges that gathering, copying and transmitting documents requested in this manner is Additional Work and agrees to compensate the Engineer accordingly.

ARTICLE 7

MAJOR REVISIONS

If, after the design has been approved by the Agency, and the Engineer has proceeded with the final design, and has performed work in processing same and the Agency authorizes new or substantially alters the design, the Agency will pay the Engineer a just and equitable compensation as mutually agreed upon by the Agency and the Engineer, or if an agreement cannot be reached within thirty (30) days, the equitable compensation shall be determined by mediators.

ARTICLE 8

COST ESTIMATE

The Agency is herewith advised that the Engineer has no control over the cost of labor, material, and equipment, including the contractors' and suppliers' methods of producing and delivering such goods and services; or over the methods and styles of competitive bidding or market conditions; and, accordingly, the Engineer's cost estimates are made and furnished on the basis of his experience and qualifications and represent only his best judgment as a design professional and within his familiarity with the construction industry, and, as such, the Engineer cannot and does not warrant, in any other manner or style, the accuracy of the cost estimates, nor that the estimates will or will not vary significantly with bids received by or construction costs realized by the Agency.

ARTICLE 9

FACILITIES TO BE FURNISHED BY THE ENGINEER

The Engineer shall furnish and maintain a central office, work space and equipment suitable and adequate for the prosecution of the work that is normal to the functioning of an established operating engineering practice.

ARTICLE 10

OWNERSHIP OF PLANS

All reports, designs, drawings and specifications prepared by the Engineer, as provided under this Contract shall be and do become the property of the Agency upon payment to the Engineer of his compensation as set forth in this Contract. Reuse of any of the instruments of services of the Engineer by the Agency on extensions of this project or on any other project without the written permission of the Engineer shall be at the Agency's risk and the Agency agrees to defend, indemnify and hold harmless the Engineer from all claims, damages and expenses including attorney's fees arising out of such unauthorized reuse of the Engineer's instruments of service by the Agency or by others acting through the Agency.

ARTICLE 11

SEVERABILITY

If any provision of this Contract is held invalid, the remainder of this Contract shall not be affected thereby, if such remainder would then continue to conform to the terms and requirements of the applicable law.

ARTICLE 12

MEDIATION

All claims, disputes and other matters in question between Agency and Engineer shall, in the first instance, be subject to mediation. Either party may notify the other, by certified mail, of the existence of a claim or dispute. If such claim or dispute cannot promptly be resolved by the parties, the Engineer shall promptly contact the Judicial Arbitration and Mediation Service, Inc., or any other recognized mediation service agreed to by the parties, to arrange for the engagement and appointment of a mediator for the purpose of assisting the parties to amicably resolve the claim or dispute. The cost of the mediator shall be borne equally by the parties. The Agency and Engineer further agree to cooperate fully with the appointed mediator's attempt to resolve the claim or dispute, and also agree that litigation may not be commenced, by either party, for a period of ninety calendar days following the receipt by the other party of the written notice of claim or dispute. This mediation provision may be asserted by either party as grounds for staying such litigation.

ARTICLE 13

ASSIGNABILITY

The Engineer shall not assign nor transfer any interest in this Contract without the prior written consent of the Agency.

ARTICLE 14

EQUAL EMPLOYMENT OPPORTUNITY

The Engineer agrees that it will not discriminate against any employee or applicant for employment because of race, religion, color, sex, age or national origin.

The parties hereby incorporate 41 C.F.R. 60-1.4(a)(7); 29 C.F.R. Part 471, Appendix A to Subpart A; 41 C.F.R. 60-300.5(a)11; and 41 C.F.R. 60-741.5(a)6; if applicable.

This contractor and subcontractor shall abide by the requirements of 41 C.F.R. 60-300.5(a) and 41 C.F.R. 741.5(a). These regulations prohibit discrimination against qualified protected veterans, and qualified individuals on the basis of disability,

respectively, and require affirmative action by covered prime contractors and subcontractors to employ and advance in employment qualified protected veterans and qualified individuals with disabilities, respectively.

ARTICLE 15

COVENANT AGAINST CONTINGENT FEES

The Engineer warrants that no person or selling agency has been employed or retained to solicit or secure this Contract upon an agreement or understanding for a commission, percentage, brokerage or contingent fees, excepting bona fide employees. For breach or violation of this warranty, the Agency shall have the right to annul this Contract without liability or in its discretion to deduct from the Contract price or consideration or otherwise recover the full amount of such commission, percentage, brokerage or contingent fee.

ARTICLE 16

SAFETY

The duty and/or Services furnished hereunder by the Engineer, does not include a review of the adequacy of any contractor's safety measures in, on, or near a project construction site. The contractor alone shall have the responsibility and liability thereof, and shall be insured accordingly. Neither the activities of the Engineer, nor the presence of the Engineer's employees at a site, shall relieve the contractor of their obligations, duties, and responsibilities with any health or safety precaution required to ensure the safety of the jobsite.

ARTICLE 17

INDEMNITY AGREEMENT

The Engineer shall hold the Agency harmless from, and shall indemnify the Agency against, any and all claims, demands, actions or liabilities caused by or occurring by reason of any negligent act or omission of the Engineer, its agents, employees or subcontractors, arising out of or in connection with the performance of this Contract.

In those cases where damages have been caused by the concurrent negligence of the Agency and Engineer, its agents, employees or subcontractors the Engineer shall be required to indemnify the Agency for that portion of the damages caused by the negligence of the Engineer, its agents, employees or subcontractors.

The Engineer has no duty to indemnify the Agency where damages were caused by the negligence of the Agency.

ARTICLE 18
INSURANCE

A. Public Liability

The Engineer shall provide evidence of comprehensive Public Liability and Property Damage Insurance which includes but is not limited to, operations of the Engineer, commercial general liability, and blanket limited contractual liability with limits of not less than:

COMPREHENSIVE GENERAL LIABILITY

Bodily Injury & Property Damage: \$1,000,000 each person
\$1,000,000 each occurrence
\$1,000,000 each aggregate

AUTOMOBILE LIABILITY

Bodily Injury: \$1,000,000 each person
\$1,000,000 each occurrence

Property Damage: \$1,000,000 single limit

The Agency shall be named as an additional insured as respects this Contract. In conjunction therewith, the Engineer shall furnish a certificate of such insurance to the Agency at the time of execution of this Contract.

B. Professional Liability

The Engineer shall provide Professional Errors and Omissions Liability Insurance which shall provide coverage for any negligent professional acts, errors or omissions for which the Engineer is legally responsible, with limits of not less than:

PROFESSIONAL ERRORS \$1,000,000 each occurrence
AND

OMISSIONS LIABILITY \$1,000,000 aggregate

The Engineer shall furnish a certificate of such insurance to the Agency at the time of execution of this Contract.

ARTICLE 19

STATUS OF ENGINEER

The Engineer is an independent contractor operating for its own account, and is in no way and to no extent an employee or agent of the Agency. The Engineer shall have the sole judgment of the means, mode or manner of the actual performance of this Contract. The Engineer, as an independent contractor, assumes the entire responsibility for carrying out and accomplishing this Contract.

ARTICLE 20

CERTIFICATION OF ENGINEER

Attached hereto is Exhibit "D" Certification Regarding Debarment, Suspension and Other Responsibility Matters.

ARTICLE 21

CHOICE OF LAW/JURISDICTION/VENUE

This Contract shall be governed as to validity, interpretation, construction and effect, and in all other respects, by the laws of the State of Washington. Jurisdiction of any suit or action arising out of or in connection with this Contract shall be in the State of Washington, and the venue thereof be in the same County as the Agency.

ARTICLE 22

NOTICES

In every case where, under any of the provisions of this Contract or in the opinion of either the Agency or the Engineer or otherwise, it shall or may become necessary or desirable to make, give, or serve any declaration, demand, or notice of any kind or character or for any purpose whatsoever, the same shall be in writing, and it shall be sufficient to either (1) deliver the same or a copy thereof in person to the Mayor, if given by the Engineer, or to the President or Secretary of the Engineer personally, if given by the Agency; or (2) mail the same or a copy thereof by registered or certified mail, postage prepaid, addressed to the other party at such address as may have theretofore been designated in writing by such party, by notice served in the manner herein provided, and until some other address shall have been so designated, the address of the Agency for the purpose of mailing such notices shall be as follows:

CITY OF ALGONA
Attn: Russ Avery
200 Washington Boulevard
Algona, Washington 98001

and the address of the Engineer shall be as follows:

GRAY & OSBORNE, INC.
1130 Rainier Avenue South
Suite 300
Seattle, Washington 98144

ARTICLE 23

ATTORNEY'S FEES

The parties agree that in the event a civil action is instituted by either party to enforce any of the terms and conditions of this Contract, or to obtain damages or other redress for any breach hereof, the prevailing party shall be entitled to recover from the other party, in addition to its other remedies, its reasonable attorney's fees in such suit or action and upon any appeal therefrom.

IN WITNESS WHEREOF, the parties hereto have executed this Contract as of the day and year written below.

ENGINEER: Gray & Osborne, Inc.

AGENCY: City of Algona

By: _____
Michael B. Johnson
(Signature)

By: _____
(Signature)

Name/Title: Michael B. Johnson, P.E., President

Name/Title: _____
(Print)

Date: 4/25/23

Date: _____

"Equal Opportunity/Affirmative Action Employer"

EXHIBIT A

SCOPE OF WORK

CITY OF ALGONA COMPREHENSIVE FLOOD HAZARD MANAGEMENT PLAN UPDATE

The City of Algona is seeking professional services to assist with the planning, modeling, and development of capital projects and management strategies related to the City's flooding issues. The City of Algona last adopted a *Comprehensive Flood Hazard Management Plan* in 1997. Since then, it is believed that the City has provided minimal effort toward completing the projects noted within the last Plan. Gray & Osborne, Inc. will assist the City of Algona with the preparation of an updated *Comprehensive Flood Hazard Management Plan* (Plan). The Tasks described herein are based upon the July 2021 document provided by Department of Ecology titled "*Comprehensive Planning for Flood Hazard management: A Guidebook.*" A detailed Scope of Work is provided below and estimated costs are included in the attached Exhibit B.

Task 1 – Project Management

Provide overall Project management and oversight services to include the following.

- A. Procuring sufficient staff resources to dedicate to the Project.
- B. Preparing and executing Subconsultant Contracts.
- C. Managing and controlling Project budget and schedule.
- D. Managing and providing monthly progress reports and invoices.

Task 2 – Identify Regulatory Programs and Planning Priorities

Gray & Osborne will review which regulatory programs and planning priorities will be incorporated into the Plan. Programs to review include the following.

- A. Regulatory programs (floodplain management codes and ordinances).
- B. Local Plans (Auburn, Salmon Recovery Plans, King County, etc.).
- C. Related programs such as Floodplains by Design.
- D. Community interests such as recreation.

Task 3 – Establish Process for Public and Agency Participation

Gray & Osborne will work with City staff to determine the appropriate task force to involve in planning. Preliminary efforts have included King County, WSDOT, City of Auburn, WDFW, and the citizens of Algona. An advisory committee will be formed and a public participation process shall be set up including a process on how to include populations facing adversity.

Task 4 – Draft Short and Long-Term Goals and Objectives for Flood Hazard Management

Gray & Osborne will work with City staff and the community (citizens, tribes, etc.) to draft short and long-term goals and objectives for flood hazard management which may address the following.

- A. Flood Safety.
- B. Non-Structural Flood Safety.
- C. Ecological Restoration.
- D. Climate Change.
- E. Diversity, Equity, Inclusion, and Environmental Justice.

Task 5 – Inventory and Analysis of Physical Conditions and Other Technical Issues

Gray & Osborne will delineate the planning area, assess existing conditions, and document flood history. In addition, Gray & Osborne will identify current flood problems and will work with Northwest Hydraulic Consultants (NHC) to determine flooding-related concerns downstream of the City limits. The following Subtasks will be conducted.

- A. Collect and compile existing data including GIS information, As-Built Plans, and information from previous surface water modeling and survey efforts. The City did an extensive survey effort in 2010 which included rim and invert elevations and basic ditch cross section information. This information will be utilized to create a Hydraulic Model. This Scope assumes up to 24 hours for additional field survey to supplement existing data, if needed.
- B. Analyze and adjust the subbasins provided in the previous *Flood Hazard Management Plan*, in preparation for the hydrologic Model.

- C. Create an XPSstorm-based Hydrologic/Hydraulic Model. The 25-year and 100-year storm events will be analyzed using the SBUH Method.
- D. Interview operations crews to determine current problem areas in terms of flooding or aging infrastructure, with the end result of a highlighted map to show known problem areas.
- E. Flood history gathered from staff and the previous *Flood Hazard Management Plan* will be documented in the new Plan and reviewed against the modeling analysis provided in Subtask 4.2.
- F. NHC shall initially provide a cursory review of downstream concerns related to the flooding issues associated with the northwest corner of the City.

Task 6 – Set Short and Long-Term Goals and Objectives for Flood Hazard Management

Reviewing the initial goals and objectives, Gray & Osborne will work with City staff to finalize goals and objectives for flood hazard management based upon the work conducted in the previous inventory and Analysis Task.

Task 7 – Determine Need for Strategies and Measures for Flood Hazard Management

Reviewing the existing and future condition assessment, Gray & Osborne will work with City staff to determine potential flood risk management and flood damage reduction actions.

Task 8 – Identify Alternative Strategies and Measures for Flood Hazard Management

In reviewing the goals and objectives for flood hazard management, along with the issues reviewed in the Analysis Task, alternative solutions will be created amongst Gray & Osborne and NHC and then discussed with City staff. Strategies may include developing updated flood hazard information, non-structural alternatives that reduce flood risk and promotes land uses compatible with flooding in flood hazard areas, as well as structural flood damage reduction measures that physically alter drainage patters to reduce flood risk.

Task 9 – Evaluate Alternative Strategies and Measures

The alternatives created in the previous Task will be evaluated and prioritized to determine a preferred solution. The following may be utilized to determine the most appropriate solution to flood related issues.

- A. Technical suitability.
- B. Primary reliance on non-structural measures and ecological restoration.
- C. Environmental impacts or benefits.
- D. Climate change and future conditions.
- E. Historic and archaeological resources.
- F. Consistency with the local Salmon Recovery Plan.
- G. Environmental justice.
- H. Consistency with applicable policies and the goals/objectives of the Plan.
- I. Permits and approvals required.
- J. Cost of implementation including acquisitions, design, permitting, mitigation, project management, construction, and life cycle costs.
- K. Anticipated ongoing inspection, maintenance, and repair needs.

Task 10 – Hold Public Alternative Evaluation Workshop

Gray & Osborne will assist the City in hosting a public workshop to review the alternative solutions selected for the Plan. This Scope of Work assumes one public workshop where a PowerPoint presentation will be provided to interested parties at City Hall.

Task 11 – Develop Strategy and Implementation Approaches for Flood Hazard Management

Once public input has been obtained, the flood hazard management strategy will be created along with implementation approaches. The strategy will include a list of actions, the priority, cost, and timeframe for each preferred solution. Other elements of the strategy may include identifying roles, funding strategies, climate change, partnerships, and/or letters of concurrence from involved parties.

Task 12 – Complete Draft Plan and SEPA Documentation

A draft of the Plan will be compiled which will include a discussion of the goals and objectives, the inventory and analysis of existing and future conditions, alternative strategies, and recommended strategies.

Gray & Osborne will also prepare a non-project SEPA checklist to include within the Appendix of the Plan.

The Plan will be distributed to planning agencies (Ecology, King County, neighboring jurisdictions, WDFW) and the public for review. Any substantial comments will be reviewed and addressed.

Task 13 – Prepare Final Flood Hazard Management Plan

Prepare final version of the Plan based upon staff, public, agency, and council's comments. A final pdf version will be provided to the City upon completion and adoption by Council.

Task 14 – Public Hearing to Adopt Plan

This Scope of Work assumes attendance by Gray & Osborne staff at the final public hearing to adopt the Plan. Staff will be available to answer any final questions the council or public may have.

Task 15 – Quality Assurance/Quality Control (QA/QC)

Gray & Osborne will conduct a Quality Assurance/Quality Control (QA/QC) review of the Plan documents to check accuracy, completeness, and conformance with project criteria. This review will be provided by both project and non-project engineers, experienced in similar Comprehensive Plans. The review comments will be documented and the Plan document will be revised to incorporate these comments.

EXHIBIT B
ENGINEERING SERVICES
SCOPE AND ESTIMATED COST

City of Algona - Flood Hazard Management Plan

Tasks	Principal Hours	Project Manager Hours	Engineer-In-Training Hours	Professional Land Surveyor Hours	Field Survey (Two Person) Hours
1 Project Management		12			
2 ID Regulatory Programs/Planning Priorities		4	2		
3 Establish Process for Public/Agency Participation		4	4		
4 Draft Short and Long-Term Goals for Flood Hazard Management		12	20		
5 Inventory and Analysis of Physical Conditions		35	180	12	24
6 Set Short and Long-Term Goals for Flood Hazard Management		2	2		
7 Determine Need for Strategies/Measures for Flood Hazard Management		8	16		
8 ID Alternative Strategies/Measures for Flood Hazard Management		20	40		
9 Evaluate Alternative Strategies/Measures		16	24		
10 Hold Public Alternative Evaluation Workshop		6	12		
11 Develop Strategy/Implementation Approaches		12	24		
12 Complete Draft Plan and SEPA Documentation		12	40		
13 Prepare Final Plan		8	24		
14 Public Hearing to Adopt the Plan		6	8		
15 QA/QC	8	4	4		
Hour Estimate:	8	161	400	12	24
Fully Burdened Billing Rate Range:*	\$150 to \$245	\$140 to \$245	\$100 to \$180	\$125 to \$200	\$180 to \$310
Estimated Fully Burdened Billing Rate:*	\$210	\$205	\$115	\$190	\$265
Fully Burdened Labor Cost:	\$1,680	\$33,005	\$46,000	\$2,280	\$6,360

Total Fully Burdened Labor Cost: \$ 89,325
 Direct Non-Salary Cost:
 Mileage & Expenses (Mileage @ current IRS rate) \$ 500
 Subconsultant:
 Northwest Hydraulic Consultants \$ 100,000
 Subconsultant Overhead (10%) \$ 10,000

TOTAL ESTIMATED COST: \$ 199,825

* Actual labor cost will be based on each employee's actual rate. Estimated rates are for determining total estimated cost only. Fully burdened billing rates include direct salary cost, overhead, and profit.

EXHIBIT “C”

GRAY & OSBORNE, INC.

**PROFESSIONAL ENGINEERING SERVICES CONTRACT
FULLY BURDENED BILLING RATES*
THROUGH JUNE 15, 2024****

<u>Employee Classification</u>	<u>Fully Burdened Billing Rates</u>		
AutoCAD/GIS Technician/Engineering Intern	\$ 65.00	to	\$175.00
Electrical Engineer	\$125.00	to	\$225.00
Structural Engineer	\$120.00	to	\$220.00
Environmental Technician/Specialist	\$ 95.00	to	\$170.00
Engineer-In-Training	\$100.00	to	\$180.00
Civil Engineer	\$115.00	to	\$180.00
Project Engineer	\$125.00	to	\$185.00
Project Manager	\$140.00	to	\$245.00
Principal-in-Charge	\$150.00	to	\$245.00
Resident Engineer	\$125.00	to	\$190.00
Field Inspector	\$100.00	to	\$185.00
Field Survey (2 Person)***	\$180.00	to	\$310.00
Field Survey (3 Person)***	\$300.00	to	\$425.00
Professional Land Surveyor	\$125.00	to	\$200.00
Secretary/Word Processor***	N/A		

* Fully Burdened Billing Rates include overhead and profit.

** Updated annually, together with the overhead.

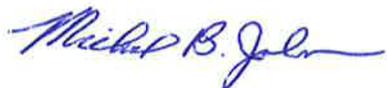
All actual out-of-pocket expenses incurred directly on the project are added to the billing. The billing is based on direct out-of-pocket expenses; meals, lodging, laboratory testing and transportation. The transportation rate is \$0.65 per mile or the current maximum IRS rate without receipt IRS Section 162(a).

*** Administration expenses include secretarial and clerical work; GIS, CADD, and computer equipment; owned survey equipment and tools (stakes, hubs, lath, etc. – Note: mileage billed separately at rate noted); miscellaneous administration tasks; facsimiles; telephone; postage; and printing costs, which are less than \$150.

EXHIBIT “D”

**CERTIFICATION REGARDING DEBARMENT, SUSPENSION,
AND OTHER RESPONSIBILITY MATTERS**

- I. The Engineer, Gray & Osborne, Inc., certifies to the best of its knowledge and belief, that it and its principals:
 - A. Are not presently debarred, suspended, proposed for debarment, declared ineligible, or voluntarily excluded from covered transactions by any federal department or agency;
 - B. Have not within a 3-year period preceding this proposal been convicted of or had a civil judgment rendered against them for commission or fraud or a criminal offense in connection with obtaining, attempting to obtain, or performing a public (federal, state, or local) transaction or contract under a public transaction; violation of federal or state antitrust statutes or commission of embezzlement, theft, forgery, bribery, falsification or destruction of records, making false statements, or receiving stolen property;
 - C. Are not presently indicted for or otherwise criminally or civilly charged by a governmental entity (federal, state, or local) with commission of any of the offenses enumerated in paragraph (I)(B) of this certification; and
 - D. Have not within a 3-year period preceding this application/proposal had one or more public transactions (federal, state, or local) terminated for cause or default.



4/25/23

Michael B. Johnson, P.E., President
Gray & Osborne, Inc.

Date

The Agency may confirm the Engineer’s suspension or debarment status on General Services Administration Excluded Parties List System website: www.epls.gov.



CERTIFICATE OF LIABILITY INSURANCE

Section 11, Item A.

THIS CERTIFICATE IS ISSUED AS A MATTER OF INFORMATION ONLY AND CONFERS NO RIGHTS UPON THE CERTIFICATE HOLDER. THIS CERTIFICATE DOES NOT AFFIRMATIVELY OR NEGATIVELY AMEND, EXTEND OR ALTER THE COVERAGE AFFORDED BY THE POLICIES BELOW. THIS CERTIFICATE OF INSURANCE DOES NOT CONSTITUTE A CONTRACT BETWEEN THE ISSUING INSURER(S), AUTHORIZED REPRESENTATIVE OR PRODUCER, AND THE CERTIFICATE HOLDER.

IMPORTANT: If the certificate holder is an ADDITIONAL INSURED, the policy(ies) must have ADDITIONAL INSURED provisions or be endorsed. If SUBROGATION IS WAIVED, subject to the terms and conditions of the policy, certain policies may require an endorsement. A statement on this certificate does not confer rights to the certificate holder in lieu of such endorsement(s).

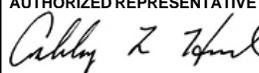
PRODUCER AssuredPartners Design Professionals Insurance Services, LLC 19689 7th Ave NE, Ste 183 PMB #369 Poulsbo WA 98370 License#: 6003745	CONTACT NAME: Allison Barga PHONE (A/C, No, Ext): 360-626-2007 FAX (A/C, No): 360-626-2007 E-MAIL ADDRESS: allison.barga@assuredpartners.com													
	<table border="1"> <thead> <tr> <th>INSURER(S) AFFORDING COVERAGE</th> <th>NAIC #</th> </tr> </thead> <tbody> <tr> <td>INSURER A: The Travelers Indemnity Company of Connecticut</td> <td>25682</td> </tr> <tr> <td>INSURER B: Travelers Property Casualty Company of America</td> <td>25674</td> </tr> <tr> <td>INSURER C: Travelers Casualty and Surety Company</td> <td>19038</td> </tr> <tr> <td>INSURER D:</td> <td></td> </tr> <tr> <td>INSURER E:</td> <td></td> </tr> <tr> <td>INSURER F:</td> <td></td> </tr> </tbody> </table>	INSURER(S) AFFORDING COVERAGE	NAIC #	INSURER A: The Travelers Indemnity Company of Connecticut	25682	INSURER B: Travelers Property Casualty Company of America	25674	INSURER C: Travelers Casualty and Surety Company	19038	INSURER D:		INSURER E:		INSURER F:
INSURER(S) AFFORDING COVERAGE	NAIC #													
INSURER A: The Travelers Indemnity Company of Connecticut	25682													
INSURER B: Travelers Property Casualty Company of America	25674													
INSURER C: Travelers Casualty and Surety Company	19038													
INSURER D:														
INSURER E:														
INSURER F:														

COVERAGES **CERTIFICATE NUMBER:** 1673224292 **REVISION NUMBER:**

THIS IS TO CERTIFY THAT THE POLICIES OF INSURANCE LISTED BELOW HAVE BEEN ISSUED TO THE INSURED NAMED ABOVE FOR THE POLICY PERIOD INDICATED. NOTWITHSTANDING ANY REQUIREMENT, TERM OR CONDITION OF ANY CONTRACT OR OTHER DOCUMENT WITH RESPECT TO WHICH THIS CERTIFICATE MAY BE ISSUED OR MAY PERTAIN, THE INSURANCE AFFORDED BY THE POLICIES DESCRIBED HEREIN IS SUBJECT TO ALL THE TERMS, EXCLUSIONS AND CONDITIONS OF SUCH POLICIES. LIMITS SHOWN MAY HAVE BEEN REDUCED BY PAID CLAIMS.

INSR LTR	TYPE OF INSURANCE	ADDL INSD	SUBR WVD	POLICY NUMBER	POLICY EFF (MM/DD/YYYY)	POLICY EXP (MM/DD/YYYY)	LIMITS
A	<input checked="" type="checkbox"/> COMMERCIAL GENERAL LIABILITY <input type="checkbox"/> CLAIMS-MADE <input checked="" type="checkbox"/> OCCUR <input checked="" type="checkbox"/> OCP/XCU/BFPD <input checked="" type="checkbox"/> Separation Instds GEN'L AGGREGATE LIMIT APPLIES PER: <input type="checkbox"/> POLICY <input checked="" type="checkbox"/> PRO-JECT <input type="checkbox"/> LOC <input type="checkbox"/> OTHER:			6808N74449A	9/10/2022	9/10/2023	EACH OCCURRENCE \$ 1,000,000 DAMAGE TO RENTED PREMISES (Ea occurrence) \$ 300,000 MED EXP (Any one person) \$ 10,000 PERSONAL & ADV INJURY \$ 1,000,000 GENERAL AGGREGATE \$ 2,000,000 PRODUCTS - COMP/OP AGG \$ 2,000,000 \$
A	<input checked="" type="checkbox"/> AUTOMOBILE LIABILITY <input checked="" type="checkbox"/> ANY AUTO <input type="checkbox"/> OWNED AUTOS ONLY <input type="checkbox"/> SCHEDULED AUTOS <input type="checkbox"/> HIRED AUTOS ONLY <input type="checkbox"/> NON-OWNED AUTOS ONLY			BA8P536892	9/10/2022	9/10/2023	COMBINED SINGLE LIMIT (Ea accident) \$ 1,000,000 BODILY INJURY (Per person) \$ BODILY INJURY (Per accident) \$ PROPERTY DAMAGE (Per accident) \$ \$
B	<input checked="" type="checkbox"/> UMBRELLA LIAB <input checked="" type="checkbox"/> OCCUR <input type="checkbox"/> EXCESS LIAB <input type="checkbox"/> CLAIMS-MADE <input type="checkbox"/> DED <input checked="" type="checkbox"/> RETENTION \$ 10,000			CUP8N747012	9/10/2022	9/10/2023	EACH OCCURRENCE \$ 1,000,000 AGGREGATE \$ 1,000,000 \$
A	<input checked="" type="checkbox"/> WORKERS COMPENSATION AND EMPLOYERS' LIABILITY ANY PROPRIETOR/PARTNER/EXECUTIVE OFFICER/MEMBER EXCLUDED? (Mandatory in NH) If yes, describe under DESCRIPTION OF OPERATIONS below		N/A	6808N74449A	9/10/2022	9/10/2023	<input type="checkbox"/> PER STATUTE <input checked="" type="checkbox"/> OTH-ER WA Stop Gap E.L. EACH ACCIDENT \$ 1,000,000 E.L. DISEASE - EA EMPLOYEE \$ 1,000,000 E.L. DISEASE - POLICY LIMIT \$ 1,000,000
C	Professional Liab: Claims Made Pollution Liab: Occurrence Form			105339819	9/10/2022	9/10/2023	\$1,000,000 Per Claim \$1,000,000 Aggregate

DESCRIPTION OF OPERATIONS / LOCATIONS / VEHICLES (ACORD 101, Additional Remarks Schedule, may be attached if more space is required)

CERTIFICATE HOLDER City of Algona 200 Washington Blvd Algona WA 98001	CANCELLATION SHOULD ANY OF THE ABOVE DESCRIBED POLICIES BE CANCELLED BEFORE THE EXPIRATION DATE THEREOF, NOTICE WILL BE DELIVERED IN ACCORDANCE WITH THE POLICY PROVISIONS. AUTHORIZED REPRESENTATIVE 
---	--

THIS ENDORSEMENT CHANGES THE POLICY. PLEASE READ IT CAREFULLY.

BLANKET ADDITIONAL INSURED (ARCHITECTS, ENGINEERS AND SURVEYORS)

This endorsement modifies insurance provided under the following:

COMMERCIAL GENERAL LIABILITY COVERAGE PART

1. The following is added to SECTION II – WHO IS AN INSURED:

Any person or organization that you agree in a "written contract requiring insurance" to include as an additional insured on this Coverage Part, but:

- a. Only with respect to liability for "bodily injury", "property damage" or "personal injury"; and
- b. If, and only to the extent that, the injury or damage is caused by acts or omissions of you or your subcontractor in the performance of "your work" to which the "written contract requiring insurance" applies, or in connection with premises owned by or rented to you.

The person or organization does not qualify as an additional insured:

- c. With respect to the independent acts or omissions of such person or organization; or
- d. For "bodily injury", "property damage" or "personal injury" for which such person or organization has assumed liability in a contract or agreement.

The insurance provided to such additional insured is limited as follows:

- e. This insurance does not apply on any basis to any person or organization for which coverage as an additional insured specifically is added by another endorsement to this Coverage Part.
- f. This insurance does not apply to the rendering of or failure to render any "professional services".
- g. In the event that the Limits of Insurance of the Coverage Part shown in the Declarations exceed the limits of liability required by the "written contract requiring insurance", the insurance provided to the additional insured shall be limited to the limits of liability required by that "written contract requiring insurance". This endorsement does not increase the limits of insurance described in Section III – Limits Of Insurance.

- h. This insurance does not apply to "bodily injury" or "property damage" caused by "your work" and included in the "products-completed operations hazard" unless the "written contract requiring insurance" specifically requires you to provide such coverage for that additional insured, and then the insurance provided to the additional insured applies only to such "bodily injury" or "property damage" that occurs before the end of the period of time for which the "written contract requiring insurance" requires you to provide such coverage or the end of the policy period, whichever is earlier.

2. The following is added to Paragraph 4.a. of SECTION IV – COMMERCIAL GENERAL LIABILITY CONDITIONS:

The insurance provided to the additional insured is excess over any valid and collectible other insurance, whether primary, excess, contingent or on any other basis, that is available to the additional insured for a loss we cover. However, if you specifically agree in the "written contract requiring insurance" that this insurance provided to the additional insured under this Coverage Part must apply on a primary basis or a primary and non-contributory basis, this insurance is primary to other insurance available to the additional insured which covers that person or organizations as a named insured for such loss, and we will not share with the other insurance, provided that:

- (1) The "bodily injury" or "property damage" for which coverage is sought occurs; and
- (2) The "personal injury" for which coverage is sought arises out of an offense committed;

after you have signed that "written contract requiring insurance". But this insurance provided to the additional insured still is excess over valid and collectible other insurance, whether primary, excess, contingent or on any other basis, that is available to the additional insured when that person or organization is an additional insured under any other insurance.

3. The following is added to Paragraph 8., **Transfer Of Rights Of Recovery Against Others To Us**, of **SECTION IV – COMMERCIAL GENERAL LIABILITY CONDITIONS**:

We waive any right of recovery we may have against any person or organization because of payments we make for "bodily injury", "property damage" or "personal injury" arising out of "your work" performed by you, or on your behalf, done under a "written contract requiring insurance" with that person or organization. We waive this right only where you have agreed to do so as part of the "written contract requiring insurance" with such person or organization signed by you before, and in effect when, the "bodily injury" or "property damage" occurs, or the "personal injury" offense is committed.

4. The following definition is added to the **DEFINITIONS** Section:

"Written contract requiring insurance" means that part of any written contract under which you are required to include a person or organization as an additional insured on this Coverage Part, provided that the "bodily injury" and "property damage" occurs and the "personal injury" is caused by an offense committed:

- a. After you have signed that written contract;
- b. While that part of the written contract is in effect; and
- c. Before the end of the policy period.



CITY COUNCIL

AGENDA BILL # AB23-0081

**City of Algona
200 Washington Blvd.
Algona, WA 98001**

ITEM INFORMATION

SUBJECT: Gray & Osborn Proposal - Comprehensive Flood Hazard Management Plan Update	Agenda Date: June 26th, 2023		
	Department/Committee/Individual	Created	Reviewed
	Mayor		
	City Administrator		
	City Attorney		
	City Clerk		
	Finance Dept		
	PW/Utilities		X
	Planning Dept		
	Community Services		
Cost Impact:	Police Dept		
Fund Source:	Finance Committee		
Timeline: 1 st review – 5/22/23	Planning Commission		
2 nd review – 6/12/23	Civil Service Committee		
3 rd review – 6/26/23			

Staff Contact: Russ Avery, Public Works Director

Attachments: Gray & Osborn Proposal

SUMMARY STATEMENT:

The City of Algona last adopted a Comprehensive Flood Hazard Management Plan in 1997. Being over 20 years later, there is a need to update the plan to accurately reflect the flooding challenges of today. Gray & Osborne prepared a proposal to prepare an update plan.

COMMITTEE REVIEW AND RECOMMENDATION:

RECOMMENDED ACTION:

Make a motion to approve the execution of the Flood Management Plan update proposal by Gray and Osborn.

RECORD OF COUNCIL ACTION

<i>Meeting Date:</i>	<i>Action:</i>	<i>Vote:</i>



CITY COUNCIL
AGENDA BILL # AB23-0083

City of Algona
200 Washington Blvd.
Algona, WA 98001

ITEM INFORMATION			
SUBJECT: Ordinance 1222-23, Budget Amendment	Agenda Date: June 26th, 2023		
	Department/Committee/Individual	Created	Reviewed
	Mayor		
	City Administrator		X
	City Attorney		X
	City Clerk		X
	Finance Dept	X	
	PW/Utilities		
	Planning Dept		
	Community Services		
Cost Impact:	Police Dept		
Fund Source:	Finance Committee		
Timeline: 1 st review – 5/22/23	Planning Commission		
2 nd review – 6/12/23	Civil Service Committee		
3 rd review – 6/26/23			
Staff Contact: Jessica Griess, City Clerk; James Schrimpsher, Acting City Administrator			
Attachments: Ordinance 1222-23			
SUMMARY STATEMENT: This budget amendment includes the 5% COLA for the non-uniform union as well as a .5% increase to the City Clerk salary to keep the position at a 5% differential between the clerk and highest subordinate, the elimination of the Public Works Supervisor funds to be reallocated to the Code Enforcement/Permit Tech position, the addition of a Police Office Manager, and the reallocating the Mayor’s benefits to the salary. There is an expected cost savings with the decrease use of Blueline for permitting services.			
COMMITTEE REVIEW AND RECOMMENDATION:			
RECOMMENDED ACTION: Make a motion to approve Ordinance 1222-23.			
RECORD OF COUNCIL ACTION			
<i>Meeting Date:</i>	<i>Action:</i>	<i>Vote:</i>	

To: Mayor Troy Linnell and City Council Members

From: Tara Dunford, CPA

Date: May 22, 2023

Re: Ordinance No. 1222-23 2023 Budget Amendment #1

ATTACHMENTS: Ordinance No. 1222-23; Exhibit A – Proposed Budget Amendment; Exhibit B – Authorized Positions; Exhibit C – Wage Scale

TYPE OF ACTION: Action. Recommended motion: “I move to adopt the attached ordinance 1222-23 amending the 2023 budget as outlined in Exhibits A, B, and C.”

Discussion:

This proposed budget amendment includes the following:

Salaries and Benefits

- Increase non-uniform union salaries by 5% as per approved union contract and increase City Clerk/Treasurer salary by .5% to keep full 5% differential between City Clerk/Treasurer and highest subordinate position. The total cost for 2023 is \$29,400, allocated by fund as follows:
 - General Fund - \$10,000
 - Street Fund - \$6,800
 - Storm Fund - \$7,700
 - Water Fund - \$4,100
 - Sewer Fund - \$800

- Eliminate the Utility Superintendent/PW Supervisor position. Cost savings by fund (for 50% of the year) total \$52,500, allocated across funds as follows:
 - General Fund (\$1,900)
 - Street Fund (\$6,800)
 - Storm Fund (\$38,900)
 - Water Fund (\$4,100)
 - Sewer Fund (\$800)

- Add Code Enforcement Officer/Permit Technician position. The annualized cost of this position is \$105,000, and 50% is proposed to be budgeted in 2023 (\$52,500). This will increase General Fund expenditures but is expected to be nearly offset by a decrease in professional services costs associated with permit review.

- Add a Police Office Manager position. The annualized cost of this position is \$130,000 and 50% is proposed to be budgeted in 2023 (\$65,000). This position would be funded by the General Fund.

- Increase the Mayor’s salary by \$11,000 and remove budgeted benefits costs totaling the same amount. This does not have an impact on the overall budget.

General Fund Operating Expenditures

- Decrease planning professional services by \$36,500 to reflect decreased permit review fees associated with having an in-house Code Enforcement Officer/Permit Technician. The net cost to the City of bringing the permit technician function in house is expected to be \$16,000 in 2023 due to the need to have some overlap and training for the new position.

Summary of Net Increase (Decrease) in Expenditures by Fund:

<u>Fund</u>	<u>Non-Uniform Salaries</u>	<u>Utility Superintendent</u>	<u>Code Enforcement Officer</u>	<u>Police Office Manager</u>	<u>Permitting Professional Services</u>	<u>Total</u>
General	10,000	(1,900)	52,500	65,000	(35,600)	90,000
Street	6,800	(6,800)	-	-	-	-
Storm	7,700	(38,900)	-	-	-	(31,200)
Water	4,100	(4,100)	-	-	-	-
Sewer	800	(800)	-	-	-	-
Total	29,400	(52,500)	52,500	65,000	(35,600)	58,800

CITY OF ALGONA, WASHINGTON

ORDINANCE NO. 1222-23

AN ORDINANCE OF THE CITY OF ALGONA, WASHINGTON, MAKING CERTAIN FINDINGS OF FACT AND AMENDING THE 2023 BUDGET ADOPTED WITH ORDINANCE NO. 1215-22 ON DECEMBER 12, 2022, AND PROVIDING FOR SEVERABILITY, AN EFFECTIVE DATE, AND FOR SUMMARY PUBLICATION BY ORDINANCE TITLE ONLY.

WHEREAS, the Algona City Council adopted the 2023 Budget with Ordinance No. 1215-22 on December 12, 2022; and

WHEREAS, unplanned and unbudgeted expenditures have been identified; and

WHEREAS, the non-uniform union contract was pending settlement at the time the 2022 budget was adopted, therefore salary increases for those positions were excluded from the adopted budget; and

WHEREAS, the City Council has determined that it is in the best interest of the City of Algona to increase the General Fund budget by \$90,000; and

WHEREAS, the City Council has determined that it is in the best interest of the City of Algona to decrease the Stormwater Management Fund budget by \$31,200; and

WHEREAS, the increase in the General Fund expenditure budget will decrease ending fund balance by \$90,000; and

WHEREAS, the decrease in the Stormwater Management Fund budget will increase ending fund balance by \$31,200; and

WHEREAS, the City Council has determined that it is in the best interest of the City of Algona to adopt by ordinance non-uniform union salaries as per the 2023 collective bargaining agreement; and

WHEREAS, the City Council has determined that it is in the best interest of the City of Algona to increase the City Clerk/Treasurer salary by .5%; and

WHEREAS, the City Council has determined that it is in the best interest of the City of Algona to eliminate the Utility Superintendent/PW Supervisor position; and

WHEREAS, the City Council has determined that it is in the best interest of the City of Algona to add a Code Enforcement/Permit Technician position; and

WHEREAS, the City Council has determined that it is in the best interest of the City of Algona to add a Police Office Manager position; and

WHEREAS, the City Council has determined that it is in the best interest of the City of Algona to increase the Mayor's salary from \$24,000 to \$35,000 per year, by reallocating and converting the current funding for the Mayor's medical, dental and vision benefits as salary; and

NOW, THEREFORE, THE CITY COUNCIL OF THE CITY OF ALGONA, WASHINGTON, DO ORDAIN AS FOLLOWS:

Section 1. The above stated recitals are hereby adopted as the council’s findings and reasons for the adoption of this ordinance.

Section 2. The 2023 budget, as adopted with ordinance 1215-22 is hereby amended with an increase of zero dollars to revenues and \$58,500 to expenditures as detailed in the attached exhibit (Exhibit A – Proposed Budget Amendment) and positions are officially authorized as detailed in the attached exhibit (Exhibit B – Authorized Positions) and the wage scale is modified as detailed in the attached exhibit (Exhibit C – Wage Scale).

Section 3. Severability. If any section, sentence, clause or phrase of this ordinance should be held to be invalid or unconstitutional by a court of competent jurisdiction, such invalidity or unconstitutionality shall not affect the validity or constitutionality of any other sentence, clause or phrase of this ordinance.

Section 4. Effective Date. This ordinance, being an exercise of power specifically delegated to the City legislative body, is not subject to referendum, and shall take effect five (5) days after passage and publication of an approved summary thereof consisting of the title.

Passed by the Algona City Council the ____ day of June 2023, and approved by the Mayor, the ____ day of June 2023.

PASSED BY THE CITY COUNCIL AT A REGULAR MEETING THEREOF THIS _____ DAY OF _____ 2023.

Troy Linnell, Mayor

ATTEST:

Jessica Griess, City Clerk

APPROVED AS TO FORM:

J. Zachary Lell
City Attorney

Filed with the City Clerk:
Passed by the City Council:
Ordinance No.: 1222-23
Date of Publication:

EXHIBIT A

2023 Budget Amendment #1

Amending Section 2 of Ordinance 1215-22 and Page 11 of the City of Algona 2023 Budget

Fund	Expenditures		
	Original	Amended	Increase (Decrease)
General	3,196,760	3,286,760	90,000
Drug	2,200	2,200	-
Street	401,900	401,900	-
Rainy Day Fund	-	-	-
Capital Improvement	315,000	315,000	-
Park Impact	-	-	-
General Obligation Bond	319,000	319,000	-
Stormwater Management	358,500	327,300	(31,200)
Water Maintenance	812,950	812,950	-
Sewer Maintenance	1,242,350	1,242,350	-
Water Capital Improvement	564,000	564,000	-
Sewer Capital Improvement	-	-	-
Stormwater Capital Improvement	400,000	400,000	-
Equipment Replacement Fund	126,800	126,800	-
Unemployment Trust	-	-	-
Explorers Program	-	-	-
Total	7,739,460	7,798,260	58,800

Fund	Ending Fund Balance		
	Original	Amended	Increase (Decrease)
General	703,191	613,191	(90,000)
Drug	5,477	5,477	-
Street	14,535	14,535	-
Rainy Day Fund	321,465	321,465	-
Capital Improvement	203,170	203,170	-
Park Impact	172,680	172,680	-
General Obligation Bond	3,003	3,003	-
Stormwater Management	1,724,364	1,755,564	31,200
Water Maintenance	1,199,273	1,199,273	-
Sewer Maintenance	732,154	732,154	-
Water Capital Improvement	318,773	318,773	-
Sewer Capital Improvement	334,470	334,470	-
Stormwater Capital Improvement	96,071	96,071	-
Equipment Replacement Fund	774,700	774,700	-
Unemployment Trust	4,673	4,673	-
Explorers Program	27,415	27,415	-
Total	6,635,414	6,576,614	(58,800)

EXHIBIT B
2023 Budget Amendment #1
Amending Page 12 of the City of Algona 2023 Budget

	Authorized Positions				
	<u>2020 Final</u>	<u>2021 Final</u>	<u>2022 (Amended)</u>	<u>2023 (Original)</u>	<u>2023 (Proposed Amendment)</u>
Administration:					
City Administrator	1	--	--	--	--
City Clerk	1	1	1	1	1
Deputy City Clerk	1	1	1	1	1
Clerical Assistant	1	1	1	1	1
Community Connector	1	1	1	1	1
Code Enforcement Officer/Permit Tech	--	--	--	--	1
Permit Technician	1	--	--	--	--
Total Administration	6	4	4	4	5
Police:					
Police Chief	1	1	1	1	1
Police Clerk	2	1	1	1	1
Police Sergeant	1	1	1	1	1
Police Corporal	--	--	1	1	1
Police Officer	6	6	5	5	5
Police Office Manager	--	--	--	--	1
Reserve Officer	<i>part time</i>	<i>part time</i>	<i>part time</i>	<i>part time</i>	<i>part time</i>
Total Police	10	9	9	9	10
Public Works:					
Public Works Director	1	1	1	1	1
Utility Superintendent	1	1	1	1	--
Utility Worker 2	1	1	1	1	1
Utility Worker 1	2	3	3	3	3
Total Public Works	5	6	6	6	5
City-Wide Total	21	19	19	19	20

EXHIBIT C

2023 Budget Amendment #1

Amending Page 13 of the City of Algona 2023 Budget

Wage Scale

<i>Elected Officials</i>	<u>Annual</u>
Mayor	35,000
Councilmembers	3,600

<i>Non-Represented Full Time Positions</i>	<u>Annual Rates</u>				
	<u>Step A</u>	<u>Step B</u>	<u>Step C</u>	<u>Step D</u>	<u>Step E</u>
Police Chief	132,295				
Public Works Director	106,590				
City Clerk/Treasurer	86,459				
Deputy Clerk/Treasurer	52,336	54,957	57,709	60,591	63,630

<i>Non-Represented Part Time/Temp</i>	<u>Hourly</u>
Police Reserve Officers	34.31
Temp EHM/Court Security	27.85

<i>Represented - Non-Uniform</i>	<u>Annual Rates Per Collective Bargaining Agreement</u>				
	<u>Step A</u>	<u>Step B</u>	<u>Step C</u>	<u>Step D</u>	<u>Step E</u>
Police Clerk	55,224	57,990	60,743	63,787	66,982
Clerical Assistant	52,678	55,307	58,073	60,978	63,731
Community Connector	68,144	71,547	75,130	78,658	82,586
Code Enforcement Officer/Permit Tech	67,826	71,215	74,770	78,506	82,434
Utility Worker 2	65,115	68,407	71,824	75,421	79,197
Utility Worker 1	56,524	59,277	62,237	65,350	68,615

<i>Represented - Uniform</i>	<u>Annual Rates Per Collective Bargaining Agreement</u>				
	<u>Step A</u>	<u>Step B</u>	<u>Step C</u>	<u>Step D</u>	<u>Step E</u>
Police Sergeant	94,908	99,658	104,647	109,875	115,370
Police Corporal	76,743	80,578	84,611	88,842	93,284
Police Office Manager	76,743	80,578	84,611	88,842	93,284
Police Officer	72,399	76,017	79,822	83,813	88,004



CITY COUNCIL

AGENDA BILL # AB23-0078

**City of Algona
200 Washington Blvd.
Algona, WA 98001**

ITEM INFORMATION

SUBJECT: Housing Action Plan	Agenda Date: June 26th, 2023		
	Department/Committee/Individual	Created	Reviewed
	Mayor		
	City Administrator		
	City Attorney		
	City Clerk		x
	Finance Dept		
	PW/Utilities		
	Planning Dept	x	x
	Community Services		
Cost Impact:	Police Dept		
Fund Source:	Finance Committee		
Timeline: 1 st review – 5/8/23	Planning Commission		x
2 nd review – 5/22/23	Civil Service Committee		
3 rd review – 6/12/23			

Staff Contact: Jessica Griess, City Clerk
Attachments: City of Algona Housing Action Plan 2023; Resolution 1257-23

SUMMARY STATEMENT:

The Blueline Group has completed the first draft of the Housing Action Plan for the Council’s review. It has been brought to the Planning Commission who reviewed and recommended it be adopted by the Council.

“The Algona HAP is a single report that defines current and projected community housing needs and recommends the most appropriate strategies and actions to improve housing stock, housing diversity, and affordability to all economic groups. The HAP is the outcome of evaluating housing needs, engaging with the community and stakeholders, and reviewing existing city policy against regional and countywide housing goals and policies. Ultimately, the HAP influences and informs the housing policies of the Algona Comprehensive Plan Housing Element and subsequent city regulations. This document provides further guidance on monitoring and implementing the recommended strategies and actions.” (pg. 5 of the HAP)

COMMITTEE REVIEW AND RECOMMENDATION:

Planning Commission reviewed and recommends the adoption of the HAP.

RECOMMENDED ACTION:

Make a motion to approve Resolution 1257-23.

RECORD OF COUNCIL ACTION

<i>Meeting Date:</i>	<i>Action:</i>	<i>Vote:</i>

City of Algona HOUSING ACTION PLAN

2023



In partnership with
BLUELINE
AN ATWELL COMPANY

ACKNOWLEDGMENTS

The *Housing Action Plan* is the result of many months of dedicated work by the City of Algona staff, City Council, Planning Commission, community stakeholders, members of the public, and the Blueline Group. The Blueline Group honors and appreciates having the privilege of serving Algona's community and expresses deep gratitude for the privilege of performing this vital work.

City Council

- Troy Linnell, Mayor
- Brenna Franco, Mayor Pro-Tem
- Bill Thomas
- Lynda Osborn
- Gordon Cook
- Timothy Fairley

Planning Commission

- James Harper, Chair
- Christopher Gomez, Vice Chair
- Steve Bramson
- Wayne Lindy
- David White



ACKNOWLEDGMENTS

Stakeholder Advisory Group

- David White
- David Heye
- Angel Pele
- Jessica Parker

City Staff

- Jessica Griess, City Clerk, and Treasurer,
- Gary Klein, Community Connector,
- Julie Knauss, Clerical Assistant
- Dana Parker, Deputy Clerk

Blueline Team

- Andy McAndrews, Director of Planning
- Niomi Montes de Oca, Senior Planner
- Caitlin Hepworth, Associate Planner
- Michelle Blankas, Planner II
- Amanda Hunt, Planner II
- Cyrus Oswald, Planner I
- Betty Padgett, Permit Technician
- Rose Vogt, Engineer
- Janelle Ho, Engineer
- Matt Roberts, Engineer
- Breanne Nychuk, Project Engineer

CONTENTS

1 ACKNOWLEDGMENTS

5 PREFACE

- 6 CITY'S MESSAGE
- 6 THE COMMUNITY'S MESSAGE
- 7 THE PEOPLE'S VOICE

9 REPORT ORGANIZATION

- 10 THE PLANNING PROCESS
- 12 LIMITATIONS
- 13 ORGANIZATION OF THIS REPORT

15 PART 01: INTRODUCTION

- 18 WHAT IS A HOUSING ACTION PLAN?
- 19 BRIEF HISTORY AND CONTEXT

21 PART 02: INVESTIGATION & FINDINGS

- 23 SUMMARY OF FINDINGS:
HOUSING NEEDS ASSESSMENT
- 23 SUMMARY OF PUBLIC ENGAGEMENT:
CONNECTING TO PEOPLE
- 25 SUMMARY OF THE REGULATORY REVIEW

27 PART 03: HOUSING TOOLKIT & STRATEGIES

- 28 HOUSING STRATEGY DEVELOPMENT
- 28 STRATEGIES
 - 29 STRATEGY A: SUPPORTING THE QUALITY OF LIFE
 - 31 STRATEGY B: COMMUNITY PRESERVATION
 - 33 STRATEGY C: INCREASE HOUSING OPTIONS
- 35 OUTLINE OF STRATEGIES, GOALS, & ACTIONS
- 37 ACTION SUMMARIES

57 PART 04: IMPLEMENTATION PLAN

- 58 IMPLEMENTATION CONSIDERATIONS
- 61 PROPORTIONALITY AND GAPS IN FUNDING
- 62 IMPLEMENTATION PLAN

71 PART 05: MONITORING PLAN

- 72 MONITORING
- 81 MAINTAINING

83 APPENDICES

- 84 APPENDIX A: GLOSSARY
- 89 APPENDIX B: HOUSING NEEDS ASSESSMENT
- 141 APPENDIX C: PUBLIC ENGAGEMENT SUMMARY
- 207 APPENDIX D: HOUSING POLICY
FRAMEWORK REVIEW
- 247 APPENDIX E: TABLES & FIGURES
- 249 APPENDIX F: REFERENCES



PREFACE

This *2023 Housing Action Plan (HAP)* is made possible by a grant program administered by the Washington State Department of Commerce through the Engrossed Second Substitute House Bill 1923 (2019), commonly referred to as HB 1923. The Bill provides grant funding to conduct municipal research that can guide cities seeking to increase residential building capacity for underserved populations. Algona received grant funding in 2021 under E2SHB 1923 to prepare a housing action plan.

The Algona *HAP* is a single report that defines current and projected community housing needs and recommends the most appropriate strategies and actions to improve housing stock, housing diversity, and affordability for all economic groups. The HAP is the outcome of evaluating housing needs, engaging with the community and stakeholders, and reviewing existing city policy against regional and countywide housing goals and policies. Ultimately, the HAP influences and informs the housing policies of the Algona Comprehensive Plan Housing Element and subsequent city regulations. This document provides further guidance on monitoring and implementing the recommended strategies and actions.

CITY'S MESSAGE

The *2023 HAP* is the City of Algona's tool kit for increasing housing options and affordability in the community, and to help achieve its vision of a more vibrant, inclusive, and equitable future. While Algona seeks to make meaningful changes in the housing market, addressing the broad range of Algona's housing needs will also need the continued participation of Algona's housing and human service partners. Therefore, the *Housing Action Plan* complements the City's collaborations, partnerships, commitments, and plans.

THE COMMUNITY'S MESSAGE

The Algona community wants safe, affordable, high-quality housing that respects the area's history and is mindful of the future. The community wants livable spaces that maintain the housing character and scale that is familiar and loved. Residents intend to treat the most vulnerable as they would treat themselves and avoid geographic divisions between more and less affluent residents. Infrastructure improvements will bring a better quality of life for all. Preserving wetlands and green spaces is imperative for future generations. The community will strive to create beautiful housing that benefits the entire city.



THE PEOPLE'S VOICE



“We have loved ones living in Algona for the past 20 years and are enjoying raising our family here. I would love to see a development of Rambler-style homes be built for young families to afford. I would hate to see apartments built!”


“It’s important to leave green spaces.”




“There’s a lot of character here so I would love to see current homes updated / restored, modernized but still have the feel of the historical homes in the area. But we also need modern homes for people who want that too. I think single and small multi-family housing is what fits the feel of Algona and not large apartments. I’d like to see a plan that can create affordable housing without going five stories up. The south side gets into almost industrial businesses which is right up against and mixed in with residential areas. I’d like to see a downtown area that blends these two so that we can have a downtown area while maintaining a community that’s more about housing and homes.”

“I am financially secure at the moment but have four other people squished into my home because they were displaced due to inability to pay high rent and job losses.”

“I have lived in my Algona home for 20 years and have seen my neighborhood of single-family homes turn into multi-generational households for which the structures and infrastructure were not designed. Many more cars are being parked on the streets, presenting maneuverability challenges to service providers such as waste collectors and delivery drivers. The additional traffic is also hazardous to small children who play in the area. I hope Algona’s housing plan will help with these issues.”



“Young people cannot afford to buy here. We live in a cottage and [would] like to have my adult daughter and 6 year old granddaughter to live in this community.”



“I would like Algona to remain a walking community but it needs more businesses present along 1st Street. Also, enforcement of codes to reduce hoarding, and car collecting.”



REPORT ORGANIZATION

THE PLANNING PROCESS

The City of Algona worked with the community, local stakeholders, and consultants to understand different perspectives of housing needs, barriers, and concerns to prepare the HAP. Algona began the HAP process by conducting the *Housing Needs Assessment (HNA)*. The HNA provides data sourced from government and private entities that evaluates who lives in Algona, the affordability of housing, and the likelihood of residential displacement. Data sources included the American Community Survey, Puget Sound Regional Council, Washington State Office of Financial Management, and Zillow.

THE PLANNING PROCESS

The City of Algona worked with the community, local stakeholders, the Mayor, Planning Commission, City Council, and consultants to understand different perspectives of housing needs, barriers, and concerns to prepare the HAP. Algona began the HAP process by conducting the Housing Needs Assessment (HNA). The HNA provides data sourced from government and private entities that evaluate the demographics and socio-economic mix of Algona residents, the affordability of housing, and the likelihood of residential displacement. Data sources included the American Community Survey, Puget Sound Regional Council, Washington State Office of Financial Management, and Zillow.

The HNA was completed and presented to City Council in June 2022. Once the HNA was completed, the city initiated the public participation process to gain firsthand perspectives of how housing pressures are experienced by residents. A community survey was performed using an online survey tool, SurveyMonkey. Residents of the city were invited to participate between June and August 2022. The survey was distributed through the City’s website and social media accounts. Sixty-seven people responded to fourteen questions about Algona’s existing housing conditions and ways they could be improved.

A second survey was conducted from December 2022 to January 2023 to gather more input from community members. This survey was distributed at the Christmas Tree Lighting event, via fliers at various local businesses, on the city website, and via social media. Forty-seven respondents participated in this survey which had more detailed questions about respondent demographics, the financial burdens of their housing costs, and potential solutions.

A virtual community stakeholder group met on September 2022 and a virtual technical stakeholder group met in October 2022 to discuss the recently issued HNA. Stakeholders were selected based on their history of developing in Algona, familiarity with the development and construction of housing, or active participation in

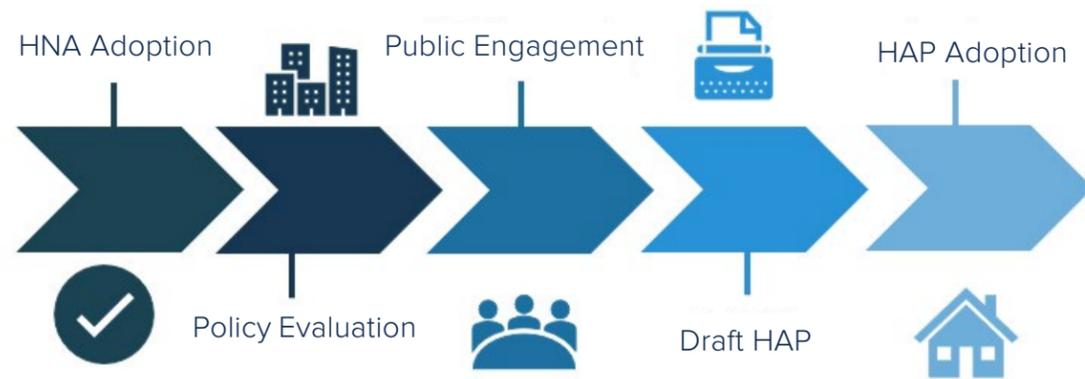
local governance. They provided input on how future development in the city should be encouraged through open discussions. The community and technical stakeholders indicated the importance of preserving the character of the existing housing stock, protecting open spaces and natural areas, and ensuring that infrastructure could support future housing development. Discussions

also explored ways to encourage forms of middle-density housing such as incentives or streamlined permitting for desired housing types. Middle-density housing includes dwelling units such as duplexes, triplexes, fourplexes, townhomes, rowhomes, or cottage homes whose density is greater than a single-family residence but lesser than larger apartment or condominium complexes.

LIMITATIONS

Algona does not act as a housing developer. The *Housing Action Plan* identifies where policy changes and improvements can be made to increase housing in the community but does not change policy directly. The *Housing Action Plan* is a guidance document, meant to help develop the next steps, not for encapsulating strict instructions or limitations upon city housing actions.

FIGURE 1: THE PLANNING PROCESS



ORGANIZATION OF THIS REPORT

The *Housing Action Plan* is broken down into the following components:

Part 1 - Introduction: An overview of the legislative context and local history from which this plan arises.

Part 2 - Investigation and Findings: A summary of data and takeaways from each stage of the *Housing Action Plan*. Summaries include an overview of key information from the Housing Needs Assessment, Public Engagement, and Housing Framework Review process.

Part 3 - Housing Toolkit and Strategies: A list of recommended policies, programs, regulations, and incentives specifically selected based on the community's development pattern, demographics, affordability needs, and characteristics.

Part 4 - Implementation Plan: A summary of steps necessary to implement recommendations of the Housing Toolkit and Strategies section, and how it should be coordinated by the city's staff, partners, and the public. Estimated timelines are included for each action in the Implementation Chart to provide reasonable expectations for how long these actions will take the city to complete.

Part 5 - Monitoring Plan: A table of indicators to be used for monitoring the success of each action recommended by this plan. Data sources are identified to assist the city in tracking progress of the actions.

The *Housing Action Plan* is broken down into the following components:

Appendix A – Glossary: A list of terms and descriptions commonly used throughout the HAP.

Appendix B - Housing Needs Assessment: A report containing key data points on community demographics, employment and income, housing conditions and affordability, and an analysis of the gaps in housing serving different income bands.

Appendix C - Public Engagement Summary: A summary of the public engagement activities, efforts, and feedback generated from the public and stakeholders. The summary includes a description of each engagement event or activity and a synopsis of overarching themes.

Appendix D - Housing Framework Review: A housing policy consistency review identifying gaps between the comprehensive plan, Puget Sound Regional Council (PSRC), and King County policies. The Implementation Evaluation table assesses the effectiveness of current housing policies by understanding the impact 2015 comprehensive plan policies had on housing development between 2015 to 2022. Recommended policy revisions to align with HAP strategies and actions are included.



PART 01 INTRODUCTION

The Puget Sound region is attractive to developers and buyers, as urban centers are close to outdoor amenities and transportation corridors. The region's cities have experienced historic growth over the last 20 years. As a result, housing prices have increased significantly, creating affordability issues. This is particularly true for lower-income households and residents who have called the Pacific Northwest home for generations. As cities struggle to keep pace with growing populations, they witness an increasing number of households being priced out, displaced, or even entering homelessness. The inability to annex new land also creates significant housing strains. Overall, this phenomenon has been coined regionally as the "Housing Crisis".

The City of Algona is no exception to the regional housing crisis mentioned. A third of all households are paying more than 30% of their income on housing expenses, which are considered *cost-burdened* households. Severely cost-burdened households that spend more than 50% of their income on housing amass 13% of the population. Renter households are also affected with 32% of renters being cost-burdened and 10% being severely cost-burdened.

As a reflection of the housing crisis, housing costs have been steadily increasing in

Algona. Since 2015, the median value of a home nearly doubled from \$228,639 to \$453,106 in 2021. Among homeowners, about 16% are cost-burdened and about 14% are severely cost-burdened. In terms of household income, there is a deficit in the availability of homes affordable to moderate, high, and extremely low-income households. Moderate-income households earn 80-100% of the area median income (AMI), high-income households make more than 100% AMI, and extremely low-income households make less than 30% AMI. AMI refers to the household income for the median or middle household of an area. A lack of housing at higher income levels can further drive the cost of housing upward and increase unaffordability across lower-income ranges. The deficiencies identified in this report are anticipated to continue into 2044 without changes to the city's policies and regulations.

With the anticipated population and housing growth in the region, proximity to key industry centers, and an inability to annex new lands within the city's limits, Algona is at a critical point in planning for housing. The city has prioritized the creation of the *2023 Housing Action Plan (HAP)* to ensure that Algona remains a comfortable and community-oriented town whose residents can afford appropriate and desirable shelter for all income ranges.

With the baseline data of the city's current housing needs measured within the HNA and through input from the public, it will be important for the city to monitor the projected growth over the next few years and proactively ensure that the housing needs of current and future populations are met. The HAP creates three strategies to guide decisions regarding the future of housing in Algona:

Strategy A: *Supporting Quality of Life. Improve Algona's standard of living through infrastructure investments and regulation to maintain the aesthetic and character of the town.*

Strategy B: *Community Preservation. Retain the existing residential community through programs and incentives that support cost-burdened or severely cost-burdened households.*

Strategy C: *Increasing Housing Options. Encourage higher-intensity housing where Algona can support it.*

Each strategy will be achieved through a series of actions. These actions are described in *Part 3: Housing Toolkit and Strategies*. Each action is designed to serve cost-burdened households, intracity geographical areas, and vulnerable income level households. An implementation plan and monitoring plan follow the recommended strategies and lay the framework of the city's response to meeting its projected housing needs.

WHAT IS A HOUSING ACTION PLAN?

The *Housing Action Plan* is a list of strategies and actions recommended to help cities meet the changing needs of their communities. To address the housing crisis, the Washington State Legislature passed HB 1923 in 2019. HB 1923 encourages cities planning under the GMA to undertake specific actions to increase residential building capacity and address affordability issues. The state promotes the development of *Housing Action Plans* to outline and define these actions. More specifically HAPs are intended to cover the following topics:

- Determine the current state of housing in the community, anticipate future housing needs, and
- Encourage the construction of additional affordable and market-rate housing that create a greater variety of housing types at prices that are accessible to a greater variety of incomes.
- Include strategies that address the for-profit single-family home market to provide affordable housing, or housing where the occupant is paying no more than 30% of gross income for housing costs, including utilities.

The *Housing Action Plan* contains a review of the community's housing needs and objectives, an evaluation of existing

strategies, and recommendations for Algona-specific solutions. It also sets a policy direction for the city's review of and updates to the comprehensive plan, programs, and regulations that set the stage for housing creation and preservation. ***Algona's Housing Action Plan is comprised of four significant efforts:***

1. EVALUATING HOUSING NEEDS;
2. ENGAGING WITH THE COMMUNITY AND STAKEHOLDERS;
3. REVIEWING EXISTING POLICIES; AND
4. DEVELOPING STRATEGIES GUIDED BY PRINCIPLES DIRECTLY DRAWN FROM WASHINGTON STATE LEGISLATION.

FIGURE 2: HOUSING ACTION PLAN AND THE GMA HOUSING NEEDS



BRIEF HISTORY AND CONTEXT

The City of Algona is a community located in King County about twenty miles southeast of Seattle and eight miles northeast of Tacoma. The city lies at the southeast interchange of State Route 18 and State Route 167 and is bordered by the City of Auburn to the north and east, City of Pacific to the south, and unincorporated area of King County, Lakeland South, to the west.

The Puyallup, Muckleshoot, Duwamish, Cayuse, Umatilla, and Walla Walla peoples inhabited the area where Algona now sits for at least twelve thousand years.¹ Nations of this land, now known as the Puget Sound region, held unique and extensive economic and cultural networks and spoke dialects

of the Puget Sound Salish language. After European colonization, the United States Homestead Act of 1862 permitted settlers to claim land throughout the Western United States, which brought settlers to the northwest area throughout the second half of the 1800s. Disease, violence, and war was brought by colonization and settler inhabitation devastating the sovereign nations, displacing communities, and suppressing cultural practices. Some sovereign nation peoples remain in the Pacific Northwest as does their culture and the lingering generational impacts of colonization. The City of Algona acknowledges that it is built on native land of the sovereign nations.

Agriculture and a strong sense of community considerably influenced Algona's formation. In the mid-1920s a newspaper urged people to move to Algona specifically for the fertile soil and lively Community Club.² Through the 1930s, large farming operations in the Algona area, often operated by Filipino and Japanese residents, grew produce sold in markets in Seattle and Tacoma. Japanese internment in World War II ended this period of successful farming. Following the city's incorporation in 1955, a water district was established, a beautification campaign was launched, and new industries were developed in the city.

Over the last 20 years, the City's population has grown due to expanded job opportunities in production, manufacturing, health care, and retail.³ While the City's economy has shifted over the last century from agriculture to industrial and low-density residential uses, Algona retains its strong sense of community that formed during its agricultural era.⁴

In 1990, the Washington State Growth Management Act (GMA) was implemented to balance regulating growth with protecting environmentally sensitive lands. As a result, cities like Algona are required to plan for future increases in population and the associated needs for services, infrastructure,

and housing. This document presents strategies, an implementation plan, and a monitoring plan to accommodate anticipated population growth and the resulting immediate and future housing needs.



1 Native Land Digital. (2022). <https://native-land.ca/>

2 City of Algona (2020). Algona history. <https://cityofalgona.com/about/algona-history/>

3 Auburn Area Chamber of Commerce. (2022). The City of Algona. <https://www.auburnareawa.org/algonawa#:~:text=Algona%20was%20officially%20incorporated%20on,in%20the%201870s%20and%201880s.>

4 Blueline, City of Algona. (2022). City of Algona Housing Needs Assessment, Appendix B.



PART 02

INVESTIGATION & FINDINGS

This document is the result of the long-term effort to collect and analyze community input, public data, and existing policies of housing in Algona. The following categories were researched:

- Quantitative and qualitative public feedback has been collected capturing a broad cross-section of community opinion.
- Data available from state and national sources were analyzed to determine trends in housing cost, tenure, job availability, and other relevant aspects of the housing market.
- Public policies were researched to discover where current legislation is performing well and where legal gaps remain.
- Finally, strategies were created to fill gaps between the current and projected housing needs of Algona after integrating housing assessment data from the *Housing Needs Assessment* (HNA).

SUMMARY OF FINDINGS

Housing Needs Assessment

The *2022 Housing Needs Assessment* (HNA)¹ demonstrates that due to land constraints, low-density, single-family housing alone cannot meet the goal of 1,219 units by 2044. To meet this need for more housing, Algona must increase its rate of housing production to eight new housing units per year, or 16%, and consider developing more multifamily structures provided the geographic constraints. Additionally, to satisfy requirements under HB 1220, the city must plan for housing to be available to all economic ranges within the city.

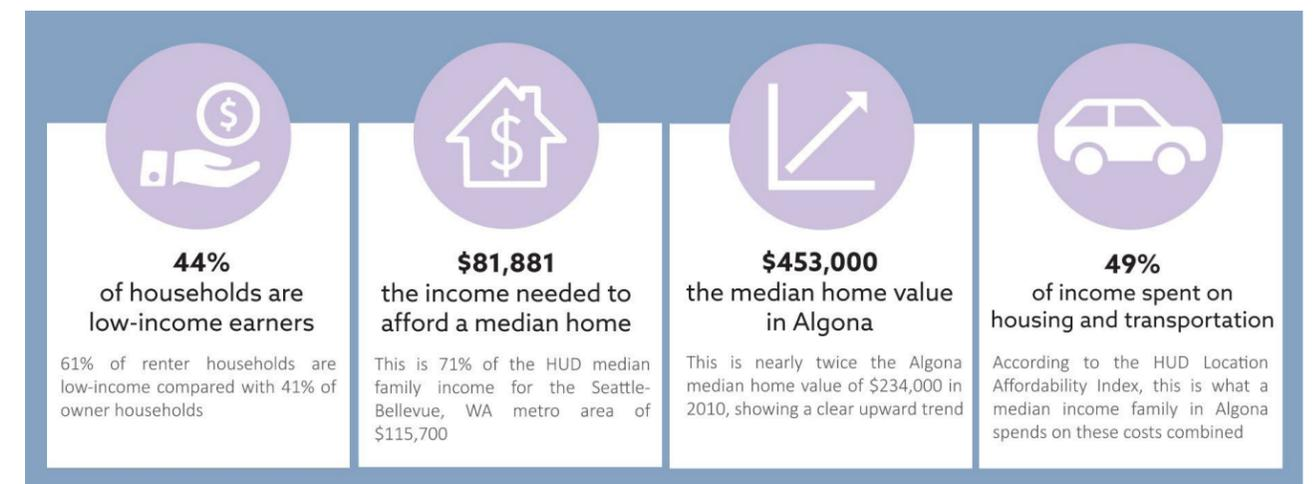
Algona needs housing that is affordable to households in the extremely low, moderate, and high-income groups to prevent displacement of residents in low and very

low-income groups. Further consideration could be placed on developing smaller housing units since 43% of the city's households are comprised of one or two people and only 20% of all houses have two or fewer bedrooms, which could lead to more affordable housing options.

Although there are gaps between the housing Algona has and what it will need, the city has enough vacant or re-developable land to meet the projected need. To best utilize these available lands, Algona will need to adjust zoning and housing policies and regulations to fulfill local needs and encourage diversity of housing types and sizes or provide housing choices that are at or below market rate to meet income needs. The Housing Needs Assessment is included in the HAP under Appendix B.

¹ See Appendix B

FIGURE 3 HOUSING NEEDS SUMMARY



SUMMARY OF PUBLIC ENGAGEMENT

Connecting to People

Algona's development patterns are predominantly single-family residential, which seems to resonate positively with community members who feel that large multiplexes or other forms of high-density housing typically found in urban contexts would disturb both views and change the character of the existing neighborhood through an increase in traffic and parking or in utilities. The community is aware that Algona has limited undeveloped and annexable spaces and places high value on preserving green spaces. The community recognizes the need for greater affordability but is cautious as to how the city will retain its housing character and meet affordability goals.¹

SHARING

Before public engagement began, the Housing Needs Assessment found deficiencies between current housing inventory and predicted future housing demand. The results of this assessment were presented at the Algona Planning Commission in June 2022 and shared with stakeholder groups in Fall 2022. The community was kept informed of the developing HAP and invited to take surveys through tabling at community events, fliers

distributed to local businesses, city staff communication, Facebook page postings, and advertisements in The Town Crier.

LISTENING

A series of meetings in Fall 2022 asked stakeholders to evaluate the recently issued Housing Needs Assessment and share how they thought more housing should be created in Algona. These groups discussed current housing deficits and what aspects of Algona must be preserved in the future. The principal of Alpac Elementary School was interviewed similarly. An initial survey was distributed, largely over Facebook, to community members over the summer of 2022 to collect perspectives on housing issues and solutions. After this first poll, a second survey was conducted over the winter to reach a more diverse audience, whose opinions had not been captured in the first survey effort.

EXPLORATION

Housing policies that could help close future residential gaps in Algona were identified for further community discussion including but not limited to:

- Codifying pre-approved accessory dwelling unit (ADU) plans and reducing parking

requirements to potentially streamline development permitting. ADUs are smaller, independent residential dwelling units located on the same lot as a stand-alone single-family residence.

- Preserving existing affordable units through rehabilitation programs, housing resource programs, transfer of development rights, and historic preservation programs.
- Encouraging a diversity of housing types that would increase density from single-family homes, such as cottage housing, triplexes, and fourplexes.
- Codifying incentives for developers to increase affordability either through affordable unit percentage requirements, density incentives, or waiving impact fees.

STRATEGIZING

Strategies explored to alleviate pressure on Algona's housing market were shared with stakeholder groups. Stakeholders were the most excited about small lot permitting, density bonuses for clustered single-family home projects, and accessory dwelling unit predesigns. Generally, programs that could interfere with current infrastructure levels of service, such as lower parking requirements and density bonuses, raised concerns among group members.

Disclaimers

How Accurate is the Information?

Two survey efforts were undertaken to collect information about Algona's housing characteristics. The first housing survey was designed to gather respondent profiles and their opinion on Algona's housing characteristics. Due to grant funding limitations and limited access to underserved community members, these surveys cannot be interpreted as statistically significant. The first survey was limited by small sample size, likely response and non-response bias, and several survey design issues including rating sequence inconsistencies, lack of non-applicable options, and frequent obvious gaps in answer options. The sample group who responded to this survey was older, whiter, and more affluent than the general population of Algona. The small size of some demographic groups within the sample, such as renters and BIPOC, makes extrapolation past the sample demographics inaccurate. The significance of this first survey is limited to the sample population it reached.

¹ See Appendix B

SUMMARY OF THE REGULATORY REVIEW

The HAP is required to review the community's housing needs and objectives and evaluate existing policies, plans, regulations, and strategies. This evaluation is key to understanding gaps in current housing approaches. The Housing Policy Framework Review for Algona contains findings that helped inform the development of the actions. Existing housing policies were evaluated by planned housing types and the number of units developed, achievement of goals and policies, and linkage to the HNA. The following summary is intended to be high-level takeaways from the Housing Framework Review, located in Appendix D.

Growth Target Evaluation

This *Housing Action Plan* has been developed to meet the 2044 housing target of 170 additional units from 2021 King County Buildable Lands Report. As of the Spring of 2023, the State and County are in the process of finalizing updated growth targets for municipal jurisdictions which should be used to inform the next Comprehensive Plan Update.

¹ See Appendix B

Several data points were evaluated to see if the city is on track to meet its housing need projection. The city added a yearly average of three housing units from 2010 to 2022. To meet the growth target, the city will need to add eight housing units per year through 2044. This projection not only demonstrates a need for considerably more additional housing units but also highlights the significant growth for which the City of Algona should plan. About 59% of undeveloped or re-developable residential land is zoned for lower density or single-family development (maximum density of six units per acre) and the remaining 41% is zoned for higher density or multi-family development (maximum density of 12 units per acre). If fully developed, this could result in up to 157 single-family units and 109 multi-family units for a total of 266 units meeting the target goal of 170 additional housing units.¹

Existing and future housing needs were also evaluated through this effort. More affordable units are needed for all income levels, especially for moderate and above median income and extremely low-income households.

Policy Evaluation

The city's *2015 Comprehensive Plan* housing policies were analyzed for consistency with current countywide and regional policies. Gaps and partial gaps within those housing policies were identified and addressed in the Housing Policy Framework Review of this *Housing Action Plan*. This policy evaluation resulted in recommendations that attempt to reduce cost barriers to residential development, support racial equity in planning, prevent community displacement, increase access to nearby amenities and transit centers, and increase opportunities for middle-density housing such as townhomes, duplexes, triplexes, or cottage homes at every income level.

Implementation Evaluation

Understanding the effectiveness of the current city housing policies and the impacts of the 2015 Comprehensive Plan on housing development over the last seven years is critical to the efforts of the *Housing Action Plan*. Knowing the extent of success and failures of each policy will allow the city to modify current policies or craft new policies to achieve the city's 2044 housing targets. Policies listed in the 2015 Comprehensive Plan Housing Element chapter are identified, along with their implementation status, success indicators, and measurable outcomes in the Implementation Evaluation table. Recommendations to enhance policy success or realign policies with this *Housing Action Plan*, such as policy adjustments or code amendments, are also provided in the table. The Implementation Evaluation table is available in *Appendix D: Housing Framework Review*.



PART 03

HOUSING TOOLKIT & STRATEGIES

HOUSING STRATEGY DEVELOPMENT

The *Housing Action Plan* has been developed to provide three strategies aimed at supporting quality of life, community preservation, and increasing housing options. Each strategy is anchored in a guiding principle inspired by the lived experiences shared by the community through the engagement process. Each strategy drives two primary goals, which serve as the categorical parameters for the recommended actions. As a part of the implementation, actions are categorized according to the types of practical challenges that city staff and applicants face during the development review. Some goals have additional actions to broaden the scope of feasible solutions. Implementation is discussed further in *Part 4: Implementation Plan*.

STRATEGIES

The following is a summary of the three strategies, each with goals and actions that have the most potential for success given the community's unique needs, physical characteristics, and existing regulations. The resulting actions do not work in isolation. Instead, multiple actions work together to encourage types of housing development with the greatest need.

STRATEGY A

Supporting the Quality of Life

Guiding Principle: *Improve Algona's standard of living through infrastructure investments and regulation to maintain the aesthetic and character of the town*

The City of Algona, along with the surrounding region, can expect a significant population increase over the next twenty years, about 14% for the city. The city plans to accommodate the growth and shifts in the type of housing stock needed to meet demand. Algona must plan for about 170 net units in the next 20 years to accommodate the expected town population.¹ Faced with this growth, resources must be committed to maintaining the characteristics of Algona that residents love.

Residents today are satisfied with the quality of their homes and enjoy the small-town aesthetic of Algona. Increased density will potentially change the types of housing offered. However, the housing character can be protected through regulations such as design guidelines, zoning laws, and land development regulations.

The existing housing stock is aging, with more than 80% of the housing units built before 2000.² Preservation and rehabilitation

programs could help preserve both the affordability of these units- which will require increased maintenance costs over time- and the aesthetic character of Algona which is driven by these older units.

Algona's geographical location in a valley creates several opportunities and constraints. This topography fostered the agricultural productivity that influenced the town's formation and forms the wetlands that the community enjoys today. However, this same topography lends itself to stormwater conveyance issues, periodic flooding, and expanding wetland areas. As the city continues to develop, improving the quality of life in the city by addressing infrastructure issues must occupy a high priority.

Increased population puts additional strain on city infrastructure. The community is already feeling the strain through congested roads, limited parking, and pedestrian safety from a lack of sidewalks. With a large influx of development anticipated, policies that aid in strategic infrastructure investment can help alleviate these looming issues. New neighbors should not lower the area's quality of life, and smart development regulations in Algona can improve the levels of service enjoyed by all Algona community members.

GOAL 1

Evaluate the impacts of higher-density development on the existing infrastructure designed for lower-density housing. Prioritize sustainable funding of key infrastructure improvements needed to support future capacity.

- Action A.1.1 Parking Study Requirements
- Action A.1.2 Performance Zoning
- Action A.1.3 Interjurisdictional Cooperation
- Action A.1.4 Strategic Infrastructure Investments

GOAL 2

Preserve the City's existing housing aesthetic and architectural characteristics while exploring opportunities to build with higher density.

- Action A.2.1 Expand Design Guidelines
- Action A.2.2 Preservation and Rehabilitation
- Action A.2.3 Reduce Minimum Lot Sizes
- Action A.2.4 Upzoning
- Action A.2.5 Infill Development
- Action A.2.6 Further Develop the City's Code Enforcement Program



¹ King County. (2021). 2021 King County Urban Growth Capacity Report. King County.

² See Appendix B.

STRATEGY B

Community Preservation

Guiding Principle: Retain the existing residential community through programs and incentives that support cost-burdened or severely cost-burdened households.

The Puget Sound Regional Council's displacement risk map places Algona as a jurisdiction at moderate risk of community displacement.¹ As demand for the Algona Housing market increases, vulnerable populations in the community may be pressured out of town by rising costs. The City of Algona is committed to ensuring that the existing community can choose to stay rooted in place.

There is a demand for affordable housing units in Algona for extremely low (less than 30% AMI), moderate (80-100% AMI), and above (greater than 100% AMI) area median income households. When households with incomes over 80% AMI cannot find housing affordable to them, they occupy the housing stock for people with lower incomes. Currently, there is about a 250-unit surplus of housing affordable to low-income (50%-80% AMI) and very low-income (30-50% AMI) households and a demand for 460 units among the remaining income levels.² This

surplus can absorb some of the demand for housing affordable to households with over 80% AMI. However, as the population increases, there will be less housing to buffer this demand, placing greater pressure on all levels of the housing market. The entire community that lives in Algona today may feel a cascading pressure through higher costs of housing in the city. For this reason, creating policies that maintain the existing residential community is essential.

Resources that help current residents keep their homes are crucial to community preservation. Alternative homeowner models can help shield residents from large swings in housing costs, as can local housing funds, foreclosure resources, and tenant protections. In the event a member of the community needs more support or may be on the verge of homelessness, making sure they have a soft place to land is also instrumental to maintaining a sense of community. Temporary emergency housing can help fill this niche.

As housing demand increases, making sure housing is available for the next generation is key to community preservation. If the next generation of Algona residents cannot find

affordable housing, they will leave the city and take some of the town's character with them. Continuing to develop housing for every income level will help the community exist in perpetuity.

GOAL 1

Keep the existing community rooted.

- Action B.1.1: Alternative Homeowner Models
- Action B.1.2: Foreclosure Resources
- Action B.1.3: Local Housing Fund
- Action B.1.4: Tenant Protections
- Action B.1.5: Temporary Emergency Housing

GOAL 2

Grant the next generation the opportunity to live in Algona by ensuring affordable homes are available for every income level.

- Action B.2.1: Local Programs to Help Build Missing Middle Housing
- Action B.2.2 Subarea Plans
- Action B.2.3 Transfer of Development Rights for Affordable Housing
- Action B.2.4 Public Land for Affordable Housing



¹ See Appendix B.

² See Appendix B.

STRATEGY C

Increase Housing Options

Guiding Principle: Encourage higher-intensity housing where Algona can support it.

The population of Algona has been growing and will likely continue to do so. However, the number of housing units produced has slowly leveled off. From 2000 to 2010, 140 housing units were produced. From 2010 to 2020, only thirty units were produced. The projected housing target for Algona in 2044 is 1,219 housing units, 170 units more than what currently exists in the city. This need for more housing has been mirrored by increasing home values. From 2010 to 2015, the cost of homes in Algona slowly decreased, yet after 2015 their value increased dramatically and far outpaced increases in the area median income.¹ As the region continues to see population growth and as the market continues to influence the cost of housing, Algona should encourage housing construction at a pace that will not further exacerbate increases in housing costs. Housing construction should be encouraged, not only for single-family residences but for multi-family units as well. Encouraging infill development, making more flexible single-family development regulations, and clarifying

requirements for mixed-use buildings are some of the actions that may lower barriers to housing development within Algona.

Homeownership is important, households in Algona own their homes far more than the county at large, and residents are avid proponents of increased opportunities for homeownership. The housing stock is currently dominated by single-family detached homes (71%) and mobile homes (19%).² There is very little multifamily housing representing only four percent of the total housing stock. Evaluating and addressing barriers to housing development in city regulations will encourage the development of housing affordable to all income levels. Permitting and encouraging styles of missing middle housing, or multiunit buildings that fit within the existing housing scale, will create more opportunities for homeownership and increase the overall housing stock, increasing affordability.

Furthermore, encouraging the development of multifamily rental housing, in conjunction with measures crafted to ensure that the town's character and scale are preserved, will create more housing stock that is affordable and attainable to Algona's most vulnerable community members. Rental units remain the most affordable form of housing and if Algona is to meet its goals of providing housing across all income levels, then more consideration must be placed on increasing the city's rental units.

GOAL 1

Goal 1: Incentivize housing capacity-building projects

- Action C.1.1: Multifamily Tax Exemption
- Action C.1.2: Density Bonus Program
- Action C.1.3: Alternative Development Standards for Affordable Housing
- Action C.1.4: Re-evaluate Accessory Dwelling Unit Program
- Action C.1.5: Partner with Local Housing Providers
- Action C.1.6: Strategic Marketing of Housing Incentives

GOAL 2

Evaluate barriers to housing development in the Municipal Code and City website

- Action C.2.1: Increase Missing Middle Housing types in Existing Zones
- Action C.2.2: SEPA Infill Exemptions
- Action C.2.3: Flexible Single Family Development Regulations
- Action C.2.4: Clarify Ground Floor Requirements on Mixed-Use Occupancy Buildings

¹ See Appendix B.

² See Appendix B.

OUTLINE OF STRATEGIES, GOALS, & ACTIONS

STRATEGY A: SUPPORTING THE QUALITY OF LIFE

GOAL 1

Evaluate the impacts of higher-density development on the existing infrastructure designed for lower-density housing. Prioritize sustainable funding of key infrastructure improvements needed to support future capacity.

- Action A.1.1 Parking Study Requirements
- Action A.1.2 Performance Zoning
- Action A.1.3 Interjurisdictional Cooperation
- Action A.1.4 Strategic Infrastructure Investments

GOAL 2

Preserve the City's existing housing aesthetic and architectural characteristics while exploring opportunities to build with higher density.

- Action A.2.1 Expand Design Guidelines
- Action A.2.2 Preservation and Rehabilitation
- Action A.2.3 Reduce Minimum Lot Sizes
- Action A.2.4 Upzoning
- Action A.2.5 Infill Development
- Action A.2.6 Further Develop the City's Code Enforcement Program

STRATEGY B: COMMUNITY PRESERVATION

GOAL 1

Keep the existing community rooted.

- Action B.1.1: Alternative Homeowner Models
- Action B.1.2: Foreclosure Resources
- Action B.1.3: Local Housing Fund
- Action B.1.4: Tenant Protections
- Action B.1.5: Temporary Emergency Housing

GOAL 2

Grant the next generation the opportunity to live in Algona by ensuring affordable homes are available for every income level.

- Action B.2.1: Local Programs to Help Build Missing Middle Housing
- Action B.2.2 Subarea Plans
- Action B.2.3 Transfer of Development Rights for Affordable Housing
- Action B.2.4 Public Land for Affordable Housing

STRATEGY C: INCREASE HOUSING OPTIONS

GOAL 1

Goal 1: Incentivize housing capacity-building projects

- Action C.1.1: Multifamily Tax Exemption
- Action C.1.2: Density Bonus Program
- Action C.1.3: Alternative Development Standards for Affordable Housing
- Action C.1.4: Re-evaluate Accessory Dwelling Unit Program
- Action C.1.5: Partner with Local Housing Providers
- Action C.1.6: Strategic Marketing of Housing Incentives

GOAL 2

Evaluate barriers to housing development in the Municipal Code and City website

- Action C.2.1: Increase Missing Middle Housing types in Existing Zones
- Action C.2.2: SEPA Infill Exemptions
- Action C.2.3: Flexible Single Family Development Regulations
- Action C.2.4: Clarify Ground Floor Requirements on Mixed-Use Occupancy Buildings



ACTION SUMMARIES

The City of Algona should continually build on resources, collaboration, and public engagement to improve the implementation of the recommended housing strategies. Encouraging the development of new and furthering existing partnerships with organizations that serve low-income communities can ensure that Algona is directing its resources toward the people who need them most. The following section summarizes each of the recommended actions.

STRATEGY A: SUPPORTING THE QUALITY OF LIFE

Guiding Principle: *Improve Algona's standard of living through infrastructure investments and regulation to maintain the aesthetic and character of the town.*

Goal 1: *Evaluate the impacts of higher-density development on the existing infrastructure designed for lower-density housing. Prioritize sustainable funding of key infrastructure improvements needed to support future capacity.*

STRATEGY A: SUPPORTING THE QUALITY OF LIFE

Action A.1.1 New Development Parking Studies

Parking requirements must balance the development's need for parking spaces and the costs of allocating land to parking stalls. Appropriate parking standards balance these two factors by requiring the amount of parking that will be necessary to support the use of the site, whether that is single-family residential or mixed-use based on the *Trip Generation Manual* by the Institute of Transportation Engineers. Reducing parking standards can lower the cost of housing by preventing excessive parking requirements that add to development costs. Underground parking, which is the costliest and land efficient form of parking, typically costs \$66.33 per square foot to develop (approximately \$9,550 per parking stall measuring 8- by 18 feet).

Algona can better match residential parking standards by offering developers the option to reduce their codified parking requirements through a Parking Demand Study, which would evaluate the project's unique operational characteristics and usable floor areas to determine an appropriate number of stalls required to have a functional site. Algona can explore requiring parking studies for multi-family developments to grant developers flexibility while maintaining

community aesthetics and values. A parking study may also discover deficiencies of on-site or on-street parking in the surrounding neighborhoods and offer incentives to developers to provide shared parking.

Action A.1.2 Performance Zoning

Where traditional zoning systems regulate permitted structures by their use, performance zoning allows different uses to co-locate within a zone if they achieve specified criteria and planning goals. Performance zoning can establish neighborhood compatibility, transportation, and open space criteria that development must meet. This allows the city to establish a site or area-specific goals which must be met and permits developers the freedom to meet these standards appropriately. Algona, informed by community engagement and the comprehensive plan, can create a performance zoning program to allow developers the flexibility to build within the scale of the surrounding neighborhood and provide the amenities and services that the community values, such as requiring common open spaces or setting aside a percentage of proposed units as affordable or subsidized.

STRATEGY A: SUPPORTING THE QUALITY OF LIFE**Action A.1.3 Interjurisdictional Cooperation**

Interjurisdictional cooperation is recommended in two primary ways: Algona should join the South King Housing and Homelessness Partners (SKHHP) and work with its immediate jurisdictional neighbors on shared issues.

Many jurisdictions in the Puget Sound region have formed joint housing agencies, such as the South King Housing and Homelessness Partners (SKHHP) or A Regional Housing Coalition (ARCH), to address widespread housing issues. Local jurisdictions can partner together to pool resources, coordinate technical assistance, and allocate funding for shared housing needs. Algona could greatly benefit from cooperation with surrounding jurisdictions and housing organizations for educational resources and training, opportunities for housing grants, access to housing trust funds, marketing of incentive opportunities, and collaborating with technical experts and housing providers.

Similarly, interjurisdictional coordination is recommended to find regional solutions to infrastructure deficiencies that impact housing, such as utility infrastructure and transportation needs. Algona's primary

concern is reoccurring stormwater flooding along the SR 167 corridor which impacts residents on an annual basis. Coordination can help pool resources to reduce residential impacts and find solutions that mitigate stormwater impacts. Coordinating solutions to drainage problems with Pacific, Auburn, WSDOT, and King County should be a high priority as development continues in the city.

Action A.1.4 Strategic Infrastructure Investments

Proper infrastructure priorities established in the capital facilities element of the Comprehensive Plan can help the city support its housing program. As the city population and the demands on public infrastructure increase, so should improvements in infrastructure capacity. With an increase in housing units, Algona can expect to see higher demands on stormwater and street system infrastructure. Algona would greatly benefit from evaluating its infrastructure priorities. Conducting an assessment of levels of service and feasibility studies on various city infrastructures would inform the city as to where to focus capital improvement projects and investments.

STRATEGY A: SUPPORTING THE QUALITY OF LIFE**Goal 2: Preserve the City's existing housing aesthetic and architectural characteristics while exploring opportunities to build with higher density.****Action A.2.1 Expand Design Guidelines**

Design guidelines help ensure that new development is aesthetically and functionally compatible with the existing or desired community character. These guidelines can be as narrow or broad as desired and can address a range of elements such as site configuration, architectural features, building envelope landscaping, and any

number of related topics. Considering the projected influx of population and associated housing in the region, if the city wishes to preserve the character of its single-family neighborhoods, design guidelines could be implemented for other forms of housing to preserve that aesthetic while accommodating more housing units and choices. Currently, design guidelines are in place for single-family attached, courtyard apartments, and multifamily (5+) units (AMC 22.82), but guidelines could be provided for additional types of housing.



STRATEGY A: SUPPORTING THE QUALITY OF LIFE

Action A.2.2 Preservation and Rehabilitation

City funding can be provided to low-income homeowners for critical repairs, weatherization, tree preservation services, and potential efficiency upgrades to keep homes habitable. This money can also be sourced from broader programs from the county and state which are supported by bills such as SHB 1406. Cities and counties are allowed to impose local state-shared sales and use tax to fund the maintenance and rehabilitation of affordable or supportive housing. Home rehabilitation programs preserve older housing stock in the community and can help prevent displacement. Considering the high proportion of homeowners and the aging nature of the Algona housing stock, this strategy could be a factor to help reduce the cost burden of homeownership.

To implement this policy, Algona should consider joining SKHHP, creating a mutual housing trust fund program, and assisting in funding the trust program to support the preservation and rehabilitation of homes for income-qualifying residents. A cooperative program with the SKHHP would alleviate the city from administrative efforts, grant coordination, and funding while increasing the potential award pool for applicants. The city can provide support by running an education and outreach campaign, sharing information

on who is eligible for these resources, and public education about what kind of programs exist for the Algona community.

King County currently offers a countywide *Housing Repair* funding program for low-income homeowners and special needs renters. The program's funding provides for repairs such as replacing your roof, installing a new septic system, repairs addressing emergency conditions, health and safety repairs, or major building preservation issues within the single-family owner-occupied home. For renters with a disability, they provide funding to make a unit more accessible. Financial assistance through the program is offered through either loans (Deferred Payment Loan or Matching Funds Home Repair Loan) or grants (Manufactured Housing Grant, Emergency Grant, or Home Accessibility Modification Grant). Loans can fund up to \$25,000 and grants can fund up to \$8,000 worth of maintenance improvements. Eligibility requirements vary between loan and grant programs. More information can be found at the King County Department of Community and Human Services, here: <https://kingcounty.gov/depts/community-human-services/housing/services/housing-repair/grants.aspx>

Action A.2.3 Reduce Minimum Lot Sizes

The minimum lot size refers to the smallest allowable portion of a parcel usable for the proposed structure provided development standards are met. For Algona, the minimum lot size permitted in Low-Density Residential District is 8,000 square feet and for Medium-Density Residential Districts 4,000 square feet. A variety of housing types such as townhomes, duplexes, or triplexes can fit on smaller lots while increasing the overall housing supply in the city. Allowing this style of development can create value for otherwise unusable parcels due to size. Smaller lot sizes also promote affordability by requiring less land, fewer resources to build smaller homes, and drawing fewer municipal resources and review or permitting costs. An assessment can be done to determine if the lot sizes inhibit the development of housing types other than single-family, what areas of the city might benefit from a reduction in minimum lot sizes, determine how much housing can be supported by a change, and other impacts to consider if a change were to be adopted. A feasibility assessment can also determine if floor area ratios (FAR), lot coverage or maximum square footage could be adopted to demonstrate consistency between the existing city character and new small lot projects.

STRATEGY A: SUPPORTING THE QUALITY OF LIFE

Action A.2.4 Upzoning

Upzoning increases allowable densities by relaxing the zoning code bulk requirements or increasing floor area ratios. This reduces the cost per unit and increases supply, potentially reducing construction costs which provides opportunities to decrease rent or mortgage costs. Denser development, increased housing supplies, and ultimately improved housing affordability and mobility for renters and homeowners are encouraged through upzoning. This strategy would create more opportunities to increase housing supply and variety and is well suited for a jurisdiction like Algona where there is no possibility to annex land.

Action A.2.5 Infill Development

Infill development is the process of developing vacant or underused parcels within existing urban areas that are mostly developed. This development process aims to combat urban sprawl by increasing housing supply and density near existing non-residential resources and infrastructure such as utilities and transportation services. Additionally, infill development works jointly with urban growth boundaries where designated growth limits of urban areas necessitate the infill. The city can identify areas that can benefit from and support infill development, and encourage infill development by creating an infill incentive program or by addressing barriers to development on small lots such as onerous parking requirements.

STRATEGY A: SUPPORTING THE QUALITY OF LIFE

**Action A.2.6 Further Develop the City's Code Enforcement Program**

Code compliance and zoning enforcement are key to ensuring that housing is built up to code, zoning requirements are being met, and that residents of Algona have a system in place to be able to report any infringement of the Zoning Code (AMC Title 22). The city website could be updated to include a portal for the public to report any violations, provide information to the public regarding common land use code enforcement topics, or provide code enforcement records associated with a parcel.

Guiding Principle: *Retain the existing residential community through programs and incentives that support cost-burdened or severely cost-burdened households.*

Goal 1: *Keep the existing community rooted.*

Action B.1.1: Alternative Homeowner Models

The city could encourage the development of alternative homeowner models, specifically those which provide benefits that many traditional market mechanisms cannot. There are a variety of models the city could implement, such as community land trusts, limited equity cooperatives, and lease purchasing programs. The goal of these programs is to support low- and moderate-income families as they build equity. Community land trusts separate the ownership of the land from the buildings to hold the land in a state of affordability while allowing homeowners control of their property. Limited equity cooperatives build resale price restrictions into developments that are derived from a formula that determines the price for which properties can be sold. Limited equity cooperatives involve a group of residents who all have shares in the cooperative. This cooperative

STRATEGY B: COMMUNITY PRESERVATION

is often created as part of the development process. Lease purchasing programs allow potential buyers to lease a house for a period before it is bought. This allows the buyer to build credit and save enough money to purchase it. The city could encourage these alternative homeowner models through public education materials or development incentives such as fee waivers to stabilize housing prices in the city.

Action B.1.2: Foreclosure Resources

Foreclosure intervention counselors serve as intermediaries between homeowners and financial institutions to advocate for at-risk homeowners in need of budgeting assistance, refinanced loan terms, or repaired credit scores. Algona can use a housing trust fund to support these programs, or community land trusts can step in to purchase foreclosed properties, helping to restore ownership for residents. The Washington State Foreclosure Fairness Program provides homeowners foreclosure assistance by offering free housing counseling, civil legal aid, and foreclosure mediation. The city could provide foreclosure resource information on its website, print material in City Hall, or include it in the city newsletter.

STRATEGY B: COMMUNITY PRESERVATION**Action B.1.3: Local Housing Fund**

The city and its partners may need reliable access to funding to preserve currently affordable housing that is at risk of being converted to market-rate rents. Being able to draw from a dedicated source of funding will help the city and mission-driven partnering organizations to stabilize affordable property. This can be done by acquiring properties, offering low-interest financing to keep rents stable, improving properties, and extending or attaching affordability periods to these properties. This fund will ensure that currently affordable properties are not lost due to deteriorating property conditions, expiring subsidies, or subsidy opt-outs. In many communities, private developers, financial institutions, or philanthropic foundations (or partnerships between these entities) have led the development of this type of fund.

This fund can be supplemented by tapping into existing funding sources for affordable housing. The Washington State Housing Trust Fund provides amortized loans, deferred loans, and recoverable grants to local governments to support projects that acquire, build and/or rehabilitate affordable

housing. Community Development Block Grant (CDBG) programs provide federal funds to cities for projects that improve the economic, social, and physical environment. One of the allowable uses of CDBG funding is housing rehabilitation. The South King Housing and Homelessness Partners, a joint board in the Algona area, could also be a valuable resource for providing a housing fund.

Other options for funding a housing trust fund include a property tax levy, a sales tax levy, and/or the imposition of a real estate excise tax. Each of these would require voter approval, so a campaign demonstrating the housing need would likely be necessary. Once the housing trust fund is created, outreach to existing property owners and local nonprofits should occur regarding the use of this resource. Lastly, a dedicated housing trust fund is flexible and could be used for more than just the preservation of affordable housing. The city could structure the funds as either grants or revolving loans to fund a range of activities, including support services, rental production, and homeownership.

Action B.1.4: Tenant Protections

Algona should adopt policies that educate renters and expand the rights of tenants, especially as the number of renters is anticipated to increase. A comprehensive policy to enhance tenants' protections should:

- Extend notice periods for rent increases; lease terminations; and the need to vacate due to renovations.
- Prohibit discrimination based on the source of income.
- Require landlords to provide a summary of rights and past code violations to tenants.
- Create an option to pay security deposits and last month's rent in installments.
- Establish a relocation assistance program.

If this policy is adopted, the city should partner with community-based organizations and regional housing partners to educate tenants and landlords about their rights, responsibilities, and applicable regulations. The city could also explore ways of providing funds to community-based organizations to serve as landlord-tenant liaisons that can enforce the policy. Money for these organizations could be supplied by a housing trust fund or a regional coalition.

STRATEGY B: COMMUNITY PRESERVATION**Action B.1.5: Temporary Emergency Housing**

Preventing homelessness is a broad priority in planning for housing. Having an inventory of homes affordable for every income group in the city can be a step towards preventing people from losing their housing. However, people can lose their housing for any number of reasons: loss of employment, changes in family status, medical costs, and eviction can all cause homelessness. If people experience homelessness, providing a place for a community member to land while they find a stable housing solution is caring and helps maintain the quality and attractiveness of the community. Washington State's HB1220 outlines a framework for local governments to regulate emergency housing. City code may not prohibit emergency shelters and indoor emergency housing in zones that permit hotel uses, which would be Mixed Use Commercial (C-1), General Commercial (C-2), Heavy Commercial (C-3), and Light Industrial (M-1) zones in Algona. For funding, the city can work with the county in applying for the Washington State Department of Commerce Emergency Solutions Grant.

STRATEGY B: COMMUNITY PRESERVATION

Goal 2: Grant the next generation the opportunity to live in Algona by ensuring affordable homes are available for every income level.

Action B.2.1: Local Programs to Help Build Missing Middle Housing

Missing middle housing¹ refers to a type of multi-family housing that bridges the gap between low-density single-family residential and higher-density multi-family or commercial structures. Examples of missing middle housing include cottages, duplexes, townhomes, rowhouses, live-work units, and low-rise mixed-use buildings. These housing types can be developed in single-family areas or transitional neighborhoods to increase density and buffer between residential and commercial areas. The city could encourage forms of missing middle housing through programming, changes in city code, and direct funding. Washington State House Bill 2343 amended the list of encouraged actions to include programs that offer homeowners a combination of financing, design, permitting, or construction support building ADUs or convert existing single-family homes into duplex, triplex, or fourplex structures.

¹ Missing Middle Housing term created by Daniel Parolek/Image © Opticos Design, Inc./For more info visit www.missingmiddlehousing.com

FIGURE 4: MISSING MIDDLE HOUSING

What is the “Missing Middle”?

The term “Missing Middle” refers to a range of small to modest-scale housing types that bridge the gap between detached single family homes and urban-scaled multifamily development. This gap includes duplexes, triplexes, cottage housing, townhouses, courtyard apartments and other small-scale apartment buildings that provide diverse housing options to support walkable communities. They are called “missing” because they have either been illegal or discouraged by zoning ordinances and/or overlooked by the applicable development community.

These housing types, however, were much more common in neighborhoods developed before World War II. They are beloved by those who have lived in them and fit in seamlessly into the neighborhood context. They also represent a housing option that’s more affordable than detached single-family homes and fit within a walkable neighborhood context. Shifting demographics with smaller households also make these housing types a great option for the full range of communities in Washington.



Source: Opticos, 2005

STRATEGY B: COMMUNITY PRESERVATION**Action B.2.2 Subarea Plan**

A subarea plan allows the city to take a closer look at a specific part of the city and create planning goals specific to the area. Customized policies can be set for specific neighborhoods which allows local conditions and land use goals to be addressed. These subarea plans provide an avenue to designate a specific area for economic development, historic preservation, or any other type of special district. They can act as an overlay to the comprehensive plan for the area, with sections highlighting the important elements of the community. Algona should consider developing subarea plans or overlays that incorporate community input, determine the feasibility of the vision created by the community, and develop funding to pursue the vision for the area of interest.

Action B.2.3 Transfer of Development Rights (TDR) for Affordable Housing

Transfer of Development Rights programs relocate the rights to develop from areas with limited development capacity, such as mobile home parks or environmentally critical areas, to sites with greater development potential, but are limited to dwelling unit maximums such as structures in a mixed-use commercial area or downtown core. These programs can be used to meet a variety of planning goals, objectives and policies, but are commonly used to increase the housing stock in appropriate areas from growth while preserving less appropriate areas from being developed or redeveloped. Often the area at-risk of being developed is a site of low-density affordable housing or open spaces and is otherwise limited in developing to its maximum potential. The revenue from the sale of development rights can be used to maintain or improve the site of limited development capacity. In Algona, some parcels are limited in growth although zoning standards allow them to build more. Parcels that face this limitation include sites encroaching into environmentally critical

areas, such as wetlands, streams, or steep slopes, sites of non-conforming structures, or sites that would be too expensive to redevelop. Homeowners of these sites would be able to sell their development rights to buyers who could benefit from more development. Algona residents can participate in the King County TDR Exchange or the TDR Marketplace.

Elements of a TDR program would be similar to a wetland banking program. While a TDR can transfer development potential from an undevelopable site to a developable one within the same jurisdiction, a wetland banking program allows developers to buy credits to build on a lot with critical areas as a method of offsetting unavoidable impacts. While both programs separately intend to maintain the required 2044 residential capacity, grouped together they give developers flexibility in selecting a project pathway that results in the build-out of the project.

Action B.2.4 Public Land for Affordable Housing

The high cost of land often presents a barrier to the development of housing affordable to low-income groups. Local governments can directly facilitate the development of

STRATEGY B: COMMUNITY PRESERVATION

affordable housing by purchasing lands or making public land available for eligible affordable housing projects. Many different types of government real estate can be used to enable this development such as vacant, underutilized, abandoned, surplus, or tax-delinquent private properties acquired by the government. The city can also pursue funding opportunities to purchase underutilized private land. Making public land available for affordable housing development, coupled with financing programs like tax credits, tax exemptions, subsidies, and long-term lease mechanisms can greatly reduce the cost of housing. Fund options for acquisition would be available through a housing partnership, such as SKHHP, through the Washington Department of Commerce program, *Washington Housing Trust Fund*, or public-private partnerships.

King County partnered with Enterprise and Futurewise to develop a mapping system that provides locations for underutilized public land and tax-exempt sites to aid in the production of affordable homes called *Home and Hope Site Mapper*. The city can use this mapping tool or conduct a feasibility and valuation study on public lands to inventory appropriate parcels for the development of affordable housing.

STRATEGY C: INCREASE HOUSING OPTIONS



Guiding Principle: Encourage higher-intensity housing when and where Algona can support it.

Goal 1: Incentivize housing capacity-building projects.

Action C.1.1: Multifamily Tax Exemption

A multifamily tax exemption (MFTE) is a waiver of property taxes to encourage affordable housing production and redevelopment in “residential targeted areas” designated by cities. The goal of MFTE programs is to address a financial feasibility gap for desired

development types in the target areas, specifically to develop sufficient available, desirable, and convenient residential housing to meet the needs of the public. MFTE programs are designed to encourage denser growth in areas with the greatest capacity and challenges to development feasibility. The MFTE can be paired with inclusionary zoning to improve the financial feasibility of a project under affordability requirements. Algona can even limit MFTEs specifically to projects that solely contain income-restricted units to encourage affordability most effectively.

STRATEGY C: INCREASE HOUSING OPTIONS

The city should perform a financial feasibility study to determine the best applicability of an MFTE, the financial impact among Algona residents, the minimum population required to sustain the program, and the extent to which affordable housing can be provided. Clarity is needed on the number of taxpayers needed to sustainably support this program. Under an MFTE program, several options could be evaluated to provide some relief to developers building multifamily housing, examples include adjustments to tax obligations or local levy limitations. A feasibility study is recommended to determine what base population level is needed to support implementing the program.

Action C.1.2: Density Bonus Program

Density bonuses are an incentive-based tool that allows developers to increase the maximum allowable development on a property as requirements for those units are met. This can be done by increasing developed square footage, increasing the number of developed units to a greater amount than what is ordinarily allowed by the existing zoning code, or by requiring a certain percentage to be affordable units for a range of AMI-qualified residents. In exchange for

increasing density, the developer commits to helping the city achieve public policy goals. Public policy goals can include a certain number of below-market or affordable units in the proposed development. The developer is then able to recoup some, or all, of the forfeited revenue associated with constructing affordable or below-market units. Algona can provide density bonuses to encourage housing supply and housing types where existing amenities are already located like along commercial corridors, near open spaces, and in close proximity to public transportation.

STRATEGY C: INCREASE HOUSING OPTIONS**Action C.1.3: Alternative Development Standards for Affordable Housing**

Adjusting development standards for preferred housing types can help lower the barrier to their development. This can change the incentive for development from market-rate housing to affordable housing. This involves allowing exceptions to specific development standards to encourage development while preserving key standards preserving health, safety, and essential community character. Similarly, simplifying and clarifying development standards for housing types can encourage and expedite their construction, especially when affordable housing developers are involved and are restricted to sensitive funding and grant timelines. As the city faces the need to supply more affordable housing, having a clear path forward that accommodates the nuances of affordable housing development could be very beneficial. The city can start conversations between affordable housing developers and community members to help identify and address the biggest barriers to developing affordable housing.

Action C.1.4: Re-evaluate the Accessory Dwelling Unit (ADU) Program

In Algona, Accessory Dwelling Units (ADUs) are permitted but have not been developed to their full potential. The city could conduct a feasibility study to determine the barriers to developing ADUs in Algona. Barriers could include limiting density standards, parking requirements, setbacks, and other land development regulations or the re-use of existing structures. Similarly, there are applications submitted in Algona for ADUs that do not get permitted due to applicants proposing use changes on non-conforming structures as an aging housing stock can pre-date development standards. Development clarity on these unique instances would support a concise, user-friendly set of regulations that can empower property owners to proceed with development.

A feasibility study is recommended and should touch on relaxing certain code requirements and development standards or creating several options of preapproved city plans for ADUs that fulfill code requirements, making it easier for homeowners to conceptualize, design, and construct ADUs on their properties.

Action C.1.5: Partner with Local Housing Providers

Partnerships between the city government, local housing groups, and non-profit developers can create more efficient use of resources dedicated to affordable housing development. The government benefits from the insight that community-based organizations provide, and the organizations benefit from the regulatory and legacy knowledge possessed by the government. By coordinating resources, these partnerships can be very rewarding.

Partnerships with surrounding jurisdictions can also be employed to create more local affordable housing. The city should consider joining the South King Housing and Homelessness Partners, a joint board formed between many of the jurisdictions in the Algona region. This group shares technical information and resources, coordinates public resources, and provides a unified voice for South King County. Non-profit affordable housing developers that the city may work with could include Habitat for Humanity or developers from the Housing Development Consortium.

STRATEGY C: INCREASE HOUSING OPTIONS**Action C.1.6: Strategic Marketing of Housing Incentives**

Housing incentives work best when the development community is aware of their benefits. Due to the often-buried nature of municipal code, there may be a lack of awareness that the city offers these opportunities. The city may consider developing marketing materials for this and other affordable housing incentives, including a website dedicated to clearly demonstrating the incentives available and the benefits which they can confer to typical projects. This could include a publicly available framework showing a range of expected outcomes for projects with a given set of attributes. In Algona, the housing stock could greatly benefit from the better publication of ADU permitting and resources. ADUs represent a fast way to increase density while maintaining the character of the town.

STRATEGY C: INCREASE HOUSING OPTIONS

Goal 2: Evaluate barriers to housing development in the Municipal Code and city website.

Action C.2.1: Increase Missing Middle Housing types in Existing Zones

Missing middle housing¹ refers to multi-family housing types such as townhomes, duplexes, triplexes, cottages and more. Algona currently permits some forms of missing middle housing, but could permit more of these housing types leading to the diversification of the housing supply and meeting a greater range of affordability. Missing middle housing choices permitted to develop in Algona include townhomes, duplex, courtyard apartments, and multifamily housing. The wide range of needs from differing family sizes, household incomes, and cultural expectations of housing are not reflected in this scope of housing options. Allowing and encouraging a wide array of housing types creates varied supply to fill the diverse demand for housing types.

The city currently does not or does not clearly permit triplex, fourplex and cottage/carriage forms of missing middle housing. These different housing types can be regulated to fit the current scale of residential areas and could be permitted throughout all the residential areas in the city or be permitted in areas where growth is most desired like near commercial corridors, parks and open spaces, or public transportation. Encouraging these housing types through advertising, clearer development regulations, and codified incentives could increase their feasibility throughout the city.

Action C.2.2: SEPA Infill Exemptions

Cities in Washington State planning under the GMA have the option to establish infill development as a SEPA categorical exemption. This would alleviate developers of the potential SEPA requirement and cost. To do this, the next iteration of the Comprehensive Plan must be subject to environmental analysis through an environmental impact statement. Pursuing this categorical exemption could further encourage infill development throughout Algona.

¹ Missing Middle Housing term created by Daniel Parolek/Image © Opticos Design, Inc./For more info visit www.missingmiddlehousing.com

STRATEGY C: INCREASE HOUSING OPTIONS

Action C.2.4: Clarify Ground Floor Requirements on Mixed-Use Occupancy Buildings

A mix of uses in a building is beneficial along main arterials, in areas designated for mixed-uses, or nearby transportation centers. Often, the bottom floor of a multi-use or live/work structure is designated for commercial uses within these areas. However, in some areas, this may oversaturate the local retail and office market, reducing the financial feasibility of projects to developers. For example, the Algona Municipal Code currently requires workspace components to be located on the first floor or basement of a mixed-use or live/work building. By reducing the requirements for mixed-use or live/work units, a project may become less risky, less costly, and more feasible for a developer. Similarly, clarifying requirements for the ground floor of mixed-use or live/work buildings can help promote development by making sure that developers know what is required of them.

Action C.2.3: Flexible Single Family Development Regulations

Although there is a need in Algona for a wider variety of houses, there is a demand for more single-family residential housing for the upper-income bracket as well. The development of more single-family residences can reduce demand for other tiers of housing which should be affordable to lower incomes.

The further development of single-family residential units can be permitted with flexible single-family development regulations. In a largely built-out jurisdiction, infill development of single-family residences on small or irregularly shaped lots can be made easier by making more flexible development regulations. Other forms of flexibility in development regulations could include flexible setbacks, parking requirements, landscape requirements, lot minimums, or design guidelines. Flexible single-family development regulations can be crafted to encourage the development of residences that fit the needs of the community.



PART 04

IMPLEMENTATION PLAN

The Implementation Plan is intended to guide budgeting and work planning for the city, coordination with city partners, and ongoing efforts to update municipal policies. Administration of the plan and long-term compliance monitoring with affordability covenants can often be labor-intensive and requires expertise. Dedicated leadership from a diverse group of local stakeholders such as government officials, businesspeople, labor unions, clergy, educators, public safety employees, and low-income advocates will therefore be required. A comprehensive land use study is recommended for designing coordination efforts and locating feasible areas for implementation, as well as considering the impacts of other applicable factors.

IMPLEMENTATION CONSIDERATIONS

Small cities must effectively design a housing action plan to ensure professional administration is available in the long term. Algona will also need to consider other applicable factors, such as infrastructure, funding, and Comprehensive Plan policy integration when determining what methods will be feasible for implementing actions within targeted timeframes. The Implementation Plan table, as provided at the end of this section, describes the following:

- **HAP Action Number and Description**
- **Immediate next steps to take to prepare for implementation**
- **Timeline**
 - Short Term: 0-2 years
 - Medium Term: 3-5 years
 - Long Term: Over 6 years
- **Methods of Accomplishing the Action**
- **Lead Party**
- **Investment Level**

Although several actions described in this section are involved with the implementation of the *Housing Action Plan*, there are topic areas in the Plan that will require further coordination and guidelines for detailed tasks. In addition, full implementation will need additional coordination and effort.

Land Use Study

The city should determine specific land-use and zoning district regulation changes to achieve increased housing diversity and affordability. Below is a list of opportunities for changes to the municipal code and Comprehensive Plan policies:

- Minimum density requirements across different zoning districts to create a diversity of housing options.
- Targeted rezoning of specific locations to allow for increased densities.
- Implementation of targeted performance zoning to maintain the neighborhood scale and aesthetic while creating greater density.
- Identification of the geographic areas where there will be the highest increase in infrastructure demand.

The study should focus on identifying land use changes that would result from new capacity and diversity in the city's housing stock. To support this objective, the study should examine the feasibility and likelihood of development under the proposed land use changes. The study should also highlight options that would help achieve a diversity of housing types and sizes across the city through development, redevelopment, and infill strategies. Ongoing efforts should be coordinated to monitor the long-term effects of changed policies and adjust as needed to meet objectives.

Infrastructure Demand Study

A comprehensive audit of the city's current infrastructure levels of service should be conducted along with a predicted demand analysis. In Algona, strategic infrastructure investments must be based on forecasts of the areas where infrastructure will be most strained. As demonstrated in Appendix C: Public Engagement, parking levels of service and stormwater conveyance are two areas of study that are in high demand from the community. This infrastructure demand study must be linked to the Land Use study to properly plan for both infrastructure investment and appropriate land use designations.

Housing Funding Strategy

The city should develop a coordinated strategy to determine how these funding sources should be applied to maximize the yield of affordable housing and address critical gaps in the availability of local affordable housing.

Ongoing Monitoring and Review

Ensuring that these programs have the intended effects and will meet the overall goals identified in this *Housing Action Plan* and the upcoming 2024 Comprehensive Plan will require long-term efforts to monitor the development of market-rate and affordable housing in the city. Because of this, the overall implementation of the HAP should be reviewed with a series of indicators and regular reviews within the next five years. Such efforts should be coordinated by the Regional Housing Task Force.

Comprehensive Plan Policy Integration

A substantial portion of the actions identified in the *Housing Action Plan* will either be implemented directly through changes to the Comprehensive Plan or supported through amended Comprehensive Plan policies. Because of this, these revisions should be specifically identified and incorporated into the initial planning processes for the

Comprehensive Plan update. The following steps would be necessary to coordinate potential revisions for the Comprehensive Plan update:

Policy Focus: Develop a series of clear policy statements based on recommendations from the HAP that reinforce the commitment of the city in specific topic areas related to housing, including racial equity in the real estate market, anti-displacement efforts, and the demand for diverse housing types.

Housing Goals: Amend housing development goals based on the projections included in this report. Housing goals may be adjusted to account for revisions to the Countywide Planning Policies regarding housing and population targets but should consider the need identified for affordable housing across all income categories in the community.

Residential Land Use Study: Coordinate a review of zoning regulations and a development feasibility study to determine potential areas where increased densities and new housing types should be encouraged. These changes should be provided as revisions to the land use map and related policies in the Comprehensive Plan.

PROPORTIONALITY AND GAPS IN FUNDING

Proportionality becomes evident when cities the size of Algona are not the best suited to leverage sufficient funding to meet the housing needs identified in this plan. Historically, small cities have relied upon interjurisdictional cooperation to fund needed projects.

The *Housing Action Plan* identifies several barriers to housing funding and resources that need to be addressed at the county, state, or federal level. Almost all actions in this plan require funding for implementation and monitoring. This is especially true for actions intended to create affordable housing for vulnerable and low-income households. While the actions adopted are intended to fill the gap in housing affordability, they need state and federal government relief to make the outcomes of those actions a reality. Loss of funding at either the state or federal level can have severe impacts at the local level, and this is where proportionality becomes an important consideration.

Therefore, an important part of implementation is not only the funding for the construction and maintenance of affordable housing, but for future legislation that enables small cities like Algona to control, monitor, and maintain the affordability of housing and the outcomes of the actions once they are implemented. Proportional funding from multiple government levels will be crucial for the implementation of recommended actions. Algona will need to inventory available resources to ensure adequate funding for their housing actions is provided.

IMPLEMENTATION PLAN

Action		Timeline	Method of Accomplishing	Lead Party	Investment Level
STRATEGIC OBJECTIVE A: MAINTAINING QUALITY OF LIFE					
A.1.1 Parking Study Requirements	• Facilitate neighborhood conversations on the benefits of requiring parking studies	Short Term	Administrative	Administration Department	Low
	• Review municipal code and develop code updates that would require parking studies in addition or instead of to the current standards.	Short Term	Administrative	Administration Department	Low
	• Propose code amendments that would require parking studies for community, Planning Commission, and City Council discussion and review	Medium Term	Legislative	City Council	High
	• Require parking studies through all zones throughout the city when applicable.	Medium Term	Legislative	City Council	High
A.1.2 Performance Zoning	• Review municipal code for opportunities to incorporate Performance zoning	Short Term	Administrative	Administration Department	Low
	• Facilitate discussion and develop proposed inclusionary zoning code amendments to community, Planning Commission, and City Council	Medium Term	Administrative	Administration Department	Medium
A.1.3 Interjurisdictional Cooperation	• Facilitate discussions with community to identify priorities with coordination	Short Term	Administrative	Administration Department	Low
	• Identify other jurisdictions for potential cooperation and coordination's	Short Term	Administrative	Administration Department	Low
	• Discuss priorities and resources with surrounding jurisdictions	Medium Term	Administrative	Planning Commission	Medium
	• Form coalitions and partnerships	Medium Term	Legislative	City Council	High

Action	Timeline	Method of Accomplishing	Lead Party	Investment Level	
A.1.4 Strategic Infrastructure Investment	• Review existing investment priorities as determined by capital facilities element and department of public works	Short Term	Administrative	Administration Department	Low
	• Determine which areas of the city will see the largest increase in infrastructure demand as a result of new housing	Short Term	Administrative	Administration Department	Low
	• Draft improvements to capital facilities priorities to support future housing placement and quantity	Medium Term	Administrative	Administration Department	Medium
	• Adopt changes to the capital facilities element	Long Term	Legislative	City Council	Medium
A.2.1 Expand Design Guidelines	• Facilitate community-wide conversations regarding essential aesthetic Algona character	Short Term	Administrative	Administration Department	Low
	• Create new sets of design guidelines for housing types besides single family detached units	Medium Term	Administrative	Administration Department	Medium
	• Integrate new design guidelines into the municipal code	Medium Term	Legislative	City Council	Low
A.2.2 Preservation and Rehabilitation	• Review existing preservation and rehabilitation programs and recommend improvements to better provide incentives to the community	Short Term	Administrative	Administration Department	Low
	• Identify potential non-profit partnerships that could better provide resources to community members from collaborative efforts	Short Term	Partnership Development	Administration Department	Low
	• Review current outreach practices to inform residents and identify potential improvements to increase opportunities of information sharing	Short Term	Administrative	Administration Department	Low

Action	Timeline	Method of Accomplishing	Lead Party	Investment Level	
A.2.3 Reduce Minimum Lot Sizes	• Create a different set of development standards for small lot size development	Medium Term	Legislative	City Council	High
	• Permit development on small lots citywide	Medium Term	Legislative	City Council	High
	• Facilitate neighborhood conversations on the benefits of reducing minimum lot sizes	Short Term	Administrative	Administration Department	Low
	• Conduct additional studies to understand what the City's capacity is to reduce minimum lot sizes	Medium Term	Administrative	Administration Department	Medium
A.2.4 Upzoning	• Facilitate community-wide conversations regarding up-zoning	Short Term	Administrative	Administration Department	Low
	• Identify processes that could facilitate the re-classification of under-zoned residential parcels and consider changes to administrative procedures	Medium Term	Administrative	Administration Department	Medium
	• Algona could upzone through allowing larger bulk development standards for small scale multifamily structures, such as duplexes, triplexes, and fourplexes.	Long Term	Legislative	City Council	High
A.2.5 Infill Development	• Lower minimum lot sizes within all zones	Long Term	Legislative	City Council	High
	• Create a program to flex zoning requirements or remove development fees for redevelopment of currently vacant lots	Long Term	Legislative	City Council	High
	• Create preapproved ADU designs	Medium Term	Administrative	Administration Department	Medium
	• Conduct an assessment of the areas of the City that would most benefit from infill development	Short Term	Administrative	Administration Department	Low
	• Facilitate neighborhood conversations on the benefits of infill development	Short Term	Administrative	Administration Department	Low
	• Assess land use or municipal code for opportunities to incorporate infill where appropriate	Short Term	Administrative	Administration Department	Low

Action	Timeline	Method of Accomplishing	Lead Party	Investment Level	
STRATEGIC OBJECTIVE B: COMMUNITY PRESERVATION					
B.1.1 Alternative Homeowner Models	• Review code to determine code changes that encourage or inform the development of alternative homeowner models	Short Term	Administrative	Administration Department	Low
	• Facilitate discussions and propose code amendments with the community, Planning Commission, and City Council on allowing and streamlining review for alternative home models	Short Term	Administrative	Administration Department	Medium
B.1.2 Foreclosure Resources	• Review current outreach practices to inform residents and identify potential improvements to increase opportunities of information sharing	Short Term	Administrative	Administration Department	Low
	• Identify potential non-profit partnerships that could better provide resources to community members from collaborative efforts	Short Term	Partnership Development	Administration Department	Low
B.1.3 Local Housing Fund	• Review current outreach practices to inform residents and identify potential improvements to increase opportunities and information sharing of existing resources	Short Term	Administrative	Administration Department	Medium
	• Facilitate community discussions to identify priority for use of housing funds.	Short Term	Administrative	Administration Department	Medium
	• Collaborate with Washington State Housing Finance commission to market to qualified residents in the community	Medium Term	Partnership Development	Planning Commission	Medium

Action	Timeline	Method of Accomplishing	Lead Party	Investment Level	
B.1.4 Tenant Protections	• Review existing programs and suggest improvements to protect tenants	Short Term	Administrative	Administration Department	Low
	• Review current outreach practices to inform residents and identify potential improvements to increase opportunities of information sharing	Short Term	Administrative	Administration Department	Low
B.1.5 Temporary Emergency Housing	• Facilitate community conversations to see demand and acceptability for temporary emergency housing	Short Term	Administrative	Administration Department	High
	• Identify and work with potential community partners to identify partners and resource availability	Medium Term	Administrative	Administration Department	Medium
	• Inventory potential sites for temporary emergency housing	Medium Term	Administrative	Administration Department	Medium
	• Determine temporary emergency housing site and management partnerships.	Long Term	Administrative	Administration Department	Medium
B.2.1 Local Programs to Help Build Missing Middle Housing	• Facilitate discussion with the community, Planning Commission, and City Council to build local programs that encourage the development of missing middle housing	Short Term	Administrative	Administration Department	Low
	• Identify and inventory existing parcels that can accommodate missing middle housing with current code	Short Term	Administrative	Administration Department	Low
	• Develop local programs that fund, incentivize, create code change, educate the public, and streamline the process to build missing middle housing	Medium Term	Administrative	Planning Commission	Medium

Action	Timeline	Method of Accomplishing	Lead Party	Investment Level	
B.2.2 Subarea Plans	• Identify area for subarea plan focus	Short Term	Administrative	Administration Department	Medium
	• Facilitate community conversation to identify aspects of the subarea to be preserved and aspects to be further developed	Medium Term	Administrative	Administration Department	Medium
	• Draft subarea plan in a manner consistent with the comprehensive plan	Long Term	Administrative	Administration Department	High
	• Adopt subarea plan	Long Term	Legislative	City Council	Medium
B.2.3 Transfer of Development Rights for Affordable Housing	• Identify sending and receiving sites desired characteristics.	Short Term	Administrative	Administration Department	Medium
	• Draft code framework to support Transfer of Development Rights program	Medium Term	Administrative	Administration Department	Medium
	• Adopt Transfer of Development Rights program and integrate into existing municipal code	Medium Term	Legislative	City Council	Medium
B.2.4 Public Land for Affordable Housing	• Identify characteristics of sites most desirable for public housing placement	Short Term	Administrative	Administration Department	Medium
	• Inventory public ally owned land and evaluate feasibility for each site	Short Term	Administrative	Administration Department	Medium
	• Conduct community outreach to gather project buy in and community desires	Medium Term	Administrative	Administration Department	Medium
	• Determine site(s) for further affordable housing development feasibility	Long Term	Administrative	Administration Department	Medium
	• Establish partnerships with developers to plan and draft affordable housing on public land	Long Term	Partnership Development	Planning Commission	High

Action	Timeline	Method of Accomplishing	Lead Party	Investment Level	
STRATEGIC OBJECTIVE C: INCREASE HOUSING OPTIONS					
C.1.1 Multifamily Tax Exemption	• Discuss and develop proposed code amendments with community, Planning Commission, and City Council	Medium Term	Administrative	Administration Department	Medium
	• Amend code to include allowing multifamily tax exemptions for eligible multifamily housing development	Medium Term	Legislative	City Council	High
C.1.2 Density Bonus	• City identification of appropriate public benefit goal.	Short Term	Administrative	Administration Department	Low
	• Creation of zoning code program to allow larger bulk density in exchange for the public benefit goal.	Long Term	Administrative	Administration Department	High
	• Determine what areas of the city would be most successful from the application of density bonuses	Medium Term	Administrative	Administration Department	Medium
	• Review similar density bonus programs in neighboring cities	Short Term	Administrative	Administration Department	Low
C.1.3 Alternative Development Standards for Affordable Housing	• Facilitate neighborhood conversations on the benefits of and desired aspects of Affordable Housing	Short Term	Administrative	Administration Department	Low
	• Draft municipal code updates that would add flexibility to the current standards	Medium Term	Administrative	Administration Department	Medium
	• Propose code amendments that would make it easier to build affordable housing for community, Planning Commission, and City Council to Discs and Review	Medium Term	Administrative	Administration Department	Medium
	• Implement code amendments	Long Term	Legislative	City Council	Low
	• Identify local housing providers	Short Term	Administrative	Administration Department	Low
C.1.4 Partner with Local Housing Providers	• Discuss goals of partnership with local housing providers and discuss best shared use of resources	Medium Term	Partnership Development	Administration Department	Medium
	• Formalize partnerships with local housing providers	Long Term	Partnership Development	Planning Commission	High

Action	Timeline	Method of Accomplishing	Lead Party	Investment Level	
C.1.5 Strategic Marketing of Housing Incentives	• Review existing marketing efforts of housing incentives for developers and for residents	Short Term	Administrative	Administration Department	Low
	• Recommend improvements to marketing efforts for housing incentives	Short Term	Administrative	Administration Department	Low
	• Facilitate discussions or workshops for residents and developers to increase opportunities of information sharing	Short Term	Administrative	Administration Department	Low
C.2.1 Increase Missing Middle Housing types in Existing Zones	• Facilitate neighborhood conversations on the benefits of increased Missing Middle housing types	Short Term	Administrative	Administration Department	Medium
	• Review municipal code and develop code updates that would permit missing middle housing in existing zones.	Short Term	Administrative	Administration Department	Medium
	• Propose code amendments that would permit various forms of missing middle housing types for community, Planning Commission, and City Council to discuss and Review	Medium Term	Administrative	Administration Department	High
C.2.2 SEPA Infill Exemptions	• Incorporate Environmental Impact review into the next iteration of comprehensive plan.	Medium Term	Administrative	Planning Commission	High
	• Draft SEPA exemptions for infill development within the City	Long Term	Administrative	Administration Department	High
	• Codify SEPA exemptions for infill into the comprehensive plan and municipal code	Long Term	Legislative	City Council	High

Action	Timeline	Method of Accomplishing	Lead Party	Investment Level	
C.2.3 Flexible Single Family Development Regulations	• Facilitate neighborhood conversations on the benefits of more flexible single family development regulations	Short Term	Administrative	Administration Department	Medium
	• Facilitate neighborhood conversations on the most important development regulations of single family residential units	Short Term	Administrative	Administration Department	Medium
	• Review municipal code and develop code updates to create more flexible single family development regulations.	Short Term	Administrative	Administration Department	Medium
	• Propose code amendments for flexible single family development regulations for community, Planning Commission, and City Council to discuss and Review	Medium Term	Legislative	Planning Commission	Medium
C.2.4 Clarify Ground Floor Requirements on Mixed Use Occupancy Buildings	• Review current ground floor requirements in place for mixed use occupancy buildings	Short Term	Administrative	Administration Department	Low
	• Draft more clear language for ground floor requirements in mixed use buildings.	Short Term	Administrative	Administration Department	Medium
	• Propose code amendments to community, Planning Commission, and City Council to discuss and Review	Medium Term	Legislative	Planning Commission	Medium



PART
05
MONITORING PLAN

MONITORING

The City and Community Stewardship

The monitoring plan is offered to those determining budgets for city council review. One purpose of the *Housing Action Plan* is to assist the city in preparing for the next Comprehensive Plan update. Several “strategies” do not directly result in housing creation. Instead, each of the three strategies contains a framework to meet the goals of each principle. For example, some of the actions include monitoring local efforts. These benchmarking actions fit into the larger strategies by indicating the progress of the broader strategic effort. They help the city understand housing needs, assess the effectiveness of overall efforts and specific actions, and inform future planning efforts. Housing strategies often require ongoing efforts to monitor local conditions and evaluate the impact of different actions.

The evaluation outlined below includes assessing data for Algona and surrounding communities for comparison. However, one of the significant challenges with this complete suite of indicators is that accurate metrics in Algona, including data on renters and homeowners, can take time and resources for the city to collect. While data from the State Office of Financial Management and Zillow are often updated quickly, available sources of household-level information, such as the American Community Survey, often lag a year or two behind due to the reliance on compiled survey information. Because of this, the time and scale of these indicators should be explicitly considered and explained in any reporting.

Below are the main sources of data available to the city for the purposes of tracking indicators described in the Monitoring Plan:

- **Internal city construction permit tracking.** Online or paper files containing building permits, land use actions, and code enforcement throughout the city.
- **King County Assessor's Office.** The King County Assessor's Office Website contains property resources including general property information, property taxes, collected fund allocations, and instructions for exemptions, deferrals, and appeals. More specifically, the website contains information regarding tax incentives for multifamily housing, foreclosure resources, and parcel permit history.
- **WA State Office of Financial Management (OFM).** OFM is a state government entity that provides estimates of local population, monitors changes in the state of the economy and labor force, and conducts research on a variety of issues affecting the state budget and public policy. The OFM Forecasting and Research service provides in-house analytical research and databases, such as the Postcensal Estimates of Housing, for communities in Washington State.
- **United States Census Bureau.** Also known as the Bureau of the Census, is a U.S. Federal Statistical System principal agency responsible for producing data about the economy and people of America. The agency produces the American Community Survey, 5-year estimates, which provides detailed population and housing information for communities.

Strategies			
A. Supporting Quality of Life			
B. Community Preservation			
C. Increase Housing Options			
ACTION	INDICATOR	PURPOSE	SOURCES
A.1.1 Parking Study Requirements	Code Adopted Number of parking studies per associated projects	Measuring developer interest in potentially reducing the codified required number of stalls encouraging the additional lands to be utilized for housing units.	Transportation Master Plan Transportation Element – LOS Analysis Internal city tracking Number of MFR units
A.1.2 Performance Zoning	Housing cost burden by household type and income category Tracking incentive usage over time	In addition to identifying the potential housing supply for low- and moderate-income households, it can also be essential to understand changes in the housing burden these households face in accessing appropriate housing. Tracking incentive usage over time can help the city identify what the appropriate incentive level is to encourage incentive usage and maximize affordability benefits.	US Department of Housing and Urban Development Comprehensive Housing Affordability Strategy (CHAS) data, 5-year estimates US Census Bureau Public Use Microdata Sample data, 5-year estimates Internal city tracking
A.1.3 Interjurisdictional Cooperation	Becoming a partner of an existing or new organization/coalition/task force Number of grant awards New policy or regulation considerations from technical assistance Number of affordable units developed	The levels of service that the community experiences because of any new partnerships will show the impact of these partnerships on the community experience of public infrastructure	Internal city tracking WA State Office of Financial Management Postcensal Estimates of Housing
A.1.4 Strategic Infrastructure investment	Improved levels of service for infrastructure	The levels of service that the community experiences because of any new infrastructure investment will show the impact of these investments on the community experience of public infrastructure	Comprehensive Plan LOS Analysis
A.2.1 Expand Design Guidelines	Housing development completed, total and by housing type Track the number of pre-application meetings per development type	Understanding whether the city is maintaining the creation of diverse housing types over time to meet needs will require monitoring the rate at which new housing units of different types are produced. Trends in pre-application meetings related to these new design guidelines can help show the clarity of these design guidelines along with their clarity and any potential barrier they create to development.	Internal city construction permit tracking King County Assessor's Office WA State Office of Financial Management Postcensal Estimates of Housing

Strategies			
A. Supporting Quality of Life			
B. Community Preservation			
C. Increase Housing Options			
ACTION	INDICATOR	PURPOSE	SOURCES
A.2.2 Preservation and Rehabilitation	Amount of funds and incentives to support the development of income-restricted housing units Create and monitor a housing preservation inventory	In addition to general targets for creating new rent-restricted housing for low-income households, it is also essential to understand how the city's funding and incentive programs are being used to support these goals. Monitoring a housing preservation inventory allows the city to have better information on the affordable housing that exists in its jurisdiction. The city should further distinguish between commercial and residential building permits to better monitor types of permits as it currently does not. The city can then create more targeted programs that address real housing needs.	City tracking of housing expenditures. City tracking of existing affordable housing units. HUD CHAS. City tracking and distinguishing of residential and commercial remodel efforts.
A.2.3 Reduce Minimum Lot Sizes	Housing development completed, total and by housing type Track average lot size with improved structures	Understanding whether the city is maintaining the creation of diverse housing types over time to meet needs will require monitoring the rate at which new housing units of different types are produced A decreasing average lot size associated with housing units indicates that developers are taking advantage of the reduced minimum lot size.	Internal city construction permit tracking King County Assessor's Office WA State Office of Financial Management Postcensal Estimates of Housing
A.2.4 Upzoning	Housing development completed, total and by housing type Monitoring total housing capacity	Understanding whether the city is maintaining the creation of diverse housing types over time to meet needs will require monitoring the rate at which new housing units of different types are produced. By tracking the total housing capacity, the city can see if up-zoning has resulted in more housing units or has continued to develop solely single-family residential units.	Internal city construction permit tracking King County Assessor's Office WA State Office of Financial Management Postcensal Estimates of Housing
A.2.5 Infill Development	Housing development completed, total and by housing type Monitoring underutilized buildable lands	Understanding whether the city is maintaining the creation of diverse housing types over time to meet needs will require monitoring the rate at which new housing units of different types are produced. After determining the total buildable capacity, the city can find how much buildable capacity remains. Infill development seeks to close this gap.	Internal city construction permit tracking King County Assessor's Office WA State Office of Financial Management Postcensal Estimates of Housing King County Buildable Lands Report

Strategies			
A. Supporting Quality of Life			
B. Community Preservation			
C. Increase Housing Options			
ACTION	INDICATOR	PURPOSE	SOURCES
B.1.1 Alternative Homeowner Models	Housing cost burden by household type and income category Track the number of associated project type permits	In addition to identifying the potential housing supply for low- and moderate-income households, it can also be essential to understand changes in the housing burden these households face in accessing appropriate housing. Tracking the number of alternative homeowner projects can measure the popularity of this process among developers and what improvements can be done to encourage these models.	Internal city permit tracking US Department of Housing and Urban Development Comprehensive Plan Housing Element – Needs Assessment Affordability Strategy (CHAS) data, 5-year estimates US Census Bureau Public Use Microdata Sample data, 5-year estimates
B.1.2 Foreclosure Resources	Homeownership rates, total for each income level and race/ethnicity Monitor the prevalence of Foreclosures in Algona.	Understand the access of households to homeownership in Algona, especially BIPOC and other groups that have often been challenged to access homeownership in the past. This could help the city understand how foreclosures impact the city's population. The success of the foreclosure resources program can be measured through the change in foreclosures before and after. Continued monitoring can show which resources and advertisements are the highest impact.	US Census Bureau, American Community Survey, 5-year estimates City tracking of foreclosures.
B.1.3 Local Housing Fund	Use of city funds and incentives to support the development of income-restricted housing units Create and monitor a housing preservation inventory	In addition to general targets for creating new rent-restricted housing for low-income households, it is also essential to understand how the city's funding and incentive programs are being used to support these goals. Monitoring a housing preservation inventory allows the city to have better information on the affordable housing that exists in its jurisdiction. The city can then create more targeted funding programs that address real needs.	City tracking of housing expenditures. City tracking of existing affordable housing units. HUD CHAS.
B.1.4 Tenant Protections	Eviction rates for renters in the city.	Tracking eviction rates in Algona can help show what effect tenant protections are having on protecting renters from evictions.	City tracking of renter evictions
B.1.5 Temporary Emergency Housing	The number of unhoused persons in the city. Percent of facility occupation monitoring	Tracking the number of people who are living unhoused in the city can help see both the demand for and the success of any temporary emergency housing efforts.	City Point in time Count Non-profit organization coordination

Strategies			
A. Supporting Quality of Life			
B. Community Preservation			
C. Increase Housing Options			
ACTION	INDICATOR	PURPOSE	SOURCES
B.2.1 Local Programs to Help Build Missing Middle Housing	Housing development completed, total and by housing type. Track the number of successful applications of programs created to help build missing middle housing.	Understanding whether the city is maintaining the creation of diverse housing types over time to meet needs will require monitoring the rate at which new housing units of different types are produced. Tracking the number and successful application of programs that address missing middle housing can help determine where the City's efforts should be placed in incorporating missing middle housing.	Internal city construction permit tracking King County Assessor's Office WA State Office of Financial Management Postcensal Estimates of Housing
B.2.2 Subarea Plan	Commercial tax revenue changes. Increased operating budget. Housing development completed, total and pipeline for MFR or middle housing projects. Population and housing density changes.	The subarea plan will likely seek to bring higher-density housing and more economic development to a specific area. By measuring the desired outcomes from this subarea plan, the success of the plan can be measured.	Internal city permit tracking and tax dollars Annual budgeting report WA State Office of Financial Management
B.2.3 Transfer of Development Rights for Affordable Housing	Number of acres of city acquisitions. Number of cost burdened households in the very- and extremely low-income households. Number of TDR permits Number of affordable units Number of non-profit acquisitions from TDR program.	By understanding the number of transactions that are used, the city can see not only the bulk success of the program but also what areas of the city it is impacting.	Internal city permit tracking

Strategies			
A. Supporting Quality of Life			
B. Community Preservation			
C. Increase Housing Options			
ACTION	INDICATOR	PURPOSE	SOURCES
B.2.4 Public Land for Affordable Housing	Number of affordable housing units. Number of cost burdened households in the very- and extremely low-income households. Number of acres of city acquisitions	Seeing the number of persons in affordable housing as a result of this program will give information about the impact of this housing on the community	Internal city permit tracking WA State Office of Financial Management Postcensal Estimates of Housing American Community Survey HUD CHAS
C.1.1 Multifamily Tax Exemption	Housing development completed, total and by housing type. Number of affordable housing units. Number of cost burdened households in the low and very low-income households. Number of acres of city acquisitions	Understanding whether the city is maintaining the creation of diverse housing types over time to meet needs will require monitoring the rate at which new housing units of different types are produced. There are several data points that state law requires cities with multifamily tax exemptions to report. This information may also be useful for the city to understand the dynamic state of affordable housing in the city. This information might be best collected through a third-party nonprofit.	Internal city permit tracking King County Assessor's Office WA State Office of Financial Management Postcensal Estimates of Housing American Community Survey HUD CHAS
C.1.2 Density Bonus	Housing supply by income category Number of permits utilizing density bonus program. Monitoring the proliferation of the public benefit identified.	Housing supplies for low- and moderate-income households can be essential to understand if there are shortfalls, specifically with lower-cost housing in the city, and whether new development and existing stocks can meet changing needs. The identified public benefit which may be exchanged for additional density in the density bonus schema should be tracked through time to analyze the success of the program	US Department of Housing and Urban Development, Comprehensive Housing Affordability Strategy (CHAS) data, 5-year estimates Internal city permit tracking

Strategies			
A. Supporting Quality of Life			
B. Community Preservation			
C. Increase Housing Options			
ACTION	INDICATOR	PURPOSE	SOURCES
C.1.3 Alternative Development Standards for Affordable Housing	Housing development completed, total and by housing type Track the number of pre-application meetings related to Affordable Housing development	Understanding whether the city is maintaining the creation of diverse housing types over time to meet needs will require monitoring the rate at which new housing units of different types are produced. Trends in pre-application meetings related to the affordable housing development standards showcase developer interest in the program.	King County Assessor's Office WA State Office of Financial Management Postcensal Estimates of Housing Internal city meeting tracking.
C.1.4 Partner with Local Housing Providers	Create and monitor a housing preservation inventory. Nonprofit partnerships Number of cost-burdened individuals in the very and extremely low-income groups.	Monitoring a housing preservation inventory allows the city to have better information on the affordable housing that exists in its jurisdiction. The city can then create more targeted funding programs and track the success of partnerships with housing providers.	Internal city permit tracking City tracking of existing affordable housing units. HUD CHAS.
C.1.5 Strategic Marketing of Housing Incentives	Tracking incentive usage over time	Tracking incentive usage over time can help the city identify what impact the advertisement of housing incentives is having on their usage	Internal city permit tracking
C.2.1 Increase Missing Middle Housing types in Existing Zones	Housing development completed, total and by housing type	Understanding whether the city is maintaining the creation of diverse housing types over time to meet needs will require monitoring the rate at which new housing units of different types are produced. Tracking the number and successful application of programs that address missing middle housing can help determine where the city's efforts should be placed in incorporating missing middle housing.	Internal city permit tracking King County Assessor's Office WA State Office of Financial Management Postcensal Estimates of Housing Internal city tracking

Strategies			
A. Supporting Quality of Life			
B. Community Preservation			
C. Increase Housing Options			
ACTION	INDICATOR	PURPOSE	SOURCES
C.2.2 SEPA Infill Exemptions	Number of projects utilizing of SEPA infill exemption	The adoption of a comprehensive plan with a SEPA infill exemption built is the first hurdle for this action to cross. The number of projects that take advantage of this exemption is the ultimate measure of the Exemption's success.	Internal city tracking
C.2.3 Flexible Single Family Development Regulations	Housing development completed, total and by housing type	Understanding the number of Single Family detached units built in the city can help show the trend of development. This is valuable when compared to different residential types as well.	Internal city tracking
C.2.4 Clarify Ground Floor Requirements on Mixed-Use Occupancy Buildings	Housing development completed, total and by housing type Commercial square footages	Tracking the number of mixed-use structures permitted and constructed in the city could show the impact of increased regulatory clarity.	Internal city tracking Buildable lands report

MAINTAINING

Measurable Indicators of Success

To achieve implementation success, small cities must follow similar steps and incorporate many of the same elements as programs in larger, urban, and affluent cities. Small cities that were successful in their action plans typically demonstrate the following characteristics:

- Political Commitment
- City Specific Implementation
- Simple and Sustainable Administration
- Monitoring Program

Political Commitment

Political champions are essential in any community and even more influential and vital in smaller cities. Leadership from the elected officials is necessary to rally census and lead a vision where many long-held beliefs may not support change.

City Specific Implementation

Small cities must carefully evaluate their housing needs and adopt programs calibrated to local conditions to encourage the construction of below market-rate housing. For example, it may make sense to start with a relatively modest affordability percentage or offer property owners options rather than a rigid “take-it-or-leave-it” approach, which involves a menu

of incentives to help offset the costs of producing below-market-rate units. Such flexibility may include site design concessions and reduced or waived fees. Strategic actions must be thoughtfully considered and evaluated by the city to determine which actions, and at what thresholds, will best serve the needs of Algona.

Simple and Sustainable Administration


Small cities experience difficulty administering HAPs due to limited resources and staff and often depend on volunteers from the community. To achieve political support and simplify administration, some jurisdictions have adopted streamlined programs that provide limited or no alternatives to onsite development by market-rate developers. This eliminates the possibility that the jurisdiction will be burdened with fees or land that will require cities to act as de facto developers. However, this must be carefully weighed against the benefits of a more flexible menu of incentives and alternatives. Outsourcing the most complex and cumbersome components of implementation to contractors, nonprofit organizations, or consultants are some alternatives to relieve administrative staff and increase program effectiveness.

Monitoring Program

Many of the actions within the strategic objectives are meant to be ongoing or are actions that Algona should consider in the long term. While these long-term actions are intended to be fully implemented in 6-10 years, the city can begin monitoring the indicators listed for each action immediately. Consistent monitoring will allow Algona to establish a baseline measurement from which to judge progress and results achieved by long-term actions.

While tracking the completion of implementation steps, Algona can also monitor and evaluate outcomes of the HAP through performance indicators. These indicators may be measured at regular intervals, perhaps annually, to determine whether the desired results of the HAP are being achieved.

Progress towards implementation should be reported every four years. Factors that have led to success, obstacles, and challenges experienced, and recommendations for revisions and additions to the *Housing Action Plan* should be included in this report. Algona should produce the first HAP implementation and monitoring report in 2027, which aligns with the mid-period Comprehensive Plan implementation evaluation.





APPENDICES

APPENDIX A

Glossary of Terms

Affordable housing

Affordable housing describes income restricted housing available only to qualifying low-income households. Income-restricted housing can be located in public, nonprofit, or for-profit housing developments. It can also include households using vouchers to help pay for market-rate housing (see “Vouchers” below for more details).

American Community Survey (ACS)

This is an ongoing nationwide survey conducted by the U.S. Census Bureau. It is designed to provide communities with current data about how they are changing. The ACS collects information such as age, race, income, commute time to work, home value, veteran status, and other important data from U.S. households.

AMI

Area Median Income. The benchmark median income is that of the Seattle-Bellevue, WA HUD Metro Fair Market Rent Area median family income, also sometimes referred to as the HAMFI. The 2018 AMI, which was \$103,400, is used in this report. This measure is used by HUD in administering its federal housing programs in King County.

Attainable Housing

Attainable Housing is market rate housing in which the people are spending no more than 30% of their income on their home. Implicit in this idea of attainability is the idea that a range of housing options (type, size, tenure, cost) needs to exist in the local market for a range of household incomes and preferences.

Cost-burdened household

A household that spends more than 30 percent of its gross income on housing costs.

Fair Market Rent

HUD determines what a reasonable rent level should be for a geographic area and sets this as the area’s fair market rent. Section 8 (Housing Choice Voucher program) voucher holders are limited to selecting units that do not rent for more than fair market rent.

Family

This census term refers to a household where two or more people are related by birth, marriage, or adoption.

Household

A household is a group of people living within the same housing unit. The people can be related, such as family. A person living alone in a housing unit, or a group of unrelated people sharing a housing unit, is also counted as a household. Group quarters population, such as those living in a college dormitory, military barrack, or nursing home, are not considered to be living in households. The census sometimes refers to “occupied housing units” and considers all persons living in an occupied housing unit to be a single household. So, Census estimates of occupied housing units and households should be equivalent.

Household income

The census defines household income as the sum of the income of all people 15 years and older living together in a household.

Housing Choice Vouchers

Also referred to as Section 8 Vouchers. A form of federal housing assistance that pays the difference between the Fair Market Rent and 30 percent of the tenant’s income. HUD funds are administered by Public Housing Agencies (PHA).

Income-restricted Housing

This term refers to housing units that are only available to households with incomes at or below a set income limit and are offered for rent or sale at a below-market rates. Some income-restricted rental housing is owned by a city or housing authority, while others may be privately owned. In the latter case the owners typically receive a subsidy in the form of a tax credit or property tax exemption. As a condition of their subsidy, these owners must offer a set percentage of all units as income-restricted and affordable to household at a designated income level.

Infrastructure

The facilities and capital equipment that jurisdictions need to function effectively. Common examples include sewer service, waste collection, and transportation service.

Jurisdiction

The extent of a governing body’s authority. Alternatively, the governing body which has authority in an explicit area.

Low-income

Families that are designated as low-income may qualify for income-subsidized housing units. HUD categorizes families as low-income, very low-income, or extremely low-income relative to area median family incomes (MFI), with consideration for family size.

Market Rate Housing

Housing stock that exists or is proposed based on an area’s market values, demand, and American Median Income (AMI). Location, amenities, size, building conditions help determine how much monthly incomes are contributed to housing costs

Median income

The median income for a community is the annual income at which half of the households earn less and half earn more.

Missing Middle Housing

Housing types that range between a single-family home and mid-rise apartment buildings. These housing types can include, but are not limited to, townhomes, duplexes, triplexes, fourplexes, courtyard clusters, or cottage homes and can be more compatible in scale to the single-family or transitional neighborhood.

Multifamily Residential

A collection of multiple housing units in one structure. Often multifamily units are found in apartment buildings, but small-scale multifamily residential structures also exist as duplexes, townhomes, quadplexes, or other smaller buildings with multiple housing units.

Severely cost-burdened household

A household that spends more than 50 percent of its gross income on housing costs.

Single Family Home

A residential structure that is designed to shelter one household. This is the most common type of housing found in the region.

Stakeholder

A member of the public with an interest in the outcome of the project or specific knowledge of the topic.

Subsidized housing

Public housing, rental assistance vouchers like Section 8, and developments that use Low-Income Housing Tax Credits are examples of subsidized housing. Subsidized housing lowers overall housing costs for people who live in it. Affordable housing and subsidized housing are different, even though they are sometimes used interchangeably.

Tenure

Tenure references the ownership of a housing unit in relation to the household occupying the unit. According to the US Census Bureau, a housing unit is “owned” if the owner or co-owner lives in the unit, even if it is mortgaged or not fully paid for. A cooperative or condominium unit is “owned” only if the owner or co-owner lives in it. All other occupied units are classified as “rented,” including units rented for cash rent and those occupied without payment of cash rent.

Transportation

In context of the Location Affordability Index, this term refers to costs associated with auto ownership, auto use, and transit use.

Vouchers (Tenant-based and Project-based)

HUD provides housing vouchers to qualifying low-income households. These are typically distributed by local housing authorities. Vouchers can be “tenant-based”, meaning the household can use the vouchers to help pay for market-rate housing in the location of their choice. They pay the difference between the fair market rent and 30 percent of the tenant’s income. Or the vouchers can be “project-based”, meaning they are assigned to a specific building.

[Page is intentionally left blank]

HOUSING NEEDS ASSESSMENT CITY OF ALGONA

JUNE 2022

Table of Contents

PART 1: INTRODUCTION	1
1.1 BACKGROUND	1
1.2 METHODOLOGY	2
PART 2: COMMUNITY OVERVIEW	3
2.1 LOCAL HISTORY AND SETTING	3
2.2 POPULATIONS	4
2.3 HOUSEHOLDS	7
2.4 WORKFORCE PROFILE	16
KEY TAKEAWAYS: COMMUNITY OVERVIEW	21
PART 3: HOUSING CONDITIONS	22
3.1 HOUSING INVENTORY	22
3.2 HOME OWNERSHIP	25
3.3 RENTAL HOUSING	28
3.4 SUBSIDIZED HOUSING	30
KEY TAKEAWAYS: HOUSING CONDITIONS	31
PART 4: GAP ANALYSIS	32
4.1 HOUSING NEEDED TO ACCOMMODATE FUTURE GROWTH	32
4.2 DIVERSITY OF HOUSING CHOICES	37
4.3 LAND CAPACITY ANALYSIS	39
4.4 HUD LOCATION AFFORDABILITY INDEX	41
KEY TAKEAWAYS: GAP ANALYSIS	43
NEXT STEPS	44

Table of Exhibits

EXHIBIT 1: POPULATION CHANGE (ALGONA)	4
EXHIBIT 2: POPULATION BY AGE RANGE (ALGONA & KING COUNTY)	5
EXHIBIT 3: RACE AND ETHNICITY OF POPULATION (ALGONA & KING COUNTY)	6
EXHIBIT 4: HOUSEHOLDS BY HOUSING TENURE (ALGONA & KING COUNTY)	7
EXHIBIT 5: OCCUPIED HOUSING UNITS (ALGONA)	7
EXHIBIT 6: HOUSEHOLD SIZE BY TENURE (ALGONA)	8
EXHIBIT 7: MEDIAN HOUSEHOLD INCOME BY HOUSEHOLD TYPE (ALGONA & KING COUNTY)	8
EXHIBIT 8: PERCENTAGE OF HOUSEHOLDS BY INCOME LEVEL AND TENURE (ALGONA)	9
EXHIBIT 9: HOUSEHOLDS BY INCOME LEVEL AND COST-BURDEN STATUS (ALGONA)	11
EXHIBIT 10: PROPORTIONAL COST-BURDENED HOUSEHOLDS BY TENURE (ALGONA)	12
EXHIBIT 11: RENTERS: PROPORTIONAL COST-BURDEN BY RACE AND TENURE (ALGONA)	12
EXHIBIT 12: OWNERS: PROPORTIONAL COST-BURDEN BY RACE AND TENURE (ALGONA)	12
EXHIBIT 13: PSRC DISPLACEMENT RISK (ALGONA)	13
EXHIBIT 14: HOUSEHOLDS BY DISABILITY STATUS AND INCOME LEVEL (ALGONA)	14
EXHIBIT 15: POINT IN TIME COUNT 2020 (KING COUNTY)	15
EXHIBIT 16: EMPLOYMENT BY INDUSTRY (ALGONA & KING COUNTY)	16
EXHIBIT 17: JOBS-TO-HOUSING RATIO (ALGONA & KING COUNTY)	16
EXHIBIT 18: JOBS HELD BY RESIDENTS BY NAICS INDUSTRY SECTOR (ALGONA)	17
EXHIBIT 19: JOB DENSITY (ALGONA)	18
EXHIBIT 20: INFLOW/OUTFLOW COUNTS OF ALL JOBS (ALGONA)	19
EXHIBIT 21: EMPLOYMENT LOCATIONS OF RESIDENTS (ALGONA)	20
EXHIBIT 23: HOUSING INVENTORY BY TYPE (ALGONA)	22
EXHIBIT 22: HOUSING UNITS, 2000 TO 2021 (ALGONA)	23
EXHIBIT 24: AGE OF HOUSING STOCK (ALGONA)	23
EXHIBIT 25: PERMITTED UNITS, 2010 - 2019 (ALGONA)	24
EXHIBIT 26: PERCENT CHANGE IN HOME VALUES AND HUD AMI SINCE 2010 (ALGONA)	24
EXHIBIT 27: AGE OF OWNERS (ALGONA)	25
EXHIBIT 28: COST OF HOME OWNERSHIP (ALGONA)	26
EXHIBIT 29: PERCENTAGE OF ALL HOUSEHOLDS BY INCOME BRACKET (ALGONA)	27
EXHIBIT 30: AGE OF RENTERS (ALGONA)	28

Table of Exhibits Continued

EXHIBIT 31: MEDIAN GROSS RENT BY NUMBER OF BEDROOMS (ALGONA)	29
EXHIBIT 32: AFFORDABILITY OF MEDIAN COST RENTAL UNITS (ALGONA)	29
EXHIBIT 33: RENTAL UNITS AVAILABLE BY INCOME BRACKET (ALGONA)	29
EXHIBIT 34: HOUSING DEMAND PROJECTIONS (ALGONA)	32
EXHIBIT 35: HOUSING NEEDS, EXISTING SUPPLY, AND GAPS/SURPLUS BY INCOME LEVEL (ALGONA)	33
EXHIBIT 36: HOUSING NEEDS, EXISTING SUPPLY, AND GAPS/SURPLUS BY INCOME LEVEL (ALGONA)	34
EXHIBIT 37: PROJECTED HOUSING NEEDS AND GAPS BY INCOME LEVEL (ALGONA)	35
EXHIBIT 38: PROJECTED HOUSING NEEDS AND GAPS BY INCOME LEVEL (ALGONA)	35
EXHIBIT 39: CURRENT GAPS VERSUS PROJECTED GAPS BASED ON EXISTING HOUSING (ALGONA)	36
EXHIBIT 40: HOUSING UNITS NEEDED BY 2044 TO ACCOMMODATE GROWTH (ALGONA)	36
EXHIBIT 41: COMPARISON OF HOUSEHOLD SIZE VERSUS NUMBER OF BEDROOMS (ALGONA)	37
EXHIBIT 42: COST-BURDENED HOUSEHOLDS BY TYPE AND INCOME LEVEL (ALGONA)	38
EXHIBIT 43: ZONING OF LAND CAPACITY COMPARED WITH CURRENT TENURE (ALGONA)	39
EXHIBIT 44: ZONING OF LAND CAPACITY COMPARED WITH PROJECTED NEED (ALGONA)	40
EXHIBIT 45: HUD LOCATION AFFORDABILITY INDEX (ALGONA)	42

Glossary

Affordable housing: The United States Department of Housing and Urban Development (HUD) considers housing to be affordable if the household is spending no more than 30 percent of its income on housing costs (rent, mortgage payments, utilities, etc.). A healthy housing market includes a variety of housing types that are affordable to a range of different household income levels. However, the term “affordable housing” is often used to describe income restricted housing available only to qualifying low-income households. Income-restricted housing can be located in public, nonprofit, or for-profit housing developments. It can also include households using vouchers to help pay for market-rate housing (see “Vouchers” below for more details).

American Community Survey (ACS): This is an ongoing nationwide survey conducted by the U.S. Census Bureau. It is designed to provide communities with current data about how they are changing. The ACS collects information such as age, race, income, commute time to work, home value, veteran status, and other important data from U.S. households.

Area median income (AMI): This is a term that commonly refers to the area-wide median family income calculation provided by the federal Department of Housing and Urban Development (HUD) for a county or metropolitan region. Income limits to qualify for affordable housing are often set relative to AMI. In this report, unless otherwise indicated, AMI refers to the HUD Area Median Family Income (HAMFI).

Cost-burden: When a household that spends more than 30 percent of their gross income on housing costs, including utilities, they are cost-burdened. When a household pays more than 50 percent of their gross income on housing, including utilities, they are severely cost-burdened. Cost-burdened households have less money available for other essentials, like food, clothing, transportation, and medical care.

Fair market rent (FMR): HUD determines what a reasonable rent level should be for a geographic area and sets this as the area’s fair market rent. Housing choice voucher program voucher holders are limited to selecting units that do not rent for more than fair market rent.

Family: This census term refers to a household where two or more people are related by birth, marriage, or adoption.

Household: A household is a group of people living within the same housing unit. The people can be related, such as family. A person living alone in a housing unit, or a group of unrelated people sharing a housing unit, is also counted as a household. Group quarters population, such as those living in a college dormitory, military barrack, or nursing home, are not considered to be living in households. The census sometimes refers to “occupied housing units” and considers all persons living in an occupied housing unit to be a single household. So, Census estimates of occupied housing units and households should be equivalent.

Household income: The census defines household income as the sum of the income of all people 15 years and older living together in a household.

Householder: This refers to the person (or one of the people) in whose name the housing unit is owned or rented.

Income-restricted housing: This term refers to housing units that are only available to households with incomes at or below a set income limit and are offered for rent or sale at a below-market rates. Some income-restricted rental housing is owned by a city or housing authority, while others may be privately owned. In the latter case the owners typically receive a subsidy in the form of a tax credit or property tax exemption. As a condition of their subsidy, these owners must offer a set percentage of all units as income-restricted and affordable to household at a designated income level.

Glossary

Low-income: Families that are designated as low-income may qualify for income-subsidized housing units. HUD categorizes families as low-income, very low-income, or extremely low-income relative to area median family incomes (MFI), with consideration for family size.

INCOME CATEGORY	HOUSEHOLD INCOME
Extremely low-income	30% of HAMFI or less
Very low-income	30-50% of HAMFI
Low-income	50-80% of HAMFI
Moderate income	80-100% of HAMFI
Above median income	>100% of HAMFI

Median family income (MFI): The median income of all family households in the metropolitan region or county. Analyses of housing affordability typically group all households by income level relative to area median family income. Median income of non-family households is typically lower than for family households. In this report, both MFI and AMI refer to the U.S. Department of Housing and Urban Development Area Median Family Income (HAMFI).

Subsidized housing: Public housing, rental assistance vouchers, and developments that use Low-income Housing Tax Credits (LIHTC) are examples of subsidized housing. Subsidized housing lowers overall housing costs for people who live in it. Affordable housing and subsidized housing are different, even though they are sometimes used interchangeably.

Tenure: Tenure references the ownership of a housing unit in relation to the household occupying the unit. According to the US Census Bureau, a housing unit is “owned” if the owner or co-owner lives in the unit, even if it is mortgaged or not fully paid for. A cooperative or condominium unit is “owned” only if the owner or co-owner lives in it. All other occupied units are classified as “rented,” including units rented for cash rent and those occupied without payment of cash rent.

Transportation: In context of the Location Affordability Index, this term refers to costs associated with auto ownership, auto use, and transit use.

Vouchers (Tenant-based and Project-based): HUD provides housing vouchers to qualifying low-income households. These are typically distributed by local housing authorities. Vouchers can be “tenant-based”, meaning the household can use the vouchers to help pay for market-rate housing in the location of their choice. They pay the difference between the fair market rent and 30 percent of the tenant’s income. Or the vouchers can be “project-based”, meaning they are assigned to a specific building.

Part 1: Introduction

1.1 BACKGROUND

In the fall of 2021, the City of Algona applied for grant funding allocated by the Washington State Department of Commerce and funded through E2SHB 1923. The grant funding is being used for the development of a Housing Action Plan (HAP) that will allow the City to recognize the housing needs of its current and future populations, as well as outline goals, policies, and strategies to meet those needs.

The City of Algona does not build or manage housing. However, the City can affect how much and what types of housing are produced in Algona through comprehensive plan policies, development codes, incentives, programs, and capital projects. The HAP will identify strategies to ensure the City's influence on housing production aligns with its overall housing goals.

The first step in the HAP development process is the creation of a housing needs assessment (HNA). Fundamentally, a HNA is a study to identify the current and future housing needs of all economic segments of the community. It attempts to answer the following types of questions:

- Who lives and works here and what are their socioeconomic characteristics?
- What types of housing are available?
- Are there any groups of people who are not able to find housing that is safe, affordable, and meets their household needs?
- How much housing, and what types of housing, are needed to meet current and future housing needs?
- Is there sufficient buildable land capacity to accommodate growth and diversity of housing choice?

The HNA is a baseline of data that explains the current conditions of housing in Algona and the greater region. The numbers and findings in this report are based on multiple data sources as explained in the methodology section. This report is a tool for decision-makers, residents, housing market professionals, and anyone else who may find it useful as a guide. The report highlights shortcomings or gaps regarding the current housing supply and demands of the residents now and in the future.

This document is divided into three main parts:

- **Community Overview:** This part details who lives in the city and the characteristics that shape their current and future needs related to housing.
- **Housing Conditions:** This part describes the current housing inventory of the city with a focus on characteristics such as size, location, cost, and tenure.
- **Gap Analysis:** This part evaluates the alignment between the two previous parts and how certain populations are not finding their needs met through the current housing market.

The data in this document will be combined and supplemented with information gathered through engagement with stakeholders and residents to form the HAP. The analysis conducted in this Housing Needs Assessment relies on available sociodemographic and housing data from multiple sources. This includes as much publicly available data as possible. Moreover, much of the data is not recent enough to reflect any trends that may have been caused by the COVID-19 pandemic, which likely intensified any housing affordability issues.

1.2 METHODOLOGY

The sources of data we used for this analysis include the following:

- **Puget Sound Regional Council (PSRC).** The PSRC provides overall regional housing targets through the VISION 2040 regional growth strategies, recently updated with the VISION 2050 plan, which informs the development of Countywide Planning Policies. Additionally, the PSRC coordinates housing and employment projections for the region.
- **Washington State Office of Financial Management (OFM).** The OFM is the state-level agency in charge of developing official population and housing counts for statutory and programmatic purposes, and compiles data from individual jurisdictions to further this goal. Publicly available counts for population and housing are available on their website. Additionally, small-area and more detailed custom data are also available to provide more detail on housing and population growth.
- **King County Urban Growth Capacity Report.** Coordinated on a periodic basis, the County coordinates a review and evaluation of development and land supply to determine whether its cities are meeting growth and density targets and if cities have enough land to meet future growth needs. As part of this work, cities survey their available lands for development, and compare this to growth targets established through the Countywide Planning Policies. This report relies on both the estimates of land capacity, as well as the assessment of future growth targets.
- **US Census Longitudinal Employer-Household Dynamics Origin-Destination Employment Statistics (LODES).** The US Census compiles information about the home and work locations of employees and provides information through a web-based interface on the characteristics of jobs and workers, such as economic sector, general length of commute, and wages. Additionally, LODES can also be used to indicate where people in a given location or jurisdiction work, and where workers in a community live, which can provide an understanding of commuting patterns. This data is partly "synthetic", meaning that it is based on estimates from the original data to preserve anonymity while being representative of major characteristics or trends. OnTheMap is the web-based mapping and report application that provides an easy-to-use interface for viewing the LODES data; it was used to pull the data shown in this report.
- **American Community Survey (ACS).** The American Community Survey is an ongoing survey program coordinated by the US Census Bureau to provide detailed information about the population. Developed as an alternative to the Decennial Census long form, the ACS relies on a sample of households to collect more detailed data on topics such as education, transportation, Internet access, employment, and housing. The results from the ACS are reported on a yearly basis for larger cities, and on a 5-year average basis for all communities. This report relies on this information for some demographics data, and the ACS is also used as part of the CHAS dataset (below). At the time of writing, the most recent dataset available was 2019-2015.
- **Comprehensive Housing Affordability Strategy (CHAS).** The US Department of Housing and Urban Development (HUD) relies on custom tabulations from the ACS to develop the more detailed CHAS dataset. This information is intended to demonstrate the extent of housing needs and issues across communities, with a focus on low-income households. This information, available at a city level, provides detailed information about characteristics of the local housing stock, including the affordability of both rental and owner-occupied housing. The CHAS dataset also provides some household information, which can be cross-tabulated with housing information to link household characteristics with needs. Note that the most recent dataset, released in September 2021, relies on the 2014–2018 ACS dataset.
- **National Housing Preservation Database (NHPD).** The NHPD is an address-level inventory of federally assisted rental housing in the US. The data comes from HUD and the US Department of Agriculture (USDA). NHPD was created in 2011 in an effort to provide communities with the information they need to effectively preserve their stock of public and affordable housing.
- **Zillow.** The online real estate listings company Zillow provides some data on the real estate market free of charge. These datasets include information on rents, home values, inventory, and sales at the city, metro, and zip code levels. To address gaps in data, some of this information relies on information from the ACS to weight key values.

To the greatest extent possible, the latest data sources are used for this report. As data points become available at varied times, there may be differences in some stated numbers. While this may seem inconsistent, it is best practice to use the most up to date and available sources, leading to these differences. For example, housing unit totals from 2019 (ACS) and 2021 (OFM) are both in this report.

Part 2: Community Overview

2.1 LOCAL HISTORY AND SETTING

Algona sits in King County about 8 miles northeast of Tacoma and 20 miles southeast of Seattle. Algona lies at the southeast interchange of SR 18 and SR 167. The City is mostly comprised of low-density development and surrounded by some rural lands.

During the early 1900s, the Algona area was as an agricultural and resource hub. Both timber and farmlands were established. In 1902, the interurban railway was established connecting Algona to Tacoma, Seattle, and other cities. Operations of the railway ended in 1928 due to the opening of Highway 99 and a federal anti-trust ruling.¹

During the 1930s, large farm operations in the Algona area grew a variety of crops including beans, peas, cabbage, raspberries, and strawberries. These farming operations were largely operated by Filipino and Japanese residents.

The produce generated by these farms was sold in markets in Seattle and Tacoma. This farming success ended with the encampment of Japanese persons during World War II.

The City of Algona incorporated in 1955. Key changes followed this milestone, including the establishment of a water district, a city beautification campaign, and new businesses like the General Services Administration Depot (GSA). The GSA housed the Boeing Company Fabrication Plant.

Through the rest of the 20th century, Algona experienced growth and challenges associated with new businesses, city administrations, public works projects, and community development. Since then, Algona has maintained its history with memorials and other community landmarks while experiencing the population and economic increases common to the entire region.

¹ Crowley, "Interurban Rail Transit in King County and the Puget Sound Region."

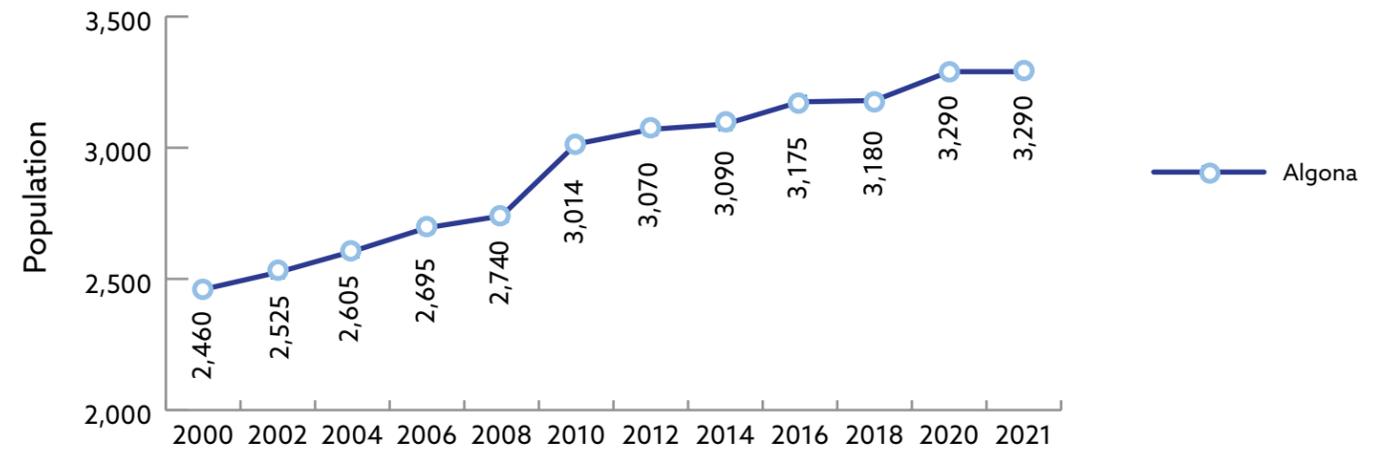


Photo 1: Matchett Park, Algona, WA

2.2 POPULATIONS

According to the Office of Financial Management (OFM), Algona's population of 3,190 in 2019 has risen to 3,290 in 2021. As shown in *Exhibit 1: Population Change (Algona)*, Algona's population has increased over the last 20 years. As a community within the greater Seattle metropolitan area, Algona has grown alongside the regional economy. Available developable lands, some local industry, and easy access to SR 167 clarify Algona's population growth.

Exhibit 1: Population Change (Algona)



Source: OFM, 2021.

Per the 2019 American Community Survey (ACS), the median age in Algona is around 30 years which is lower than King County's median of 36.5 years. Algona's population trends younger with about 75% of the residents being under the age of 50. Comparatively, about 69% of King County residents are under the age of 50.

Notably, Algona's youngest age group (under 18 years) is 8% larger than the King County average, 30% versus 22%. The smallest age group represented among Algona residents is the oldest age group (65 and over), only 7% of City residents fall into this category. This is about half of the percentage seen in King County. Altogether, Algona residents are younger when compared to King County.

Exhibit 2: Population by Age Range (Algona & King County)

2019	Algona		King County	
Median Age	31.0	29.7	37.8	36.3
75 and over	2%	2%	6%	4%
65 to 74	6%	5%	8%	7%
55 to 64	12%	11%	12%	12%
45 to 54	11%	10%	13%	14%
35 to 44	12%	11%	15%	15%
25 to 34	18%	18%	17%	19%
15 to 24	13%	16%	11%	12%
5 to 14	19%	19%	11%	12%
Under 5	6%	6%	6%	6%
	Female	Male	Female	Male
Totals:	3,242	1,713	1,094,888	1,100,688
65 and over	262 (8%)	118 (7%)	158,164 (14%)	126,168 (11%)
50 to 64	598 (18%)	277 (16%)	203,590 (19%)	202,607 (18%)
18 to 49	1,381 (43%)	792 (46%)	489,965 (45%)	519,556 (47%)
Under 18	970 (30%)	496 (29%)	243,131 (22%)	252,321 (23%)

Source: 2015-2019 ACS 5-year estimates.

Ethnicity, Race, and Language Spoken at Home

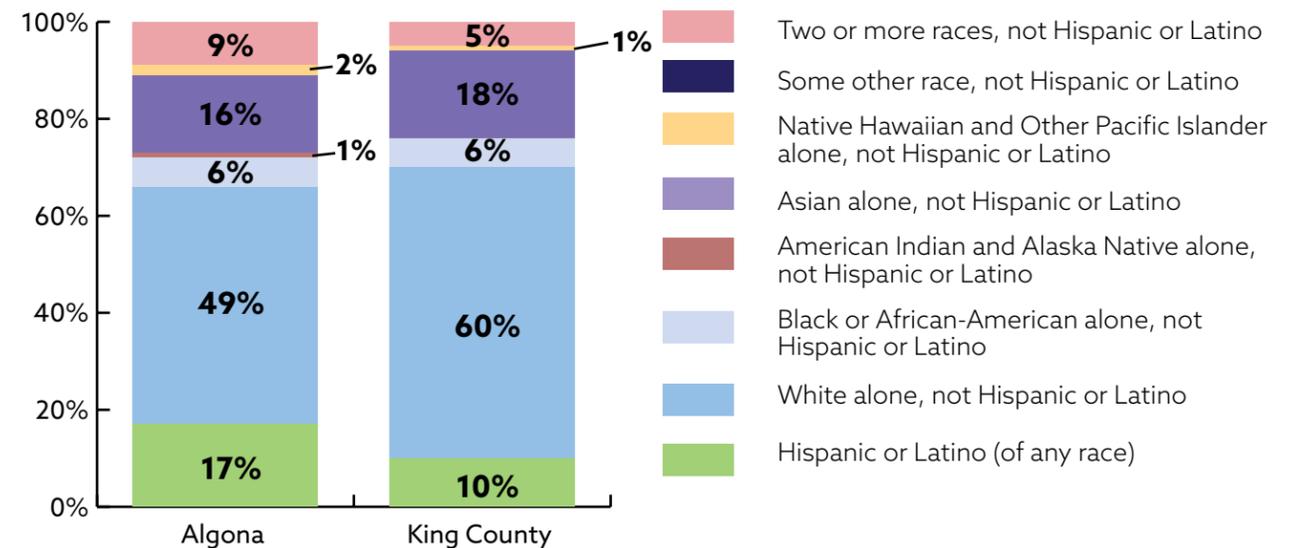
As shown in *Exhibit 3: Race and Ethnicity of Population (Algona & King County)* Algona's population is more racially and ethnically diverse than King County. About half (49%) of Algona residents identify as white, not Hispanic or Latino. About third of Algona residents (33%) identify as either Hispanic or Latino (17%), or Asian alone, not Hispanic or Latino (16%). The remaining Algona population identifies as two or more races, not Hispanic or Latino (9%), Black or African-American, not Hispanic or Latino (6%), Native Hawaiian and Other Pacific Islander, not Hispanic or Latino (2%), or American Indian and Alaska Native, not Hispanic or Latino (1%). The only two race group proportionally larger in King County are persons identifying as white, not Hispanic or Latino (60%) or Asian alone, not Hispanic or Latino (18%).

About two-thirds of Algona households only speak English in their home (65%), which is a slightly lower percentage than King County (72%). For Algona households that speak languages other than English at home, 47% speak an Asian and Pacific Island language followed by Spanish (32%) and Other Indo-European languages (17%). The remaining households speak other languages (5%). This split of languages is correspondingly like that of King County.

Algona is home to a small number of households (4%) with limited English proficiency. This means that these homes may require access to language assistance services. Households with limited English proficiency speak Spanish, Other Indo-European languages, Asian and Pacific Languages, or other languages.²

² 2015-2019 ACS 5-Year Estimates.

Exhibit 3: Race and Ethnicity of Population (Algona & King County)



Source: 2015-2019 ACS 5-year estimates.

2.3 HOUSEHOLDS

A household is a single person or a group of people, related or unrelated, who live in a single dwelling unit. Understanding the make-up of households across age, race, and sizes helps us to better understand how to provide housing options for the diverse range of household types.

Exhibit 4: Households by Housing Tenure (Algona & King County)

TYPE	ALGONA		KING COUNTY	
	COUNT	PERCENTAGE	COUNT	PERCENTAGE
Owner-occupied	712	78%	502,293	57%
Renter-occupied	196	22%	379,735	43%
Total	908		882,028	

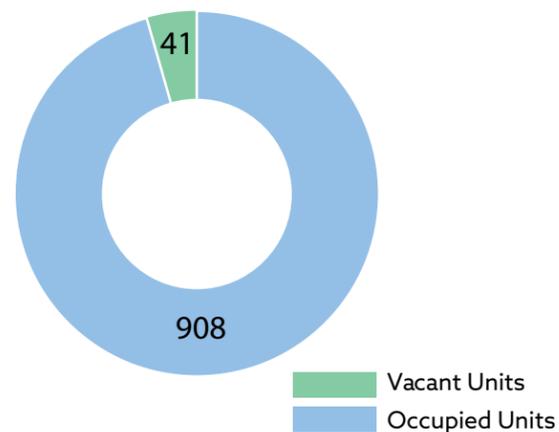
Household Tenure and Size

As shown in *Exhibit 5: Occupied Housing Units (Algona)*, 908, or 96%, of 949 housing units were occupied in 2019. This indicates a 4% vacancy rate for all housing units. An occupied housing unit and household have the same meaning in the census. In Algona, 78% of households are owner households, compared to 57% in King County. This means 22% of households are renter households.

As of 2019, the average household size in Algona is 3.53 persons. This is much higher than the County average of 2.45. The average household size in Algona has increased over the last 20 years, from 2.91 to 3.53 persons. Owner-occupied households typically have a higher household size when compared to renters. This trend does not hold true in Algona; as of 2019 owner-occupied households and renter-occupied households have nearly identical household sizes at 3.53 and 3.54 persons respectively.³

³ 2015-2019 ACS 5-Year Estimates.

Exhibit 5: Occupied Housing Units (Algona)

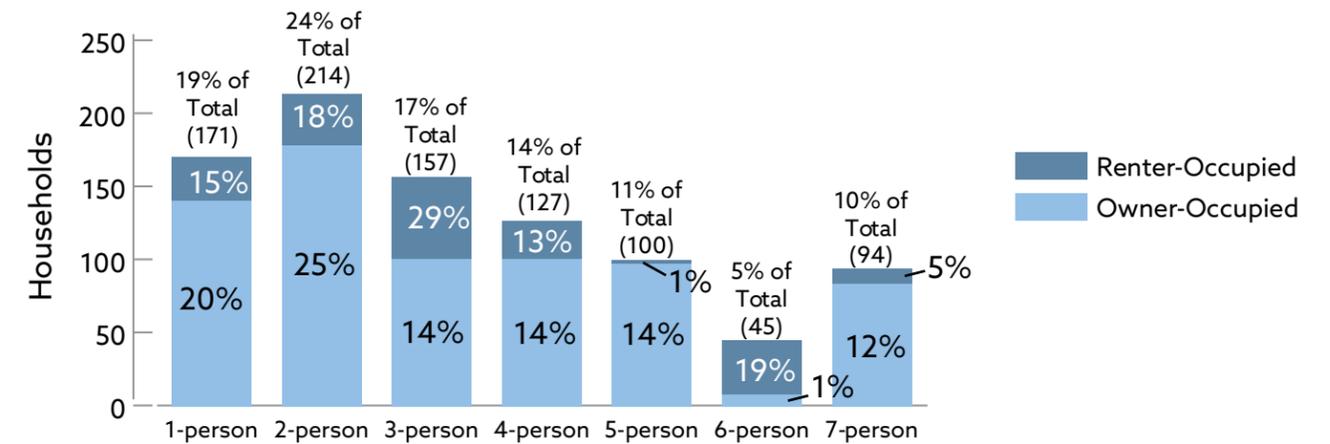


Source: 2015-2019 ACS 5-year estimates.

Algona has a significant number of larger households, with 40% having 4 or more members. These larger households are split between owner and renter households. Notably, 24% of renters are households with 6 or more members compared to 13% of owner households. *Exhibit 6: Household Size by Tenure (Algona)* shows the household size of owners and renters in Algona.⁴

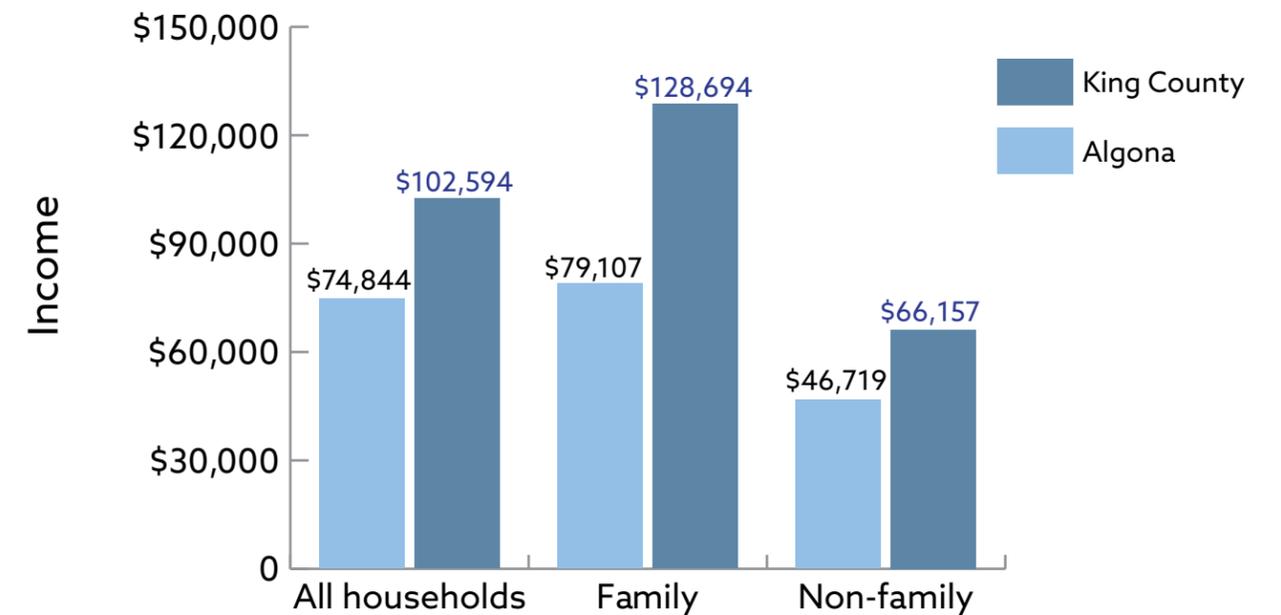
⁴ 2015-2019 ACS 5-Year Estimates.

Exhibit 6: Household Size by Tenure (Algona)



Source: 2015-2019 ACS 5-year estimates.

Exhibit 7: Median Household Income by Household Type (Algona & King County)



Source: 2015-2019 ACS 5-year estimates.

Household Income

The 2019 ACS shows that Algona’s median income of \$74,844 is lower when compared to the King County median of \$102,594. Further dissemination shows significant differences between family and non-family household earnings. The Algona median family⁵ household income is \$79,107, which is about \$40,000 below the county median of \$128,694. The median income for non-family households (\$46,719) in Algona is lower compared to the county median of \$66,157.

Another way to evaluate household income is to analyze the income distribution and its relationship to housing affordability through Area Median Family Income (AMI). The U.S. Department of Housing and Urban Development (HUD) defines AMI by the following income groups:

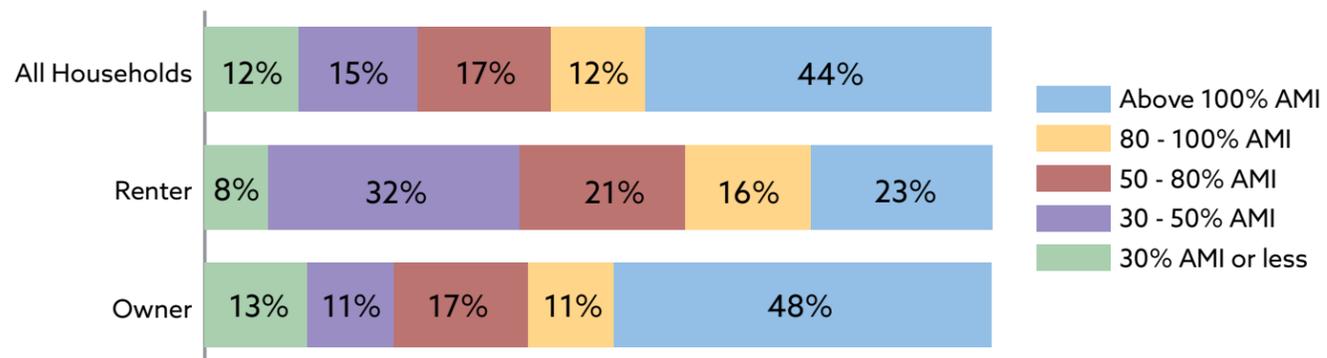
- Extremely Low-income: <30% AMI
- Very Low-income: 30-50 % AMI
- Low-income: 50-80% AMI
- Moderate Income: 80-100 % AMI
- Above Median Income: >100% AMI

Exhibit 8: Percentage of Households by Income Level and Tenure (Algona) shows the distribution of household incomes for all Algona households and then for renters and owners. Forty-four percent (44%) of Algona households are considered low-income, earning 80% AMI or less. About half of owner households (48%) and 24% of renter households generate an income greater than 100% of the AMI. Owner households have a nearly even distribution of the remaining AMI ranges with approximately 11-17% in all other income categories.

Renters do not have an even AMI distribution of the other income categories. The largest renter group (32%) earns between 30 and 50% of the AMI. Twenty-one percent (21%) earn between 50 and 80% AMI. Sixteen percent (16%) earn between 80 and 100% of the AMI. Eight percent (8%) of renters earn less than 30% AMI.

⁵ In the census, a “family” is a household where two or more people are related by birth, marriage, or adoption. Therefore, family incomes are typically higher than non-family and total household incomes due to the higher earnings from potential multi-income households.

Exhibit 8: Percentage of Households by Income Level and Tenure (Algona)



Source: HUD CHAS (based on 2014-2018 ACS 5-year estimates).

What is cost-burdened?

Cost-burdened is a metric that was developed as an amendment to the federal 1968 Fair Housing Act by Senator Edward Brooke. Senator Brooke initially drafted the proposed amendment as a response to country-wide rent increases and complaints about services in public housing complexes by capping public housing rent at 25% of a resident’s income.¹ The amendment, thereafter named the Brooke Amendment, passed in 1969 and was amended again in 1981 increasing the affordability cap to 30%.

Cost-burdened households are defined as households that spend more than 30% and less than 50% of their income on housing, and severely cost-burdened households spend more than 50% of their income on housing. Households need remaining income to afford other essentials such as food, utilities, transportation, childcare, and clothing.

In recent years, the metric has been up for debate among economists, planners, and affordable housing advocates because 30% is arguably an arbitrary number that may not be adequately representing actual cost-burdens experienced in different household types. Incomes and cost of living factors vary greatly throughout the United States based on location and the robustness of the local and natural economies.

Or a household that spends greater than 30% on housing may live somewhere with better access to amenities or somewhere where they can take

public transportation to work, thereby reducing their transportation costs, which is normally a household’s highest expense following housing. Additionally, cost-burden has the same metric for family and individual households, and owner and renter households. The economic burdens that a family may experience are vastly different than what an individual would experience, since families have additional members that require more essentials than an individual would have.

While a new metric for housing affordability is likely needed, the 30% approach still has some important uses cases. The severely cost-burdened measurement is still used by HUD in its Worst Case Housing Needs report to Congress of very low-income renting households that do not receive government housing assistance. The 30% cutoff for affordability also matches what assisted households are required to pay in HUD’s Housing Choice Voucher program.

The history and flaws of the cost-burden metric are important to understanding the greater context of the metric purpose and how it should be critically considered in the overall Housing Needs Assessment. However, it is still widely agreed upon within the policy and advocacy community that households paying more than half of their income on housing is a serious issue that needs to be addressed.

¹ HUD, “Rental Burdens: Rethinking Affordability Measures,” 2014.

Cost-Burdened Households

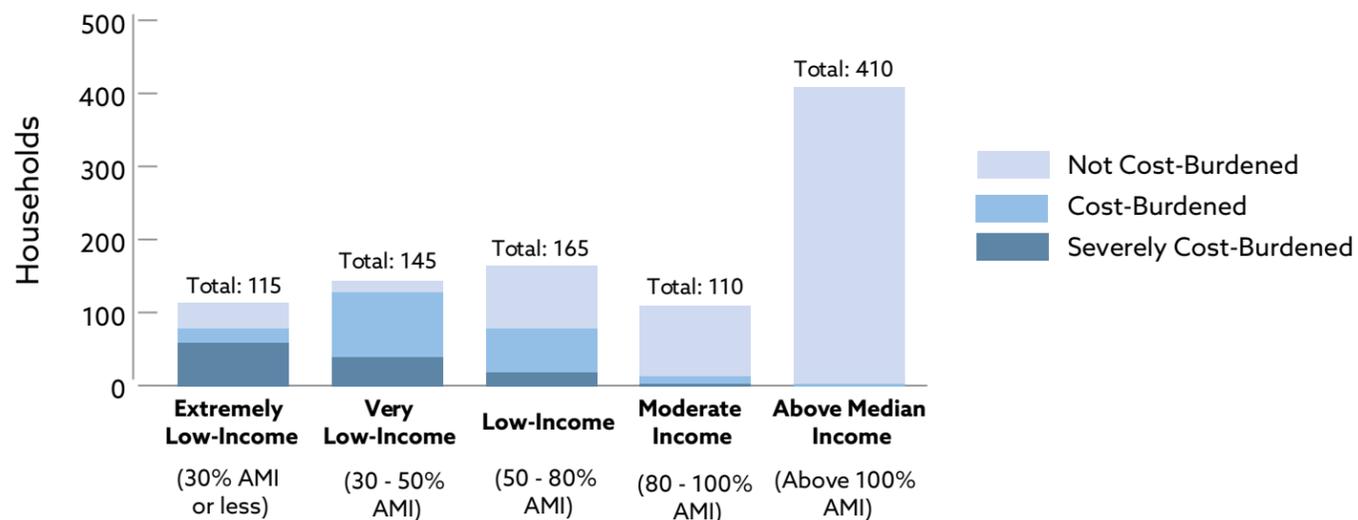
Exhibit 9: Households by Income Level and Cost-Burden Status (Algona) displays the city's households in terms of cost-burden status and income. About 33% of Algona residents are cost-burdened, with 20% spending between 30 to 50% of their income on housing costs (cost-burdened) and 13% spending more than 50% of their income on housing costs (severely cost-burdened). Extremely low-income households comprise 12% of all households. Proportionally, they are the most severely cost-burdened income category, with 52% being severely cost-burdened. Of low-income households (households earning 80% AMI or less), 40% are cost-burdened, and 28% are severely cost-burdened.

Exhibit 10: Proportional Cost-Burdened Households by Tenure (Algona) shows that of the owners who are cost-burdened, 14% are severely cost-burdened, and 16% are cost-burdened. For renters, 10% are severely cost-burdened, and 32% are cost-burdened. Owners (30%) are more cost-burdened than renters (42%).

Proportionally, Black or African-American, non-Hispanic or Latino, renter households are more cost-burdened than any other race as shown in *Exhibit 11: Renters: Proportional Cost-Burden by Race and Tenure (Algona)*. Eighty-six percent (86%) of Black or African-American renter households are cost-burdened. Half (50%) of Asian renter households are severely cost-burdened. Fourteen percent (14%) of Hispanic renter households are cost-burdened. Thirty-six percent (36%) of white households are cost-burdened, with 24% being cost-burdened and 12% being severely cost-burdened.

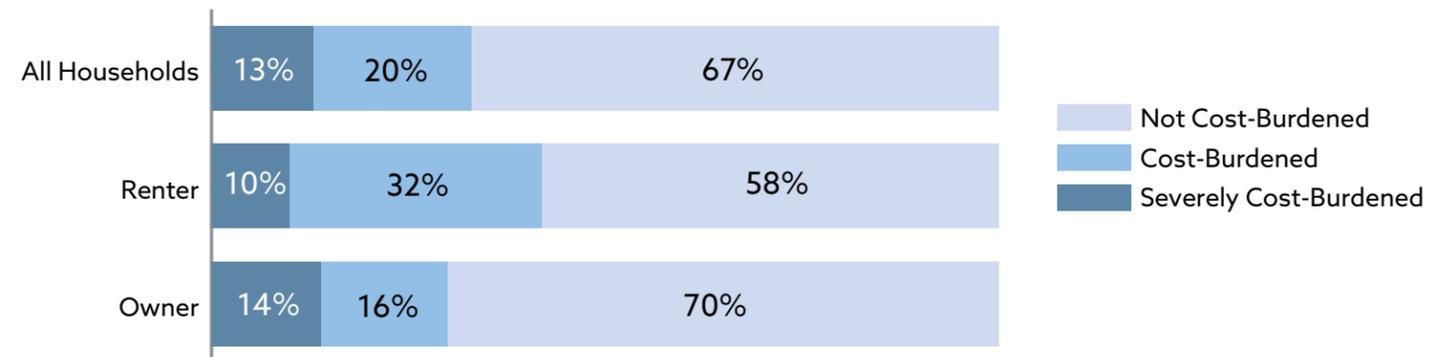
As shown in *Exhibit 12: Owners: Proportional Cost-Burden by Race and Tenure (Algona)*, some proportion of all owner households race categories, besides the other/multiple races, are cost-burdened. Thirty-three percent (33%) of white owner households are cost-burdened, with 19% being cost-burdened and 14% being severely cost-burdened. Forty-three percent (43%) of Black or African-American, not Hispanic owner households are severely cost-burdened. About one-third (29%) of Asian owner households are cost-burdened, with 21% being cost-burdened and 8% being severely cost-burdened. Forty-two percent (42%) of Hispanic owner households are cost-burdened. Eighteen percent (18%) are cost-burdened, and 24% are severely cost-burdened.

Exhibit 9: Households by Income Level and Cost-Burden Status (Algona)



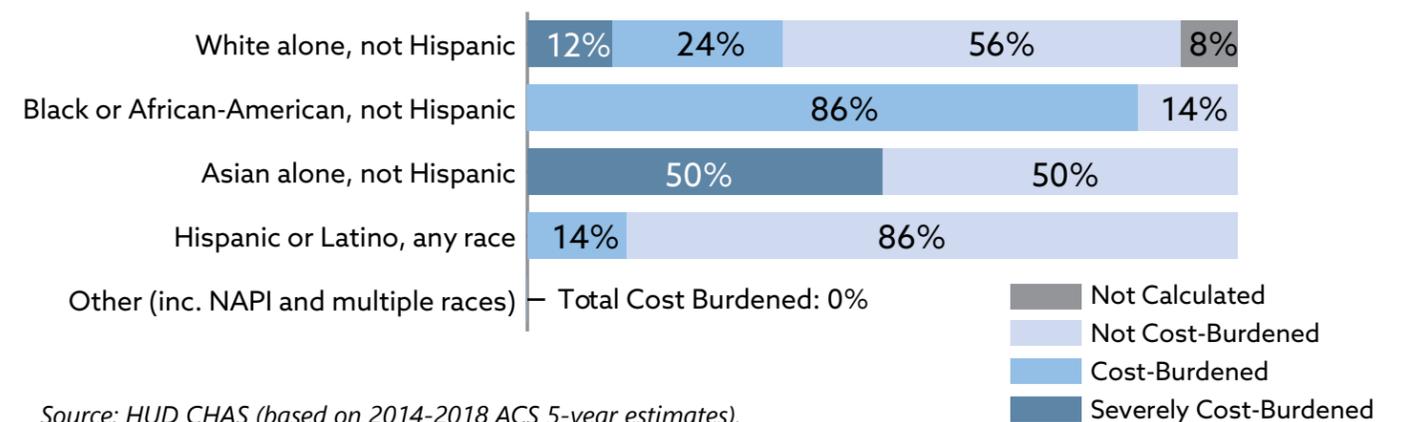
Source: HUD CHAS (based on 2014-2018 ACS 5-year estimates).

Exhibit 10: Proportional Cost-Burdened Households by Tenure (Algona)



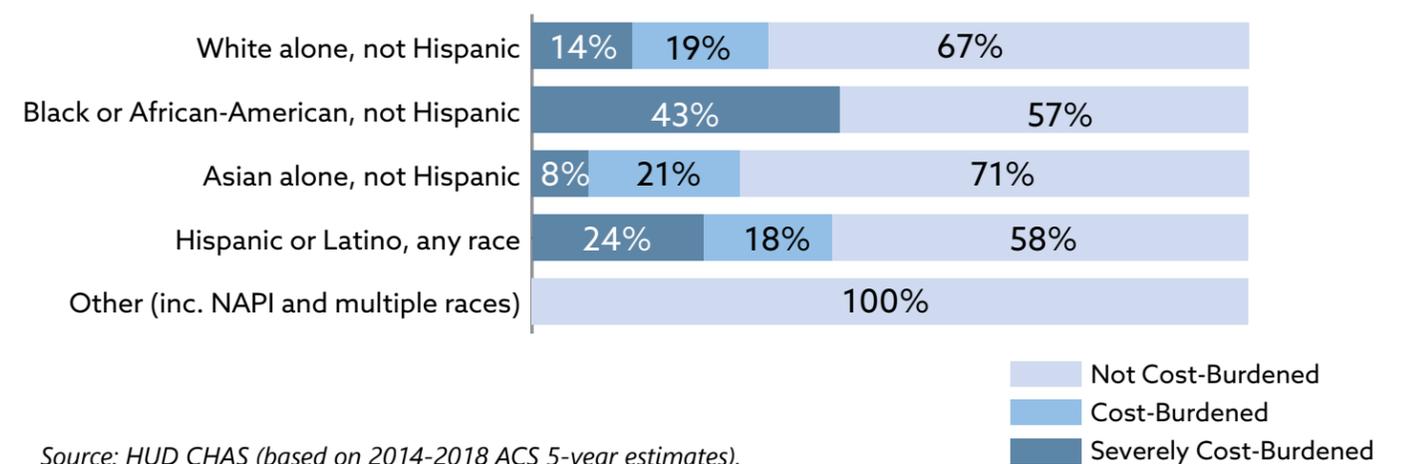
Source: HUD CHAS (based on 2014-2018 ACS 5-year estimates).

Exhibit 11: Renters: Proportional Cost-Burden by Race and Tenure (Algona)



Source: HUD CHAS (based on 2014-2018 ACS 5-year estimates).

Exhibit 12: Owners: Proportional Cost-Burden by Race and Tenure (Algona)



Source: HUD CHAS (based on 2014-2018 ACS 5-year estimates).

Displacement Risk

Displacement occurs when changing neighborhood conditions force residents to move and can create further financial pressures that impact job growth and housing distribution. Forecasting areas facing higher displacement risks can help cities be more aware of socioeconomic strains residents are coping with and prepare comprehensive policies that support racially and economically diverse communities.

The Puget Sound Regional Council (PSRC) issued a 2019 Displacement Risk Report⁶ identifying areas where residents and business are at the greatest risk of displacement. The PSRC uses the following five generalized categories to calculate a city's score determining their respective risk level:

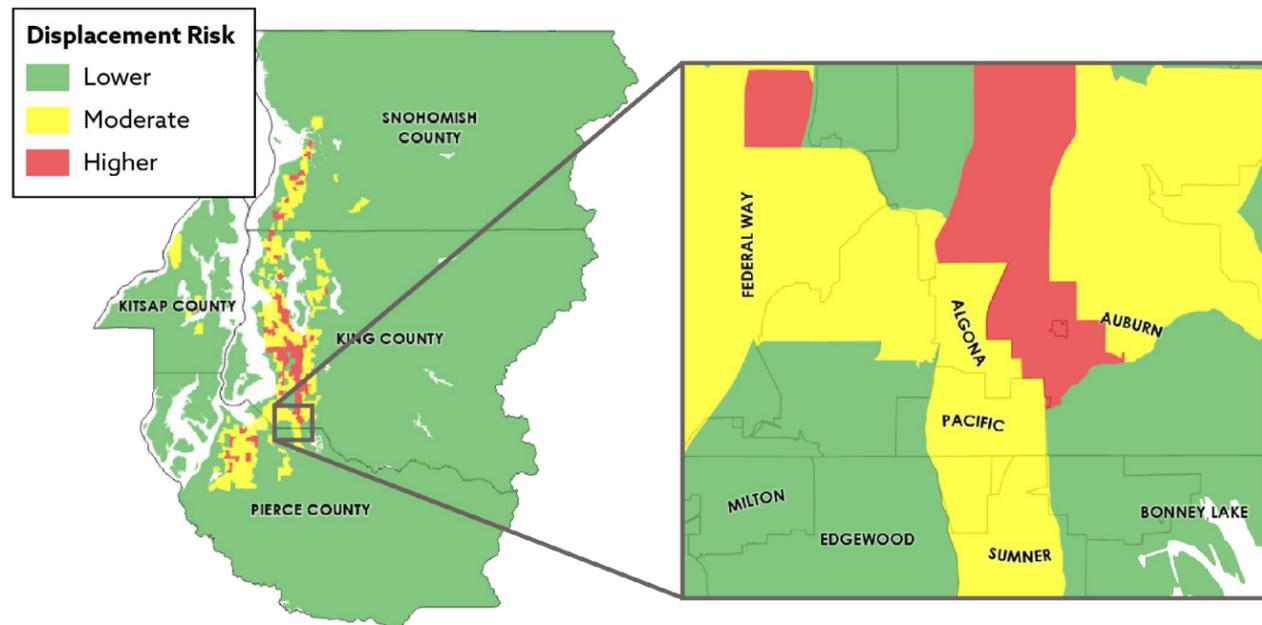
1. Socio-Demographics: Examines the race, ethnicity, linguistics, education, housing tenure and costs, and household income.
2. Transportation Qualities: Assesses access to jobs by car and transit and proximity to existing and/or future transit.
3. Neighborhood Characteristics: Analyzes the proximity of residents to services, retail, parks, schools, and high-income areas.
4. Housing: Reviews development capacity and median rental prices.
5. Civic Engagement: Measured by voter turnout.

Each category has multiple indicators that are standardized and weighted to determine an ultimate score. Each city's score is compiled into an overall index and risk level is determined by how the city fits in to the overall PSRC's data.

Scoring is broken down into three categories: high risk, moderate risk, and low risk. *Exhibit 13: PSRC Displacement Risk (Algona)* shows the PSRC's Displacement Risk Map describing Algona's displacement risk as moderate. This means that Algona scored more than half of the other cities in Pierce, Snohomish, Kitsap, and King Counties in the indicator categories listed above but was not in the top 10% of cities evaluated. Displacement risk is relative to the central Puget Sound region as a whole and does not encompass local factors.

⁶ PSRC, "Displacement Risk Mapping," 2019.

Exhibit 13: PSRC Displacement Risk (Algona)



Source: PSRC, "Displacement Risk Mapping," 2019.

Residents with Special Housing Needs

While it is vital to understand which households are struggling with housing costs across all economic segments of the community, it is also important to analyze how different household types are affected because of their distinct characteristics. Residents who are disabled may have special housing needs or require supportive services. They may be on a limited budget and have higher medical costs than the average household.

Exhibit 14: Households by Disability Status and Income Level (Algona) takes all the households with all the households with one or more housing problems (incomplete kitchen facilities, incomplete plumbing facilities, more than 1 person per room, or cost-burdened) and shows which of these households also has one or more member that falls into one of the four general disability categories. About 39% of households with a housing problem also have a disability status, and 87% of these households with a housing problem and disability status are low-income (80% AMI or less). It is important to be aware of these populations as the City is planning how to address the housing needs of the city as a whole.

Exhibit 14: Households by Disability Status and Income Level (Algona)

DISABILITY STATUS	EXTREMELY LOW-INCOME	VERY LOW-INCOME	LOW-INCOME	MODERATE INCOME	TOTAL HOUSEHOLDS
	(≤30% AMI)	(30-50% AMI)	(50-80% AMI)	(>80% AMI)	
Hearing or Vision Impairment	4	25	10	10	49
Ambulatory Limitation	15	15	25	4	59
Cognitive Limitation	4	10	15	4	33
Self-Care or Independent Living Limitation	15	10	15	4	44
None of the Above	70	95	65	40	270
Total	108	155	130	62	455

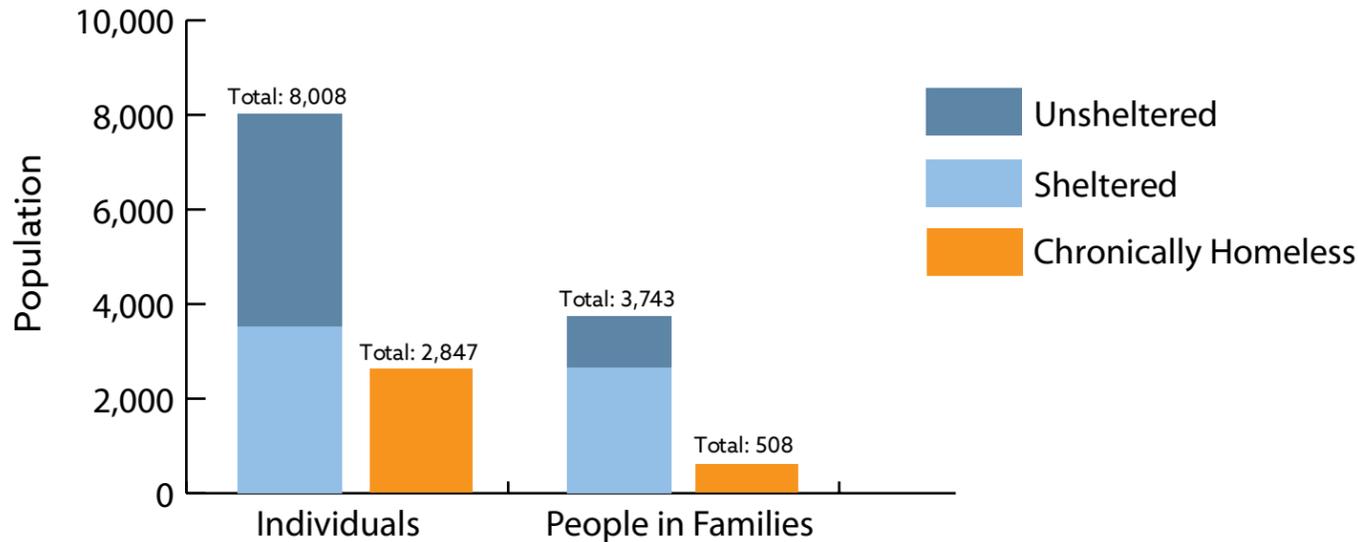
Source: HUD CHAS (based on ACS 2014-2018 5-year estimates).

Homelessness

As of 2020, there has been a 5% increase in people experiencing homelessness in King County since 2019. HUD estimates the number of homeless individuals and counts people in shelters, soup kitchens, and identified outdoor locations by working with local service providers to record an accurate count of homeless individuals, but it is likely that the number is underreported since service providers range in location, availability, and staffing. According to the 2020 Point-in-Time (PIT) Count, approximately 11,750 individuals or people in families are experiencing homelessness in the county. Only about half are in shelters, and 29% are chronically homeless. A summary of the count results is shown in *Exhibit 15: Point in Time Count 2020 (King County)*.

The intent of transitional housing is generally to house individuals or families for a limited time after a crisis, such as homelessness, job loss, or domestic violence, and stays can range from two weeks to two years. Transitional housing is a strategy in addressing the homeless crisis in longevity by setting people up for success by creating temporary housing security. Algona has no transitional housing. Algona also has no subsidized or income-restricted housing developments. Subsidized housing is important since it can potentially provide more permanent housing for homeless individuals or families that have little or no income.

Exhibit 15: Point in Time Count 2020 (King County)



Source: HUD, 2020.

How will the HNA and HAP address homelessness?

According to a report published by the Department of Commerce in 2017, the number of people experiencing homelessness has been increasing in Washington since 2013 following 8 years of steady improvement. Through an examination of the potential drivers of the upward trend, it was found that the increase is overwhelmingly caused by growing rents that have driven people at the margins into homelessness. It also looks at other perceived causes of homelessness such as family instability, overall alcohol and drug dependence, and lower educational attainment, all of which have been declining since 2013.

One factor that has intensified the problems caused by rent increases is very low vacancy rates. With low vacancy rates, people are priced out of one place and find it difficult to find another even when they have sufficient income or rental assistance to pay market rents. Vacancy rates below 3% are generally considered too low and can lead to housing price inflation.

In addressing the issue of homelessness, there has to be consideration given both to how to meet the needs of the people already experiencing homelessness and to how to prevent people from becoming homeless in the first place. As for the former, addressing the needs of the homeless population requires a multi-faceted systemic approach that includes housing, but also requires human services, health services, job trainings, and much more. Many of these factors are beyond the scope of what is covered in this Housing Needs Assessment and what can be confronted through a housing action plan. However, regarding the latter, considering the factors that may push people into homelessness and attempting to negate those is within the scope of the HNA and HAP. This proactive approach is still essential to addressing the issue at large.

2.4 WORKFORCE PROFILE

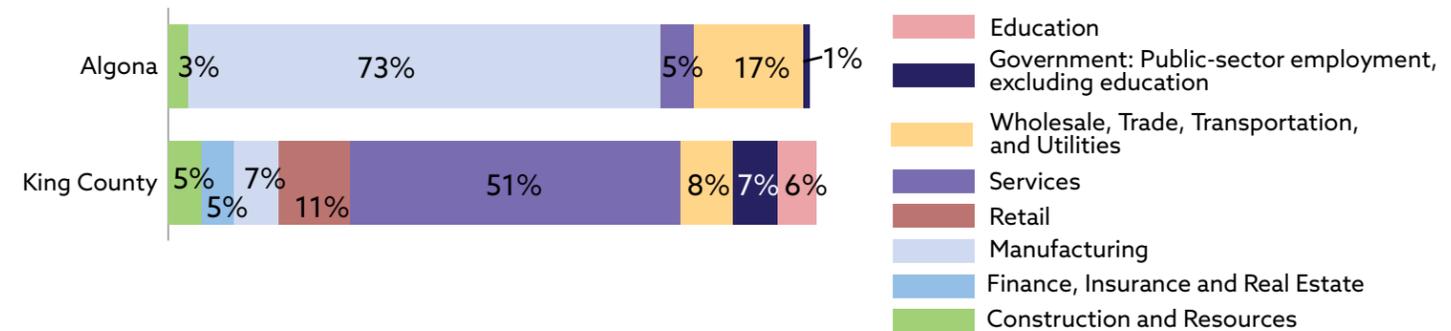
Citywide Employment

In 2020, PSRC identified the primary employment opportunities in Algona as Manufacturing (73%) and Wholesale, Trade, Transportation, and Utilities (17%), with a total of 2,296 jobs. In King County, the largest industry sectors are Services (51%) and Retail (11%). *Exhibit 16: Employment by Industry (Algona & King County)* graphically compares Algona and King County employment sectors. The employment categories shown in this exhibit are broader than the detailed North American Industry Classification System (NAICS) job sectors displayed on the next page.

Exhibit 18: Jobs Held by Residents by NAICS Industry Sector (Algona) is a table that displays within which industry sectors residents of Algona work compared with residents of the county. Most residents of Algona work in Manufacturing (14%) followed by Health Care and Social Assistance (12%) and Retail Trade (10%). The most common industry for county residents is Health Care & Social Assistance at 13%. Other large employment sectors for county residents include Professional, Scientific, and Technical Services (10%), Information (9%), and Accommodation and Food Services (9%).

A jobs-to-housing ratio of 2.19 indicates that Algona has less than half as many housing units compared to jobs. King County has a ratio of 1.48 (*Exhibit 17: Jobs-to-housing Ratio (Algona & King County)*). A jobs-to-housing ratio in the range of 0.75 to 1.5 is typically considered ideal for reducing vehicle miles traveled, meaning it is more likely people can live near where they work. *Exhibit 19: Job Density (Algona)* shows where jobs are in the city, showing a concentration along the northeastern corner of the city in the industrial area.

Exhibit 16: Employment by Industry (Algona & King County)



Source: PSRC, 2020.

Exhibit 17: Jobs-to-housing Ratio (Algona & King County)

	ALGONA	KING COUNTY
Jobs	2,296	1,430,940
Housing Units	1,048	969,234
Jobs-to-Housing Ratio	2.19	1.48

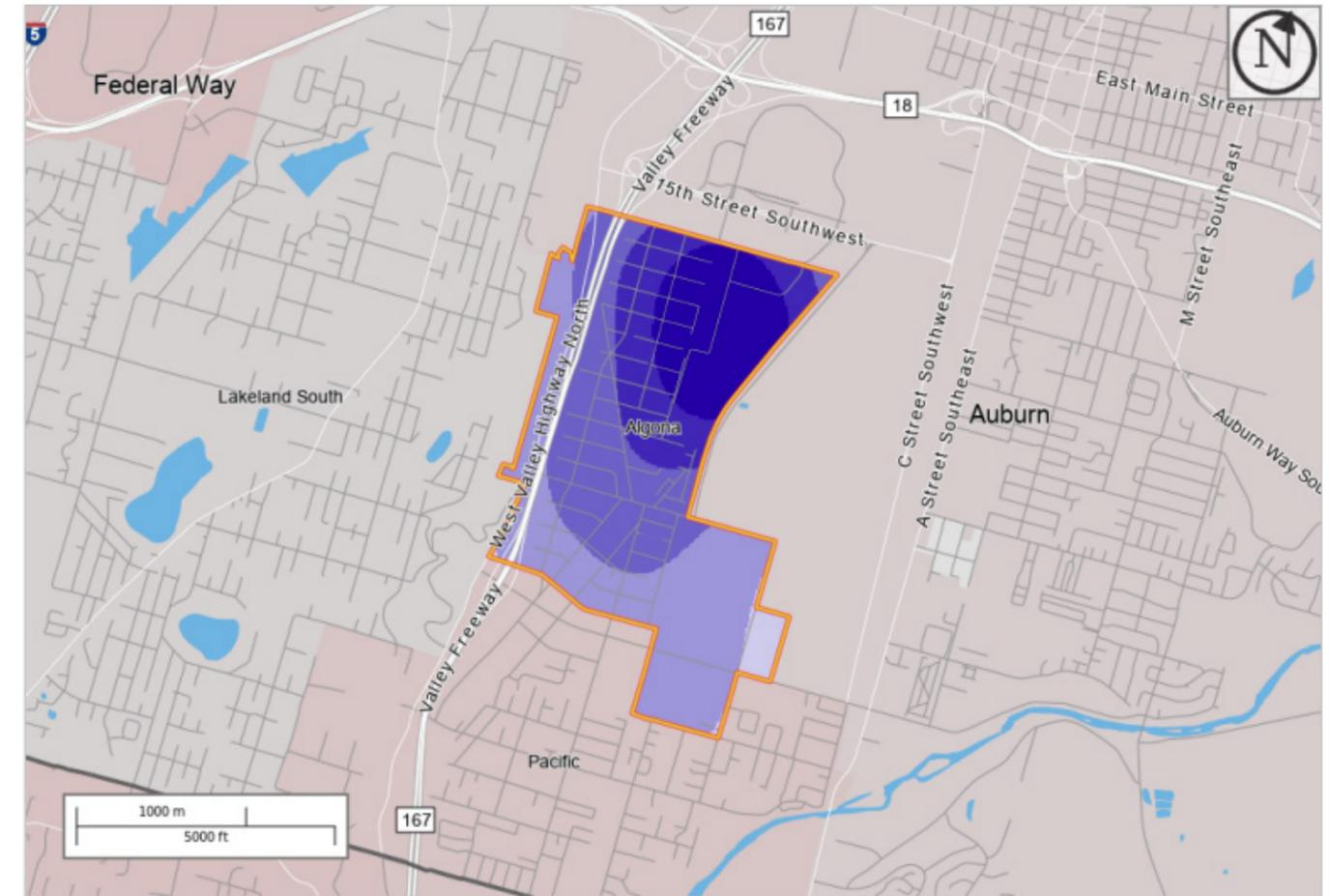
Source: PSRC, 2020; OFM, 2020.

Exhibit 18: Jobs Held by Residents by NAICS Industry Sector (Algona)

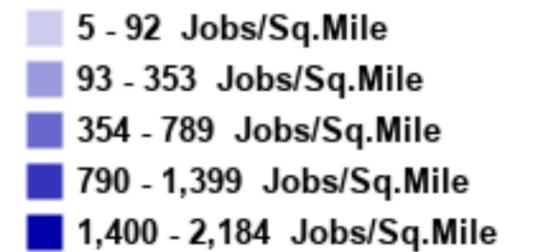
JOBS HELD BY RESIDENTS	ALGONA		KING COUNTY	
	COUNT	PERCENTAGE	COUNT	PERCENTAGE
Agriculture, Forestry, Fishing and Hunting	10	1%	4,089	0%
Mining, Quarrying, and Oil and Gas Extraction	1	0%	342	0%
Utilities	3	0%	3,923	0%
Construction	131	8%	50,383	5%
Manufacturing	240	14%	80,341	8%
Wholesale Trade	120	7%	44,981	4%
Retail Trade	168	10%	89,992	8%
Transportation and Warehousing	107	6%	42,669	4%
Information	40	2%	98,152	9%
Finance and Insurance	34	2%	35,431	3%
Real Estate and Rental and Leasing	26	2%	22,636	2%
Professional, Scientific, and Technical Services	74	4%	105,916	10%
Management of Companies and Enterprises	25	2%	26,028	2%
Administration & Support, Waste Management and Remediation	99	6%	61,451	6%
Educational Services	115	7%	83,551	8%
Health Care and Social Assistance	200	12%	133,494	13%
Arts, Entertainment, and Recreation	41	2%	24,003	2%
Accommodation and Food Services	127	8%	90,940	9%
Other Services (excluding Public Administration)	52	3%	38,659	4%
Public Administration	48	3%	29,301	3%
Education	0	0%	80,212	6%
Total	1,661		1,066,282	

Source: OnTheMap, 2019.

Exhibit 19: Job Density (Algona)



Source: OnTheMap, 2019.



Commuting

A factor to consider related to employment is the distance someone travels to and from work. Because a person’s job is often the place they travel to the most, the distance between home and their place of employment matters as it relates to what they spend on transportation costs. After housing costs, transportation costs are generally a household’s second largest expense. A picture of affordability is not complete without considering transportation.

Census OnTheMap data shows that almost all of the city’s workforce commutes from out of town to Algona for work. *Exhibit 20: Inflow/Outflow Counts of all Jobs (Algona)* shows the inflow and outflow of persons commuting to work. This map shows who is entering and leaving the Algona for work. About 8% of Algona’s workforce lives in Tacoma. About 75% of those employed in Algona commute less than 24 miles. About 164 people or 11% of workers commute more than 50 miles to work in Algona.

About 30% of workers living in Algona are employed in either Seattle or Auburn. As shown in *Exhibit 21: Employment Locations of Residents (Algona)*, other areas where Algona residents are employed include Kent (11%) and Renton (7%). Eighty-six percent (86%) of Algona residents commute less than 24 miles to their place of work.

It should be noted that this data is from 2019 and therefore from prior to the COVID-19 pandemic, which had a large effect on traditional commuting patterns. There was a period when most non-essential workers were working from home, thereby likely not incurring the transportation costs to which they had been accustomed. While many places of employment have shifted back to requiring employees to come back to the office full-time or allowing more of a hybrid approach, it is still too soon to exactly determine the lasting impacts the pandemic will have on the daily commute. Regardless, remote work in either a full-time or hybrid format seems like it will remain an option long-term for many employees. While transportation costs associated with a commute may not hold the same power as a factor when someone is choosing where they are going to live as it once did, it is still important to note when thinking about overall location affordability. Location affordability and the metrics that are considered are discussed later in this report.

Exhibit 20: Inflow/Outflow Counts of all Jobs (Algona)



Source: OnTheMap, 2019.

Exhibit 21: Employment Locations of Residents (Algona)

WHERE WORKERS WHO LIVE IN ALGONA ARE EMPLOYED	ALGONA	
	COUNT	PERCENTAGE
Seattle, WA	252	15%
Auburn, WA	242	15%
Kent, WA	184	11%
Renton, WA	109	7%
Tacoma, WA	85	5%
Tukwila, WA	79	5%
Federal Way, WA	60	4%
Bellevue, WA	57	3%
Puyallup, WA	42	3%
Sumner, WA	34	2%
All Other Locations	517	31%
Total	1,661	

Source: OnTheMap, 2019.

Employment Projections

Long term employment projects are prepared by the Washington State Employment Security Department (ESD) based on estimates of average annual job openings and population growth and breaks down anticipated employment projections by industry for counties or groups of counties. The 2021 ESD Projections Report contains estimates for a 5 and 10-year window in King County. The industries anticipating the largest growth between 2019 and 2029 are Information, Retail Trade, and Professional and Business Services with an average growth rate of 4.21%, 2.79%, and 1.20% respectively.

KEY TAKEAWAYS: COMMUNITY OVERVIEW

Populations

- The overall population is increasing and has grown over the last 20 years.
- Algona is younger in comparison to the County median, with 30 years as the average age.
- Algona is more racially and ethnically diverse than King County.
- A third of Algona residents identify as either Hispanic or Latino or Asian. About a third Algona households speak a language other than English at home.
- There are a small number of households (4%) with limited English proficiency. Households with limited English proficiency speak Spanish, Other Indo-European languages, Asian and Pacific Languages, or other languages.

Households

- Algona is comprised of 78% homeowners and 22% renters which is higher than the County homeowner rate of 57%.
- There is a 4% vacancy rate in Algona, indicating a below average (6-8%) vacancy in housing units.
- The average household size in Algona is 3.53 persons which is higher than King County's average of 2.45.
- Algona's median income is \$74,844 which is about 73% of the County median income (\$102,594). Family household incomes (\$79,107) in Algona are less than the County median for families (\$128,694). Nonfamily households in Algona earn significantly less when compared to the County median for nonfamily households (\$49,719 versus \$66,157).
- Forty-four percent (44%) of Algona households are considered low-income, earning 80% AMI or less.
- Proportionally, extremely low-income households are the most cost-burdened income category, with 52% being severely cost-burdened.
- Thirteen percent (13%) of renters are severely cost-burdened, and 20% are cost-burdened.
- Eighty-six percent (86%) of Black or African-American renters are cost-burdened. Half of Asian renter households are severely cost-burdened.
- Thirty-three percent (33%) of white owners are cost-burdened, with 14% being severely cost-burdened. Forty-three percent (43%) of Black or African-American owners are severely cost-burdened. About a third (29%) of Asian owner households are cost-burdened, with 21% being cost-burdened and 8% being severely cost-burdened. Forty-two percent (42%) of Hispanic owner households are cost-burdened, 18% are cost-burdened and 24% are severely cost-burdened.
- PSRC's Displacement Risk Map describes Algona's displacement risk as moderate.
- Eighty-seven percent (87%) of households with a housing problem and disability status are low-income (earn less than 80% AMI).

Workforce Profile

- About 89% of Algona's workforce commutes from out of town.
- Algona's jobs-to-housing ratio is 2.19, indicating there are more than double the number of jobs compared to housing.
- 86% of Algona residents commute less than 24 miles to work.
- The top two industries for employment in Algona are Manufacturing (73%) and Wholesale, Trade, Transportation, and Utilities (17%).

Part 3: Housing Conditions

3.1 HOUSING INVENTORY

Housing Units by Type and Size

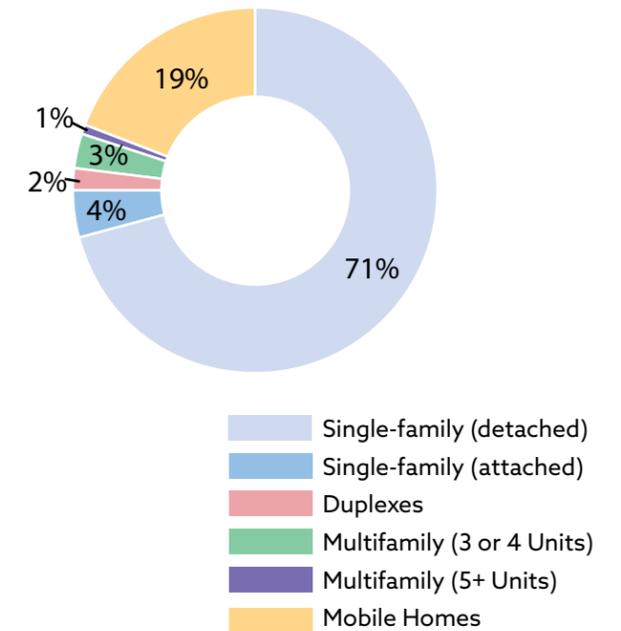
As of 2021, there are 1,048 housing units in Algona, representing a 19.4% increase in supply since 2000. Three-quarters (75%) of housing units are single-family homes. *Exhibit 23: Housing Inventory by Type (Algona)* describes the breakdown of housing units by type existing in Algona. Beyond single-family, the second most common housing type is mobile homes (19%). The remaining existing units are split between duplexes (2%), units in multifamily buildings with 3 to 4 units (3%), and units in multifamily buildings with 5 or more units (1%).

One fifth of households (19%) only have one person and a quarter of households (26%) have 5 or more members. The remaining 55% is split between 2-member households (24%), 3-member households (17%), and 4-member households (14%). Three-bedroom housing units are most prominent in Algona, representing 57% of the total. Studio or one-bedroom units (1%), 2-bedroom units (19%), 4-bedroom units (23%), and 5+ bedroom units (1%) account the remaining housing stock.

The available units do not align with the household sizes in Algona. For example, there is a shortage of larger units for households with 5 or more members and an oversupply of 3-bedroom units. One-person households represent 19% of Algona's population, but only 1% of the housing supply is made up of studio or one-bedroom units, suggesting that one-person households are occupying larger housing units.⁷

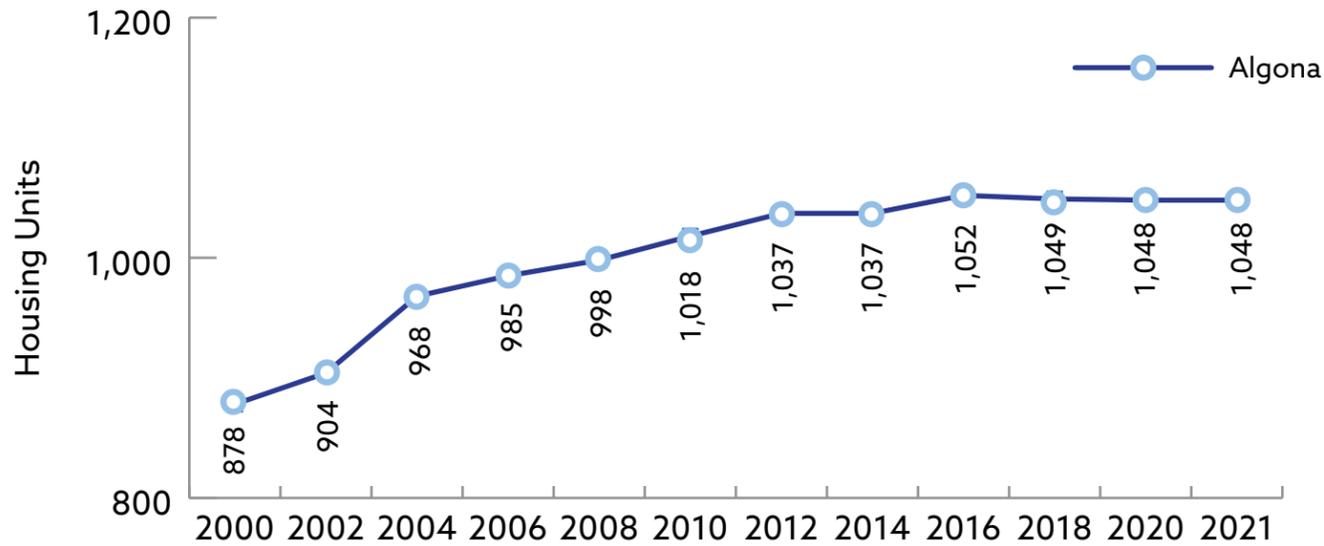
⁷ Source: 2015-2019 ACS 5-year estimates.

Exhibit 23: Housing Inventory by Type (Algona)



Source: 2015-2019 ACS 5-year estimates.

Exhibit 22: Housing Units, 2000 to 2021 (Algona)



Source: OFM, 2021.

Exhibit 24: Age of Housing Stock (Algona)

BUILT DATE	PERCENTAGE
Built 2010 to 2019	2%
Built 2000 to 2009	17%
Built 1990 to 1999	23%
Built 1980 to 1989	16%
Built 1970 to 1979	18%
Built 1960 to 1969	5%
Built 1950 to 1959	9%
Built 1940 to 1949	3%
Built 1939 or earlier	7%

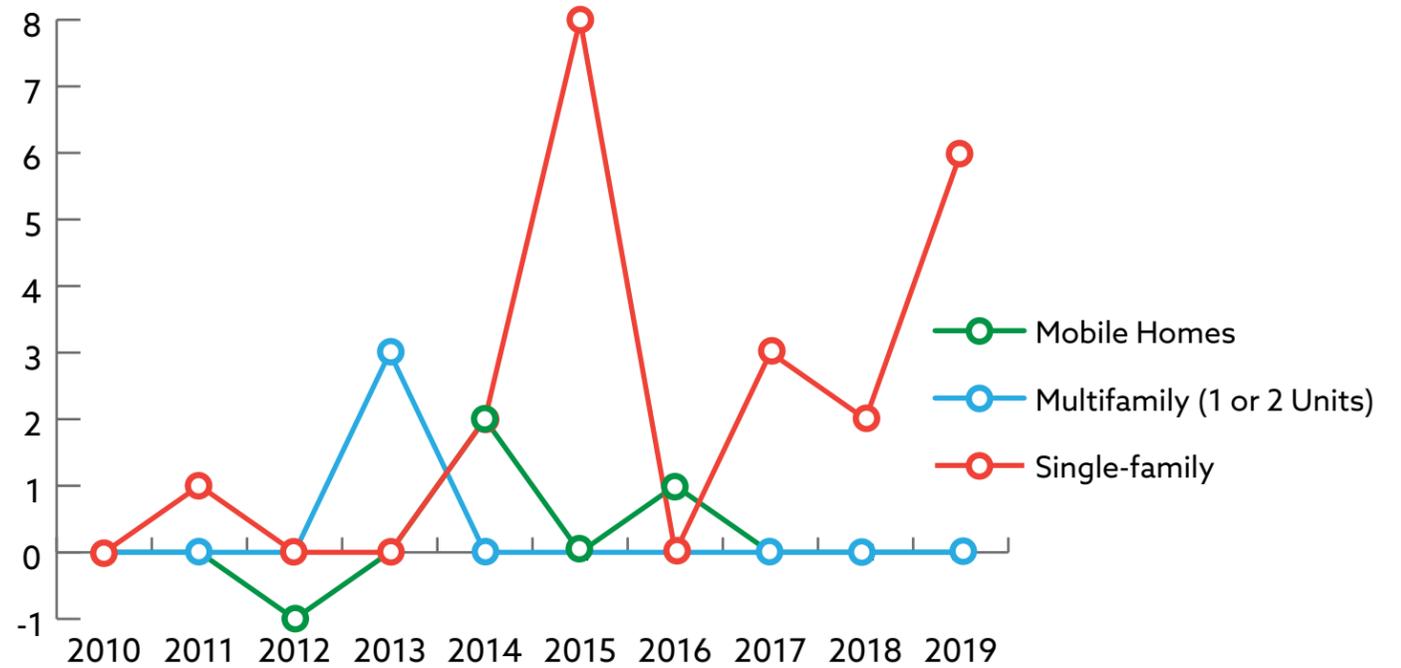
Source: 2015-2019 ACS 5-year estimates.

Housing Age and Production

Exhibit 24: Age of Housing Stock (Algona) shows the age of Algona’s housing stock. Eighty percent (80%) of Algona’s housing was built before 2000, with 23% built between 1990 and 1999. Seventeen (17%) of Algona housing was built between 2000 and 2009 and 2% was built between 2010 and 2019. No new housing units have been added between 2014 and 2019. Given the age of Algona’s housing, rehabilitation, maintenance, and repair costs will be a concern for most homes in the coming years.

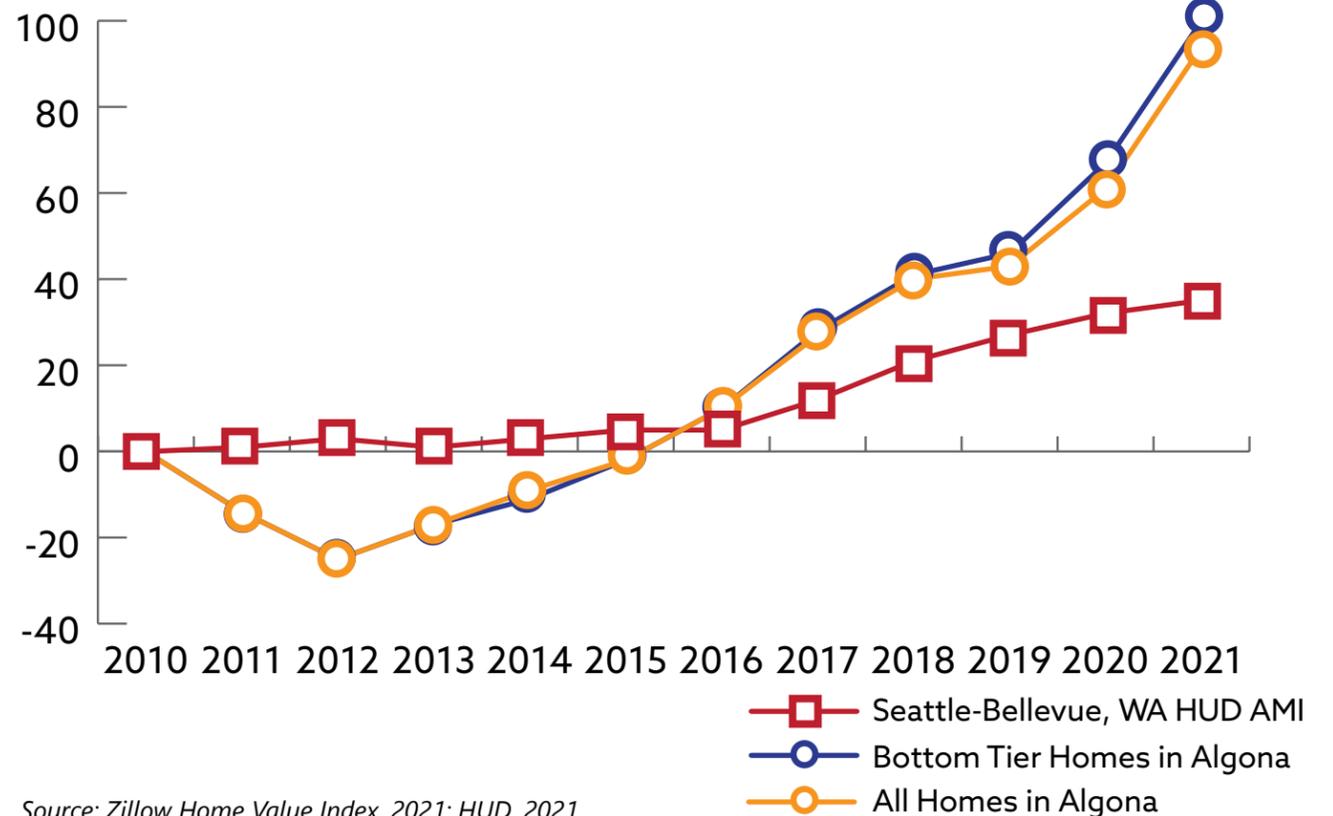
The PSRC records permit data on housing units and tracks what types of units are constructed or demolished, as shown in Exhibit 25: Permitted Units, 2010 - 2019 (Algona). Between 2010 and 2019, the City lost an average of 1 housing unit and gained an average of 2.5 new units annually. Eighty-nine percent (89%) of permits issued since 2010 were for single-family homes. The other permits include multifamily housing and mobile homes. Collectively, this data suggests that Algona’s housing development is primarily focused on single-family units.

Exhibit 25: Permitted Units, 2010 - 2019 (Algona)



Source: PSRC, 2019.

Exhibit 26: Percent Change in Home Values and HUD AMI Since 2010 (Algona)



Source: Zillow Home Value Index, 2021; HUD, 2021.

3.2 HOME OWNERSHIP

Home ownership is an important topic to consider since it is the main way most American families accumulate generational wealth. There are also typically more home ownership opportunities compared with rental opportunities in advantaged neighborhoods, which provide access to higher performing school districts, amenities, and social capital that lead to better opportunities. Of total housing units, approximately two-thirds (78%) are owner-occupied.

Demographically, Algona is a diverse community, with 49% of residents identifying as non-Hispanic white, 17% identifying as Hispanic or Latino, and 16% identifying as Asian. These demographics are loosely reflected in the homeownership percentages by race and ethnicity. Sixty-six percent (66%) of homeowners identify as white, 10% as Hispanic or Latino, and 18% as Asian.

Exhibit 27: Age of Owners (Algona) show the home ownership rate by age group. The represented age is that of the householder. The 45 to 54 and 65 to 74 age groups have the highest rates of ownership, at 96% and 89% respectively. Most other age groups, show more than half living in owner-occupied homes, except for the under 35 years age group, which has a home ownership rate of 48%, and the 85 years and over age group which has a 0% ownership rate because there are no households where the householder is 85 years or older. Typically, the 35 years and under age group has a lower rate due to lack of wealth accumulation from minimal years in the work force, high amounts of student loan debt, and the high cost of ownership.

Exhibit 26: Percent Change in Home Values and HUD AMI Since 2010 (Algona) shows the percent change in median home value and bottom tier home value from 2010 to 2021 in comparison to the percent change in HUD AMI. The data reflects the decrease in home value following the Great Recession at the end of the 2000s. However, median home values have been increasing consistently since 2016. In 2021, the

Exhibit 27: Age of Owners (Algona)

AGE OF HOMEOWNERS	PERCENTAGE OF HOUSEHOLDS IN AGE GROUP
Under 35 years	48%
35 to 44 years	71%
45 to 54 years	96%
55 to 64 years	86%
65 to 74 years	89%
75 to 84 years	83%
85 years & up	0%

Source: 2015-2019 ACS 5-year estimates.

median home value was \$453,106 which is nearly double the median home value in 2010 of \$233,753. This is reflective of the regional population boom and increasing housing shortage. Even the bottom tier home value, which are described by Zillow as those in the 5th to 35th percentile of all units by value, had increased by 101% from 2010 to 2021 to a value of \$404,581.

Over the same period, area median income has also grown but not to the same degree as home values. Between 2010 and 2021, the AMI was fairly stagnant the first half of the decade but eventually grew to \$115,700 which is a 35% increase from 2010. In 2019, Algona's household median income was \$74,844, which is lower than the Seattle-Bellevue, WA HUD AMI of \$108,600 during the same year. The key takeaway here is that median housing costs have far outpaced regional wage growth, meaning that ownership affordability is getting further and further out of reach.

Home Ownership Affordability

Exhibit 28: Cost of Home Ownership (Algona) describes the approximate incomes needed to afford a median or bottom-tier home. It also estimates annual income needed for a first time homebuyer, which is explained further in the Home Ownership Affordability call-out. To afford a median priced home in Algona, a minimum annual income of \$66,679 is required, which is 61% of HUD AMI and 89% of the City's median income. A bottom tier home requires a household income of \$58,557, or 54% of HUD AMI.

Exhibit 29: Percentage of All Households by Income Bracket (Algona) shows the distribution of household incomes and that 57% of households can potentially afford the median value home. Bottom-tiered homes are more affordable with 65% of households able to afford the monthly costs of \$1,465. It is important to note that data on household's savings is not available, so it is impossible to estimate how many of these households actually have enough savings for a down payment to become a homeowner.

Exhibit 28: Cost of Home Ownership (Algona)

	MEDIAN HOME	BOTTOM TIER-HOME	FIRST TIME HOMEBUYER
Sales Price	\$334,843	\$294,055	\$284,617
Assumed down payment	\$66,969	\$58,811	\$28,462
Mortgage amount	\$267,874	\$235,244	\$256,155
Monthly mortgage payment	\$1,270	\$1,115	\$1,251
Monthly Income Needed	\$5,557	\$4,880	\$5,296
Annual Income Needed	\$66,679	\$58,557	\$63,549
% of HUD AMI	61%	54%	59%
% of City Median Income	89%	78%	85%

Source: Zillow Home Value Index, 2019; HUD, 2019; 2015-2019 ACS 5-year estimates.

How is home ownership affordability calculated?

Home ownership affordability was calculated using the Zillow Home Value Index (ZHVI) which provides median home values for all ownership homes (single-family residential and condos) as well as averages among "Bottom Tier" homes (those in the 5th to 35th percentile of all units by value) and "Top Tier" (those in the 65th to 95th percentile of all units by value). The ZHVI represents the whole housing stock and not just homes that list or sell in a given month.

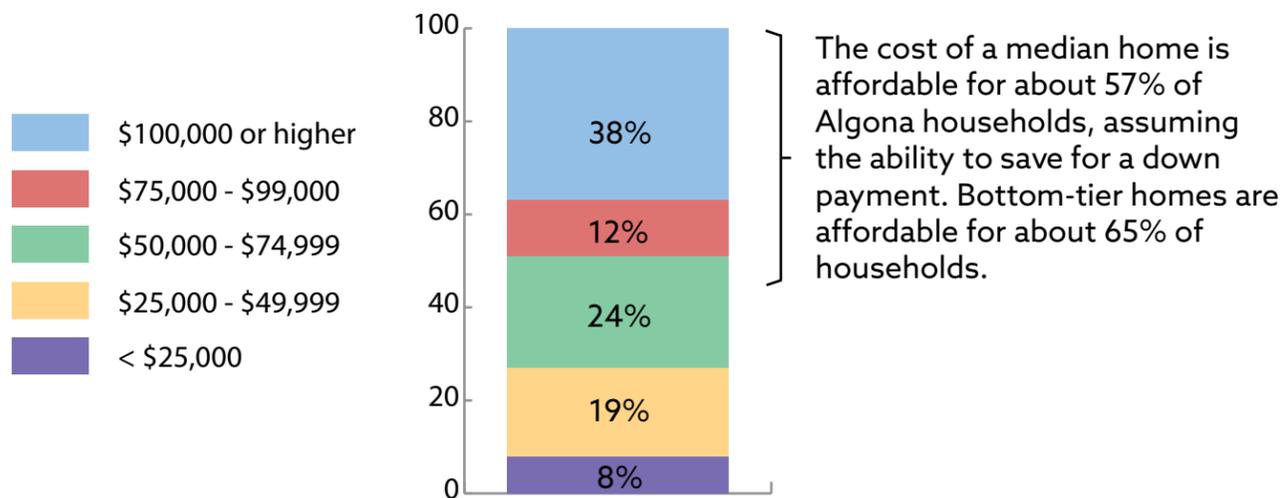
The monthly mortgage payment for these homes was calculated using several assumptions:

- The down payment is 20% for the Median Home and Bottom Tier Home calculations; therefore, the mortgage amount is 80% of the home value.
- Mortgage term is 30 years, so there are 360 payments over the course of the loan.
- Interest rate is the Freddie Mac national average for a 30-year fixed-rate mortgage from 2019.
- Monthly property taxes are assumed to be the county average.
- Monthly insurance payments are assumed to be 0.5% of the home's value.

The First Time Homebuyer calculations are based on a metric used by the Washington Center for Real Estate Research to assess housing affordability for a given area given the assumptions for a first-time homebuyer. These assumptions differ from those listed by assuming the home value is 85% of the median and the down payment is 10% of the home value.

These assumptions provided the monthly costs expected to be paid for the three home value types. The monthly costs were divided by .3 and multiplied by 12 to determine the minimum annual income needed to afford them (i.e., not be cost-burdened). Note that monthly utility payments are not included because of lack of data for estimating these costs, so affordability may be overestimated.

Exhibit 29: Percentage of All Households by Income Bracket (Algona)



Source: 2015-2019 ACS 5-year estimates.

3.3 RENTAL HOUSING

About a quarter (22%) of the city's housing stock is rental units, or approximately 196 housing units total. Most Algona renters identify as white (65%); the second largest racial or ethnic group of renters is Hispanic or Latino households (16%) followed by Black or African-American (14%). *Exhibit 30: Age of Renters (Algona)* show the number of renter households by age group, displaying the inverse percentages discussed previously in the Home Ownership section. The under 35 years age group makes up the most renter households at 52%. Besides the 85 years and over age group still being 0% due to no households in that age group being in the city, the lowest rate is among the 45 to 54 group at 4%, and the rest are all 30% or lower, representing the higher overall rate of ownership in Algona.

Rental Housing Costs

As of 2019, the median rent in Algona was \$1,215, which is nearly \$400 less than King County's median rent. Approximately three-quarters (74%) of households can afford the median rental cost. The median income in Algona is \$74,844 and an annual income of \$48,551 is required to afford a rental unit. *Exhibit 31: Median Gross Rent by Number of Bedrooms (Algona)* shows the median gross rent by number of bedrooms in Algona compared with the rents in King County. The data on rent in Algona is limited to units with 4 or fewer bedrooms due to the volume and types of available rentals. Algona rentals are consistently more affordable than the county median.

Exhibit 32: Affordability of Median Cost Rental Units (Algona) takes this analysis a step further by showing for which income ranges the median rents are affordable by number of bedrooms. Affordability of a rental housing unit ranges depending on the size of the unit available. The median rent for 2-bedroom and 3-bedroom units is affordable for all household making 80% of the median income and above. Someone making 50% of the city median income cannot afford a rental unit with multiple bedrooms but may be able to find a one-bedroom rental. Rental cost data of one-bedroom units is not available due to the limited supply in Algona.

HUD provides data on rental units available by income bracket compared with the income levels of renter households, shown in *Exhibit 33: Rental Units Available*

Exhibit 30: Age of Renters (Algona)

AGE OF RENTERS	PERCENTAGE OF HOUSEHOLDS IN AGE GROUP
Under 35 years	52%
35 to 44 years	30%
45 to 54 years	4%
55 to 64 years	14%
65 to 74 years	11%
75 to 84 years	17%
85 years & up	0%
Total	

Source: 2015-2019 ACS 5-year estimates.

by Income Bracket (Algona). For all renter households (earning below 80% AMI), there is ample supply of units available at the affordability level compared to number of households. The only under supply is for the renter households that earn over 80% of the AMI. However, the surplus in the lower ranges means these more affordable units would be available to them.

While the ACS does not provide rental vacancy information available at the city level, we can use the data for King County to gain an understanding of what renters in Algona may experience. The rental vacancy rate for King County is 3.3%, which is beneficial but is verging on being too low. A healthy housing market has a vacancy rate around 5%; rates below 3% are generally considered too low and can lead to housing price inflation.

Exhibit 31: Median Gross Rent by Number of Bedrooms (Algona)

BEDROOMS	ALGONA	KING COUNTY
No bedroom	-	\$1,307
1 bedroom	-	\$1,420
2 bedrooms	\$995	\$1,671
3 bedrooms	\$1,339	\$2,030
4 bedrooms	\$1,861	\$2,350
5 or more bedrooms	-	\$2,291
Median Gross	\$ 1,215	\$ 1,606

Note: These median rent prices are based on data from the most recent community survey. A limited supply of rentals, age of units, and location influence prices. Furthermore, some units are difficult to classify as they may have amenities not seen in this data. Things like communal spaces, fitness areas, or a convenient setting. Finally, modern studios often have more square footage than a traditional one-bedroom unit.

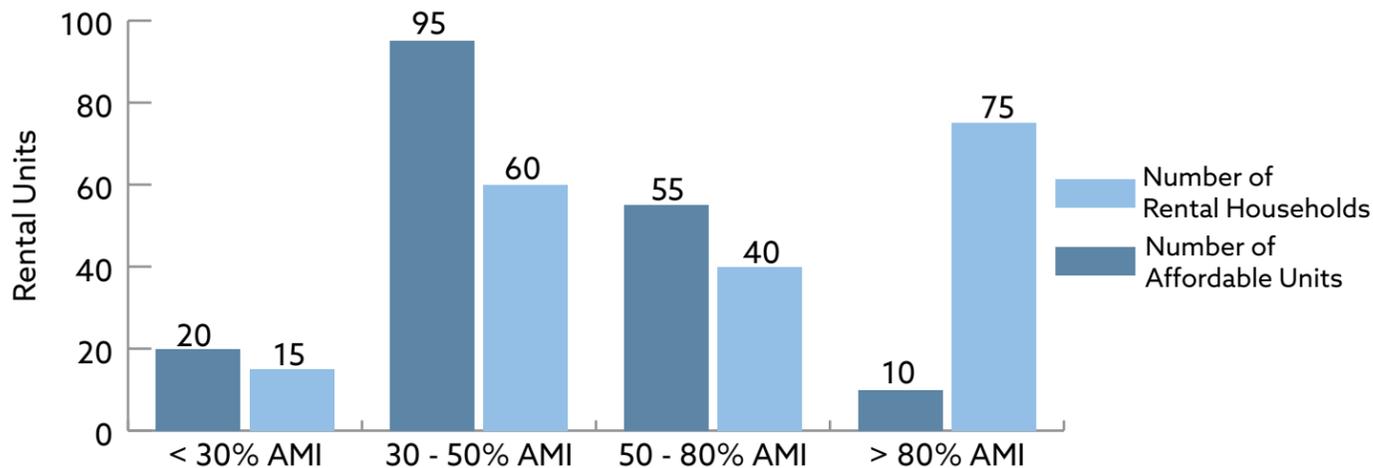
Source: 2015-2019 ACS 5-year estimates.

Exhibit 32: Affordability of Median Cost Rental Units (Algona)

HOUSEHOLD INCOME (% OF ALGONA MEDIAN INCOME OF \$74,844)	AFFORDABILITY OF AVERAGE COST RENTAL UNITS		
	2-BEDROOM	3-BEDROOM	4-BEDROOM
120%	YES	YES	YES
100%	YES	YES	YES
80%	YES	YES	NO
60%	YES	NO	NO
50% or less	NO	NO	NO

Source: 2015-2019 ACS 5-year estimates.

Exhibit 33: Rental Units Available by Income Bracket (Algona)



Source: HUD CHAS (based on ACS 2014-2018 5-year estimates).

3.4 SUBSIDIZED HOUSING

As mentioned previously, Algona has no subsidized housing units available to those households who qualify for income-restricted housing.

KEY TAKEAWAYS: HOUSING CONDITIONS

Housing Inventory

- There are 1,048 housing units in Algona, 75% of these are single-family homes.
- Three-bedroom housing units are most prominent in Algona, representing 57% of the total.
- One fifth of households (19%) only have one person and a quarter of households (26%) have 5 or more members.
- Algona’s housing supply is largely aging, with eighty percent (80%) built before 2000.

Housing Ownership

- Three-quarters of the city’s housing units are owner-occupied.
- Homeowners are primarily white (66%), Asian (18%), or Hispanic or Latino (10%).
- As of 2021, the median home value is \$453,106 which has doubled since 2010. This steady increase in home values began in 2016.
- The Seattle-Bellevue, WA HUD AMI has increased by 35% since 2010 to \$115,700 in 2021 but has not kept pace with increasing home ownership costs in the region.
- Approximately 43% of Algona’s households can afford a median priced home and 65% can afford a bottom-tiered home, assuming the household has enough money saved for a down payment.

Rental Housing

- About a fifth of the city’s housing stock is rentals (22%).
- Most Algona renters identify as white (65%); the second highest racial or ethnic group amongst renters is Hispanic or Latino (16%).
- The highest rate of renter households is among the youngest age group (under 35 years) at 52%.
- The median gross rent in Algona is \$1,215 which is about \$400 lower than the King County median.
- Generally, households earning 50% of the city’s median income cannot afford a multi-bedroom unit. Households earning 80% of the median income or higher can afford a two or three bedroom.
- Generally, available rental units align with need. There is an under supply of units priced for households making 80% or more of AMI.
- The rental vacancy rate for King County is 3.3% indicating that the rental housing market is healthy.

Subsidized Housing

- Algona has no subsidized housing units.

Part 4: Gap Analysis

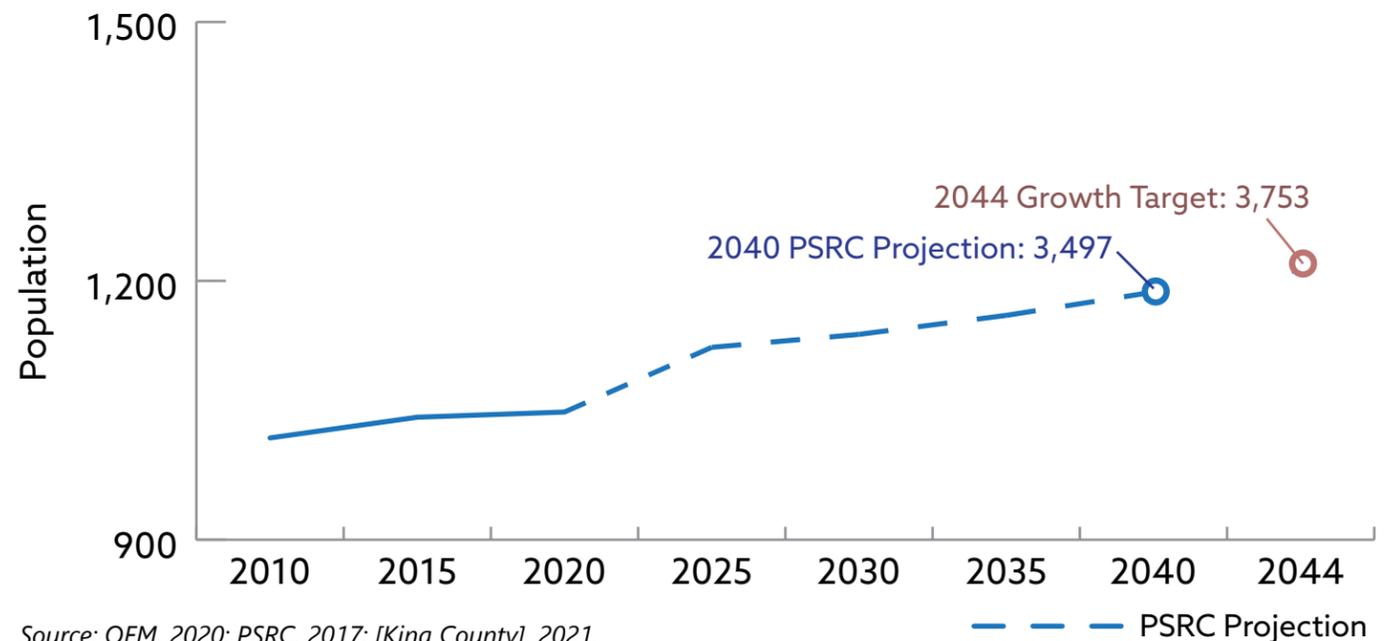
4.1 HOUSING NEEDED TO ACCOMMODATE FUTURE GROWTH

Every eight years, the Growth Management Act (GMA) requires counties to coordinate a review and evaluation of development and land supply. To meet this requirement, counties review cities and their respective growth targets, density goals, and available lands. This work aims to determine if cities have enough capacity to meet future growth needs. As population growth and housing needs are a regional matter, countywide targets are developed through a collaborative process. This process aims to ensure that all jurisdictions are accommodating a fair share of growth.

The 2021 King County Buildable Lands Report (BLR) provided Algona with a 2044 population growth target of 3,753 people. Based on this target and the 2019 population of 3,190 people, the City should plan for an average population growth of approximately 22.5 people per year until 2044. In 2017, PSRC produced projections to support the VISION 2040 regional growth plan. *Exhibit 34: Housing Demand Projections (Algona)* shows that Algona’s projected population for 2040 was 3,497. This does not differ significantly from the 2021 King County BLR growth target, indicating more recent trends still suggest Algona will grow at a similar rate to what was projected a few years ago. Vision 2050 passed in October 2020, but PSRC has not yet released their updated projections dataset.

Assuming Algona will maintain a similar average household size, the 2044 population target translates to a housing growth target of approximately 1,219 total units. This requires an average annual increase of 6.5 housing units from the 2019 total. Between 2010 and 2019, the city added an average of 3.5 units per year, or about 53% of the rate needed to keep up with the growth target. An increase in the rate of production is essential to meet the growth target, and the City should seek to ensure these new housing units meet the greatest needs of the current and future residents as laid out in this report.

Exhibit 34: Housing Demand Projections (Algona)



Source: OFM, 2020; PSRC, 2017; [King County], 2021.

Affordability Gap by Income Level

As housing supply and affordability elicit a regional focus, the analysis in the next few sections shows how the current and future housing supply in Algona can meet the needs of King County as a whole. To ensure the housing needs of all economic segments of the population are addressed and housing-related burdens are not simply transferred between jurisdictions, each community should attempt to take on its fair share of affordable housing. Policy H-1 of the 2021 King County Countywide Planning Policies sets a countywide need for housing in 2044 by percentage of AMI. The percentages are as shown in the table below.

Policy H-4 requires cities to conduct create an inventory that shows the affordability gap of the jurisdiction’s housing supply as compared to the countywide need. These percentages are applied to Algona’s current total household number in *Exhibit 35: Housing Needs, Existing Supply, and Gaps/Surplus by Income Level (Algona)* and *Exhibit 36: Housing Needs, Existing Supply, and Gaps/Surplus by Income Level (Algona)*.

Presently, there is not enough housing units priced for extremely low-income and moderate income and above households. The surplus in the very low-income range is close in size to the gap in the extremely low-income range, so hopefully extremely low-income households can find housing that is not much higher than what they can afford. This would lessen the severity of any cost-burden they are likely experiencing.

The surplus in the low-income range is not much lower than the gap in the moderate income and above range. If many households in the moderate income and above range can find housing that is even more affordable to them (affordable to the income range beneath them), then the chances that these households are cost-burdened are even lower. The reality is that households are competing for and living in housing units that are outside of what is affordable for their income range, but presently the countywide need does not differ much from the city’s supply.

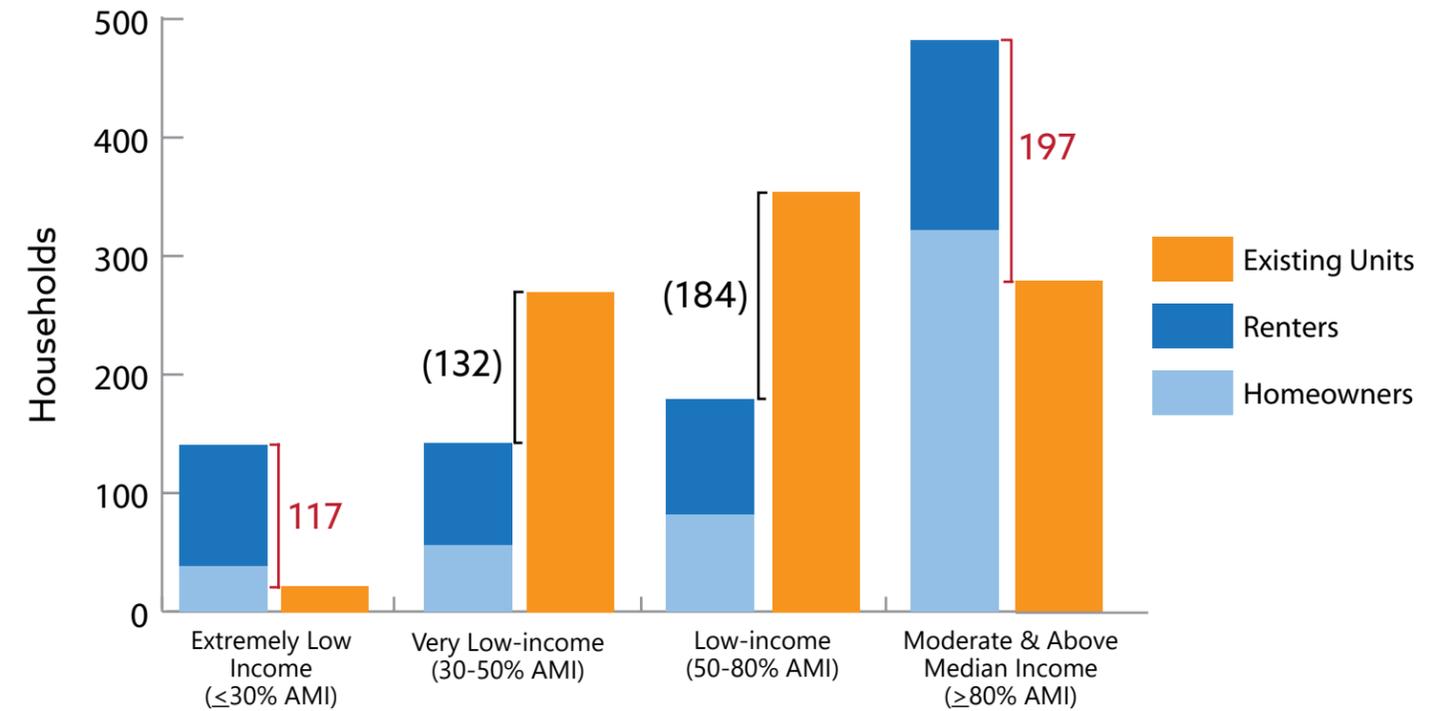
COUNTYWIDE NEED FOR KING COUNTY IN 2044		
INCOME CATEGORY	HOUSEHOLD INCOME	SHARE OF TOTAL UNITS
Extremely Low-Income	30% and below AMI	15%
Very Low-Income	31 - 50% of AMI	15%
Low-Income	51 - 80% of AMI	19%
Moderate Income and above	>80% of AMI	51%

Exhibit 35: Housing Needs, Existing Supply, and Gaps/Surplus by Income Level (Algona)

INCOME LEVEL	EXTREMELY LOW-INCOME	VERY LOW-INCOME	LOW-INCOME	MODERATE & ABOVE MEDIAN INCOME
	(≤30% AMI)	(30-50% AMI)	(50-80% AMI)	(>80% AMI)
Existing Need	142	142	180	482
Existing Housing	25	274	364	285
Existing Gap	117	(132)	(184)	197

Source: OFM, 2020; 2014-2018 ACS 5-year estimates; 2016-2020 ACS 5-year estimates; PSRC, 2019; HUD CHAS (based on ACS 2014-2018 5-year estimates); [King County], 2021.

Exhibit 36: Housing Needs, Existing Supply, and Gaps/Surplus by Income Level (Algona)



Source: OFM, 2020; 2014-2018 ACS 5-year estimates; 2016-2020 ACS 5-year estimates; PSRC, 2019; HUD CHAS (based on ACS 2014-2018 5-year estimates); [King County], 2021.

Future Housing Need by Income Level

Exhibit 37: Projected Housing Needs and Gaps by Income Level (Algona) and *Exhibit 38: Projected Housing Needs and Gaps by Income Level (Algona)* compare existing housing supply with the projected need based on the 2044 growth targets. This comparison assumes that the county income distribution will remain the same as the housing supply grows. For this analysis, owners and renters are grouped together. The 2044 gap numbers represent the largest housing supply needs. In other words, these numbers indicate where supply increases should be encouraged and does not explicitly define a lack of supply if growth targets are achieved. The gaps are based on existing supply of housing as it is hard to predict how much new housing will be built and where its price point will be. By 2044, it appears there will be a need for more housing in all ranges except for the very low-income range (30 to 50% AMI) and the low-income range (50 to 80% AMI).

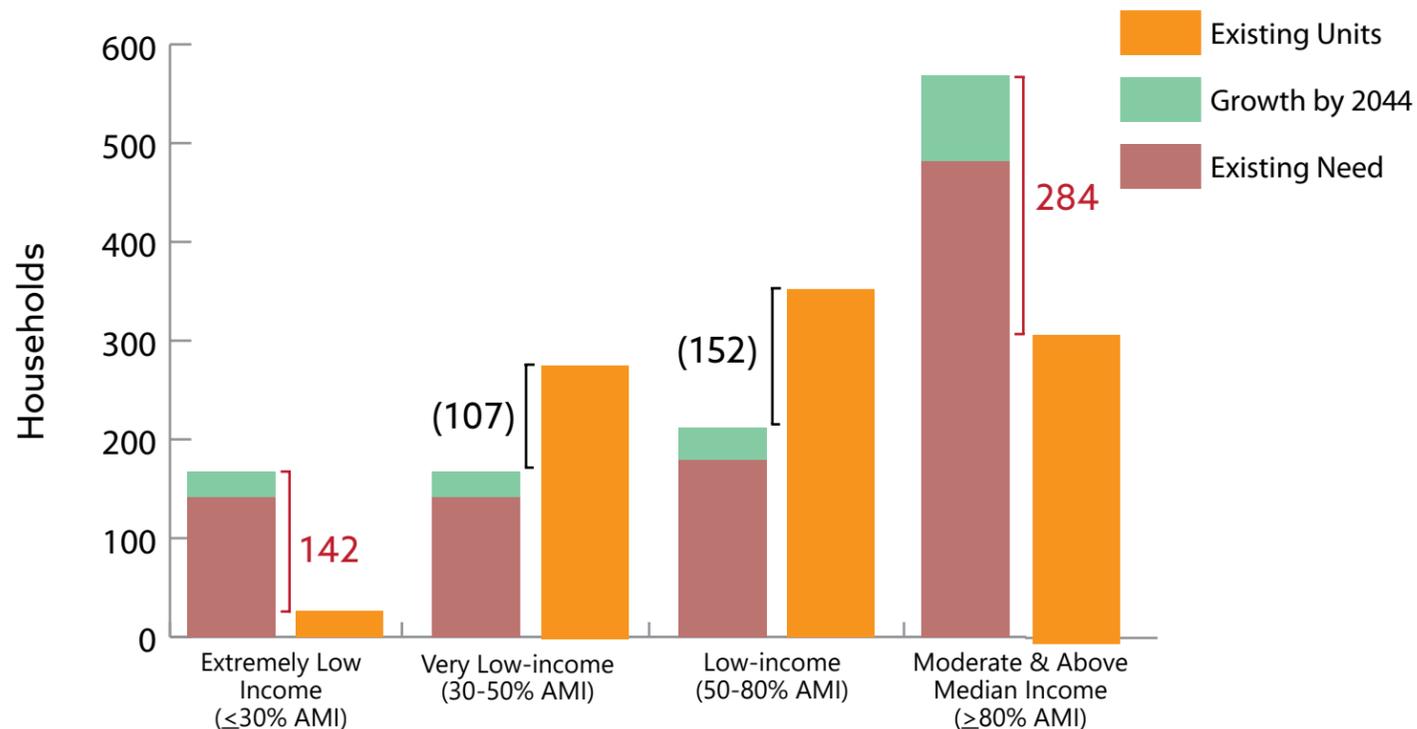
The widening gap for the moderate and above median income range will likely be filled by market forces. This will hopefully have a positive effect and reduce pressure on more moderately priced units, as long as displacement and the loss of existing affordable units are avoided, which may require city intervention. As for the widening gap for the extremely low-incomes ranges, it will be necessary for the City to consider how to increase the supply of housing at those levels through incentives for affordable housing developments or by encouraging nonprofits to provide rent-subsidized housing in the city.

Exhibit 37: Projected Housing Needs and Gaps by Income Level (Algona)

INCOME LEVEL	EXTREMELY LOW-INCOME	VERY LOW-INCOME	LOW-INCOME	MODERATE & ABOVE MEDIAN INCOME
	(≤30% AMI)	(30-50% AMI)	(50-80% AMI)	(>80% AMI)
Existing Need	142	142	180	482
Existing Housing	25	274	364	285
2044 Need	167	167	212	569
2044 Gap	142	(107)	(152)	284

Source: OFM, 2020; 2014-2018 ACS 5-year estimates; 2016-2020 ACS 5-year estimates; PSRC, 2019; HUD CHAS (based on ACS 2014-2018 5-year estimates); [King County], 2021.

Exhibit 38: Projected Housing Needs and Gaps by Income Level (Algona)



Source: OFM, 2020; 2014-2018 ACS 5-year estimates; 2016-2020 ACS 5-year estimates; PSRC, 2019; HUD CHAS (based on ACS 2014-2018 5-year estimates); [King County], 2021.

Exhibit 39: Current Gaps versus Projected Gaps Based on Existing Housing (Algona) gives a more in-depth look at how the existing supply gap is projected to change by 2044 by dividing the totals into owner versus renter-occupied units. This analysis extrapolates the existing county percentages of owner and renter households and applies them to the 2044 growth targets. As stated previously, the 2044 gaps are meant to show at which income levels, and for which type of units production should be prioritized to meet the housing needs of the city's future population. More units available for ownership are needed for both the extremely low-income range and the moderate income and above range. By 2044, more rental units will be necessary for all income range levels.

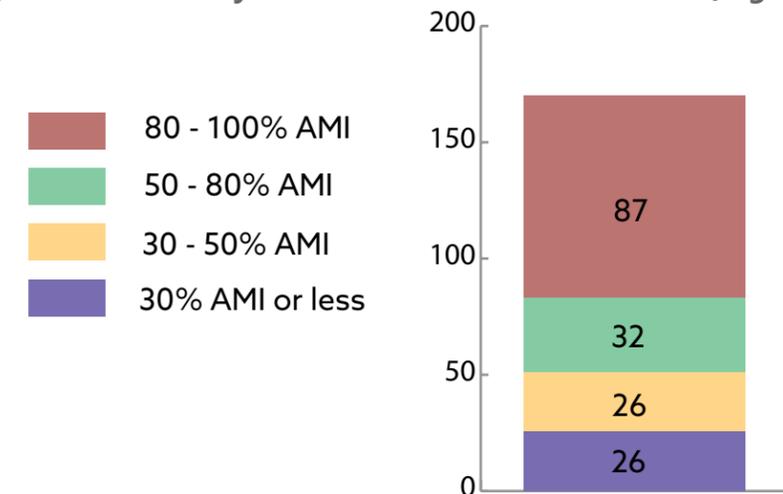
About 23% of the total units needed are ownership opportunities in the moderate income and above range, and 16% of the total units needed are rental opportunities in the extremely low-income range. Special attention will be needed to fill the gap in rental units for these households through the provision of income-restricted units as mentioned above. Exhibit 40: Housing Units Needed by 2044 to Accommodate Growth (Algona) summarizes the estimated new housing units needed by income level relative to HUD AMI to meet the 2044 growth target. Estimates are based on the current King County distribution of households by income level relative to HUD AMI.

Exhibit 39: Current Gaps versus Projected Gaps Based on Existing Housing (Algona)

	ALL UNITS		UNITS TO OWN		UNITS TO RENT	
	EXISTING GAP	2044 GAP	EXISTING GAP	2044 GAP	EXISTING GAP	2044 GAP
Extremely Low-income (≤30% AMI)	117	142	38	45	78	97
Very Low-income (30-50% AMI)	(132)	(107)	(123)	(113)	(9)	6
Low-income (50-80% AMI)	(184)	(152)	(222)	(207)	37	55
Moderate & Above Median Income (>80% AMI)	197	284	52	110	145	173

Source: OFM, 2020; 2014-2018 ACS 5-year estimates; 2016-2020 ACS 5-year estimates; PSRC, 2019; HUD CHAS (based on ACS 2014-2018 5-year estimates); [King County], 2021.

Exhibit 40: Housing Units Needed by 2044 to Accommodate Growth (Algona)



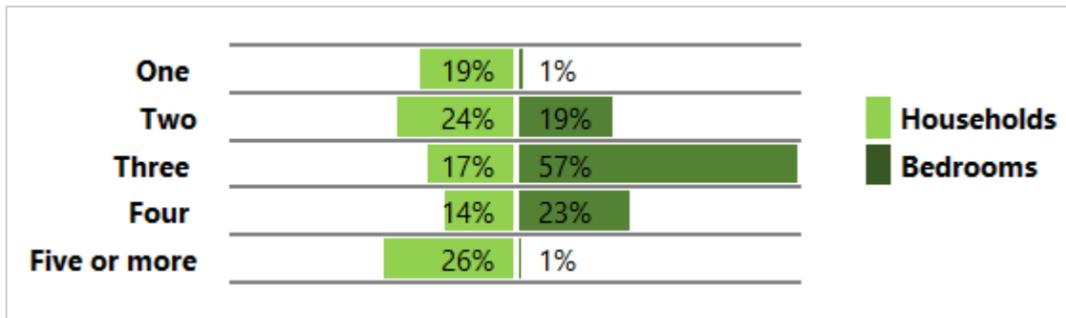
Source: OFM, 2020; 2014-2018 ACS 5-year estimates; 2016-2020 ACS 5-year estimates; PSRC, 2019; HUD CHAS (based on ACS 2014-2018 5-year estimates); [King County], 2021.

4.2 DIVERSITY OF HOUSING CHOICES

Having a variety of housing choices is important for a city to meet the diverse needs of its population. Algona’s housing supply is composed primarily of single-family units (75%); the second most common housing type is mobile homes (19%).⁸ While 19% of households in Algona have only one person, just 3% of units have one or fewer bedrooms. A lack of smaller units compared to the percentage of one person households is noteworthy since smaller units are typically more affordable. A quarter of Algona households (26%) have 5 or more members but housing units with 5 or more bedrooms only makes up 1% of the housing stock. This means that household size and housing unit sizes are not aligned. *Exhibit 41: Comparison of Household Size versus Number of Bedrooms (Algona)* shows Algona households in comparison to the number of bedrooms.

⁸ 2015-2019 ACS 5-year estimates.

Exhibit 41: Comparison of Household Size versus Number of Bedrooms (Algona)



Source: 2015-2019 ACS 5-year estimates.

Older Adults and Families with Children

Exhibit 42: Cost-Burdened Households by Type and Income Level (Algona) shows a few different household types that are cost-burdened in the city. Small families, which are families with 2 to 4 members (excluding older adults), make up the largest group of cost-burdened households. Ninety-one percent (91%) of them are low-income, earning less than 80% AMI. Many of these families likely have children since 42% of households in Algona have one or more people that are under 18. Housing concerns for families with children include sufficiently large housing units and proximity to schools, childcare facilities, and other amenities.

About 35% of households in Algona have one or more people that are 60 and over. Sixty-six percent (66%) of older adults living alone that are cost-burdened are very low-income or extremely low-income, earning less than 50% AMI. Older adults primarily consist of retired or retirement age individuals who rely on a variety of income sources, such as retirement benefits, social security, and accrued wealth. The ACS does not capture who is retired but does include data on who has retirement pensions and incomes. Retired individuals have a limited budget that must sustain them for the remainder of their lives, which ranges greatly based on health, location, and lifestyle. Older adults have higher medical costs that may also contribute to financial insecurity. Those living in families may experience financial constraints as a result of more people living in the household that also require financial assistance or resources. Older adults choosing to age in place may require additional support services such as home modification, transportation, recreation and socialization, yard care, or care management and counseling.

Exhibit 42: Cost-Burdened Households by Type and Income Level (Algona)

HOUSEHOLD TYPE	EXTREMELY LOW-INCOME	VERY LOW-INCOME	LOW-INCOME	MODERATE INCOME	ABOVE MEDIAN INCOME	ALL COST-BURDENED HOUSEHOLDS
	(≤30% AMI)	(30-50% AMI)	(50-80% AMI)	(80-100% AMI)	(>100% AMI)	
Older Adult Family	4	4	4	0	0	12
Older Adults Living Alone	4	4	4	0	0	12
Large Family	35	28	15	4	0	82
Small Family	4	79	40	8	4	135
Other	24	19	20	0	0	63
Total	71	134	83	12	4	304

Source: HUD CHAS (based on ACS 2014-2018 5-year estimates).

Older Adult Family: Two persons, either or both age 62 or older

Older Adults Living Alone: A person 62+ living alone

Large Family: Families with 5 or more members

Small Family: Families with 2-4 members (excluding older adult families)

Other: Non-family, non-elderly adult households (including those living alone or with housemates)

Subsidized and Income-Restricted Units

As discussed earlier, there are no subsidized or income-restricted units in Algona. These types of units are one of the most important types of housing a city requires to ensure all housing needs are met. Without such units, it is difficult for many low-income households to avoid being cost-burdened. Furthermore, among these units, variety is necessary for the diversity of household types.

4.3 LAND CAPACITY ANALYSIS

In addition to preparing the 2044 growth targets, the King County BLR analysis determined the remaining capacity within the city based upon developable land. This was done for both employment and housing capacity. Although both are important for planning growth and development within the city over the next couple of decades, this report is mainly concerned with the latter. A land capacity analysis calculates the amount of vacant, partially used, and underutilized lands as well as land that has potential for redevelopment. This process identifies the potential for land within a community's boundaries to accommodate anticipated housing growth given the current zoning restrictions. As of 2019, Algona has a remaining net capacity of 266 units. To meet the 2044 population growth target, Algona needs around 170 new units, which means there is a surplus capacity of 96 units.

Zoning Considerations

Another component of the land capacity analysis estimates the expected types of housing that will be built with the remaining capacity based on the zoning of the land where the capacity lies. This relies on the assumption that land zoned for lower densities will be developed with single-family units and that land zoned for higher densities will be developed with multifamily units. Another assumption used for the analysis is that single-family units will likely provide opportunities for homeownership while multifamily units will likely be occupied by renters. Although these are just assumptions, the exercise allows for a comparison between the current mix of owners versus renters in the city with the type of opportunities the remaining capacity may provide.

Exhibit 43: Zoning of Land Capacity Compared with Current Tenure (Algona) shows that about 59% of the remaining vacant or redevelopable land in Algona is zoned for lower density residential uses. This land will most likely be developed as single-family residential. This is about 15% lower than the current percentage of households that are owners. Approximately 41% of the land is zoned for multifamily uses that may provide rental opportunities in the future, and presently 22% of households are renters. With this remaining capacity for lower density and higher density zoned land, the split of owner versus renter households is likely going to align closely with the future need.

Exhibit 43: Zoning of Land Capacity Compared with Current Tenure (Algona)

ZONING CAPACITY	PERCENTAGE OF LAND WITH REMAINING CAPACITY ZONED FOR:	HOUSEHOLD TENURE PERCENTAGES, 2019	CURRENT TENURE
Single-family	59%	78%	Owner
Multifamily	41%	22%	Renter

Source: ([King County], 2021; 2015-2019 ACS 5-year estimates.)

Another interesting comparison from the land capacity analysis compares the anticipated number of units, divided by type, with the projected need. The projected need is based on the 2044 growth targets, and it has already been shown that there is small surplus capacity in terms of total units. *Exhibit 44: Zoning of Land Capacity Compared with Projected Need (Algona)* displays the approximate totals of the remaining capacity broken down into single-family versus multifamily. This is evaluated against the projected 2044 need of owner-occupied and renter-occupied units as taken from the gap analysis. Surplus capacity results when comparing the number of owner-occupied units with the projected need. A smaller surplus of rental units is found when comparing the need with the expected zoning capacity. However, this is where the assumptions that lower density development provides ownership opportunities and higher density development provides rental opportunities may be tested. The projected demand for ownership opportunities and the surplus capacity of land available for multifamily development may lead to the production of condominiums or other high density ownership options in Algona.

Exhibit 44: Zoning of Land Capacity Compared with Projected Need (Algona)

ZONING CAPACITY	CAPACITY REMAINING IN UNIT TYPE PER ZONING:	2044 PROJECTED NEED	CURRENT TENURE
Single-family	157	90	Units to Own
Multifamily	109	80	Units to Rent

Source: OFM, 2020; 2014-2018 ACS 5-year estimates; 2016-2020 ACS 5-year estimates; PSRC, 2019; HUD CHAS (based on ACS 2014-2018 5-year estimates); [King County], 2021.)

4.4 HUD LOCATION AFFORDABILITY INDEX

As a last glimpse at overall affordability of Algona and how different household types may be experiencing financial difficulties, *Exhibit 45: HUD Location Affordability Index (Algona)* shows the results of the Location Affordability Index (LAI) for the city. The LAI was developed by HUD and the US Department of Transportation (DOT) in 2013 to better understand housing and transportation costs for specific geographies. This joint effort of HUD and the DOT stems from the reality that, aside from housing, transportation is the largest expense for most households. The index models eight different household profiles, shown in the table below, that vary by percent of area median income, number of people, and number of commuters. The calculations account for twenty-four measures such as monthly housing costs, average number of rooms per housing unit, average vehicle miles traveled per year, walkability, street connectivity, and others. These eight model households are not meant to represent specific groups but are rather useful for relative comparison to the digester’s particular situation. Broken down to the neighborhood (census tract) level, the LAI offers what percentage of their income each household profile would typically spend on housing and transportation costs. This information can be useful to the general public, policymakers, and developers in determining where to live, work, and invest.

Version 3, the most recent version of the LAI, was published in March 2019. Its data sources include the 2016-2012 5-year American Community Survey, 2014 Longitudinal Employer-Household Dynamics, and a few others. The eight household profiles modeled for the LAI are displayed. Please see the accompanying table for descriptions of each of the household types. Five out of eight of the household profiles (Very Low-Income Individual, Working Individual, Retired Couple, Single-Parent Family, and Moderate Income Family) are shown to be cost-burdened, or paying 30% or more of their income on housing costs. If this were the only measure of affordability under consideration, as it has been treated in this report thus far, Algona would still appear unaffordable to most households. Still, no household profiles are shown to be severely cost-burdened, or paying 50% or more of their income on housing costs. However, once transportation costs are brought into the conversation, the lack of affordability in Algona becomes even more concerning. All profiles spend 30% or more of their income on housing and transportation costs combined, and all but two profiles spend over 45%, which is the maximum portion of income that should be spent on both types of costs. If this maximum is exceeded, HUD deems the location as unaffordable for the household profile in question. The most shocking number is the 58% of income spent on transportation costs by the Very Low-Income Individual profile, which brings their total spent on housing and transportation to 108% of their income.

The LAI shows how accessibility to work and amenities cannot be overlooked when addressing a city’s affordability issues, especially when accessibility itself is one of the determinants of housing costs. The high accessibility of a walkable, well-located neighborhood is normally added into the price of the rental and for sale housing there. Conversely, housing in a more rural area with lower access to opportunity will be priced at a discount. If a household living in a more rural area is paying only 20% of their income on housing but also 20% of their income on transportation and their urban counterpart is paying 30% of their income housing but only 10% on transportation, the more rural household should not be considered to have a more affordable living situation. The LAI clearly shows that Algona should contemplate both housing and transportation costs if attempting to increase overall affordability for residents.

HOUSEHOLD TYPE	INCOME	SIZE	NUMBER OF COMMUTERS
Median Income Family	100% AMI	4	2
Very Low-Income Individual	National poverty line (\$11,880 for a single person household in 2016)	1	1
Working Individual	50% AMI	1	1
Single Professional	135% AMI	1	1
Retired Couple	80% AMI	2	0
Single-Parent Family	50% AMI	3	1
Moderate Income Family	80% AMI	3	1
Dual-Professional Family	150% AMI	4	2

Exhibit 45: HUD Location Affordability Index (Algona)

HOUSEHOLD PROFILE	SHARE OF INCOME SPENT ON	PERCENTAGE	HOUSEHOLD PROFILE	SHARE OF INCOME SPENT ON	PERCENTAGE
 Median-Income Family	Transportation	21%	 Retired Couple	Transportation	14%
	Housing	27%		Housing	35%
	Housing + Transportation	49%		Housing + Transportation	49%
 Very Low-Income Individual	Transportation	58%	 Single-Parent Family	Transportation	29%
	Housing	49%		Housing	39%
	Housing + Transportation	108%		Housing + Transportation	69%
 Working Individual	Transportation	25%	 Moderate-Income Family	Transportation	20%
	Housing	30%		Housing	32%
	Housing + Transportation	55%		Housing + Transportation	52%
 Single Professional	Transportation	11%	 Dual-Professional Family	Transportation	15%
	Housing	20%		Housing	23%
	Housing + Transportation	31%		Housing + Transportation	38%

Source: (HUD (based on ACS 2012-2016 5-year estimates).

KEY TAKEAWAYS: GAP ANALYSIS

Housing Needed to Accommodate Future Growth

- Algona will need to increase its average rate of production of 3.5 units per year between 2010 and 2019 to around 6.5 units annually to meet its 2044 growth target.
- Accounting for the income distribution within the county, there is not enough housing in Algona to meet the countywide need for extremely low-income and moderate income and above households based on what they can afford (not be cost-burdened).
- A widening gap in the lowest income range by 2044 means Algona will likely need to consider how to increase the supply of housing at those levels through incentives for affordable housing developments or by encouraging the provision of more rent-subsidized housing.
- For all existing gaps, an effort should be made to preserve the housing that is currently available at those price points.

Diversity of Housing Choices

- By comparing the household sizes and number of bedrooms provided in units in Algona, there do not appear to be enough smaller units or enough large units which could provide sufficiently sized, more affordable housing options for single-person households and 5 or more person households.
- Small families and older adults living alone are two household types that are currently experiencing proportionally higher rates of cost-burden.

Land Capacity Analysis

- As of 2019, Algona has enough vacant or redevelopable land to meet its 2044 growth targets.
- About 59% of the land that is vacant or redevelopable is zoned for lower density or single-family development, and 41% is zoned for higher density or multifamily development.
- The current mix of owner households versus renter households is 78% owners versus 22% renters.
- The gap analysis projects that 90 owner-occupied units and 80 renter-occupied units will be needed by 2044 to meet the growth targets.

HUD Location Affordability Index

- According to the LAI, five household profiles (Very Low-Income Individual, Working Individual, Retired Couple, Single-Parent Family, and Moderate-Income Family) are shown to be cost-burdened. Furthermore, once transportation costs are estimated, only two profiles (Single Professional and Dual-Professional Family) do not spend more than 45% of their household income on housing and transportation costs combined.
- The Very Low-Income Individual profile is estimated to typically spend more than their annual income (108%) on housing and transportation costs.

NEXT STEPS

This Housing Needs Assessment identifies Algona's current and future housing needs. In addition to the HNA, the Housing Action Plan will be informed by a public engagement effort and an assessment of existing city policies and regulations. Housing Action Plan strategies will address identified needs and policy changes and will be presented to Council for review and adoption in 2023.

[Page is intentionally left blank]

Housing is absolutely essential to human flourishing. Without stable shelter, it all falls apart.

**-Matthew Desmond
American Sociologist**

APPENDIX C

Public Engagement Summary

Prepared by: Cyrus Oswald, Assistant Planner

Reviewed by: Niomi Montes de Oca, Senior Planner

143 INTRODUCTION

143 PURPOSE OF ENGAGEMENT

144 METHODS

144 STAKEHOLDER METHODS

144 INTERVIEW METHODS

144 SURVEY METHODS

145 FIRST STAKEHOLDER INPUT MEETING PROCESS RESULTS

145 HOUSING CHARACTER

145 CONCERNS

145 NATURAL ENVIRONMENT

146 SECOND STAKEHOLDER INPUT MEETING PROCESS RESULTS

146 INCREASED PERMITTING

146 PRESERVATION

146 INCENTIVES

146 STREAMLINED PERMITTING

147 COMMUNITY MEMBER INTERVIEWS

147 PUBLIC EDUCATION
ADMINISTRATOR

148 PARTICIPANT EXPERIENCING
HOMELESSNESS

149 FIRST SURVEY RESULTS

149 RESPONDENT PROFILE

151 SIGNIFICANCE

151 HOUSING SATISFACTION

153 COMMUNITIES SERVED

154 HOUSING PREFERENCES

155 HOUSING SOLUTIONS

157 LIMITATIONS

159 SECOND SURVEY RESULTS

159 RESPONDENT PROFILE

161 SIGNIFICANCE

161 HOUSING SATISFACTION

163 COMMUNITIES SERVED

165 HOUSING PREFERENCES

167 HOUSING SOLUTIONS

169 HOUSING ASSISTANCE

170 LIMITATIONS

171 CONCLUSION

171 MISSING MIDDLE HOUSING

172 PRESERVING CHARACTER
IN LIMITED SPACE

172 INFRASTRUCTURE

173 APPENDIX A: SEPTEMBER STAKEHOLDER NOTES

173 HNA DISCUSSION ACTIVITY 1

175 HNA DISCUSSION ACTIVITY 2

178 APPENDIX B: OCTOBER STAKEHOLDER GROUP NOTES

181 APPENDIX C: COMMUNITY MEMBER INTERVIEWS

181 PRINCIPAL JAMES RILEY INTERVIEW

183 STEPHEN: UNHOMED ALGONA MAN

184 APPENDIX D: FIRST SURVEY SUMMARY

189 APPENDIX E: FIRST SURVEY WRITE-IN RESPONSES

193 APPENDIX F: SECOND SURVEY SUMMARY

205 APPENDIX G: FIRST SURVEY WRITE-IN RESPONSES

INTRODUCTION

Purpose of Engagement

The City of Algona is developing a *Housing Action Plan* to create a strategy for the future housing needs of the of the Algona community. Algona, which sits in King County between Tacoma and Seattle, was historically an agricultural and resource producing area and now is mostly comprised of low-density, single-family development. The City's population has increased over the last twenty years paralleling the growth of the regional economy. The purpose of Algona's *Housing Action Plan* (HAP) is to encourage housing conditions appropriate for Algona's population today and tomorrow.

The City of Algona applied for and received grant funding allocated by the Washington State Department of Commerce as part of E2SHB 1923. This grant funding has enabled the development of a HAP, which resulted in a June 2022 Housing Needs Assessment (HNA). The HNA evaluated the current and future housing needs of all economic segments within the community and is one part of the existing conditions used to develop a HAP. Community opinion and desires through the outreach process summarized in this document will also heavily inform the HAP.

The purpose of the *Housing Action Plan* Outreach Survey and Stakeholder Meeting Input Processes is to gather input from the community which can inform the update of the *Housing Action Plan*. Public outreach provides residents with the ability to participate in the long-range planning of their housing conditions. This document outlines the process by which the Algona community was engaged, as well as analysis of the feedback received.

METHODS

Stakeholder Methods

Two stakeholder groups met in September and October of 2022 to discuss the recently issued HNA and give their input on how future housing development should be encouraged. Three Algona residents were stakeholders in the first meeting, and four residents composed the second group. The stakeholders were volunteers from Algona who were identified as representative of the interests of the community and high impact people. Full notes on these meetings can be found in Appendix A and B.

Interview Methods

Algona community members were interviewed for their perspectives on the availability and affordability of housing in the city, and their personal experiences with local housing. Interviewees were recommended by city staff who identified individuals that had an understanding of the housing issues and were regularly engaged with residents of the community. Another interviewee was identified among survey respondents who expressed a willingness to be contacted for further questioning. One community member, out of the five who were contacted, volunteered to be interviewed over a video call. One Algona community member experiencing homelessness agreed to be interviewed after the Holiday Tree Lighting event in person and was compensated for their time.

Survey Methods

The first survey was distributed on the online survey platform Survey Monkey between May and August 2022. It collected 67 total responses and 31 write in responses. The survey was posted on the city website and social media. Full results on this survey can be found in Appendix C and D.

A second survey was distributed through December 2022 and January 2023 over Survey Monkey. Initial distributions took place at the December Holiday Tree Lighting event where flyers were passed out with survey information and participants were able to take the survey at the event on tablets. It collected 49 total responses and 22 write-in responses. This survey was posted on the City website, social media accounts, City Hall, at community events, and flyers were posted at 8 locations throughout the town. Full results of this second survey can be found in Appendix E and F.

FIRST STAKEHOLDER INPUT MEETING PROCESS RESULTS

The September stakeholder group expressed their preferences and concerns for the future of housing in Algona. Full notes can be found in Appendix A.

Housing Character

Community members felt that new developments in Algona should meet the character of the existing housing stock. As one group member noted, Algona is in a valley and anything over two stories may interfere with existing viewsheds. Similarly, people expressed that apartments deviate too far from the existing housing character and would not fit into the current housing stock. People felt that duplexes could work if they don't resemble apartment buildings, and people were open to exploring the three or four family units if they remained under the two-story limit. Residents don't want new development to interfere with the existing development pattern.

Concerns

The group believed there were some inherent spatial limitations to future development in Algona. Members noted that Algona is a small jurisdiction with little undeveloped area suitable for housing and no surrounding unincorporated land available for annexation. There is broad public

support for wetland preservation in Algona, however they also present a legal barrier to development in their vicinity. Group members were concerned the existing infrastructure, especially roadways, may not be able to support a larger population. The group expressed that space in Algona was one of the largest factors limiting development within the city.

Natural Environment

There are green spaces in Algona which residents are keen to preserve. The Sunrise Blueberry farm, the swampland on the south side of the city, and the open space between 11th Ave and Boundary Blvd were all identified by stakeholders as valuable open spaces. The Sunrise Blueberry Farm is a woman owned organic blueberry farm which is currently in the low-density residential zone. The Algona Wetland Preserve is a project to design and implement an enhancement program for the wetland south of the Boeing plant to increase education, community engagement, and recreation opportunities. The open area on 11th avenue referred to is currently undeveloped and zoned for general commercial activities but contains potential wetlands which may inhibit development. Residents value green spaces in Algona.

SECOND STAKEHOLDER INPUT MEETING PROCESS RESULTS

A variety of housing strategies to increase the capacity of Algona's housing stock was presented to the stakeholders. The following analysis summarizes their input. Full notes can be found in Appendix B.

Increased Permitting

Legalizing more forms of missing middle housing (specifically triplex, fourplex, and cottage housing) could be a method to increase the number of homes in Algona. In response to the proposed methods, stakeholders advocated for smaller lot permitting. The group advised that smaller lots could meet density goals while maintaining community buy in and being sensitive to parking needs. Stakeholders noted that creating opportunities for ownership in Algona is very important to ensure that residents properly maintain their homes.

Preservation

Strategies to preserve existing affordable units in Algona were presented to stakeholders, including housing rehabilitation funding, city advertised housing resources, transfer of development rights initiatives, and historic preservation programs. Participants did not see much opportunity for historic preservation programs, as there are not many qualifying historic structures, and

limited space in Algona may render the land too valuable to justify limiting development. The group was not familiar with transfer of development rights programs and did not comment extensively on the viability of resource or rehabilitation programs.

Incentives

Forms of higher density development incentives were presented to stakeholders. The group commented that people would likely oppose a density bonus program associated with multifamily or rented units and expressed concern that density bonuses wouldn't facilitate quality development. The group considered density bonuses to encourage small lot or cluster single family home projects favorable to density bonuses for multifamily structures.

Streamlined Permitting

Allowing expedited permitting of new housing was presented to stakeholders as a method to meet Algona's housing needs. Creating predesigned ADU plans and lowering parking requirements were two ways presented to lower permitting costs. Stakeholders expressed that ADU predesigns would need to be for smaller unit types and were concerned that site environmental review and stormwater runoff requirements could present an obstacle for any preapproved designs.

COMMUNITY MEMBER INTERVIEWS

Community members were interviewed on their experience living in Algona, their observations through their unique perspective of the City, and their opinions on how the City can better serve its community.

Public Education Administrator

An administrator from Alpac Elementary agreed to participate in an optional interview regarding their experience with housing. The participant has worked for the school for ten years and has lived in Auburn for twenty years. While the participant does not live in Algona, they commute through Algona and work with children from Algona families, providing some insight and observations into how children perceive housing and income. Some of his observations about the children of Algona who attend his school include: perceived growth in household income with a decreasing number of families with children receiving “free and reduced” lunches, growing immigrant populations, and a significant percentage of students being transient (about 15%). The participant felt that Algona had a growing immigrant population that may have unique and unmet housing needs, and wanted the city to work with community-based organizations to better

capture their housing needs and barriers. The participant felt that Algona overall has a lack of affordable housing, multi-family housing options, and an aging or unmaintained housing stock.

While envisioning the future of Algona and what solutions seem appropriate for the unique demographics and housing needs, the participant responded that he would like to see more small-scale multi-family housing that maintains the rural feel of the city and fosters community and connection with common space. These would also provide people with homes that don't require much time and money to maintain. Additionally, Algona's industrialized areas directly abut residential uses. He would like to see a downtown area which both blends and provides a buffer between these spaces to help maintain the community and residential feel of Algona. Finally, the participant was very supportive of offering home-repair support to maintain the aging housing stock and encourage community accountability in maintenance. He felt there are some homes that appear derelict or abandoned, and that these homes can limit options in the housing stock because of expensive rehabilitation or long-term maintenance costs.

Participant Experiencing Homelessness

Participant has been experiencing homelessness for last five years (approximately 2017-2022) and has been living in the area around Algona for the past year. He once owned a successful concrete business in southern King County but was severely injured on the job. The injuries he sustained permanently disfigured his hands which still cause him great pain today. Without the ability to use his hands and no medical insurance coverage that granted him affordable access to ongoing medical assistance and surgery necessary to heal his hands, the participant lost his job, income and medical insurance. As a result, the participant has been homeless since approximately 2017 and has felt that the south King County region overall has a lack of assistance and resources, shortage of affordable, subsidized, or temporary emergency housing opportunities, and aggressive treatment by law enforcement.

As someone experiencing housing insecurity, the participant has a firsthand experience of how the existing services in the area around Algona function and the barriers that exist to exit homelessness. The participant felt a number of services should be provided in or around Algona to improve the likelihood of reducing existing homelessness and community blights experienced by residents that are a symptom of the homelessness crisis. Specifically, a foodbank, temporary emergency housing, and healthcare services, such as a mobile medical team for acute or chronic conditions and a needle-exchange program, should be provided to support the homeless community, reduce litter, and reprioritize policing efforts. Services should be provided both in Algona and in the southern King County region to support people experiencing homelessness. Services and secured shelter would give people an opportunity to exit homelessness and become financially independent. Relief from even one of these barriers made the participant feel empowered and optimistic.

FIRST SURVEY RESULTS

The analysis below describes the perceptions and aspirations of respondents as they pertain to housing in Algona. Due to rounding, percentages may not add to 100. Complete tabulation of data is given in Appendix C.

Respondent Profile

The survey respondent sample was older, whiter, and more affluent than the population of Algona. The city is 56% under the age of 34, while the sample was only 12% under the age of 34. Most of the sample (51%) was between 55-74, while this same age range represents only 18% of Algona. The sample was whiter, with 84% of respondents describing themselves as white compared to the 49% of the city that is white. Hispanic (6%), Asian (4%), and multiracial people (3%) were underrepresented at an average rate of three to one in the sample size, while Black and Native American people were not represented in the survey. Respondents owned their home (97% of the time) which is more than the city population (78%).

The sample responded as being less cost burdened (26% indicated housing costs were a serious financial burden) than the population of Algona, where 33% of households are cost burdened or severely cost-burdened. The sample worked outside 20 miles from their home (10%) less than the population at large, who commute more than 24 miles to work 14% of the time. The survey sample lived in smaller houses than the population, with 34% of the sample living in two-person houses compared to 24% of the city, and only 3% of the sample living in a house with seven people or more compared to the 10% of the population that lives in a comparable house size. The sample lived in single-family homes (90%) more than the city (71%). The sample is less cost burdened, works closer to home, and lives in smaller single-family homes more than the population. See Figure 1 for a visual summary of the respondent profile.

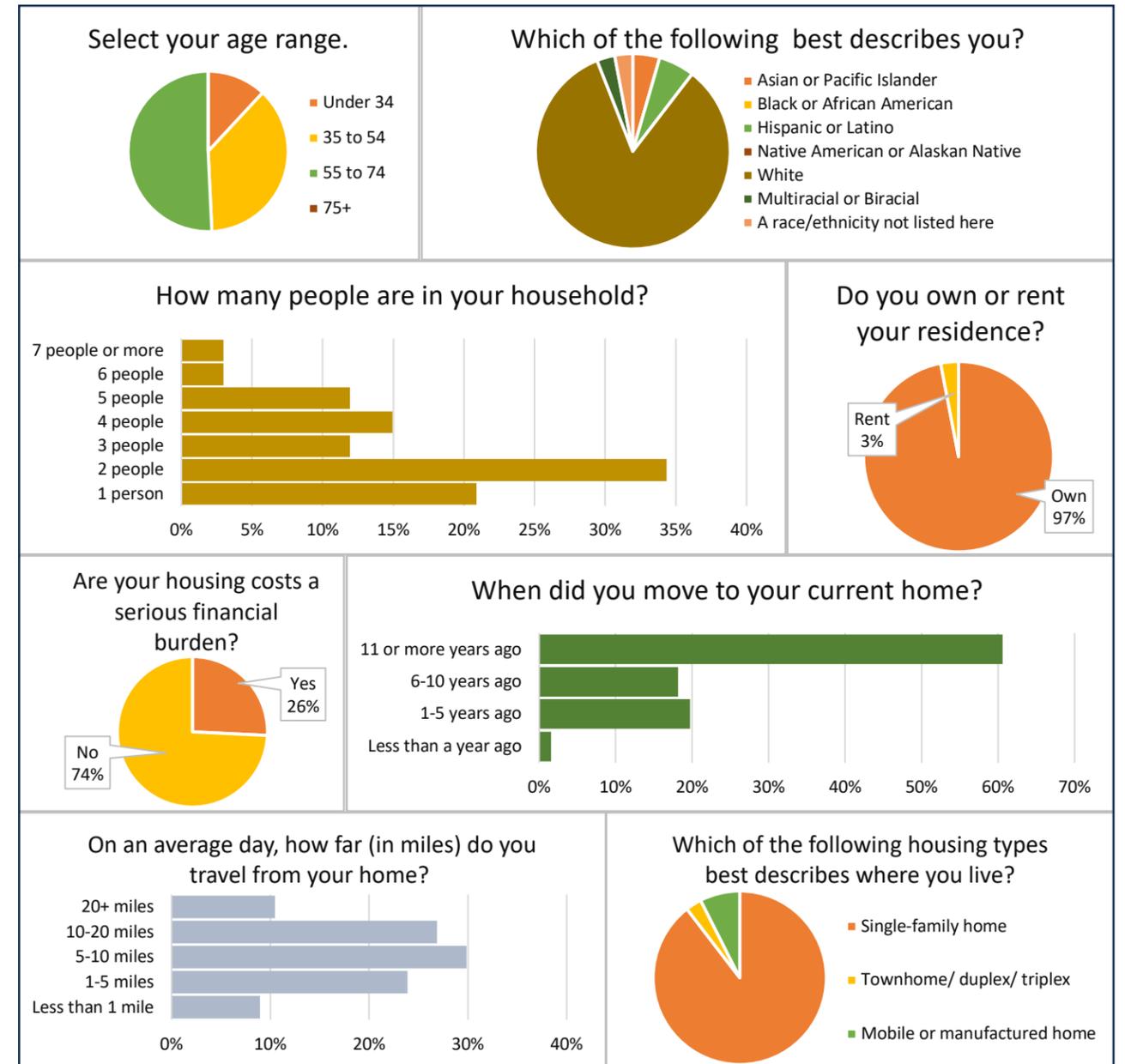


Figure 1: Summary of Respondent Profile

Significance

This survey received 67 responses, which is two percent of the city population. This sample size can be considered a significant amount although not representative of Algona as a whole, considering 97% of respondents were homeowners, mostly aged between 55-74, and mostly white.

Housing Satisfaction

In all categories surveyed, sample respondents were mostly satisfied with their home. Four fifths of respondents are satisfied with the proximity of their home to amenities, and many (74%) are satisfied with the distance to their work or school. Just under two thirds (65%) of respondents were satisfied with the age, condition, size, and cost of their home. Many residents responded to a free response question to express dissatisfaction with the condition of homes in their neighborhood. Some residents were unhappy with overcrowded streets, unattended landscaping, and run-down lots. Of the factors residents were polled on, residents were the least satisfied with the size of home, with only 14% of respondents dissatisfied or very dissatisfied. The full response breakdown is given in Figure 2, and an average of satisfaction rates across criteria is given in Figure 3.

How satisfied are you with your current housing in regard to the following criteria?

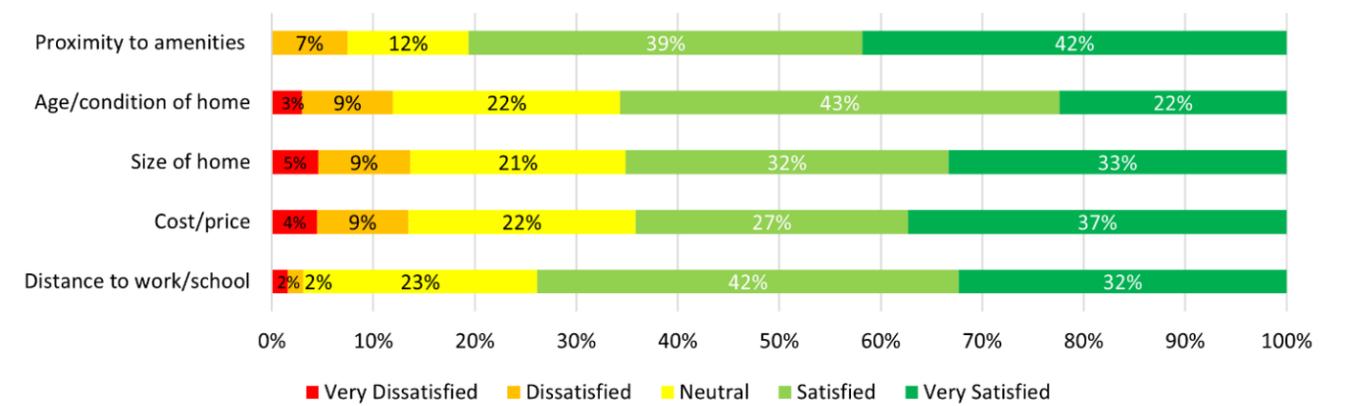


Figure 2: Breakdown of sample satisfaction with housing conditions.

Broad Satisfaction with Current Housing

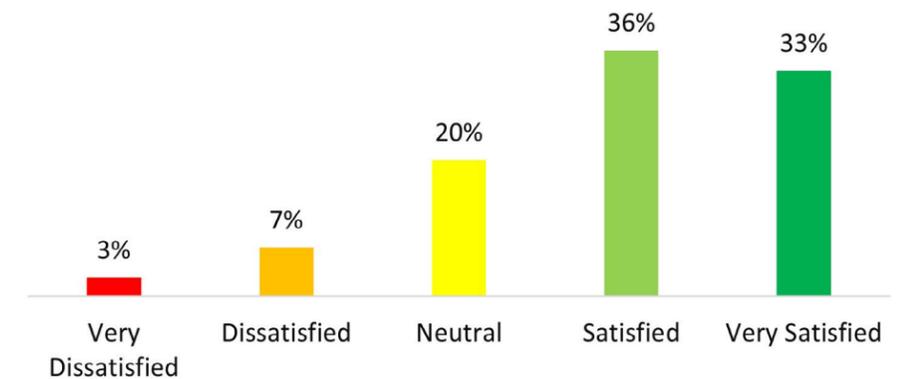


Figure 3: Broad sample satisfaction with housing conditions.

Communities Served

Respondents were asked to evaluate various descriptions of Algona. Eighty percent of the sample agreed that Algona was a great place to live, and no one strongly disagreed. Many people (54%) agreed that Algona has services and amenities that improve their quality of life. A third (30%) of the sample was concerned about being unable to live in Algona within the near future, with twice as many people totally unconcerned. Most of the sample felt that Algona is a good place for older people to live (67%) and that Algona is a good place for families to live (77). These results may be skewed: the respondent sample overrepresented the age range 55-74 almost three to one, and BIPOC were very underrepresented. Many (36%) felt that young people cannot find comfortable, adequate, and affordable housing in Algona. The full breakdown of sample statistics is in Figure 4.

How likely are you to agree or disagree with the following statements?

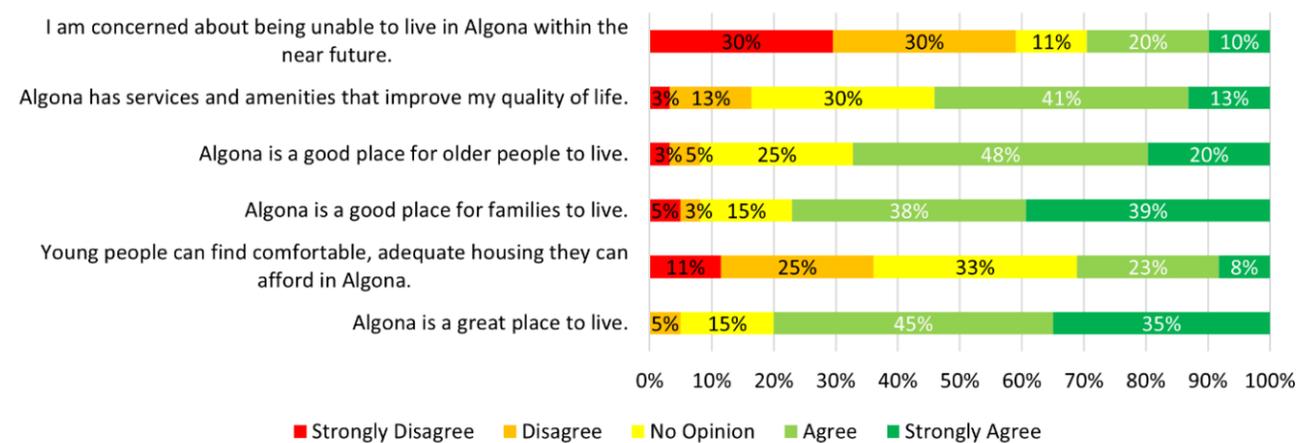


Figure 4: Breakdown of sample opinions on which communities the City of Algona best caters towards.

Housing Preferences

The sample was asked to describe what alternative or more affordable types of housing Algona needs. Respondents did not express that more housing development was needed in Algona: only two categories of housing receiving more than fifty percent support. The sample agreed that housing should be affordable to those who work in the community, with 56% agreement. Just over half (51%) of respondents thought smaller housing options for smaller households should be available, and few (8%) strongly disagreed. Opinion on affordable housing options was divided, with 83% evenly split between agreeing and disagreeing that more should be available. The sample expressed dislike for larger homes for large families (49%), emergency housing (70%), and rentals/apartments (72%).

Nearly a third of (28%) written in responses mentioned apartments, almost all of which (eight out of nine) expressed a negative opinion. Survey respondents expressed a preference against more renters in Algona: “Having apartments in Algona is a sure way to bring crime into our city. The tenants have no stake in the long-term health and livability of Algona”. More than half of respondents (70%) disagreed that Algona needs more emergency housing. Emergency housing options and services was also the most divisive issue: only eight percent of respondents had no opinion, compared to the average 16% per question who had no opinion. The community expressed that they do not want more development in the city, especially development of large structures.

Algona needs more...

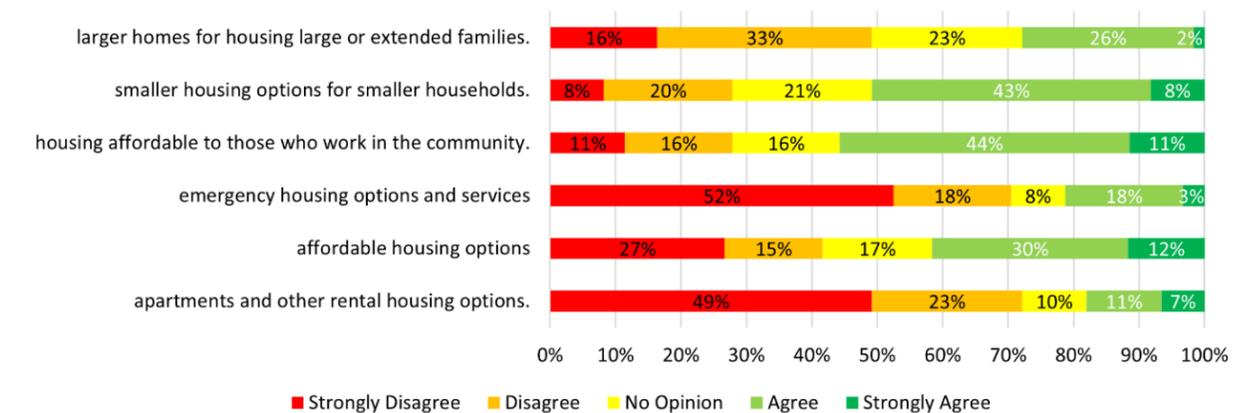


Figure 5: Breakdown of housing option preferences.

Survey respondents were asked to rank different types of home development. In line with the rest of the survey, multifamily housing scored the lowest. Senior/assisted living ranked first, followed by accessory dwelling units, townhomes/duplexes/triplexes, and manufactured housing. This suggests that of the options presented, the development of assisted living facilities and ADUs are the most publicly favorable method to increase density in Algona.

Housing Solutions

Residents were asked about a variety of housing solutions to poll potential solutions buy in. Broadly, residents believed solutions which preserve the existing housing stock should be prioritized over those which support affordable housing. Most respondents agreed that protecting residents from being displaced or forced out of their current housing (65%), ensuring housing is in good condition (72%), and providing support for older community members (77%) are good solutions which should be considered. Slightly over half (51%) of respondents felt that providing support for working families and fixed income cost burdened households should be considered. More than half (52%) of the sample thought that building dedicated affordable housing is not a good solution.

Outside of the most common type of housing in Algona (single-family homes), what type of housing would you like to see to accommodate the growing need? (Rank the choices by order of preference)

	Average Score	1	2	3	4	5
Townhomes/duplexes/triplexes or similar	2.9484	22%	14%	19%	36%	9%
Multifamily housing	3.9311	9%	12%	14%	9%	57%
Senior/assisted living	2.4209	30%	30%	16%	18%	7%
Manufactured housing	3.1088	25%	11%	16%	22%	25%
Accessory dwelling units	2.4826	19%	33%	31%	16%	2%

Figure 6: Breakdown of sample housing style preferences.

Indicate how you feel about some of these potential housing solutions

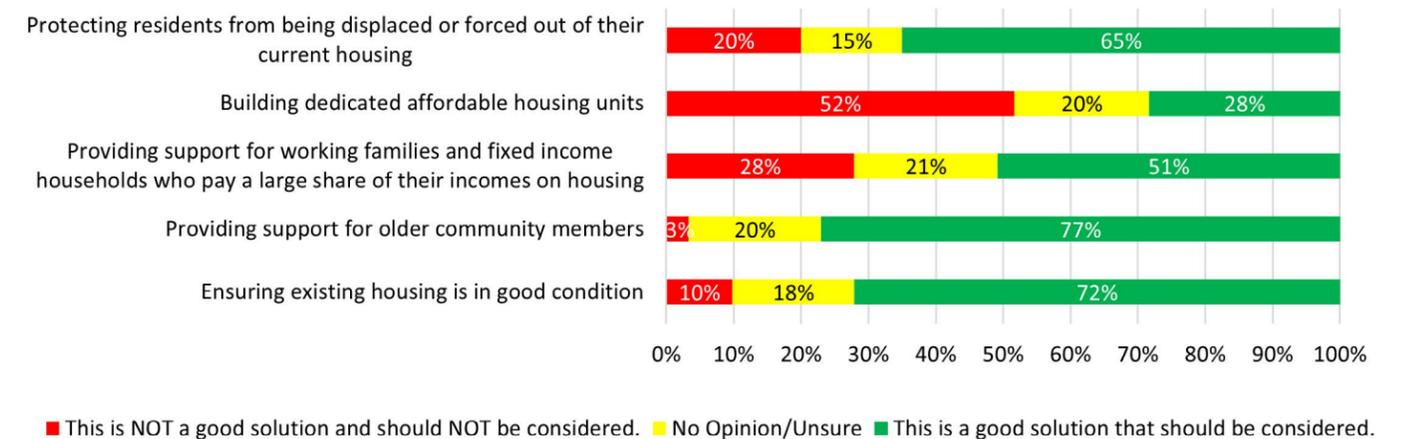



Figure 7: Housing solution preferences.

LIMITATIONS

The significance of the survey results is impacted by the dissimilarity between the sample and the population. The sample may not economically or ethnically represent the population and may prefer solutions which don't meet the needs of all residents. The sample is likely more affluent than the population, due to higher homeownership percentages, more single-family home residents, and lower perceived housing burden. The sample is older and whiter than the population and may not fully represent the opinions of the more diverse Algona population. However, the community perceptions drawn from this survey can still be used to inform the development of the HAP.

Stakeholder meetings were relatively small (four in the October meeting, and three in the September group) and may not accurately represent the city population. However, their input is still valuable and should be considered in the creation of the HAP document.



SECOND SURVEY RESULTS

After the first survey was conducted, a second outreach survey was conducted to collect more specific information from Algona residents on their housing needs. This second survey expanded on themes identified during the first survey effort related to finances and perception of housing. Informational flyers about this survey were distributed at the December Tree Lighting event and tablets were available for survey participation at the event. Eight informational flyers were posted throughout the town and the online survey was open from December 2022 to January 2023. The analysis below describes the perceptions and aspirations of respondents as they pertain to housing in Algona. Due to rounding, percentages may not add to 100. Complete tabulation of data is given in Appendix E.

Respondent Profile

Similar to the first survey, the second survey's respondents were generally older, white, and more affluent than the population of Algona. Approximately 11% of the respondents were under the age of 34. However, there was an increase in respondents between 35 and 54 years of age with 45% indicating as

such, but only 23% of the actual population of Algona falls in this age range. The sample was whiter than the population of Algona with 75% of respondents described themselves as white whereas only 49% of Algona residents described themselves as such. About 6% of the respondents identified themselves as multi-racial.

The majority of the survey sample (60%) responded as being employed full-time. However, 21% were presently not working and answered that they were either a full-time student (2%), retired (17%), or disabled/unable to work (2%). The sample responded as being wealthier than the average household income of Algona (\$74,844) with 62% of respondents indicating their household's annual income last year was over \$75,000 while 28% of respondents indicated their household income last year was \$75,000 or less. Many respondents (60%) said that they share their housing costs with their families. Almost three fourths of single-family homeowners purchased their home over 6 years ago (29 out of 40) with 20 respondents responding that they have lived in their home over 11 years. See Figure 8 for a visual summary of the respondent profile.

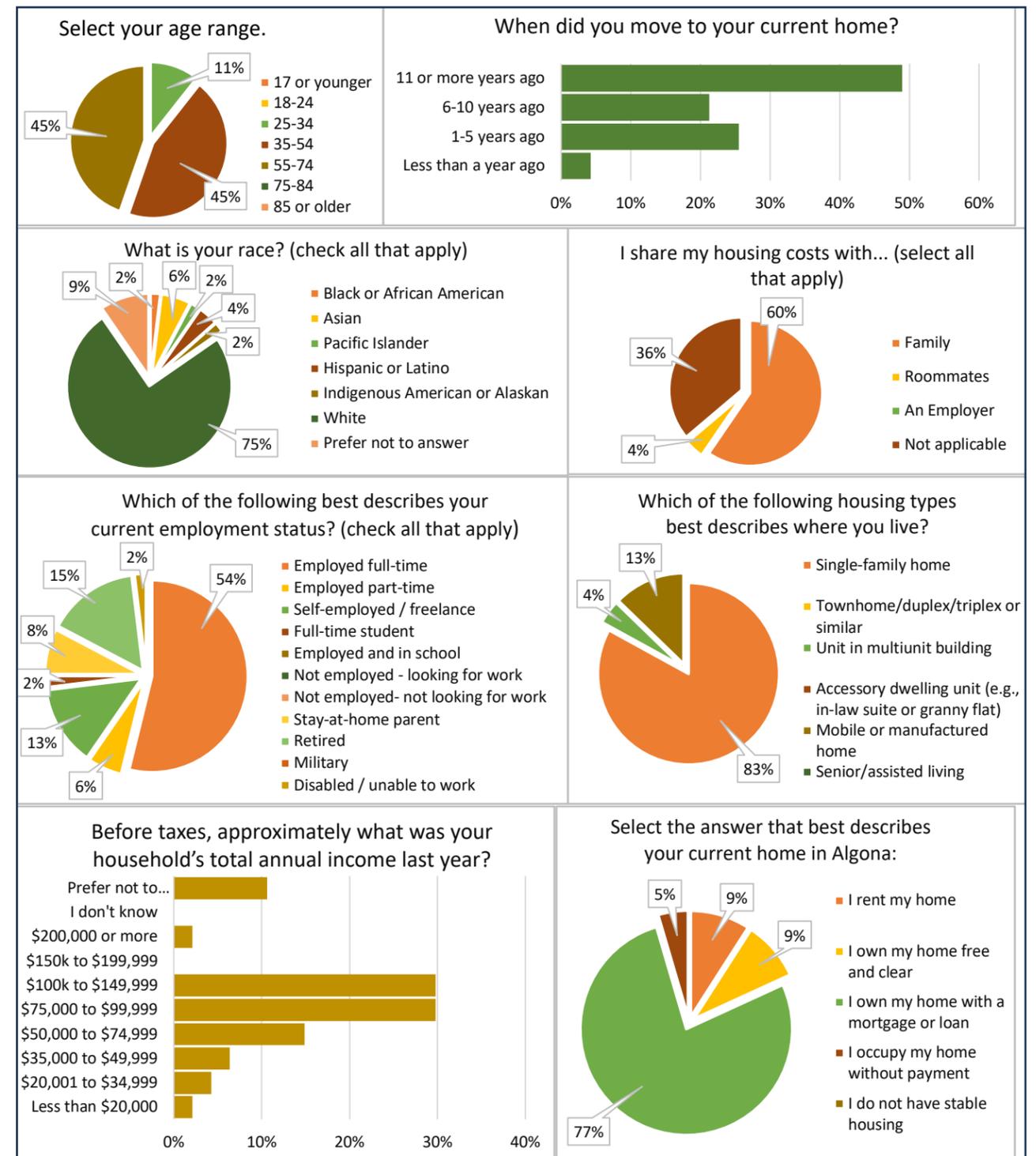


Figure 8: Graphic summary of Respondent Profile

Significance

This survey received 47 responses, which is about 1.5% of the city population. The respondent demographics should be considered when interpreting this data. This data is significant because this survey only received responses from people who either live or work in Algona, while the first survey did not.

Housing Satisfaction

In all but four survey categories, sample respondents were satisfied or very satisfied with their home’s location and characteristics as described in Figure 9. Approximately three fourths of respondents were satisfied or very satisfied with their access to amenities (80%), their homes’ general location (75%), and the availability of parking and vehicular access to their home (72%). Participants were generally satisfied or very satisfied with their home’s

proximity to work and school (64%) and with their access to public transportation (47%). All respondents were satisfied with the general physical condition of their home (70%), with three fifths of respondents being satisfied with the size and structure of their home (61%) and the general size of their home (58%). For whom it applied to, residents were largely satisfied with the cost of a deposit for their home (46%) and with their monthly rent costs (60%)¹. Overall, half of participants felt satisfied or very satisfied with the general housing stock and residential landscape as described in Figure 10.

Over one third of respondents (39%) were not satisfied with the school district their home is in. Additionally, public opinion on safety and crime rates near participant homes had the most divided results, with half of participants satisfied (50%), about a fifth (17%) neutral, and a third not satisfied (33%).

How satisfied are you with your current housing in regard to the following criteria?

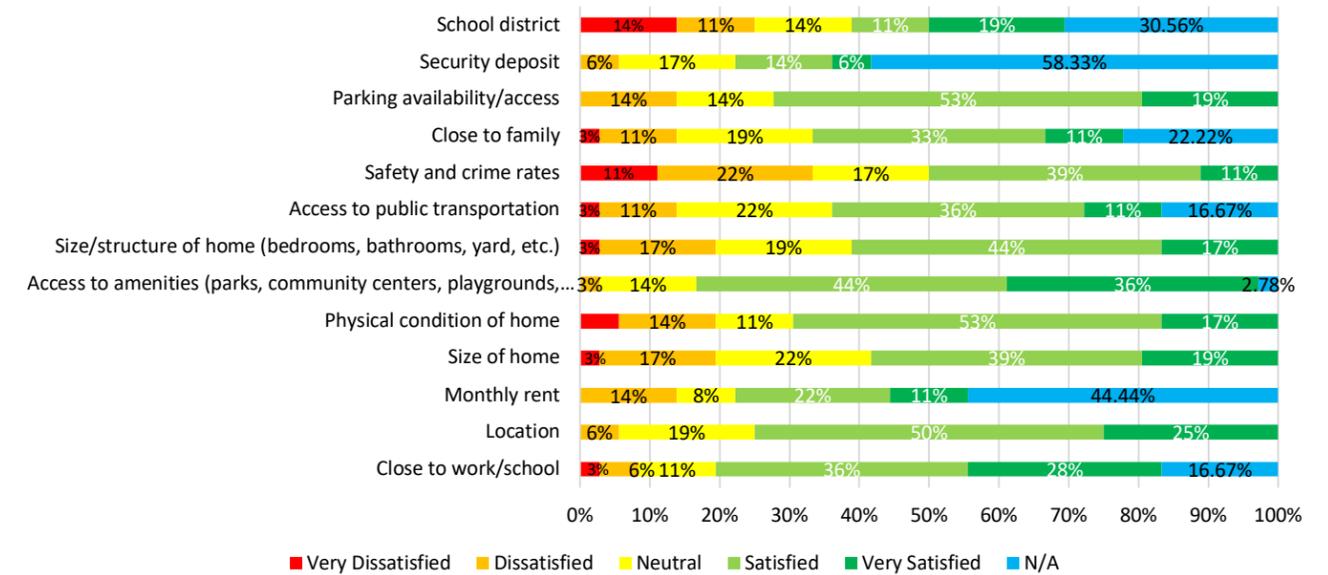


Figure 9: Breakdown of sample satisfaction with housing conditions.

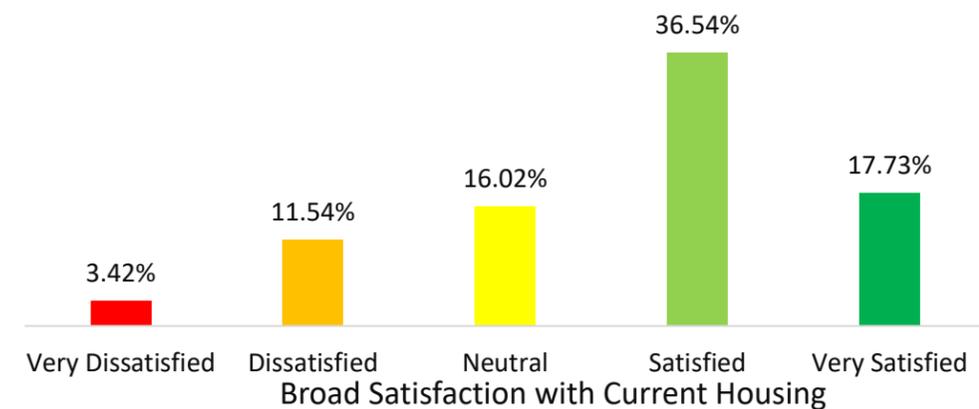


Figure 10: Broad sample satisfaction with housing conditions

¹ Calculations did not include the “not applicable” responding participants. See raw data from the second survey in Appendix E.

Communities Served

Respondents were asked a series of questions to evaluate who the city's housing stock is catered to. The survey asked respondents who they thought was facing the greatest challenges in accessing safe and appropriate housing in Algona, as described in Figure 11. Respondents were able to select more than one answer to indicate if they believed multiple groups were experiencing barriers to access. Half of respondents believe that single-parent families and young adults/students face the most challenges when accessing housing in Algona. Around one third of respondents felt that seniors (31%), high school graduates (31%), small (33%) families, and large (39%) families also face housing challenges. The respondents felt that the people who struggled the least with their housing needs are people with Black, Indigenous, or people of color (17%), college graduates (14%), or LGBTQIA+ communities (11%). See the full breakdown of sample statistics below in Figure 11.

Who do you think is facing the greatest challenge in accessing safe and appropriate housing in Algona?

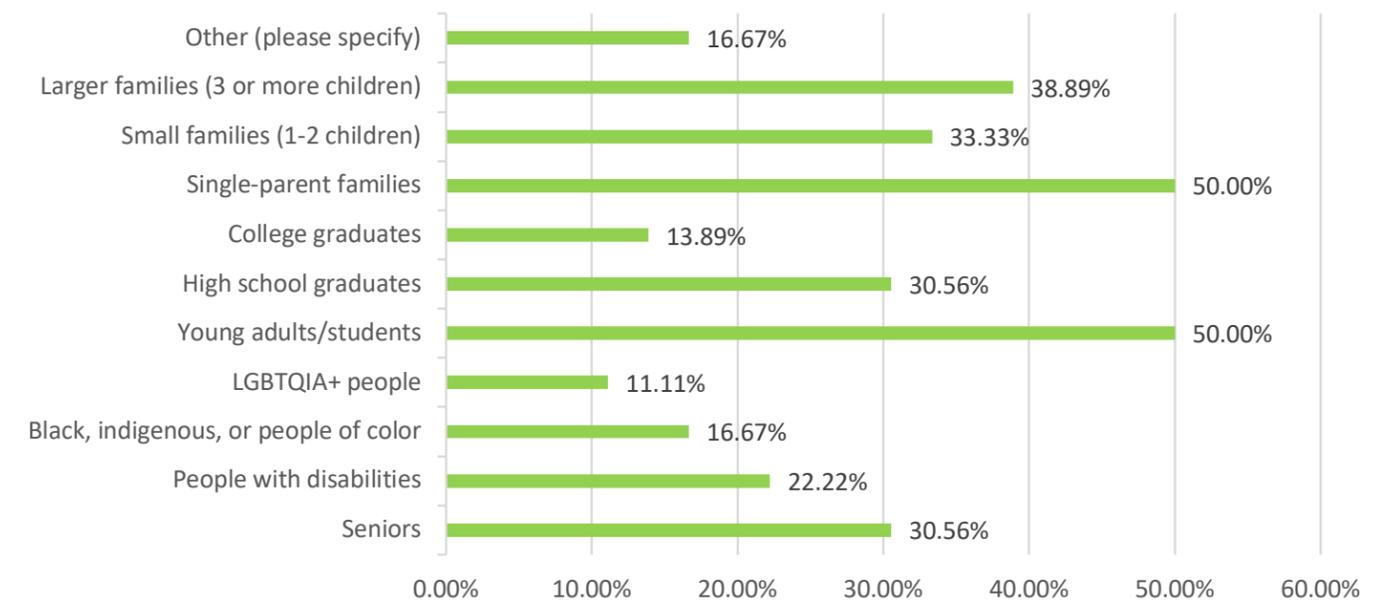


Figure 11: Breakdown of sample opinions on which communities the City of Algona best caters towards.

Housing Preferences

Participants were asked to choose what type of home they felt would best fit their housing needs. Applicants were able to select more than one answer. Almost every respondent (94%) felt that a single-family home (detached from any other house) would best fit their housing needs. A handful of respondents reported that apartment/condos (3%), townhomes (8%), mobile homes (8%), or ADUs (6%) would satisfy their housing needs. See the full breakdown of sample statistics in Figure 12.

Respondents were then asked to rank what type of housing they'd like to see more of in Algona, other than a single-family detached home. Respondents ranked housing types between one through nine, with one being the highest ranking and nine being the lowest ranking. Respondents felt the homes that would most fit their housing needs were townhomes/duplexes (3.8) or senior/assisted living (3.3). The lowest ranking average score was 7.4, for emergency shelters, followed by permanent tiny homes (6.1)¹. The third, fourth, and fifth rankings were low-rise apartments/condos (5.4), mobile homes (5.0), and triplexes or fourplexes (4.8). Respondents then ranked ADUs (4.3) and intergenerational housing (4.0) in slots six and seven. See the full breakdown of sample statistics in Figure 13.

¹ A "permanent tiny home" refers to independent dwelling units that are 400sf or less in area. This form of housing can be on wheels or affixed to the ground. This definition would include RV or trailer parks, tiny home communities, or tiny homes on wheels (THOW).

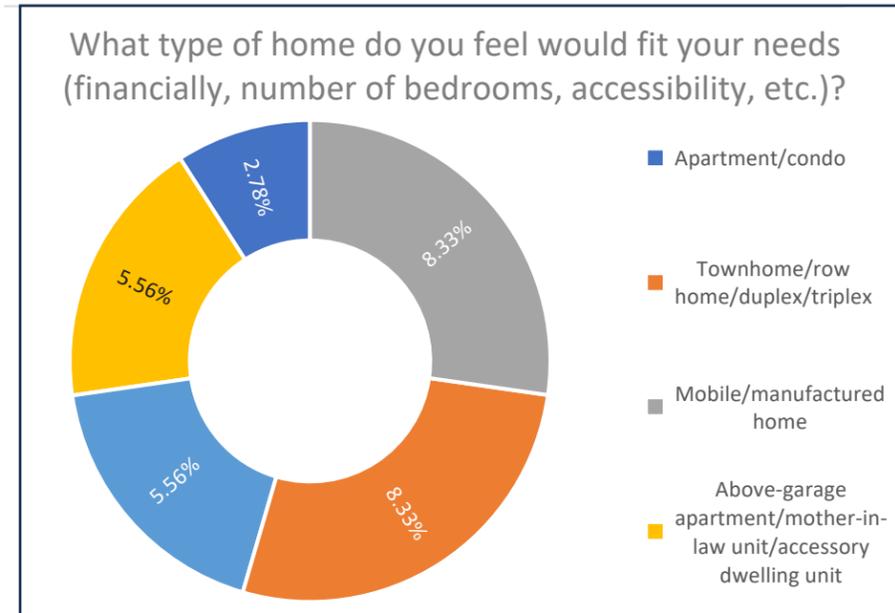


Figure 12: Breakdown of what home types fit the People of Algona's needs.

Outside of the most common type of housing in Algona (single-family homes), what type of housing would you like to see more of in Algona to accommodate your friends, family, and community members' housing needs? (Rank the choices by order of preference)										
	Average	1	2	3	4	5	6	7	8	9
Senior/assisted living	3.3137	21.88%	9.38%	21.88%	25.00%	9.38%	9.38%	3.13%	0.00%	0.00%
Townhomes/duplexes	3.8448	12.50%	15.63%	31.25%	3.13%	18.75%	6.25%	3.13%	3.13%	6.25%
Intergenerational housing units (designed to accommodate both older and	4.0337	23.33%	20.00%	10.00%	3.33%	10.00%	10.00%	6.67%	10.00%	6.67%
Accessory dwelling units (e.g., in-law suites or granny flats)	4.3329	15.15%	27.27%	3.03%	6.06%	9.09%	12.12%	9.09%	15.15%	3.03%
Triplexes or fourplexes	4.8334	3.33%	16.67%	16.67%	13.33%	10.00%	13.33%	10.00%	6.67%	10.00%
Mobile/manufactured housing	5.0001	6.45%	6.45%	9.68%	22.58%	9.68%	16.13%	19.35%	6.45%	3.23%
Low-rise apartments/condos	5.3864	9.68%	6.45%	3.23%	19.35%	12.90%	6.45%	19.35%	12.90%	9.68%
Permanent tiny homes ²	6.1293	12.90%	0.00%	6.45%	3.23%	6.45%	19.35%	9.68%	25.81%	16.13%
24/7 shelters	7.3878	3.23%	3.23%	0.00%	3.23%	9.68%	3.23%	16.13%	16.13%	45.16%

Figure 13: Breakdown of types of housing respondents would like to see more of

Housing Solutions

Residents were asked a variety of questions regarding their thoughts on housing solutions appropriate for Algona. They gave respondents four options to rank what strategies they thought would increase the number and variety of homes in the city. Respondents could select one of four options on strategy preference, with one as the highest choice and four as the lowest. The two most preferred housing strategies are tied for the highest ranked option (2.1), which are to re-evaluate development

standards for accessory dwelling units (ADUs) and to ensure a variety of housing forms are permitted. The least preferred option (average score of 3.1) for housing solutions was performance zoning, or requiring large apartments set aside a percentage of affordable housing units for households earning between 30-50% of the area median income (\$93,500). The second least desired solution was to reduce the maximum and minimum lot sizes to increase the number of homes in a city block. See the full breakdown of results in Figure 14.

Residents were then asked to rank strategies they would prefer to reduce the potential for residential displacement. Respondents ranked seven displacement solutions between one and seven, with one being the highest ranked and seven being the lowest ranked solution. The highest ranked options (2.8 and 2.9 respectively) were to maintain existing homes to ensure they are safe and

in good condition and to provide financial support to homeowners for repairs, utilities, or maintenance. The least desired solutions (4.6 and 5.1 respectively) were to provide access to home buyer classes or counseling and existing units for people with disabilities and provide guidance and educational materials on renter and tenant rights. See the full breakdown of sample statistics in Figure 15.

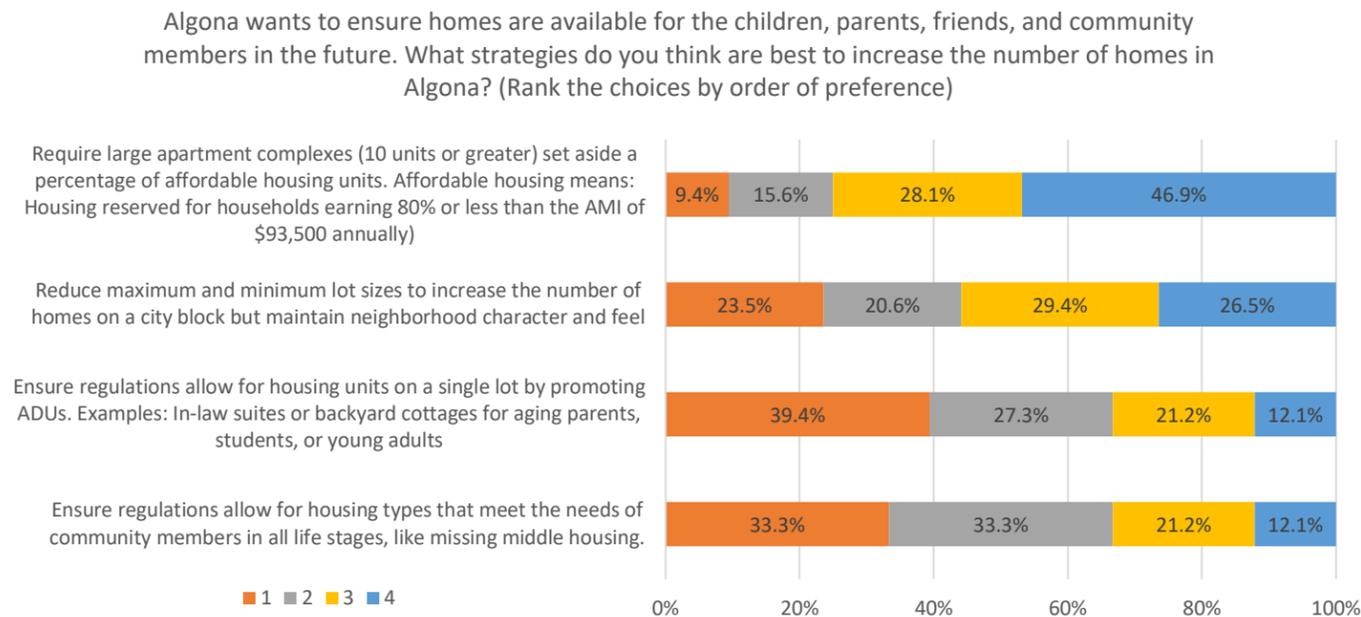


Figure 14: Strategies to increase number of homes in Algona.

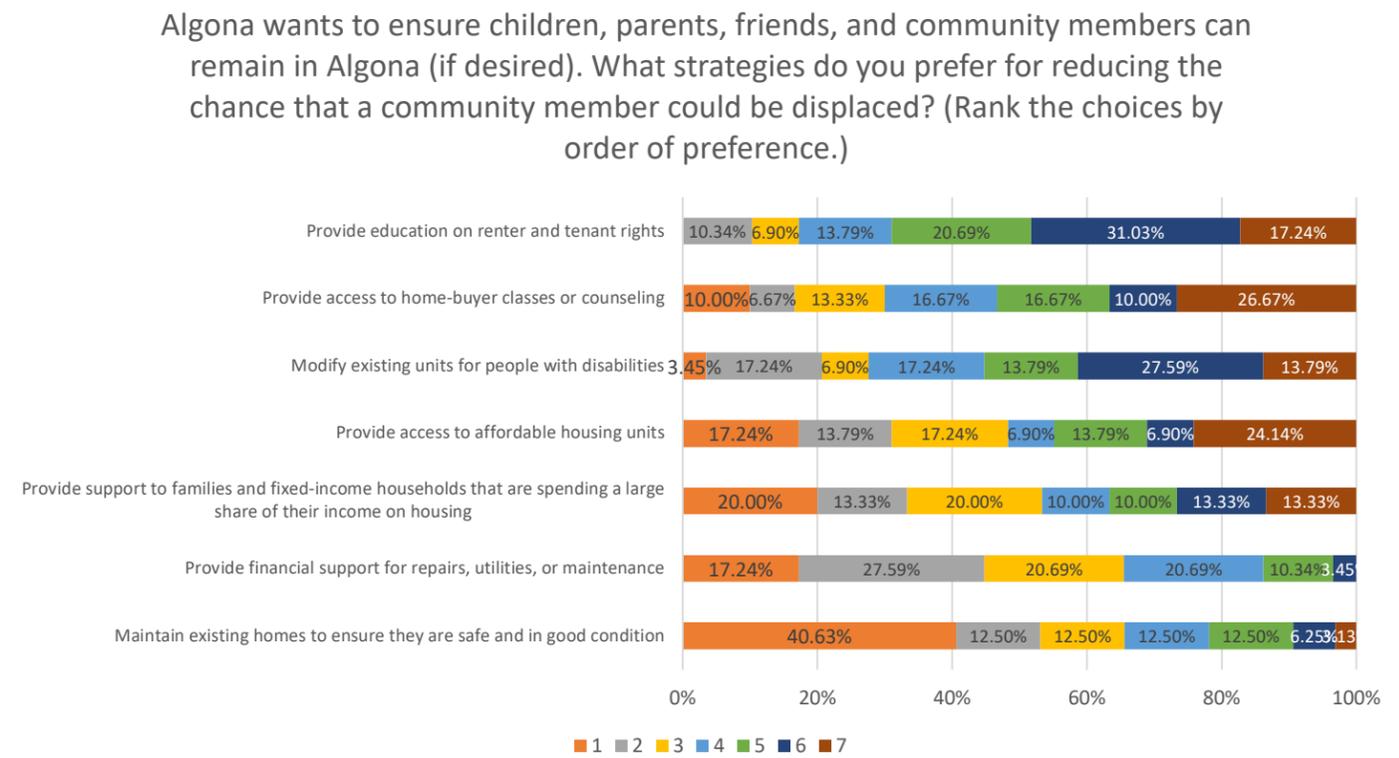


Figure 15: Strategies to reduce community member displacement.

Housing Assistance

Residents were asked a question regarding what services the city should provide to alleviate community housing costs. Applicants checked all options that would support. Most survey participants (54.29%) responded with

not needing any of the services listed. About 40% of responses included help paying for home repairs, a third of responses included help paying for utilities, and 22.86% of responses included help paying for their rent or mortgage. See the full breakdown of sample statistics in Figure 16.

LIMITATIONS

Similarly to the first survey, the significance of the second survey results is impacted by the dissimilarity between the respondent sample and the population. The sample may not economically or ethnically represent the population and may prefer solutions which don't reflect the needs of all residents. The sample is again, older, whiter, and more affluent than the general population and may not fully represent the opinions of the entire Algona population. The sample received an increase of respondents between the ages of 35 and 54 years of age, with 45% indicating as such. According to the 2019 ACS 5-Year Estimates, only 23% of Algona's population falls within this age range. However, the community's perceptions drawn from this survey can still be used to inform the development of the *Housing Action Plan*.

Which of the following services could the city provide that would help your housing situation?

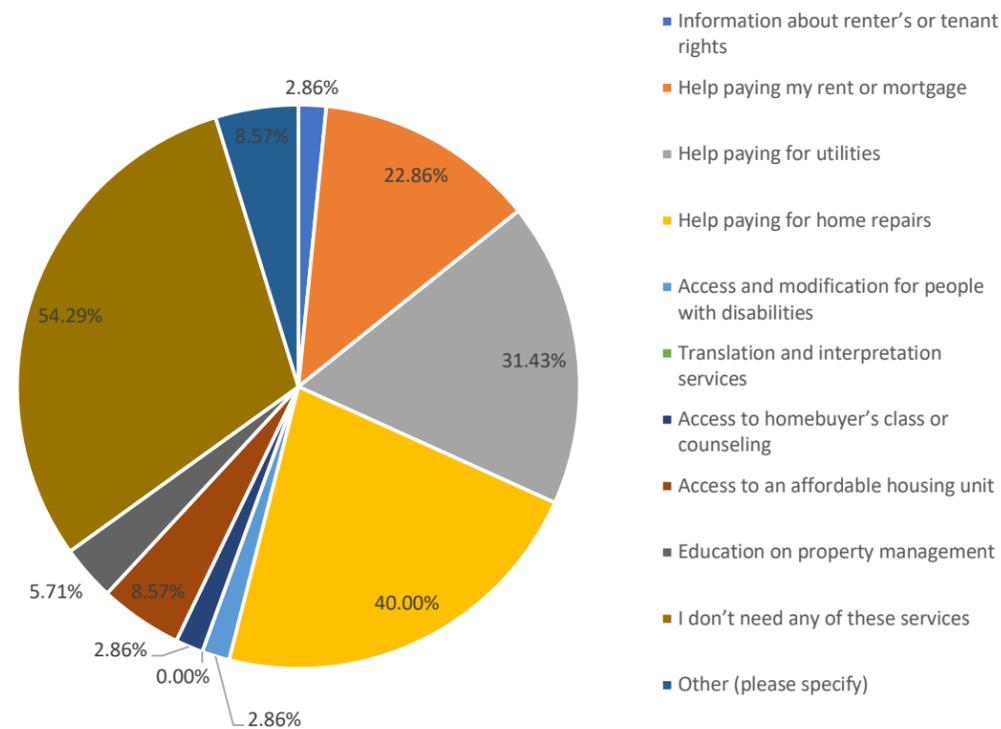


Figure 16: City services that could alleviate housing situation.

CONCLUSION

People in Algona recognize a need for more affordable housing in their community, but they do not want new developments to lower their current levels of service. The *Housing Action Plan* should incorporate this public input.

Missing Middle Housing

The existing housing stock in Algona is largely single family (75%), followed by mobile homes (19%), and multifamily units (4%). Legalizing and creating more housing stock in the middle of the housing spectrum (mid-sized multifamily units, duplexes, cottage housing, etc.) could increase the quantity of affordable housing. The community is strongly opposed to apartment buildings in Algona. Stakeholders expressed that large multiplexes would not fit into the housing character and about half (49%) of survey respondents strongly opposed apartments or other rentals. A lack of infrastructure available to support high density residences was a theme in survey responses and stakeholder groups. One survey respondent wrote in, “Apartments and low-income housing bring crime. Save that for the rest of King County,” The community is broadly against multifamily housing.

Creating missing middle housing could be a way to create more housing units in Algona while maintaining public buy in and housing character. Stakeholders felt that duplex, triplex, or possibly fourplexes could fit into Algona, but only if they fit the envelope of the existing stock and didn’t block viewsheds. Stakeholders also advocated for smaller lot permitting to keep the single-family residential feel of Algona while increasing the number of houses available. Just over half of survey respondents believed smaller housing options should be available. All groups mentioned or wrote that creating opportunities for home ownership is important to the community. Ownership could be encouraged through small lot or small multiplex development.

Preserving Character in Limited Space

Stakeholders were very aware of the limited undeveloped space in Algona. The city is only 1.3 square miles, and it is surrounded by incorporated municipalities on all sides. The protected critical areas further limit the amount of developable land in the city. This limit on developable space may require increasing density to meet future housing needs, however community preferences complicate this. Stakeholders mentioned the importance of meeting existing housing stock character, which is 75% single family units. Many survey respondents communicated local preferences by writing in to advocate for single family homes and against apartments. Balancing the preservation of views, existing levels of service, and town character with increased density is key to preserve public buy in.

Infrastructure

Members of the public expressed concern for out-of-date infrastructure which may not be able to serve the needs of a growing Algona. Additional density increasing pressure on the already strained road network was a commonly cited reason to oppose apartment. When creating future development regulations, parking requirements should be considered to not put further load on street parking. Residents cite concerns about pedestrian safety stemming from a lack of sidewalks, crowded curb access for service providers, and narrow roads. Algona’s valley topography makes it prone to flooding, which residents notice through the need for increased stormwater infrastructure. Addressing infrastructure capacity alongside any new development is necessary to preserve quality of life in Algona.

Public Engagement Summary

APPENDIX A: SEPTEMBER STAKEHOLDER NOTES

HNA Discussion Activity 1

1. *What about the HNA feels accurate or true? What are you excited about from the HNA?*

- Seen a growth since I arrived here, makes sense that the housing and transportation costs take so much of someone's income
- Lots of commerce happening
- Most people live here then drive to work
- How many of the businesses are home base or teleworking
 - Is this considered in this housing assessment
- To me, seems pretty accurate – been here since 1998, there's growth, but not overwhelming

2. *What about the HNA feels inaccurate or incomplete? What are you concerned about? What surprises you?*

- Algona is land locked – not a lot of space – 3.5 miles
- Where are we going to put all these houses?
- We have some wetlands, but can't build there
- DW thought the same thing, agreed
 - Especially for multi-family units
 - Algona Boulevard zoned commercial but big plot of land that could be considered

3. *What do you think is missing from the HNA summary in regards to housing in Algona? What has not been considered?*

- Outliers look weird to me where they look inverted to middle income housing
 - If we have a surplus of houses, can people just step down and live in smaller houses?
- Would that create greater division, like higher or lower income parts of town where right now it's a pretty good mix?
- We don't want one side perceived as a ghetto and the other side better off, don't want to lose that sense of community

4. KEY TAKEAWAYS AND THEMES

- Preserve community feel
- Preserve views
- Don't include density that is greatly incompatible with the community (not too dense)
- Don't divide the city into rich and poor parts
- Preserve natural areas such as the wetland, blueberry farm

HNA Discussion Activity 2

1. What kind of housing can be developed to accommodate the need for housing?

- I don't want apartments here
- I know there is a deficit, but I like the single family feel
- Duplexes could work as they don't have that multi apartment feel
- Adult family homes, I would be more interested in that
 - And the need for lower income as when you're older that becomes more of an issue

2. How many units would feel like too many? Where would you like to see these units?

- Explore the 3-4 multi-family units more
- North end – I spend more time here coming on 15th /Algona BLVD
 - Blackberry land – 11th and 10th
 - I could see, willing to flex even, to fourplexes
 - I have a personal preference on height
 - As we live in a valley
 - 2 stories is copacetic
 - Or town homes broken into 4 units
- Land directly across – grass field
 - Inundated with floods/critical area *(image left)*
- Residential building height is important to consider

3. What are your thoughts on Design Guidelines?

- Yes – all want to have design guidelines for almost all forms of housing
- Parking should be considered
 - No way to have a garbage truck come through when small streets are full of cars

4. Do you have any other concerns regarding the availability and type of housing available in the city?

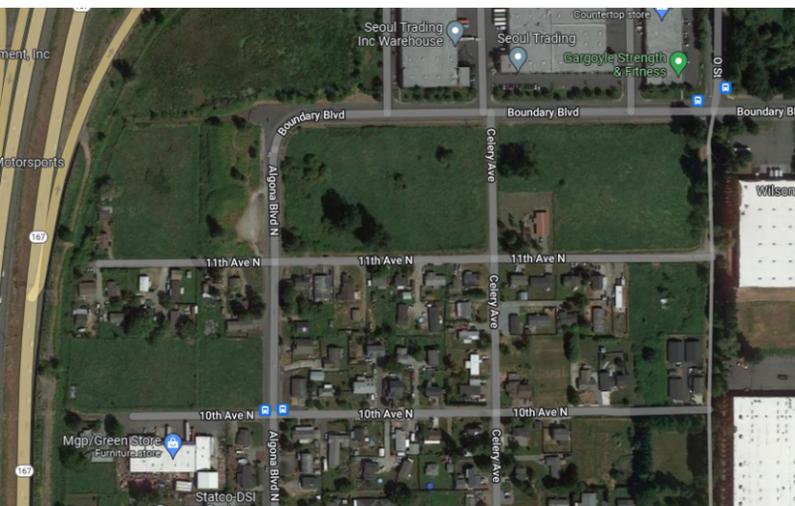
- Will there be more representation?
 - Yes – 4 other stakeholders could not attend tonight
 - Follow up sheet will be sent out to stakeholders with response questions

5. Do people feel like there is already a divide in the city based on culture or income?

- I don't see things are out of balance right now, but could see it in the future, particularly for the higher income homes
 - will it be clustered or spread out? I like the mix of it through out rather than clustered. I don't want to stand in the way of progress, but I want a balance of meeting housing needs while keeping the character.
- Are there income maps? – no, but there is a Zoning Map

6. Where do you think the city is currently limited by infrastructure?

- Coco Joe's
- Where the new 7/11 is, along Ellingson RD.
- With more population, there would be more foot traffic
 - Would that be a factor in choosing higher density housing?



7. *What other housing types do you think would be appropriate beyond apartments and SFR?*

- Condos – increases homeownership – that wouldn't be that bad of an idea
 - We can still build by SR167 by Jacks BBQ and the laundry mat
 - Can put condos on that side, but I don't know if that would work
 - The transfer station won't be moving that far – moving north of the current one

8. *What areas of the City are most important to preserve?*

- Blueberry farm – yes
- The swampland – the blue herons that live there
 - The wetland of the valley – the native critters are important to me
 - 11th and Boundary BLVD– a park?
 - You'd have to meet wetland requirements, right?
 - The Algona wetland preserve project
 - Park will be designed there and something similar could be proposed for the north
 - Love that! Love the idea of a board walk, I really dig that!
 - Can we not have people move here?

9. *Any final comments?*

- Glad to be a part of this, and taking a look into the future and preparing for it

Public Engagement Summary

APPENDIX B: OCTOBER STAKEHOLDER GROUP NOTES

1. *Streamlined Permit Process*

- Pre-Designed ADU Plans
- Reduction of parking requirements

FAVOR	AGAINST	CONCERNS & QUESTIONS
<i>Predesigns would need to be for smaller unit types</i>	<i>Other kinds of solutions seem more important</i>	<i>Environmental Review</i>

2. *Preserving Existing Affordable Units*

- Housing Rehabilitation Programs
- Housing Resource Program / Provide Resources Online
- TDR program
- Evaluate if any properties can fall under historic preservation

FAVOR	AGAINST	CONCERNS & QUESTIONS
<i>Algona was farmlands, there is a house on Algona BLVD that could have historic value</i>	<i>Not aware of many properties that could qualify, only the HOH apartments which are not liked by residents</i>	<i>What housing age would be selected as a qualifier? 50 years would be good</i>
	<i>Not familiar w TDR</i>	<i>Could we develop a program that serves</i>
	<i>Land might be worth too much for historic preservation</i>	
	<i>Might be a lack of resources available for the limited number of historic value homes</i>	

3. Legalizing More Forms of Missing Middle Housing:

- Cottage Housing
- Triplex
- Fourplex

FAVOR	AGAINST	CONCERNS & QUESTIONS
<i>These forms of housing should be owned and not rented</i>	<i>Townhouse/duplex project on 8th has caused parking issues on street; crowded streets and lack of areas to play</i>	<i>Where could these go? Is there realistically lands for these units</i>
<i>Not opposed to smaller lots, its been done before and is common in the area. Curious to know what the minimum lot areas.</i>	<i>Not a fan of rentals; property owners are disconnected from their rented units causing them to go into disarray/ not address issues</i>	<i>Might need to reduce parking or landscaping requirements to fit into the limited lands existing</i>
	<i>Smaller lots instead of cottage housing; why does it have to be on one plot of land?</i>	<i>Concern on location of these</i>
	<i>Small lots size should not be similar to the mobile home lots in Pacific</i>	
	<i>Mindful of scale for smaller lot sizes</i>	

4. Housing Incentive Programs

- Density Bonuses
- Requirement of Affordable Units (certain % of units built to remain affordable for a 10 or 20 year period)
- Multifamily tax exemptions
- Mixed Use Bonus
- TDR Program
- Affordable Housing Incentive Program

FAVOR	AGAINST	CONCERNS & QUESTIONS
<i>Density bonus could be supported for small lots, cluster, single family home projects</i>	<i>People could be against a density bonus program associated with multifamily or rented units</i>	<i>Density bonus could be supported but needs to ensure that there is quality in the development and that</i>
	<i>Might not be the most impactful since there are limited lands</i>	

5. Supplementary input received after in person stakeholder meeting:

- Streamlining the permit process for parking could result in an increase in flooding and water runoff issues if stormwater requirements aren't carefully considered
- Homeowners Associations are not preferred
- With increased permitting of middle housing options, landscaping requirements should address runoff water and ground stabilization
- Local housing funds could be a valuable affordability tool if proper oversight ensures that funds are property allocated

Public Engagement Summary

APPENDIX C: COMMUNITY MEMBER INTERVIEWS

Principal James Riley Interview

Principal of Auburn (ALPAC) elementary school, all the kids from Algona go there. Been teaching there for 10 years. Been living in Auburn for 20 years. Drives through Algona almost every day to go to work.

1. ***Tell us about your experience living in ALGONA. When did you move here? How has the city changed since you've been here? What do you like about living here? What would you want to see changed?***

Our Latinx population has increased by about 10% and white pop has decreased by about 10% (uncertain whether he's speaking to the school as a whole or just Algona kids). The "free and reduced (lunch)" children population have gone down – was about 70% and now about 50% so household income seems to have increased. There hasn't been much new housing in Algona being built (the newest one he remembers is over 4 years old). The housing stock and population is very diverse – some homes are well maintained and others are older, haven't been cared for, and look decrepit or unsafe. That huge old hotel that's off Main St – some of my kids live there and I'm uncertain how safe it is – that one needs a little help. There are hardly any multi-family structures, most are single family homes. We need more affordable housing – prices keep rising and pushing ppl out. Their transient pop at the school is about 15% every year – people

moving very regularly. It'd be nice if there was some opportunity for them to stabilize in their housing and be able to stay in a place while their kids are in elementary school to build those connections and community. There is NO room for growth at my school – we're at capacity but the district is now rebuilding Terminal Park which will serve a small portion of the north side of Algona once it's finished.

2. ***Do you think homeownership is out of reach for most people?***

Since the housing crisis, people are better educated in what they can and can't afford. However, most people can't afford the house that they want or the house that is best suited for their family.

3. ***Who do you think faces the most barriers to finding affordable housing?***

People who have recently immigrated here seem to have the hardest time – we get a lot of immigrants from Ukraine and South America. Whole extended families are struggling to find homes. I know of a family whose extended family just moved in with them from overseas and now they're crowded. I'd like to see more townhomes in Algona to accommodate the growing population – where people have their own living space but are still very connected in community with common space.

4. ***What do you see as the biggest barriers to the City in providing affordable housing?***

Flooding issues/low spaces that collect water. The roads are quite small, especially in the side streets. When the shifts change at Boeing the traffic increases everywhere. The police are amazing – the city really cares about people. Strong sense of community. We need more help in supporting the younger children – the community center is outstanding, but they need more support.

5. ***What are some of ALGONA's infrastructure limitations?***

We need to update the roads and sidewalks of the side streets. They're tough for our buses – they can't make the turn because the roads are too small and narrow so they have to go around areas that are inaccessible which is inefficient. We need to provide more support for the people who aren't able to maintain their homes. Some pockets of developments have HOAs but with others that don't – we need a way to keep people accountable to their community so that they can keep their property value up. If we have a great community feel, people will want to stay, it's just a matter of whether they can

afford a house that's not going to take all their energy to repair and things like that. There's just a huge range of very new houses and really old houses that need to be updated. Flooding is bad in this whole area; our playground is just clay under the grass so drainage is a big problem – water will pool.

6. ***Tell us about what you envision for the future of ALGONA? Will you retire here? What would you like to see the city look like? What forms of housing would you like to see more of?***

There's a lot of character here so I would love to see current homes updated / restored, modernized but still have the feel of the historical homes in the area. But we also need modern homes for people who want that too. I think single and small multi-family housing is what fits the feel of Algona and not large apartments. I'd like to see a plan that can create affordable housing without going five stories up. The south side gets into almost industrial businesses which is right up against and mixed in with residential areas. I'd like to see a downtown area that blends these two so that we can have a downtown area while maintaining a community that's more about housing and homes.

Public Engagement Summary

APPENDIX D:
FIRST SURVEY SUMMARY

Stephen: Unhomed Algona Man

- He's been unhomed for 5 years and living around Algona and Auburn for 1 (though he was in Jail for 6 months of that time and recently got out)
- Used to own his own concrete business – worked his way up from the bottom. Had real estate investments. Was able to retire young.
- His wife spent most of his money without his knowledge and then divorced him which was very costly. He was forced to sell his liquidate his investments and sell his home.
- He has children but they're estranged.
- Injured his hand doing concrete and was given an opioid prescription. He became addicted to painkillers and then heroin.
- He's trying to get to Northern California which is where the last of his land is located. He wants to build a cabin and live there off-grid.
- Presently, he can't leave the state because of the department of corrections: he was caught with contraband and spent 6 months in jail and recently got out.
- He struggles to get affordable healthcare and tries to manage his pain with heroin. His hands are still disfigured and require surgery.
- It's hard for him to find work given his injuries and lack of a stable living situation. Stable housing is also hard to find given his situation and lack of stable income.
- The police here treat unhomed people "very aggressively."
- Unhomed people litter a lot, especially in the green belts / where they settle. They will acquire "random stuff," like a "washing machine or tires", and take it to their settlement and then leave it there. He tries to go around and clean it up sometimes.
- When asked what services would help him and others like him, he said that Algona could really use a food bank and a 24/7 shelter. A needle exchange would be great too.

TABLE 1: QUESTION 1

Select your age range.	Percent of Responses	Number of Responses
Under 34	11.94%	8
35 to 54	37.31%	25
55 to 74	50.75%	34
75+	0.00%	0
	Answered	67
	Skipped	0

TABLE 2: QUESTION 2

Which of the following best describes you?	Percent of Responses	Number of Responses
Asian or Pacific Islander	4.48%	3
Black or African American	0.00%	0
Hispanic or Latino	5.97%	4
Native American or Alaskan Native	0.00%	0
White	83.58%	56
Multiracial or Biracial	2.99%	2
A race/ethnicity not listed here	2.99%	2
	Answered	67
	Skipped	0

TABLE 3: QUESTION 3

How many people are in your household (including yourself)?	Percent of Responses	Number of Responses
1 person	20.90%	14
2 people	34.33%	23
3 people	11.94%	8
4 people	14.93%	10
5 people	11.94%	8
6 people	2.99%	2
7 people or more	2.99%	2
	Answered	67
	Skipped	0

TABLE 4: QUESTION 4

Do you own or rent your residence?	Percent of Responses	Number of Responses
Own	96.97%	64
Rent	3.03%	2
N/A	0.00%	0
Answered		66
Skipped		1

TABLE 5: QUESTION 5

Are your housing costs a serious financial burden?	Percent of Responses	Number of Responses
Yes	25.76%	17
No	74.24%	49
Answered		66
Skipped		1

TABLE 6: QUESTION 6

When did you move to your current home?	Percent of Responses	Number of Responses
Less than a year ago	1.52%	1
1-5 years ago	19.70%	13
6-10 years ago	18.18%	12
11 or more years ago	60.61%	40
Answered		66
Skipped		1

TABLE 7: QUESTION 7

On an average day, how far (in miles) do you travel from your home?	Percent of Responses	Number of Responses
Less than 1 mile	8.96%	6
1-5 miles	23.88%	16
5-10 miles	29.85%	20
10-20 miles	26.87%	18
20+ miles	10.45%	7
Answered		67
Skipped		0

TABLE 8: QUESTION 8

Which of the following housing types best describes where you live?	Percent of Responses	Number of Responses
Single-family home	89.55%	60
Townhome/duplex/triplex or similar	2.99%	2
Unit in multiunit building	0.00%	0
Accessory dwelling unit (e.g., in-law suite or granny flat)	0.00%	0
Mobile or manufactured home	7.46%	5
Senior/assisted living	0.00%	0
Answered		67
Skipped		0

TABLE 9: QUESTION 9

How satisfied are you with your current housing in regard to the following criteria?												
	Very Dissatisfied		Dissatisfied		Neutral		Satisfied		Very Satisfied		Total	Weighted Average
Distance to work/school	1.54%	1	1.54%	1	23.08%	15	41.54%	27	32.31%	21	65	4.02
Cost/price	4.48%	3	8.96%	6	22.39%	15	26.87%	18	37.31%	25	67	3.84
Size of home	4.55%	3	9.09%	6	21.21%	14	31.82%	21	33.33%	22	66	3.8
Age/condition of home	2.99%	2	8.96%	6	22.39%	15	43.28%	29	22.39%	15	67	3.73
Proximity to amenities (e.g., parks, retail stores, bus routes, etc.)	0.00%	0	7.46%	5	11.94%	8	38.81%	26	41.79%	28	67	4.15
											Answered	67
											Skipped	0

TABLE 10: QUESTION 10

Outside of the most common type of housing in Algona (single-family homes), what type of housing would you like to see to accommodate the growing need? (Rank the choices by order of preference)												
	1		2		3		4		5		Total	Score
Townhomes/duplexes/triplexes or similar	22.41%	13	13.79%	8	18.97%	11	36.21%	21	8.62%	5	58	2.9484
Multifamily housing	8.62%	5	12.07%	7	13.79%	8	8.62%	5	56.90%	33	58	3.9311
Senior/assisted living	29.82%	17	29.82%	17	15.79%	9	17.54%	10	7.02%	4	57	2.4209
Manufactured housing	25.45%	14	10.91%	6	16.36%	9	21.82%	12	25.45%	14	55	3.1088
Accessory dwelling units (e.g., in-law suites or granny flats)	18.97%	11	32.76%	19	31.03%	18	15.52%	9	1.72%	1	58	2.4826
											Answered	60
											Skipped	7

TABLE 11: QUESTION 11

How likely are you to agree or disagree with the following statements?											
	Strongly Disagree		Disagree		No Opinion		Agree		Strongly Agree		Total
Algona is a great place to live.	0.00%	0	5.00%	3	15.00%	9	45.00%	27	35.00%	21	60
Young people can find comfortable, adequate housing they can afford in Algona.	11.48%	7	24.59%	15	32.79%	20	22.95%	14	8.20%	5	61
Algona is a good place for families to live.	4.92%	3	3.28%	2	14.75%	9	37.70%	23	39.34%	24	61
Algona is a good place for older people to live.	3.28%	2	4.92%	3	24.59%	15	47.54%	29	19.67%	12	61
Algona has services and amenities that improve my quality of life.	3.28%	2	13.11%	8	29.51%	18	40.98%	25	13.11%	8	61
I am concerned about being unable to live in Algona within the near future.	29.51%	18	29.51%	18	11.48%	7	19.67%	12	9.84%	6	61
											Answered 61
											Skipped 6

TABLE 13: QUESTION 13

Indicate how you feel about some of these potential housing solutions.							
	This is a good solution that should be considered.		No Opinion/Unsure		This is NOT a good solution and should NOT be considered.		Total
Ensuring existing housing is in good condition	72.13%	44	18.03%	11	9.84%	6	61
Providing support for older community members	77.05%	47	19.67%	12	3.28%	2	61
Providing support for working families and fixed income households who are paying a large share of their incomes on housing	50.82%	31	21.31%	13	27.87%	17	61
Building dedicated affordable housing units	28.33%	17	20.00%	12	51.67%	31	60
Protecting residents from being displaced or forced out of their current housing	65.00%	39	15.00%	9	20.00%	12	60
							Answered 61
							Skipped 6

TABLE 12: QUESTION 12

Indicate how much you agree or disagree with the following statements. Algona needs more...											
	Strongly Disagree		Disagree		No Opinion		Agree		Strongly Agree		Total
...apartments and other rental housing options.	49.18%	30	22.95%	14	9.84%	6	11.48%	7	6.56%	4	61
...affordable housing options	26.67%	16	15.00%	9	16.67%	10	30.00%	18	11.67%	7	60
...emergency housing options and services	52.46%	32	18.03%	11	8.20%	5	18.03%	11	3.28%	2	61
...housing affordable to those who work in the community.	11.48%	7	16.39%	10	16.39%	10	44.26%	27	11.48%	7	61
...smaller housing options for smaller households.	8.20%	5	19.67%	12	21.31%	13	42.62%	26	8.20%	5	61
...larger homes for housing large or extended families.	16.39%	10	32.79%	20	22.95%	14	26.23%	16	1.64%	1	61
											Answered 61
											Skipped 6

Public Engagement Summary

APPENDIX E: FIRST SURVEY WRITE-IN RESPONSES

Question 14:

Do you have any additional comments, questions, or concerns related to Algona's housing needs you would like to share?

- As a former Algona Planning Commission member and professional engineer with experience in infrastructure I would strongly recommend the city hire a competent Public Works Director and provide him/her with funding for a qualified outside consultant to review the condition of the city's infrastructure before proceeding with a new housing plan. While not informed by more than personal observation and interacting with past public works officials, I worry the city may find the infrastructure is not in good enough condition to support an aggressive new housing plan and either the plan will fail, the plan will degraded services for everyone or the city's finances will collapse (grant or no grant) under extensive upgrades needed to support the plan. I also am reminded that services include a host of other items besides traditional water & sewer type infrastructure; e.g. police and fire protection, internet service, etc. that are affected by population density.
- By the way, question 13 above violates the survey principle of not changing the sequence of rating from one question to the next. The left hand answer boxes in all other questions are negative - #13 the left hand box is positive and that will skew the answers.
- Apartments are a sure way to turn Algona into a toilet. The renters have no stake in Algona's future.
- Having apartments in Algona is a sure way to bring crime into our city. The tenants have no stake in the longterm health and livability of Algona. The Apartment building owners are usually out of state corporations or individuals that again have not stake in the longterm health and livability of Algona. Apartments are just rats in a box and it is never a good idea.
- There are a couple abandoned buildings that should be taken noticed as well as buildings that are not being maintained should also be noticed
- The water problem in town is a huge issue. Between the crazy flooding and everyone's yards always being filled with water because the city doesn't drain along with the Boeing toxic run off that no one seems to talk much about is unfortunate to say the least. The fact that so much money was spent on city hall for a handful of people to work there and not have community events really makes it seems like the city doesn't care about it's townspeople. It also is so hard to get anything done through the building department but then these big companies come in and seemingly have no problem at all. The huge tax increase last year was also quite the gouge. It doesn't seem like the money is doing anything to benefit the town or the people, I don't see where the money is going at all other than to put for that giant building that was unnecessary to say the least.
- You should make housing affordable for young couples and for the elderly apartments or housing as for rehabs or domestic violence I think that should go to bigger communities they have more support especially their finance department we need it down home single family country living community
- I love living in and volunteering for the city of ALGONA!
- New construction should replace, not add. The number one problem in this world, and locally, is overpopulation.
- I am extremely concerned with some houses in my neighborhood that have crime and drug problems. I would like more police enforcement and to see these houses shut down. There are 2 homes that have had extensive fire damage and are not condemned but being lived in and the drug usage is appalling. I want to have children but am concerned with them being exposed to danger due to these homes that harbor crime.
- Would need more information to answer some of the questions.
- I do not support building apartments (whatever that category is)
- Multifamily housing should be properly maintained and not run down.
- Better street lighting, sidewalks and wider streets. Not a very safe walkable city.
- I think Algona needs more Code Compliance officers that are dedicated to getting current homeowners to clean up their properties and make them not look like dump sites. There are too many around the city and I believe allowing it continues to attract those that dont care about their homes.
- We need sidewalks, and our stretch of the interurban trail needs resurfacing. This will increase the desire to live in Algona
- I would request city to publish ordinance to train company not to honk pass mid night until sunrise.
- Sound sleep is a basic right of every human but unfortunately humans living in Algona aren't getting that right due to excessive train honking all day and night long.
- I understand that train tracks can't be moved from here but we can have some schedule for train to not honk and go slow instead if they are concerned that some people would not be so attentive and would be laying on train tracks after getting high on drugs but not every single resident is on drugs.

- Some normal human beings live here and they should be treated as normal human beings
- Apartments and low income housing bring crime. Save that for the rest of King County.
- Please do not bring in apartments that bring in way more traffic and crime
- Building new units and encouraging investors to build new homes/units is a good idea. Restricting homeowner rights and throwing money at individuals or families is a band-aid that does NOT solve problems, it creates dependency. A worker retraining program or something like it may be helpful to families who need to gain experience and earn a higher income by switching careers.
- They need to help residents here that have lived here their whole lives and help them get money or assistance to raise their houses.
- We see a lot of homes manufactured and traditional homes needing work or should be condemned. Our neighborhood looks very junky in parts. It's understandable some people don't have the funds to be homeowners in the first place. Just disappointing as it affects the city and other residents. Also, the city shouldn't allow for unregistered vehicles to sit for months/years on end.
- The roads in Algona are not able to support those who already live in Algona. The side roads are not wide enough to allow for 2 vehicles to pass each other.
- The addition of multi-family units of any kind will make the roads even worse.
- The lack of sidewalks on so many of the streets makes the pedestrians walk on the roads which makes a driver pull over into the oncoming lane to go around the walker/ biker.
- I do not want apartments and other high density units in Algona. Many of our roads are too narrow and already hard to pass other vehicles.
- Young people cannot afford to buy here. We live in a cottage and Woolf like to have my adult daughter and 6 year old granddaughter to live in this this community.
- I would like Algona to remain a walking community but it needs more businesses present along 1st Street. Also, enforcement of codes to reduce hoarding, and car collecting.
- Clean up and enforce existing codes for yard maintenance... too many junked up homes. Cars and junk on right of way. Lawns not maintained, Home owners maintain their properties, unlike renters who have very little ties to the land!
- In the question of "common types of housing (#10). the option of "none of the above" was not listed.
- I have lived in my Algona home for 20 years and have seen my neighborhood of single-family homes turn into multi-generational households for which the structures and infrastructure were not designed. Many more cars are being parked on the streets, presenting maneuverability challenges to service providers such as waste collectors and delivery drivers. The additional traffic is also hazardous to small children who play in the area. I hope Algona's housing plan will help with these issues.
- Let's not make Algona a housing community or low-income apartments or anything like that we just need to clean it up more and make housing that people can afford in nice clean neighborhoods but as for apartments or townhomes or things like that no I think we should stick with housing homes not a huge community of them
- Nothing is going to happen at this time if we keep the mayor we have. He needs to be recalled and we need to put someone in there that is not mentally incapacitated.
- We have loved living in Algona for the past 20 years and are enjoying raising our family here. I would love to see a development of Rambler-style homes be built for young families to afford. I would hate to see apartments built!

Public Engagement Summary

APPENDIX F:
SECOND SURVEY SUMMARY

TABLE 1: QUESTION 1

Select your age range.		
17 or younger	0.00%	0
18-24	0.00%	0
25-34	10.64%	5
35-54	44.68%	21
55-74	44.68%	21
75-84	0.00%	0
85 or older	0.00%	0
	Answered	47
	Skipped	0

TABLE 2: QUESTION 2

Which of the following best describes your current employment status?		
Employed full-time	59.57%	28
Employed part-time	6.38%	3
Self-employed / freelance	14.89%	7
Full-time student	2.13%	1
Employed and in school	0.00%	0
Not employed - looking for work	0.00%	0
Not employed- not looking for work	0.00%	0
Stay-at-home parent	8.51%	4
Retired	17.02%	8
Military	0.00%	0
Disabled / unable to work	2.13%	1
Prefer not to answer	0.00%	0
Other (please specify)	0.00%	0
	Answered	47
	Skipped	0

TABLE 3: QUESTION 3

What is your race? (Check all that apply.)		
Black or African American	2.13%	1
Asian	6.38%	3
Pacific Islander	2.13%	1
Hispanic or Latino	4.26%	2
Indigenous American or Indigenous Alaskan	2.13%	1
White	82.98%	39
Prefer not to answer	10.64%	5
Other/prefer to self-describe	0.00%	0
	Answered	47
	Skipped	0

TABLE 4: QUESTION 4

Before taxes, approximately what was your household's total annual income last year?		
Less than \$20,000	2.13%	1
\$20,001 to \$34,999	4.26%	2
\$35,000 to \$49,999	6.38%	3
\$50,000 to \$74,999	14.89%	7
\$75,000 to \$99,999	29.79%	14
\$100,000 to \$149,999	29.79%	14
\$150,000 to \$199,999	0.00%	0
\$200,000 or more	2.13%	1
I don't know	0.00%	0
Prefer not to answer	10.64%	5
	Answered	47
	Skipped	0

TABLE 5: QUESTION 5

Which of the following housing types best describes where you live?		
Single-family home	82.98%	39
Townhome/duplex/triplex or similar	0.00%	0
Unit in multiunit building	4.26%	2
Accessory dwelling unit (e.g., in-law suite or granny flat)	0.00%	0
Mobile or manufactured home	12.77%	6
Senior/assisted living	0.00%	0
	Answered	47
	Skipped	0

TABLE 6: QUESTION 6

I share my housing costs with... (select all that apply).		
Family	59.57%	28
Roommates	4.26%	2
An Employer	0.00%	0
Not applicable	36.17%	17
Other (please specify)	0.00%	0
	Answered	47
	Skipped	0

TABLE 7: QUESTION 7

When did you move to your current home?		
Less than a year ago	4.26%	2
1-5 years ago	25.53%	12
6-10 years ago	21.28%	10
11 or more years ago	48.94%	23
	Answered	47
	Skipped	0

TABLE 8: QUESTION 8

Do you live or work in Algona? (Select the option that best describes you.)		
I live and work in Algona	25.53%	12
I live in Algona and commute elsewhere	72.34%	34
I live elsewhere and work in Algona	2.13%	1
I do not live or work in Algona	0.00%	0
	Answered	47
	Skipped	0

TABLE 9: QUESTION 9

If you don't live in Algona, why don't you live in Algona?		
Home prices are too high	0.00%	0
No place to rent	0.00%	0
Rent is too high	0.00%	0
I can't find a home that fits my needs	0.00%	0
Too far from family	0.00%	0
Not close enough to amenities I like	0.00%	0
Prefer a more rural location	0.00%	0
Prefer a more urban location	0.00%	0
Not convenient for work or school	0.00%	0
Not applicable	0.00%	0
Other (please specify)	100.00%	1
	Answered	1
	Skipped	46

TABLE 10: QUESTION 10

Select the answer that best describes your current home in Algona:		
I rent my home	9.09%	4
I own my home free and clear	9.09%	4
I own my home with a mortgage or loan (including home equity loan)	77.27%	34
I occupy my home without payment of rent	4.55%	2
I do not have stable housing (shelter, unhomed, etc.)	0.00%	0
N/A	0.00%	0
Not Applicable	0.00%	0
Other (please specify)	0.00%	0
	Answered	44
	Skipped	3

TABLE 11: QUESTION 11

When you were going through the rental process, did you encounter any of the following barriers? (Select all that apply.)		
Couldn't find a place that is ADA accessible or could accommodate my disability	0.00%	0
Nobody would rent to me because of past evictions	0.00%	0
Couldn't find a rental that would accept Section 8 housing vouchers or other subsidies.	0.00%	0
Racial, cultural, or sexual orientation discrimination	20.00%	1
Other discrimination	0.00%	0
Not applicable	80.00%	4
Other (please specify)	0.00%	0
	Answered	5
	Skipped	42

TABLE 12: QUESTION 12

Did you pay last month's rent on time?		
Not applicable	20.00%	1
Yes	60.00%	3
No	20.00%	1
	Answered	5
	Skipped	42

TABLE 13: QUESTION 13

How confident are you that your household will be able to pay your next rent payment on time?		
No confidence	20.00%	1
Slight confidence	0.00%	0
Moderate confidence	20.00%	1
High confidence	60.00%	3
Payment is or will be deferred	0.00%	0
Not applicable	0.00%	0
	Answered	5
	Skipped	42

TABLE 14: QUESTION 14

If you are concerned about paying your rent now or in the future, what challenges are you facing? (Select all that apply.)		
I and/or someone in my household lost a job	0.00%	0
Work hours have been cut, reducing household income	20.00%	1
I am sick and unable to work	20.00%	1
I cannot afford my rent	20.00%	1
I am being evicted	0.00%	0
I now have kids at home and am unable to work	20.00%	1
I have a sick family member and am unable to work	20.00%	1
My lease is month to month	20.00%	1
I cannot renew my lease because my rent is being raised	0.00%	0
Not applicable	60.00%	3
Other (please specify)	0.00%	0
	Answered	5
	Skipped	42

TABLE 15: QUESTION 15

Did you pay your last month's mortgage on time?		
Yes	97.06%	33
No	2.94%	1
Not applicable	0.00%	0
	Answered	34
	Skipped	13

TABLE 16: QUESTION 16

How confident are you that your household will be able to pay your next mortgage payment on time?		
No confidence	5.88%	2
Slight confidence	2.94%	1
Moderate confidence	11.76%	4
High confidence	79.41%	27
Payment is or will be deferred	0.00%	0
Not applicable	0.00%	0
	Answered	34
	Skipped	13

TABLE 17: QUESTION 17

If you are concerned about paying your mortgage now or in the future, what challenges are you facing? (Select all that apply.)		
I and/or someone in my household lost a job	8.82%	3
Work hours have been cut, reducing household income	11.76%	4
I am sick and unable to work	2.94%	1
My home is being foreclosed upon	0.00%	0
I now have kids at home and am unable to work	2.94%	1
I have a sick family member and am unable to work	5.88%	2
Not applicable/I am not concerned about housing in the long term	67.65%	23
Other (please specify)	11.76%	4
	Answered	34
	Skipped	13

TABLE 18: QUESTION 18

Have you ever bought or tried to buy a home in Algona?		
Yes	92.50%	37
No	7.50%	3
	Answered	40
	Skipped	7

TABLE 19: QUESTION 19

When you were trying to buy a home in Algona, did you encounter any of the following barriers? (Select all that apply.)		
Couldn't find a place I could afford	7.50%	3
Couldn't find a place that is ADA accessible or could accommodate my disability	0.00%	0
Couldn't get financing	5.00%	2
Didn't have enough money for a down payment	7.50%	3
I did not encounter any barriers	67.50%	27
Not applicable	27.50%	11
	Answered	40
	Skipped	7

TABLE 20: QUESTION 20

How satisfied are you with your current housing in regard to the following criteria?							
	Average	Very Dissatisfied	Dissatisfied	Neutral	Satisfied	Very Satisfied	N/A
Close to work/school	3.97	2.78%	5.56%	11.11%	36.11%	27.78%	16.67%
Location	3.94	0.00%	5.56%	19.44%	50.00%	25.00%	0.00%
Monthly rent	3.55	0.00%	13.89%	8.33%	22.22%	11.11%	44.44%
Size of home	3.56	2.78%	16.67%	22.22%	38.89%	19.44%	0.00%
Physical condition of home	3.61	5.56%	13.89%	11.11%	52.78%	16.67%	0.00%
Access to amenities (parks, community centers, playgrounds, libraries, etc.)	4.17	0.00%	2.78%	13.89%	44.44%	36.11%	2.78%
Size/structure of home (bedrooms, bathrooms, yard, etc.)	3.56	2.78%	16.67%	19.44%	44.44%	16.67%	0.00%
Access to public transportation	3.5	2.78%	11.11%	22.22%	36.11%	11.11%	16.67%
Safety and crime rates	3.17	11.11%	22.22%	16.67%	38.89%	11.11%	0.00%
Close to family	3.5	2.78%	11.11%	19.44%	33.33%	11.11%	22.22%
Parking availability/access	3.78	0.00%	13.89%	13.89%	52.78%	19.44%	0.00%
Security deposit	3.47	0.00%	5.56%	16.67%	13.89%	5.56%	58.33%
School district	3.16	13.89%	11.11%	13.89%	11.11%	19.44%	30.56%
						Answered	36
						Skipped	11

TABLE 21: QUESTION 21

What type of home do you feel would fit your needs (financially, number of bedrooms, accessibility, etc.)? (Select all that apply.)		
Single family home detached from any other house	94.44%	34
Apartment/condo	2.78%	1
Townhome/row home/duplex/triplex	8.33%	3
Mobile/manufactured home	8.33%	3
Above-garage apartment/mother-in-law unit/accessory dwelling unit	5.56%	2
Other (please specify)	5.56%	2
	Answered	36
	Skipped	11

TABLE 22: QUESTION 22

Who do you think is facing the greatest challenge in accessing safe and appropriate housing in Algona? (Select all that apply.)		
Seniors	30.56%	11
People with disabilities	22.22%	8
Black, indigenous, or people of color	16.67%	6
LGBTQIA+ people	11.11%	4
Young adults/students	50.00%	18
High school graduates	30.56%	11
College graduates	13.89%	5
Single-parent families	50.00%	18
Small families (1-2 children)	33.33%	12
Larger families (3 or more children)	38.89%	14
Other (please specify)	16.67%	6
	Answered	36
	Skipped	11

TABLE 23: QUESTION 23

Outside of the most common type of housing in Algona (single-family homes), what type of housing would you like to see more of in Algona to accommodate your friends, family, and community members' housing needs? (Rank the choices by order of preference.)

	Average	1	2	3	4	5	6	7	8	9
Senior/assisted living	3.3137	21.88%	9.38%	21.88%	25.00%	9.38%	9.38%	3.13%	0.00%	0.00%
Townhomes/duplexes	3.8448	12.50%	15.63%	31.25%	3.13%	18.75%	6.25%	3.13%	3.13%	6.25%
Intergenerational housing units (designed to accommodate both older and younger people)	4.0337	23.33%	20.00%	10.00%	3.33%	10.00%	10.00%	6.67%	10.00%	6.67%
Accessory dwelling units (e.g., in-law suites or granny flats)	4.3329	15.15%	27.27%	3.03%	6.06%	9.09%	12.12%	9.09%	15.15%	3.03%
Triplexes or fourplexes	4.8334	3.33%	16.67%	16.67%	13.33%	10.00%	13.33%	10.00%	6.67%	10.00%
Mobile/manufactured housing	5.0001	6.45%	6.45%	9.68%	22.58%	9.68%	16.13%	19.35%	6.45%	3.23%
Low-rise apartments/condos	5.3864	9.68%	6.45%	3.23%	19.35%	12.90%	6.45%	19.35%	12.90%	9.68%
Permanent tiny homes	6.1293	12.90%	0.00%	6.45%	3.23%	6.45%	19.35%	9.68%	25.81%	16.13%
24/7 shelters	7.3878	3.23%	3.23%	0.00%	3.23%	9.68%	3.23%	16.13%	16.13%	45.16%

Answered 35
Skipped 12

TABLE 24: QUESTION 24

Algona wants to ensure homes are available for the children, parents, friends, and community members in the future. What strategies do you think are best to increase the number of homes in Algona?

	Average	1	2	3	4
Ensure that regulation allows for housing types that meet the needs of community members in all life stages. Examples: Small-scale apartments, townhomes, duplexes, or cottage housing	2.1	33.3%	33.3%	21.2%	12.1%
Ensure that regulation allows for housing units on a single lot by promoting accessory dwelling units. Examples: In-law suites or backyard cottages for aging parents, students, or young adults)	2.1	39.4%	27.3%	21.2%	12.1%
Reduce maximum and minimum lot sizes to increase the number of homes on a city block but maintain neighborhood character and feel	2.6	23.5%	20.6%	29.4%	26.5%
Require that large apartments complexes (10 units or greater) set aside a percentage of affordable housing units. Affordable housing means: Housing reserved for households earning 80% or less than the area median income of \$93,500 annually)	3.1	9.4%	15.6%	28.1%	46.9%

Answered 35
Skipped 12

TABLE 25: QUESTION 25

Algona wants to ensure children, parents, friends, and community members can remain in Algona (if desired). What strategies do you prefer for reducing the chance that a community member could be displaced? (Rank the choices by order of preference) Displaced means: Being forced to leave your current home or neighborhood.

	Average	1	2	3	4	5	6	7
Maintain existing homes to ensure they are safe and in good condition	2.7504	40.63%	12.50%	12.50%	12.50%	12.50%	6.25%	3.13%
Provide financial support for repairs, utilities, or maintenance	2.8965	17.24%	27.59%	20.69%	20.69%	10.34%	3.45%	0.00%
Provide support to families and fixed-income households that are spending a large share of their income on housing	3.6995	20.00%	13.33%	20.00%	10.00%	10.00%	13.33%	13.33%
Provide access to affordable housing units	4.0347	17.24%	13.79%	17.24%	6.90%	13.79%	6.90%	24.14%
Modify existing units for people with disabilities	4.5861	3.45%	17.24%	6.90%	17.24%	13.79%	27.59%	13.79%
Provide access to home-buyer classes or counseling	4.6005	10.00%	6.67%	13.33%	16.67%	16.67%	10.00%	26.67%
Provide education on renter and tenant rights	5.0685	0.00%	10.34%	6.90%	13.79%	20.69%	31.03%	17.24%

Answered 33
Skipped 14

TABLE 26: QUESTION 26

Which of the following services could the City provide that would help your housing situation? (Check all that apply.)

Information about renter's or tenant rights	2.86%	1
Help paying my rent or mortgage	22.86%	8
Help paying for utilities	31.43%	11
Help paying for home repairs	40.00%	14
Access and modification for people with disabilities	2.86%	1
Translation and interpretation services	0.00%	0
Access to homebuyer's class or counseling	2.86%	1
Access to an affordable housing unit	8.57%	3
Education on property management	5.71%	2
I don't need any of these services	54.29%	19
Other (please specify)	8.57%	3

Answered 35
Skipped 12

Public Engagement Summary

APPENDIX G: FIRST SURVEY WRITE-IN RESPONSES

Question 14:

Is there anything you'd like to add that wasn't captured in the survey? Please let us know.

- Any and All City moneys that are spent on Privately owned dwellings must be repaid back to the City when that dwelling is sold.
- The survey didn't have a spot to say how many families are currently living with you. I am financially secure at the moment but have four other people squished into my home because they were displaced due to inability to pay high rent and job losses.
- I would like to see code compliance as a focus for the city to keep the city looking nice, and to set a standard for keeping homes in better condition. I also think that the city should take action on the Ha-Do apartments on 1st Ave N as I believe it is unkind to allow people to live there
- Code enforcement for the neighborhoods would be great. It's really frustrating to work hard to pay for our nice home for it to be destroyed by neighbors who have no respect for their property and continue to have lines of drug addicts lining the public roads
- Property at 200 1st Avenue North is not being taken care of and is bringing down property value. Building is in disrepair and is unsafe and not up to code.
- Reduction in permit or assessment fees for ADUs or Lot Splitting
- We need Drainage solutions for Algona. Ways to reduce winter flood issues. Roosters should not be allowed.
- We have issues with water flooding near the home especially the back yard when is raining, I am sure that many neighbors are experiencing the same problem, so we need help
- Na
- It's important to leave green spaces
- I think a lot of the options presented were not solutions at all. Some of the ranked questions I didn't agree with at all but I was forced to rank them anyway. It really felt like I was ranking for which option is the worst! This wasn't the case for all of the questions, but I just thought you should know that your survey will have significant bias because there was no room left to disagree or present another option or idea from the opposite point of view.
- Better public transit and closer access to food would help draw and keep people here.
- Not interested in tiny houses or shelters as it will most likely bring in crime & increased drug activity.
- Increasing property taxes when houses in Algona are sinking. Algona should fix the issue first
- No
- Enforce trash removal from front yards, likewise for vehicles in disrepair...thus eliminating the "junkyard" look that some properties currently have! Those 2 negative behaviors make Algona look run down. This would also negatively affect our collective property values!
- Affordable housing, safety, more street lighting, flood control.
- The city needs to fix problems that their employees have caused for current homeowners before putting out money to assist people to keep their homes or bringing in renters into the city. Homeowners that have been here for quite some time need to have things made right that city workers have screwed up.
- Good job increasing our property tax by almost 20%... May the government fall soon.
- The taxes are going up faster here than any other city (per the news 18%+). However it seems like nothing is being done to help the city other than build a giant unnecessary city hall for minimal amount of employees and let the city fall apart. Crime rates are up (2 drive by shooting in 3 weeks). You can't drive multiple blocks without seeing tarps on roofs because no one can afford to fix their houses with the outrageous tax increase. It really feels like the city of Algona couldn't care less about their community. The water problem with flooding is insane, every year the majority of people can't go in their yards due to flooding but they let new building build above all of the houses that are already here and are making it worse. Last year the flooding was so bad that multiple houses near Algona blvd and 9th Ave had over a foot of water in their home. But just on the next street over there a multiple new homes built. It doesn't seem to be a coincidence that once they were built the neighbors started flooding substantially worse.
- Indoor basket ball court and swimming pool would be use full for kids to keep them occupied and out of trouble.
- Flooding issues are bad

APPENDIX D

Housing Policy Framework Review

Prepared by Blueline
February 14, 2023
Revised March 30, 2023

208 INTRODUCTION

208 BACKGROUND AND PURPOSE

209 RELATIONSHIP BETWEEN THE
COMPREHENSIVE PLAN AND THE HAP

210 METHODOLOGY

210 ORGANIZATION OF REPORT

211 GROWTH TARGET EVALUATION

211 HOUSING TARGETS AND GROWTH

212 HOUSING PERMITS

213 EXISTING HOUSING GAPS

215 FUTURE HOUSING GAPS

216 POLICY EVALUATION

237 IMPLEMENTATION EVALUATION

INTRODUCTION

Background and Purpose

The *Housing Action Plan* (HAP) was developed by the City of Algona with support from the Washington State Department of Commerce's House Bill 1923, which enacted grant funding for cities to create actions to support the development of more affordable housing. Algona received grant funding in 2021 to complete the HAP¹, *Housing Needs Assessment* (HNA), Public Engagement Summary, and Housing Policy Framework Review to understand existing housing conditions and strains, local concerns and needs, and prepare targeted strategies.

The purpose of this policy framework review is to evaluate the current City of Algona's *Comprehensive Plan Housing Element* to determine the City's progress and success in attaining planned housing types and units, achievement of goals and policies, and implementation of the schedule of programs and actions. This document also reviews Comprehensive Plan Elements that are related to housing, as well as regulatory incentives and barriers. This review will inform potential strategies in the *Housing Action Plan*.

¹ Data presented in the HAP was informed by the HNA. The HNA uses 2015-2019 ACS 5-Year Estimates, 2020 OFM Estimates, PSRC, King County, and HUD CHAS data.

Relationship Between the Comprehensive Plan and the HAP

The Growth Management Act (GMA) requires each city in Washington to develop a Comprehensive Plan to prepare for anticipated growth in population, jobs, and housing. The Comprehensive Plan is required to have a Housing Element that addresses the GMA's housing goal of "encourage[ing] the availability of affordable housing to all economic segments of the population of this state, promote a variety of residential densities and housing types, and encourage the preservation of existing housing stock". The GMA has other specific requirements (RCW 36.70A.030) to plan for housing, including:

- (1) Encourage development in urban areas where adequate public facilities and services exist, or can be provided in an efficient manner.*
- (2) Reduce the inappropriate conversion of undeveloped land into sprawling, low-density development.*
- (12) Ensure that those public facilities and services necessary to support development shall be adequate to serve the development at the time the development is available for occupancy and use without decreasing current service levels below locally established minimum standards*

Each city's Comprehensive Plan must align its goals, objectives, and policies with the regional policies developed by Puget Sound Regional Council and King County, as well as incorporate local needs and gaps into strategies and actions that reflect specific needs of the city.

Methodology

The report was prepared by conducting a review of the city's Comprehensive Plan Housing Element policies against the revised policies from Puget Sound Regional Council and King County Countywide Planning Policies to determine where gaps or partial gaps in policy exist. The report also examines current housing regulations and their effectiveness on developing new housing units by evaluating the number of relative units developed from 2015 to 2022.

Organization of Report

This report is organized and comprised of three different sections:

1. **Growth Target Evaluation:** Is the city on track to meet the 2044 housing projections? A summary of how the HAP and Comprehensive Plan are interrelated and how Algona is performing.
2. **Housing Policy Consistency Review:** Do the city's housing element policies align with the current PSRC and King County policies? This section conducts a Comprehensive Plan housing policy consistency analysis to identify existing gaps and how current policies should be revised to align with recommended HAP strategies and actions.
3. **Implementation Analysis:** Are there regulatory opportunities or barriers to achieving the goals and policies of the Comprehensive Plan? An overview of the City's housing development performance between 2015 through 2022 and implementation considerations that will determine the feasibility of recommended actions.

GROWTH TARGET EVALUATION

Housing Targets and Growth

King County has distributed housing targets in consultation with cities. The City of Algona's 2044 housing target is 170 additional units (net) to 2018 OFM housing estimate of 1,049.¹ This means Algona must build an additional 170 housing units between the years of 2019 to 2044 to achieve their total housing target of 1,219, assuming no current housing units are lost. Algona's 2022 housing total is 1,054.²

Since 2010 the city has added 36 units, which is an annual average increase of 3 units through 2022, or 3.5%. To achieve its growth target, the city will need to add about 8 units per year through 2044, or 16% of growth. The average household size in Algona is 3.23 persons.³ Applying this household size to the remaining housing target, the population would increase by about 533 people if the 2044 growth targets are met.

Housing Permits

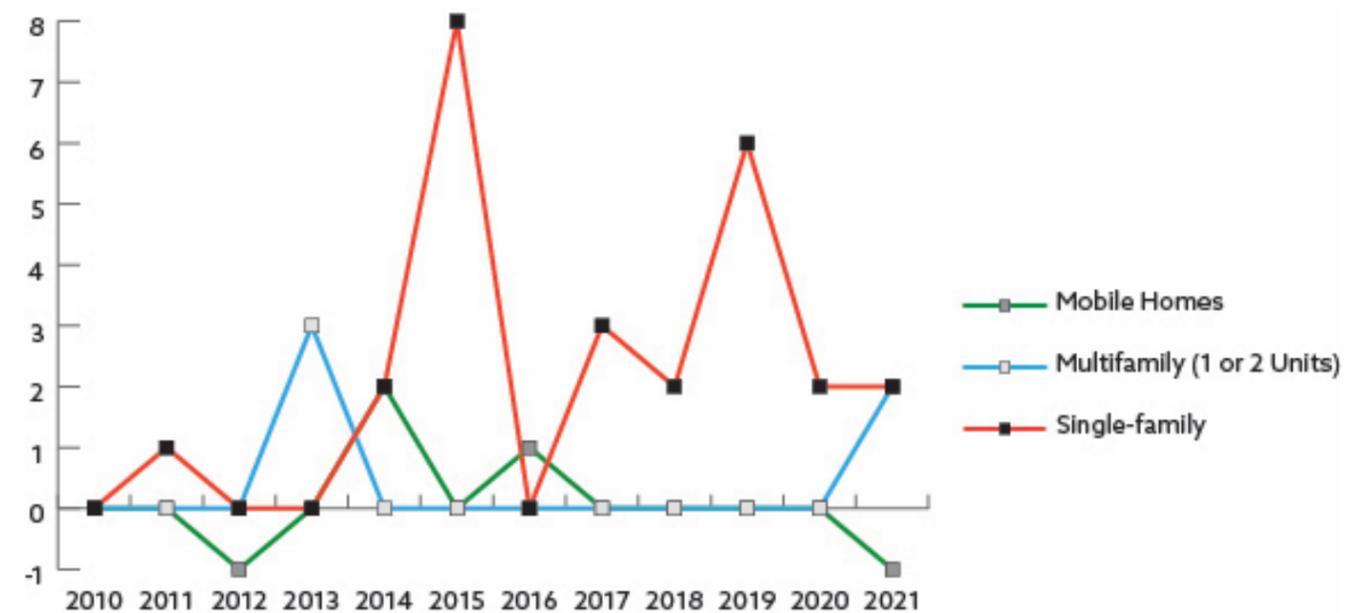
Between 2010 and 2019, Algona produced 27 new housing units. About 81% of permits issued were for single-family residential projects and the remaining permits were issued for multi-family (11%) or mobile home units (7%).

EXHIBIT 1. HOUSING CHANGE 2010 – 2044



Source: OFM, 2022; King County Urban Growth Capacity Report, 2022.

EXHIBIT 2. HOUSING PERMITS 2010 – 2021



1 King County Urban Growth Capacity Report, 2021.
 2 OFM, 2022.
 3 OFM, 2020.

Existing Housing Gaps

New GMA requirements for housing were adopted in late 2021 under House Bill 1220 (HB1220) requiring Comprehensive Plan Housing Element’s to accommodate and plan for housing needs in each income category. Household income is used to analyze a city’s income distribution and its relationship to housing affordability through Area Median Family Income (AMI). The U.S. Department of Housing and Urban Development (HUD) defines AMI by the following income categories:

- Extremely Low Income: <30% AMI
- Very Low Income: 30-50 % AMI
- Low Income: 50-80% AMI
- Moderate Income: 80-100 % AMI
- Above Median Income: >100% AMI

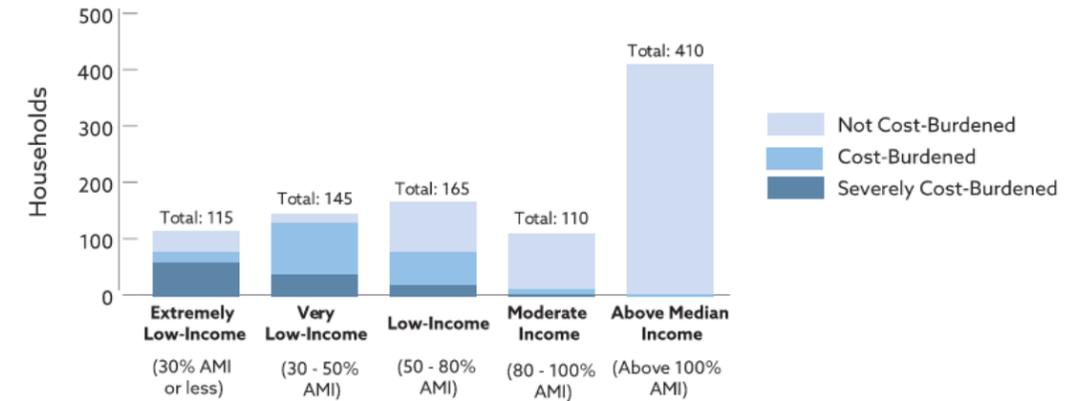
The AMI is used to measure the relative affordability of housing units. Income limits to qualify for housing are often set relative to AMI. The HUD determines housing affordability by measuring if households are spending less than 30 % of their income on housing. If households are spending more than 30% of income on housing, they are determined to be “cost burdened”.

Households need remaining income to afford other essentials, such as food, transportation, utilities, childcare, healthcare, and clothing. If households are spending more 50% of income on housing, the HUD metric labels the household as “severely cost-burdened”.

Exhibit 3 describes the different income categories that currently exist within Algona and whether these income categories are cost-burdened or severely cost burdened. Exhibit 4 is a breakdown of Algona’s AMI between owners and renters. Both exhibits indicate that there are renters and owners across extremely low-income to moderate-income bands that are cost-burdened or severely cost-burdened. Exhibit 5 describes the gaps in housing affordable to each income level,¹ indicating there is a deficit of housing units for the moderate and above median income bracket. This deficit may compel households from the moderate and above median income bracket to then seek housing that may otherwise be available to those at lower income brackets. While there is a surplus of very low-income and low-income housing units that could satisfy the moderate and above median-income housing unit gap, this leaves a need for housing units in the extremely low-income median-income level.

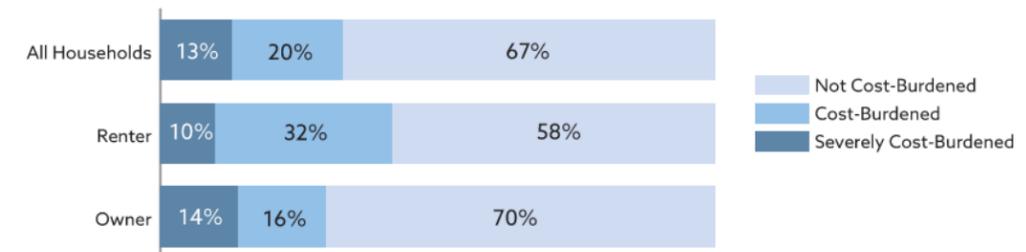
¹ Exhibits were developed from HUD CHAS cost-burdened estimates and reflect data collected from the 2014-2018 ACS 5-Year Estimates. These were the most recent cost-burden estimations at the time the HNA was written.

EXHIBIT 3. HOUSEHOLDS BY INCOME LEVEL AND COST-BURDEN STATUS



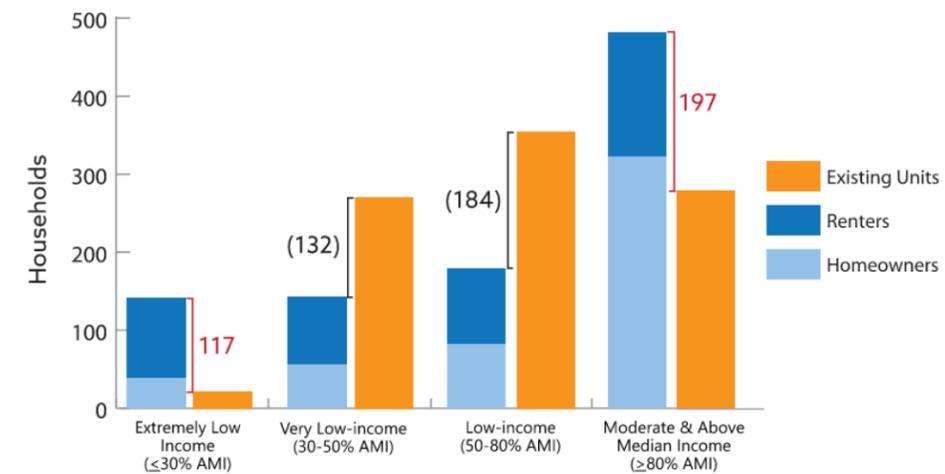
Source: HUD CHAS, 2014-2018 ACS 5-year Estimate.

EXHIBIT 4. COST BURDENS FOR OWNERS AND RENTERS



Source: HUD CHAS, 2014-2018 ACS 5-year Estimate.

EXHIBIT 5. HOUSING GAP BY INCOME



Source: HUD CHAS, 2014-2018 ACS 5-year Estimate.

Future Housing Gaps

Exhibit 6 evaluates how the existing supply gap is projected to change by 2044 for each income level and which type of housing units should be prioritized to meet the countywide projected needs based on the city’s future population. Based on the deficiency of 117 units in the extremely low-income level there is a market for and need of additional units that are affordable to this segment of the population, many of which may need to be rental units as this cohort often has barriers to homeownership. Additionally, based on a deficit of 197 units in the above median-income level the data suggests the market could support new housing that is of higher value than the average that currently exists in Algona and perhaps support rental units that are of the higher end.

EXHIBIT 6. FUTURE HOUSING GAP BY INCOME



Source: OFM, 2020; 2014-2018 ACS 5-year estimates; 2016-2020 ACS 5-year estimates; PSRC, 2019; HUD CHAS; King County Buildable Lands Report, 2021.

POLICY EVALUATION

The Algona Comprehensive Plan Housing element evaluation is an assessment of the City’s housing policies from the 2015 Comprehensive Plan update. The policy evaluation demonstrates how the *Housing Action Plan’s* objectives align with current policies and where there are policy gaps supporting recommended action. Additionally, the review identifies how Puget Sound Regional County and King County Countywide Policies align with Algona’s housing policies and if there are any consistency policy gaps or partial gaps.

HOUSING POLICY CONSISTENCY REVIEW				
Vision 2050 Housing Policy and Chapter	Implementing King Countywide Planning Policy	City Comprehensive Plan Policy implementing the new or revised policy?	Suggested Actions	Aligning HAP Action
<p>MPP-H-1</p> <p><i>Plan for housing supply, forms, and densities to meet the region’s current and projected needs consistent with the Regional Growth Strategy and to make significant progress towards jobs/housing balance.</i></p>	<p>DP-12</p> <p>GMPC shall allocate housing and employment growth to each city and urban unincorporated area in the county. This allocation is predicated on:</p> <p>A) Accommodating the most recent 20-year population projection from the state Office of Financial Management and the most recent 20-year regional employment forecast from the Puget Sound Regional Council, informed by the 20-year projection of housing units from the state Department of Commerce;</p>	<p>Partial Gap</p> <p>HU-2.1 Encourage the development of a wide range of housing types to meet the needs of all citizens of Algona.</p> <p>LU5.2 Encourage a variety of affordable housing types in addition to single-family homes.</p> <p>HU-2.7 Maintain a balance of percentages of housing availability for low, moderate and high income residents.</p>	<p>The 2024 HAP is planned from the most recent population projections. The state and county are still drafting final growth targets for municipal jurisdictions. The next Comprehensive Plan should be based on the most recent job predictions.</p>	<p>No Aligning Action</p>

HOUSING POLICY CONSISTENCY REVIEW

Vision 2050 Housing Policy and Chapter	Implementing King Countywide Planning Policy	City Comprehensive Plan Policy implementing the new or revised policy?	Suggested Actions	Aligning HAP Action
MPP-H-1 <i>Plan for housing supply, forms, and densities to meet the region's current and projected needs consistent with the Regional Growth Strategy and to make significant progress towards jobs/housing balance.</i>	b) Planning for a pattern of growth that is consistent with the Regional Growth Strategy including focused growth within cities and Potential Annexation Areas with designated centers and within high-capacity transit station areas, limited development in the Rural Area, and protection of designated Natural Resource Lands;	Policy Gap HU-2.3 Encourage single and multi-family housing close to transportation facilities and public services.	The city does not mention the Regional Growth Strategy in their policies, it is only adopted by reference. Similarly, they are missing an annexation strategy, high-capacity transit planning, and protection of critical areas and natural resource lands. The Land Use Element of the Comprehensive plan should account for these gaps.	No Aligning Action
	c) Efficiently using existing zoned and future planned development capacity as well as the capacity of existing and planned infrastructure, including sewer, water, and stormwater systems;	No Policy Gap HU-5.2 Allow for clustering and smaller lot sizes in return for protection and rehabilitation of sensitive areas.		
	d) Promoting a land use pattern that can be served by a connected network of public transportation services and facilities and pedestrian and bicycle infrastructure and amenities;	ED-2.1 Develop and maintain accurate and up-to-date capital facility plans for domestic water, storm sewers, sanitary sewers, transportation and parks. LUP-1.5 Manage growth so that the delivery of public facilities and services will occur in a fiscally responsible manner to support development and redevelopment in the City. HU-2.3 Encourage single and multi-family housing close to transportation facilities and public services.		

HOUSING POLICY CONSISTENCY REVIEW

Vision 2050 Housing Policy and Chapter	Implementing King Countywide Planning Policy	City Comprehensive Plan Policy implementing the new or revised policy?	Suggested Actions	Aligning HAP Action
MPP-H-1 <i>Plan for housing supply, forms, and densities to meet the region's current and projected needs consistent with the Regional Growth Strategy and to make significant progress towards jobs/housing balance.</i>	e) Improving jobs/housing balance consistent with the Regional Growth Strategy, both between counties in the region and within subareas in the county;	Partial Gap ED-5.1 Work cooperatively with Port of Seattle, King County, and other agencies to focus on economic growth and job creation in Algona. ED-6.1 Balance zoning and land use regulations to stimulate economic growth and re-development.	The city could implement language specifically about balancing jobs and housing in the city in the Economic Development Element of the upcoming Comprehensive Plan	Action A.1.4 Strategic Infrastructure Investments Action B.2.2 Subarea Plan Action C.2.1 Increase Middle Housing Types
	f) Promoting opportunities for housing and employment throughout the Urban Growth Area and within all jurisdictions in a manner that ensures racial and social equity;	Partial Gap HU-1 Provide fair and equal access to housing for all persons regardless of race, color, religion, gender, sexual orientation, age, national origin, family status, source of income or disability. HU-1.1 Encourage the use of affordable housing techniques and incentives to assure housing opportunities for people of all incomes, ages, and assistance needs. This could include siting of manufactured housing. HU-2.1 Encourage the development of a wide range of housing types to meet the needs of all citizens of Algona. HU-2.2 Balance the housing needs of the entire community when determining development regulations. HU-2.7 Maintain a balance of percentages of housing availability for low, moderate and high income residents.		

HOUSING POLICY CONSISTENCY REVIEW				
Vision 2050 Housing Policy and Chapter	Implementing King Countywide Planning Policy	City Comprehensive Plan Policy implementing the new or revised policy?	Suggested Actions	Aligning HAP Action
<p>MPP-H-1</p> <p><i>Plan for housing supply, forms, and densities to meet the region's current and projected needs consistent with the Regional Growth Strategy and to make significant progress towards jobs/housing balance.</i></p>	<p>g) Allocating growth to Potential Annexation Areas within the urban unincorporated area proportionate to their share of unincorporated capacity for housing and employment growth; and</p> <p>h) Allocating growth based on the amount of net new housing needed to plan for and accommodate an equitable distribution of housing choices across all jurisdictions that is affordable to all economic segments of the population of the county, as provided by the Department of Commerce.</p>	<p>Policy Gap</p>	<p>The city should consider adding policy to address annexation strategy. Considering Algona's placement, this likely will allude to the lack of available annexable lands.</p>	<p>No Aligning Action</p>

HOUSING POLICY CONSISTENCY REVIEW				
Vision 2050 Housing Policy and Chapter	Implementing King Countywide Planning Policy	City Comprehensive Plan Policy implementing the new or revised policy?	Suggested Actions	Aligning HAP Action
<p>MPP-H-1</p> <p><i>Plan for housing supply, forms, and densities to meet the region's current and projected needs consistent with the Regional Growth Strategy and to make significant progress towards jobs/housing balance.</i></p>	<p>DP-13</p> <p>The Growth Management Planning Council shall:</p> <p>a) Update housing and employment growth targets and housing needs periodically to provide jurisdictions with up-to-date growth allocations to be used as the land use assumption in state-mandated comprehensive plan updates;</p> <p>b) Adopt housing and employment growth targets and housing needs in the Countywide Planning Policies pursuant to the procedure described in policy FW-1;</p> <p>c) Create a coordinated countywide process to reconcile and set growth targets that implements the Regional Growth Strategy through countywide shares of regional housing and job growth, countywide shares of statewide housing needs, allocations to Regional Geographies, and individual jurisdictional growth targets;</p> <p>d) Ensure that each jurisdiction's growth targets and housing need are commensurate with their role in the Regional Growth Strategy by establishing a set of objective criteria and principles to guide how jurisdictional targets and housing needs are determined;</p> <p>e) Ensure that each jurisdiction's growth targets allow it to meet the need for housing affordable to households with moderate-, low-, very low-, and extremely low-incomes;</p> <p>f) Adjust targets and housing needs administratively upon annexation of unincorporated Potential Annexation Areas by cities. Growth targets for the planning period are shown in Table DP-1. Net new housing needs for the planning period are shown in Tables H-1 and total projected housing needs are shown in Table H-2.</p>	<p>Partial Gap</p> <p>LU5.2 Encourage a variety of affordable housing types in addition to single-family homes.</p> <p>HU-1.1 Encourage the use of affordable housing techniques and incentives to assure housing opportunities for people of all incomes, ages, and assistance needs. This could include siting of manufactured housing.</p> <p>HU-1.3 Encourage and assist in rehabilitating and preserving existing affordable housing</p> <p>HU-2.1 Encourage the development of a wide range of housing types to meet the needs of all citizens of Algona.</p> <p>HU-2.2 Balance the housing needs of the entire community when determining development regulations.</p> <p>HU-2.7 Maintain a balance of percentages of housing availability for low, moderate and high income residents.</p>	<p>These policies refer to the Growth Management Planning Council, not to municipal jurisdictions. It is recommended new language is added to the housing policies referencing interjurisdictional coordination on housing targets and tracking housing needs and gaps, consistency with the regional growth strategies,</p> <p>It is recommended HU-2.7 is amended to include the precise income band breakdowns consistent with the Growth Management Act.</p>	<p>Action A.1.2 Performance Zoning</p> <p>Action A.2.3 Reduce Minimum Lot Sizes</p> <p>Action B.1.5 Temporary Emergency Housing</p> <p>Action B.2.1 Local Programs to Help Build Missing Middle Housing</p> <p>Action B.2.3 Transfer of Development Rights for Affordable Housing</p> <p>Action C.1.4 Re-evaluate ADU Program.</p>

HOUSING POLICY CONSISTENCY REVIEW				
Vision 2050 Housing Policy and Chapter	Implementing King Countywide Planning Policy	City Comprehensive Plan Policy implementing the new or revised policy?	Suggested Actions	Aligning HAP Action
<p>MPP-H-2</p> <p><i>Provide a range of housing types and choices to meet the housing needs of all income levels and demographic groups within the region.</i></p>	<p>H-1</p> <p>Plan for and accommodate the jurisdiction's allocated share of countywide future housing needs for moderate-, low-, very low- and extremely low-income households as well as emergency housing, emergency shelters, and permanent supportive housing. Projected countywide and jurisdictional net new housing needed to reach projected future need for the planning period is shown in Table H-1.</p>	<p>Partial Gap</p> <p>HU-1.1 Encourage the use of affordable housing techniques and incentives to assure housing opportunities for people of all incomes, ages, and assistance needs. This could include siting of manufactured housing.</p> <p>HU-2.1 Encourage the development of a wide range of housing types to meet the needs of all citizens of Algona.</p> <p>HU-2.2 Balance the housing needs of the entire community when determining development regulations.</p> <p>HU-2.6 Support opportunities to accommodate home buyers and renters with varying income levels.</p> <p>HU-2.7 Maintain a balance of percentages of housing availability for low-, moderate- and high-income residents.</p>	<p>Income band policies should be aligned with the breakdown of different bands from the Growth Management Act. There are no policies on emergency, permanent supportive, and transitional housing. Reference to the countywide and jurisdictional net housing should be included in revised Housing element policies.</p>	<p>Action B.1.1 Alternative Homeowner Models</p> <p>Action B.1.5 Temporary Emergency Housing</p> <p>Action B.2.3 Transfer of Development Rights for Affordable Housing</p> <p>Action C.1.5 Partner with Local Housing Providers</p>

HOUSING POLICY CONSISTENCY REVIEW				
Vision 2050 Housing Policy and Chapter	Implementing King Countywide Planning Policy	City Comprehensive Plan Policy implementing the new or revised policy?	Suggested Actions	Aligning HAP Action
<p>MPP-H-5</p> <p><i>Promote homeownership opportunities for low-income, moderate-income, and middle-income families and individuals while recognizing historic inequities in access to homeownership opportunities for communities of color.</i></p>	<p>H-6</p> <p>Document the local history of racially exclusive and discriminatory land use and housing practices, consistent with local and regional fair housing reports and other resources. Explain the extent to which that history is still reflected in current development patterns, housing conditions, tenure, and access to opportunity. Identify local policies and regulations that result in racially disparate impacts, displacement, and exclusion in housing, including zoning that may have a discriminatory effect, disinvestment, and infrastructure availability. Demonstrate how current strategies are addressing impacts of those racially exclusive and discriminatory policies and practices. The County will support jurisdictions in identifying and compiling resources to support this analysis.</p> <p>H-19</p> <p>Lower barriers to and promote access to affordable homeownership for extremely low-, very low-, and low-income households. Emphasize:</p>	<p>Partial Gap</p> <p>HU-2.6 Support opportunities to accommodate home buyers and renters with varying income levels.</p> <p>Partial Gap</p> <p>HU-2.1 Encourage the development of a wide range of housing types to meet the needs of all citizens of Algona.</p> <p>HU-2.7 Maintain a balance of percentages of housing availability for low-, moderate- and high-income residents.</p>	<p>The city does not have any policies in its Comprehensive plan or 2024 HAP which seek to examine the history and effects of past discriminatory housing practices. The 2024 Comprehensive Plan should undertake this racial equity analysis to determine the best mitigation policies.</p> <p>There are no specific or actionable policies improving housing barriers, conditions, and opportunities to housing for extremely low, very low, and low income households. It is recommended policies targeting low income groups are established.</p>	<p>Action A.1.3 Interjurisdictional Cooperation</p> <p>Action B.1.3 Local Housing Fund</p> <p>Action C.1.5 Partner with Local Housing Providers</p> <p>Action B.1.1 Alternative Homeowner Models</p> <p>Action B.2.1 Local Programs to Build Missing Middle Housing</p> <p>Action C.1.1 Multifamily Tax Exemption</p> <p>Action C.1.6 Strategic Marketing of Housing Incentives</p>

HOUSING POLICY CONSISTENCY REVIEW				
Vision 2050 Housing Policy and Chapter	Implementing King Countywide Planning Policy	City Comprehensive Plan Policy implementing the new or revised policy?	Suggested Actions	Aligning HAP Action
MPP-H-5 <i>Promote homeownership opportunities for low-income, moderate-income, and middle-income families and individuals while recognizing historic inequities in access to homeownership opportunities for communities of color.</i>	a) Supporting long-term affordable homeownership opportunities for households at or below 80 percent AMI (which may require up-front initial public subsidy and policies that support diverse housing types); and	Partial Gap HU-1.2 Encourage housing opportunities for those with housing assistance needs through the use of available regional and federal funding programs.	Greater transparency on this policy can be made that regional and federal funding programs would specifically be targeting households at or below 80 percent AMI.	Action A.1.3 Interjurisdictional Cooperation Action B.1.3 Local Housing Fund
	b) Remedying historical inequities in and expanding access to homeownership opportunities for Black, Indigenous and People of Color communities.	Policy Gap	The city is missing the racial and social justice lens to adjust historical inequality in current policy. There is no specific language about improving opportunities for Black, Indigenous, and People of Color communities.	No Aligning Action
	H-20 Adopt and implement policies that address gaps in partnerships, policies, and dedicated resources to eliminate racial and other disparities in access to housing and neighborhoods of choice.	Policy Gap	The city is missing the racial and social justice lens to adjust historical inequality in current policy. There is no specific language about improving opportunities for Black, Indigenous, and People of Color communities.	No Aligning Action

HOUSING POLICY CONSISTENCY REVIEW				
Vision 2050 Housing Policy and Chapter	Implementing King Countywide Planning Policy	City Comprehensive Plan Policy implementing the new or revised policy?	Suggested Actions	Aligning HAP Action
MPP-H-6 <i>Develop and provide a range of housing choices for workers at all income levels throughout the region that is accessible to job centers and attainable to workers at anticipated wages.</i>	H-15 Increase housing choices for everyone, particularly those earning lower wages, that is co-located with, accessible to, or within a reasonable commute to major employment centers and affordable to all income levels. Ensure there are zoning ordinances and development regulations in place that allow and encourage housing production at levels that improve jobs housing balance throughout the county across all income levels.	Partial Gap HU-1.1 Encourage the use of affordable housing techniques and incentives to assure housing opportunities for people of all incomes, ages, and assistance needs. This could include siting of manufactured housing. HU-2.6 Support opportunities to accommodate home buyers and renters with varying income levels. HU-2.7 Maintain a balance of percentages of housing availability for low-, moderate- and high-income residents.	The city should revise policies to acknowledge affordable housing for front-line or lower wage earners which should be proximal to commercialized or employment center areas or transportation facilities.	Action B. 1.1 Alternative Homeowner Models Action B.1.4 Tenant Protections Action B.2.1 Local Programs to Build Missing Middle Housing Action B.2.2 Subarea Plan Action C.1.3 Alternative Development Standards for Affordable Housing

HOUSING POLICY CONSISTENCY REVIEW				
Vision 2050 Housing Policy and Chapter	Implementing King Countywide Planning Policy	City Comprehensive Plan Policy implementing the new or revised policy?	Suggested Actions	Aligning HAP Action
MPP-H-7 <i>Expand the supply and range of housing at densities to maximize the benefits of transit investments, including affordable units, in growth centers and station areas throughout the region.</i>	H-16 Expand the supply and range of housing types, including affordable units, at densities sufficient to maximize the benefits of transit investments throughout the county.	Partial Gap HU-2.7 Maintain a balance of percentages of housing availability for low-, moderate- and high-income residents. TR-7.2 Review all development proposals and other City actions to ensure coordination with the Transportation Element.	Language could be improved in policy to reference the emphasis of adapting density development policies around transit planning.	Action B.2.2 Subarea Plan Action C.1.2 Density Bonus Program
	H-17 Support the development and preservation of income-restricted affordable housing that is within walking distance to planned or existing high-capacity and frequent transit.	Partial Gap HU-1.3 Encourage and assist in rehabilitating and preserving existing affordable housing. HU-2.3 Encourage single and multi-family housing close to transportation facilities and public services.	There are no employment centers or station areas within the city's limits. It is recommended language is updated in the Housing Policies to specific priority development of affordable housing near key commercial or transit-oriented areas.	Action B.2.4 Public Land for Affordable Housing

HOUSING POLICY CONSISTENCY REVIEW				
Vision 2050 Housing Policy and Chapter	Implementing King Countywide Planning Policy	City Comprehensive Plan Policy implementing the new or revised policy?	Suggested Actions	Aligning HAP Action
MPP-H-8 <i>Promote the development and preservation of long-term affordable housing options in walking distance to transit by implementing zoning, regulations, and incentives.</i>	H-17 Support the development and preservation of income-restricted affordable housing that is within walking distance to planned or existing high-capacity and frequent transit.	Partial Gap HU-1.3 Encourage and assist in rehabilitating and preserving existing affordable housing. HU-2.1 Encourage the development of a wide range of housing types to meet the needs of all citizens of Algona. HU-2.2 Balance the housing needs of the entire community when determining development regulations. HU-2.3 Encourage single and multi-family housing close to transportation facilities and public services. HU-2.4 Encourage the development of townhomes or other housing types in appropriate zones to promote affordable housing. HU-2.5 Allow manufactured housing in all residential zones, subject to City development regulations. HU-2.6 Support opportunities to accommodate home buyers and renters with varying income levels. HU-2.7 Maintain a balance of percentages of housing availability for low, moderate and high income residents. HU-4.1 Encourage property owners to retain and rehabilitate existing older residential stock.	The city should create policies which better link the Transportation and Housing element policies, specifically public transportation and housing affordable for low-income residents. Additional policies with specific programmatic or actions should be incorporated to describe how the city will preserve existing affordable housing near and developed by transit.	Action A.2.2 Preservation and Rehabilitation Action B.2.4 Public Land for Affordable Housing Action C.1.3 Alternative Standards for Affordable Housing Action C.1.5 Partner with Local Housing Providers

HOUSING POLICY CONSISTENCY REVIEW				
Vision 2050 Housing Policy and Chapter	Implementing King Countywide Planning Policy	City Comprehensive Plan Policy implementing the new or revised policy?	Suggested Actions	Aligning HAP Action
<p>MPP-H-9</p> <p><i>Expand housing capacity for moderate density housing to bridge the gap between single-family and more intensive multifamily development and provide opportunities for more affordable ownership and rental housing that allows more people to live in neighborhoods across the region.</i></p>	<p>H-18</p> <p>Adopt inclusive planning tools and policies whose purpose is to increase the ability of all residents in jurisdictions throughout the county to live in the neighborhood of their choice, reduce disparities in access to opportunity areas, and meet the needs of the region's current and future residents by:</p> <p>a) Providing access to affordable housing to rent and own throughout the jurisdiction, with a focus on areas of high opportunity;</p> <p>b) Expanding capacity for moderate-density housing throughout the jurisdiction, especially in areas currently zoned for lower density single-family detached housing in the Urban Growth Area, and capacity for high-density housing, where appropriate, consistent with the Regional Growth Strategy;</p>	<p>Partial Gap</p> <p>HU-2.1 Encourage the development of a wide range of housing types to meet the needs of all citizens of Algona.</p> <p>HU-2.6 Support opportunities to accommodate home buyers and renters with varying income levels.</p> <p>Policy Gap</p> <p>LU-3.1 Provide for innovative design options that support residential neighborhoods and provide for more efficient use of single-family residential lands.</p> <p>LU-5.2 Encourage a variety of affordable housing types in addition to single-family homes.</p> <p>HU-2.4 Encourage the development of townhomes or other housing types in appropriate zones to promote affordable housing.</p>	<p>The city should revise policies to be more actionable towards increasing local access to affordable rental or homeownership housing options. Recommended policy is to develop various forms of missing middle housing.</p> <p>It is recommended that policies are designed to describe how moderate density housing will be placed in low density residential zones.</p>	<p>Action A.1.2 Performance Zoning</p> <p>Action B.1.1 Alternative Homeowner Models</p> <p>Action C.2.1 Increase Missing Middle Housing Types in Existing Zones</p> <p>Action C.1.3 Re-evaluate ADU Program</p> <p>Action C.2.1 Increase Missing Middle Housing Types in Existing Zones</p>

HOUSING POLICY CONSISTENCY REVIEW				
Vision 2050 Housing Policy and Chapter	Implementing King Countywide Planning Policy	City Comprehensive Plan Policy implementing the new or revised policy?	Suggested Actions	Aligning HAP Action
<p>MPP-H-9</p> <p><i>Expand housing capacity for moderate density housing to bridge the gap between single-family and more intensive multifamily development and provide opportunities for more affordable ownership and rental housing that allows more people to live in neighborhoods across the region.</i></p>	<p>c) Evaluating the feasibility of, and implementing, where appropriate, inclusionary and incentive zoning to provide affordable housing; and</p> <p>d) Providing access to housing types that serve a range of household sizes, types, and incomes, including 2+ bedroom homes for families with children and/or adult roommates and accessory dwelling units, efficiency studios, and/or congregate residences for single adults.</p>	<p>Policy Gap</p> <p>No Gap</p> <p>HU-2.1 Encourage the development of a wide range of housing types to meet the needs of all citizens of Algona.</p> <p>HU-2.4 Encourage the development of townhomes or other housing types in appropriate zones to promote affordable housing.</p> <p>HU-2.6 Support opportunities to accommodate home buyers and renters with varying income levels.</p> <p>HU-2.8 Maintain the ability of different types of group homes to locate in appropriate residential neighborhoods.</p>	<p>There is no language regarding incentivizing or including affordable housing units as part of residential projects. It is recommended that a policy is developed to begin requiring certain projects to provide a ratio of affordable housing.</p>	<p>Action A.1.2 Performance Zoning</p> <p>Action C.1.1 Multifamily Tax Exemption</p> <p>Action B.2.1 Local Programs to Help Build Missing Middle Housing</p> <p>Action C.1.6 Strategic Marketing of Housing Incentives</p> <p>Action C.2.1 Increase Missing Middle Housing Types in Existing Zones</p>

HOUSING POLICY CONSISTENCY REVIEW				
Vision 2050 Housing Policy and Chapter	Implementing King Countywide Planning Policy	City Comprehensive Plan Policy implementing the new or revised policy?	Suggested Actions	Aligning HAP Action
MPP-H-10 <i>Encourage jurisdictions to review and streamline development standards and regulations to advance their public benefit, provide flexibility, and minimize additional costs to housing.</i>	H-13 Implement strategies to overcome cost barriers to housing affordability. Strategies to do this vary but can include updating development standards and regulations, shortening permit timelines, implementing online permitting, optimizing residential densities, reducing parking requirements, and developing programs, policies, partnerships, and incentives to decrease costs to build and preserve affordable housing.	Partial Gap ED-6.2 Regularly evaluate how regulations promote or constrain economic development. ED-6.3 Provide high quality customer service for development review/land use permitting process.	The Economic Development element includes a handful of policies in line with PSRC and KCPP's, however additional policies can be built into the Housing element specific to reducing cost barriers to residential development.	Action C.1.6 Strategic Marketing of Housing Incentives

HOUSING POLICY CONSISTENCY REVIEW				
Vision 2050 Housing Policy and Chapter	Implementing King Countywide Planning Policy	City Comprehensive Plan Policy implementing the new or revised policy?	Suggested Actions	Aligning HAP Action
MPP-H-12 <i>Identify potential physical, economic, and cultural displacement of low-income households and marginalized populations that may result from planning, public investments, private redevelopment and market pressure. Use a range of strategies to mitigate displacement impacts to the extent feasible.</i>	H-6 Document the local history of racially exclusive and discriminatory land use and housing practices, consistent with local and regional fair housing reports and other resources. Explain the extent to which that history is still reflected in current development patterns, housing conditions, tenure, and access to opportunity. Identify local policies and regulations that result in racially disparate impacts, displacement, and exclusion in housing, including zoning that may have a discriminatory effect, disinvestment, and infrastructure availability. Demonstrate how current strategies are addressing impacts of those racially exclusive and discriminatory policies and practices. The County will support jurisdictions in identifying and compiling resources to support this analysis.	Policy Gap	There is no specific language about improving opportunities for Black, Indigenous, and People of Color communities. Documentation and recognition of historic racially exclusive and discriminatory land use practices should be recognized in a policy perspective. It is recommended that policies that support racial equity in planning and public investment should be made and identify impacted areas and groups within the city.	No Aligning Action
	H-20 Adopt and implement policies that address gaps in partnerships, policies, and dedicated resources to eliminate racial and other disparities in access to housing and neighborhoods of choice.	Partial Gap ED-5 Strengthen partnerships with other government and not-for-profit organizations.	Clarifying language can be added to specifically describe gaps in partnerships, nonprofits, and shared dedicated resources in housing affordability and racial disparities.	Action A.1.3 Interjurisdictional Cooperation Action B.1.3 Local Housing Fund

HOUSING POLICY CONSISTENCY REVIEW

Vision 2050 Housing Policy and Chapter	Implementing King Countywide Planning Policy	City Comprehensive Plan Policy implementing the new or revised policy?	Suggested Actions	Aligning HAP Action
<p>H-ACTION-4 (LOCAL)</p> <p><i>Local Housing Needs: Counties and cities will conduct a housing needs analysis and evaluate the effectiveness of local housing policies and strategies to achieve housing targets and affordability goals to support updates to local comprehensive plans. Analysis of housing opportunities with access to jobs and transportation options will aid review of total household costs.</i></p>	<p>H-4</p> <p>Conduct an inventory and analysis in each jurisdiction of existing and projected housing needs of all segments of the population and summarize the findings in the housing element. The inventory and analysis shall include:</p> <p>A. The number of existing and projected housing units necessary to plan for and accommodate projected growth and meet the projected housing needs articulated in Tables H-1 and H-2, including:</p> <ol style="list-style-type: none"> 1. Permanent housing needs, which includes units for moderate-, low-, very low-, and extremely low-income households and permanent supportive housing 2. Emergency housing needs, which includes emergency housing and emergency shelters; <p>B. Number of existing housing units by housing type, age, number of bedrooms, condition, tenure, and area median income limit (for income-restricted units);</p> <p>C. Number of existing emergency housing, emergency shelters, and permanent supportive housing facilities and units or beds, as applicable;</p> <p>D. Percentage and geographic distribution of residential land zoned for moderate- and high-density housing and accessory dwelling units in the jurisdiction;</p> <p>E. Number of income-restricted units and, where feasible, total number of units, within a half-mile walkshed of high-capacity or frequent transit service where applicable and regional and countywide centers;</p>	<p>Partial Gap</p> <p>HU-2.1 Encourage the development of a wide range of housing types to meet the needs of all citizens of Algona.</p> <p>HU-2.8 Maintain a balance of percentages of housing availability for low, moderate and high income residents.</p>	<p>The city will conduct a housing needs analysis with the most recent projections from PSRC and Washington OFM.</p> <p>Policy language could be added to the Comprehensive Plan indicating the need to update the housing needs analysis between periodic updates to track progress.</p> <p>While the 2015 Comprehensive plan does not conduct this complete housing needs assessment, the 2024 HAP includes an HNA which analyzes all of the attributed described. Income breakdowns will be released in Spring 2023 by King County for incorporation in the Comprehensive Plan update.</p> <p>The evaluation of the effectiveness of the existing 2015 Housing policies is performed as part of the 2024 HAP</p>	<p>Action A.1.2 Performance Zoning</p> <p>Action A.2.4 Upzoning</p> <p>Action B.1.5 Temporary Emergency Housing</p> <p>Action B.2.1 Local Programs to Help Build Missing Middle Housing</p> <p>Action C.1.6 Strategic Marketing of Housing Incentives</p> <p>Action C.2.1 Increase Missing Middle Housing types in Existing Zones</p>

HOUSING POLICY CONSISTENCY REVIEW

Vision 2050 Housing Policy and Chapter	Implementing King Countywide Planning Policy	City Comprehensive Plan Policy implementing the new or revised policy?	Suggested Actions	Aligning HAP Action
<p>H-ACTION-4 (LOCAL)</p> <p><i>Local Housing Needs: Counties and cities will conduct a housing needs analysis and evaluate the effectiveness of local housing policies and strategies to achieve housing targets and affordability goals to support updates to local comprehensive plans. Analysis of housing opportunities with access to jobs and transportation options will aid review of total household costs.</i></p>				

HOUSING POLICY CONSISTENCY REVIEW				
Vision 2050 Housing Policy and Chapter	Implementing King Countywide Planning Policy	City Comprehensive Plan Policy implementing the new or revised policy?	Suggested Actions	Aligning HAP Action
<p>H-ACTION-4 (LOCAL)</p> <p><i>Local Housing Needs: Counties and cities will conduct a housing needs analysis and evaluate the effectiveness of local housing policies and strategies to achieve housing targets and affordability goals to support updates to local comprehensive plans. Analysis of housing opportunities with access to jobs and transportation options will aid review of total household costs.</i></p>	<p>H-5</p> <p>Evaluate the effectiveness of existing housing policies and strategies to meet the jurisdiction's housing needs. Identify gaps in existing partnerships, policies, and dedicated resources for meeting housing needs and eliminating racial and other disparities in access to housing and neighborhoods of choice.</p>			

HOUSING POLICY CONSISTENCY REVIEW				
Vision 2050 Housing Policy and Chapter	Implementing King Countywide Planning Policy	City Comprehensive Plan Policy implementing the new or revised policy?	Suggested Actions	Aligning HAP Action
<p>H-ACTION-5 (LOCAL)</p> <p><i>Affordable Housing Incentives: As counties and cities plan for and create additional housing capacity consistent with the Regional Growth Strategy, evaluate techniques such as inclusionary and incentive zoning to provide affordability.</i></p>	<p>H-18</p> <p>Adopt inclusive planning tools and policies whose purpose is to increase the ability of all residents in jurisdictions throughout the county to live in the neighborhood of their choice, reduce disparities in access to opportunity areas, and meet the needs of the region's current and future residents by:</p> <p>1) Providing access to affordable housing to rent and own throughout the jurisdiction, with a focus on areas of high opportunity;</p> <p>b) Expanding capacity for moderate-density housing throughout the jurisdiction, especially in areas currently zoned for lower density single-family detached housing in the Urban Growth Area, and capacity for high-density housing, where appropriate, consistent with the Regional Growth Strategy;</p> <p>c) Evaluating the feasibility of, and implementing, where appropriate, inclusionary and incentive zoning to provide affordable housing; and</p> <p>d) Providing access to housing types that serve a range of household sizes, types, and incomes, including 2+ bedroom homes for families with children and/or adult roommates and accessory dwelling units, efficiency studios, and/or congregate residences for single adults.</p>	<p>Partial Gap</p> <p>HU-1.1 Encourage the use of affordable housing techniques and incentives to assure housing opportunities for people of all incomes, ages, and assistance needs. This could include siting of manufactured housing.</p>	<p>There are no specific affordable housing incentive policies to encourage very low-income housing to be developed. Multiple policies should be written specifically regarding developing and removing barriers to affordable housing.</p> <p>The 2024 HAP includes a number of additional strategies which are oriented to increase the amount of missing middle housing offered and provide opportunities for performance zoning and affordable housing incentives. The city should continue to implement policy which creates greater diversity of housing type.</p>	<p>Action A.1.2 Performance Zoning</p> <p>Action B.2.4 Public Land for Affordable Housing</p> <p>Action C.1.3 Alternative Development Standards for Affordable Housing</p> <p>Action C.2.1 Increase Missing Middle Housing Types in Existing Zones</p>

MPP = Multicounty planning policy
 DP = Development pattern policy
 H = Housing policy
 LU = Land Use policy
 ED = Economic development policy

IMPLEMENTATION EVALUATION

The purpose of the evaluation is to analyze the effectiveness of Algona’s current housing policies by understanding the impact the 2015 policy had on housing development between 2015 to 2022. The following table lists the policies in the Housing Element, implementation status, success indicators and measurable outcomes, and recommendations to enhance success or realign with the *Housing Action Plan*.

IMPLEMENTATION EVALUATION				
Goals/Policies	Implementation	Success Indicators	Outcomes	Recommendations
HU-1 Provide fair and equal access to housing for all persons regardless of race, color, religion, gender, sexual orientation, age, national origin, family status, source of income or disability.				
HU-1.1 <i>Encourage the use of affordable housing techniques and incentives to assure housing opportunities for people of all incomes, ages, and assistance needs. This could include siting of manufactured housing.</i>	Programs, policies, or partnerships Code adoptions or amendments Public Incentives Streamlining of permitting and/or development Unit or in-lieu fee provisions	Any code adoption or amendment Number of building permits for affordable housing	Code amendments because of funding from HB 1923 in 2021: -AMC 22.24.010 Medium Density Residential District (Ordinance 1190-21) -AMC 22.80.020.F.4 Development Agreements General Provisions -AMC 22.48.070 Manufactured Homes Unknown number of building permits in medium-density residential district Unknown number of development agreements with affordable housing provisions Unknown number subsidized units developed in Algona	It is recommended that the city track the number of permits issued for different housing types in different zones. By interpreting the usage of these housing permitting programs, the city can develop targeted incentive and outreach programs. The city should consider increasing the types of housing allowed in different types of zones and using incentive programs to increase the usage of non-standard detached SFR permitting programs.

IMPLEMENTATION EVALUATION				
Goals/Policies	Implementation	Success Indicators	Outcomes	Recommendations
HU-1 Provide fair and equal access to housing for all persons regardless of race, color, religion, gender, sexual orientation, age, national origin, family status, source of income or disability.				
HU-1.2 <i>Encourage housing opportunities for those with housing assistance needs through the use of available regional and federal funding programs.</i>	Programs, policies, or partnerships Transitional, supportive, or subsidized housing Applications for state and federal grants	Financial support of housing trust fund or partnership Number of transitional, supportive, or subsidized housing units. Number of grants awarded for housing.	Algona is not part of any housing partnership. There are 0 transitional, supportive, or subsidized units in Algona as of 2022. \$65,000 Grant Funding from HB 1923 for the Housing Action Plan	It is recommended that the City develop a housing assistance fund or housing trust fund, or join a regional housing coalition or partnership, that is supported by regional and federal funding programs and reallocated to encourage housing opportunities for those with housing assistance needs. It is recommended Algona adopts a new code that supports the development of transitional and supportive housing, per the requirements of HB1220. It is recommended that Algona consider partnerships or coordination with non-profits to coordinate development of subsidized housing units.
HU-1.3 <i>Encourage and assist in rehabilitating and preserving existing affordable housing.</i>	Programs, policies, or partnerships Preservation/ rehabilitation programs Public Outreach Strategy	Financial support of housing trust fund or partnership Development of a preservation or rehabilitation program Number of building permits issued for remodeling existing affordable housing units. Availability of resources on city media platforms.	Algona is not part of any housing partnership Algona does not have a preservation or rehabilitation program but does reference Sound Generations Unknown number of building permits for remodeling existing affordable housing Outreach for Sound Generations	It is recommended that the City develop a housing assistance fund or housing trust fund that encourages and assists in the rehabilitation and preservation of existing affordable housing. The city can support this resource through tax funding or housing partnerships. It is recommended to continue partnerships with Sound Generations as they provide minor home repair to King County homeowners of any age who have low or moderate incomes. Greater advertising of resources on the City's media platforms can also help people understand the variety of options and opportunities to seek assistance in home maintenance costs and enable them to go after funding. The city can improve its partnership with Sound Generations, which provides services to senior community members, by further publicizing their services to the Algona community.

IMPLEMENTATION EVALUATION				
Goals/Policies	Implementation	Success Indicators	Outcomes	Recommendations
HU-2 Provide a range of housing types to ensure an adequate choice of living accommodations for those desiring to live in Algona.				
HU-2.1 <i>Encourage the development of a wide range of housing types to meet the needs of all citizens of Algona.</i>	Code adoptions or amendments new housing forms Incentives for different housing typologies	Code adoption or amendment on permitted uses Number of permits issued to residential structures that are non-SFR or -MFR projects	Land Division and Zoning Code ordinances – ORD.1190-21 2 building permits issued for structures that are not single-family residential projects	AMC 22.33 demonstrates a variety of housing types permitted throughout various zoning districts within Algona. Townhouse and duplex projects were permitted and developed between 2015 and 2022. Higher density forms of housing were not developed and it is recommended that code adjustments and incentive programs are considered to encourage more high-density development.
HU-2.2 <i>Balance the housing needs of the entire community when determining development regulations.</i>	Housing studies, needs assessments, action plans Code adoptions or amendments	A completed housing study, needs assessment, or action plan Any code adoption or amendment	2022 Housing Needs Assessment 2023 Housing Action Plan	The city should continue to monitor the housing needs of their community past the 2022 Housing Needs Assessment and determine the effectiveness of the policies implemented because of the 2024 Housing Action Plan. Actions recommended in the HAP should be considered and prioritized in the upcoming municipal code update. Continued engagement with the community should occur when revising or developing new regulations.

IMPLEMENTATION EVALUATION				
Goals/Policies	Implementation	Success Indicators	Outcomes	Recommendations
HU-2 Provide a range of housing types to ensure an adequate choice of living accommodations for those desiring to live in Algona.				
HU-2.3 <i>Encourage single and multi-family housing close to transportation facilities and public services..</i>	Code adoptions or amendments supporting housing development; TOD Overlay	Any code adoption or amendment Number of building permits issued for single or multi-family housing units near transportation facilities or public services	Zoning Code or Map Amendments Unknown number of building permits for housing units close to transportation facilities and public services.	DART Route 917 services Algona, Auburn, and Pacific and links commuters to the Pacific DART service area and the King County Metro Community van program supplements the bus route with ride-share services to popular destinations. Additionally, the Interurban Trail serves as transportation amenity utilized by cyclists and pedestrians. It is recommended that multifamily or denser housing units are proposed along the bus route, DART service area, along popular destinations within the city, and the Interurban Trail to encourage trail use and connectivity to the Auburn Station. It is recommended that incentives or zoning changes are done to further encourage housing close to transportation facilities and public services.
HU-2.4 <i>Encourage the development of townhomes or other housing types in appropriate zones to promote affordable housing.</i>	Programs, policies, or partnerships Code adoptions or amendments Missing Middle Housing Incentives for diverse housing typologies	Any code adoption or amendment Number of building permits for townhomes or other housing types in zones appropriate for affordable housing	Land Division and Zoning Code Ordinance 1190-21.	Townhomes and duplexes were permitted in 2021 under Ordinance 1190-21. This policy has been achieved. Continued evaluation of Middle Housing is recommended to create a variety of housing development opportunities, considerations for Triplex, Fourplex, and Cottage housing legalization. Recommend considering incentivization of Middle Housing forms to continue implementation of policy.

IMPLEMENTATION EVALUATION				
Goals/Policies	Implementation	Success Indicators	Outcomes	Recommendations
HU-2 Provide a range of housing types to ensure an adequate choice of living accommodations for those desiring to live in Algona.				
<p>HU-2.5 <i>Allow manufactured housing in all residential zones, subject to City development regulations.</i></p>	Code adoptions or amendments	Manufactured housing code adoption or amendment	<p>Zoning Code Ordinance 1190-21</p> <p>AMC 22.48.070 Manufactured Homes</p> <p>1 permit issued for manufactured housing permits or improvements.</p>	<p>Manufactured housing is permitted in the same zones as single family attached and detached housing units under Ordinance 1190-21.</p> <p>City should consider if this policy should remain for the 2024 update; does the city want to prioritize development of manufactured housing considering the limited annexation areas available for future growth? Or should other forms of denser housing be prioritized?</p> <p>If manufactured housing is a priority solution to develop affordable housing, a re-visit of the Manufactured Homes code should be done with developers to identify any barriers to development.</p>
		Number of building permits issued for manufactured housing		

IMPLEMENTATION EVALUATION				
Goals/Policies	Implementation	Success Indicators	Outcomes	Recommendations
HU-2 Provide a range of housing types to ensure an adequate choice of living accommodations for those desiring to live in Algona.				
<p>HU-2.6 <i>Support opportunities to accommodate home buyers and renters with varying income levels.</i></p>	Code adoptions or amendments	Code adoptions or amendments supporting development of multifamily or affordable housing	Zoning Code Ordinance 1190-21 defined affordable housing and created design guidelines around MFR housing.	<p>It is recommended to specify and clarify this policy to better measure and track the effectiveness and outcomes resulting from its implementation.</p> <p>It is recommended that the city create or participate in a Local Housing Fund to subsidize low- and middle-income home buyers and renters.</p> <p>HNA was the first opportunity the city has had to recently measure cost burdened and severely cost burdened residence.</p> <p>No incentives are established for affordable or MFR housing.</p>
	Incentives for diverse housing typologies	Adopted incentive programs for multifamily or affordable housing	A decrease in the number of cost-burdened or severely cost-burdened residents	
	Advertising financial assistance programs	Webpage describing financial assistance programs		
<p>HU-2.7 <i>Maintain a balance of percentages of housing availability for low, moderate and high income residents.</i></p>	Housing Study	Complete Housing Needs Assessment (2022)		Implementation of HAP recommended actions will likely address the intent of this policy. It is recommended that continued monitoring of housing production is conducted to inform decisions surrounding housing policies, regulations, incentives, and programs.
	Programs, policies, or partnerships			
	Code adoptions or amendments	Zoning Code Amendment granting flexibility of housing uses in zones	Zoning Code Ordinance 1190-21 granted greater use provisions across more zones than previously allowed and added new housing forms.	

IMPLEMENTATION EVALUATION				
Goals/Policies	Implementation	Success Indicators	Outcomes	Recommendations
HU-2 Provide a range of housing types to ensure an adequate choice of living accommodations for those desiring to live in Algona.				
HU-2.8 <i>Maintain the ability of different types of group homes to locate in appropriate residential neighborhoods.</i>	Code adoptions or amendments	Number of permits for: <ul style="list-style-type: none"> • Group Homes • Senior Facilities • Community Residential Facilities • Halfway houses • Boarding Houses 	No permits have been issued since 2020 for any of the following uses: <ul style="list-style-type: none"> • Group Homes • Senior Facilities • Community Residential Facilities • Halfway houses • Boarding Houses 	Development of group forms of housing has been happening in Algona despite a net benefit and interest in these types of facilities. Considerations should be made on streamlining the group home licensing process, including a straightforward permit process, development of a tip sheet, and training for permitting staff.
HU-3 The City of Algona should undertake actions that promote residential development at densities that will allow pedestrian access to commercial areas, employment and park or recreational areas.				
HU-3.1 <i>Continue to allow home occupations.</i>	Development Regulations	Number of business permits issued for home occupations.	267 business licenses were permitted for home occupations between 2015 and 2022.	Home occupations were previously allowed in the city under Ordinance 965-05 in 2005. No changes to home occupation regulations were made between 2015 and 2022. It is recommended that this policy is revisited in the Utilities element since home occupation is currently permitted in the city and utility constraints are likely reducing the number of suitable sites for home occupation. It is also recommended that this policy is relocated to the land use section since it relates to the generation of livable wage jobs within the city rather than the production and maintenance of housing affordable to all income levels.

IMPLEMENTATION EVALUATION				
Goals/Policies	Implementation	Success Indicators	Outcomes	Recommendations
HU-3 The City of Algona should undertake actions that promote residential development at densities that will allow pedestrian access to commercial areas, employment and park or recreational areas.				
HU-3.2 <i>Promote flexibility and creativity in the layout and design of new residential development.</i>	Development Requirements Code adoptions or amendments	Adoption of flexible lot standards, design regulations, or use regulations. Number of building permits issued for applicable regulated housing units.	Zoning Code Ordinance 1190-21 22.48 Supplementary Use Regulations 22.80 Development Agreements 22.82 Design Guidelines	The City allows for departures from the Zoning Code and Public Works Standards through the variance and deviation processes. However, there are no other design deviation processes available that reduce developer requirements when appropriate. It is recommended that the city codify the strategies in the 2024 HAP related to housing design flexibility to create greater design flexibility for housing developments and spur new development. Design creativity is guided by the codified Design Guidelines (AMC 22.82). Recommend re-evaluating chapter to include design incentives and bonuses to encourage creative development of housing. Special departures should be allowed for housing that creates more affordable units.
HU-3.3 <i>Design guidelines should be developed and added to the Algona Municipal Code to implement this strategy.</i>	Design Guideline Code adoptions or amendments	Adopted code Number of building permits for uses with design guidelines	Zoning Code Ordinance 1190-21 0 ADU permits 0 Duplex permits 2 of Townhouse permits 0 of Courtyard Apartments permits 2 Multiple Unit Residential permits	Design creativity is guided by the codified Design Guidelines (AMC 22.82). Recommend re-evaluating chapter to include design incentives and bonuses to encourage creative development of housing. Special departures should be allowed for housing that creates more affordable units.

IMPLEMENTATION EVALUATION				
Goals/Policies	Implementation	Success Indicators	Outcomes	Recommendations
HU-4 Encourage rehabilitation of older housing and infrastructure and preserving existing housing units.				
HU-4.1 <i>Encourage property owners to retain and rehabilitate existing older residential stock.</i>	Preservation/rehabilitation programs Non-profit or inter-jurisdictional coordination	Advertisement of preservation/rehabilitation resources Number of building permits issued for remodeling residential structures	Outreach campaign to increase Algona Residents usage of Sound Generations services 31 permits for remodeling and 72 permits for re-roofing	It is recommended that the city create a resource to help homeowners access preservation and home maintenance resources. This resource should reference all programs that residents could take advantage of. The city should aim to remove barriers to residents accessing programs that fund housing preservation and rehabilitation. It is recommended that the city improve internal permit-tracking systems to better identify residential remodel projects, particularly of older and affordable housing stock.
HU-4.2 <i>Encourage rehabilitation of older commercial buildings.</i>	Preservation/rehabilitation programs Non-profit or inter-jurisdictional coordination	Advertisement of preservation/rehabilitation resources Number of building permits issued for remodeling commercial structures	There are no programs, regulations, policies, or partnerships in place for this. Unknown remodel permits for commercial structures	It is recommended to incorporate this policy into an economic development element of the City's comprehensive plan since it is related to commercial buildings. It is recommended that the city distinguish between commercial and residential remodel permits within city permit tracking systems.
HU-4.3 <i>Encourage improvements of streets and sidewalks on both sides of rights-of-way.</i>	Code adoptions or amendments	Any code adoption or amendment Number of contracts for road improvements	AMC 12.05 Sidewalk, Curb and Gutter Requirements	It is recommended to incorporate this policy into a transportation element of the City's comprehensive plan. AMC 12.05 was developed in 2009 and no changes to the code have been made since adoption.

IMPLEMENTATION EVALUATION				
Goals/Policies	Implementation	Success Indicators	Outcomes	Recommendations
HU-4 Encourage rehabilitation of older housing and infrastructure and preserving existing housing units.				
HU-4.4 <i>Pursue state and federal funding for housing assistance.</i>	Grant Funding Nonprofit Partnership	Number of state and federal funding programs applied to for housing assistance Number of housing units developed or supported through grant funding	0 number of state and federal funding programs applied to for housing assistance 0 housing units developed or supported through grant funding	It is recommended that the city seek out and apply for state and federal funding for housing assistance programs with the assistance of interested nonprofit partners.
HU-5 Minimize environmental impacts of new housing developments.				
HU-5.1 <i>Services for new housing development shall be in place concurrently with the occupancy of the structures.</i>	Impact Fees	Funding collected from impact fees	No funding was spent on public improvements from impact fee funds	Impact fees are collected for parks and utility services but have not been updated since 2017. It is recommended that impact fees are revisited to reflect costs from adjacent, similar sized jurisdictions and are re-evaluated on an annual basis for appropriate fee rates.
HU-5.2 <i>Allow for clustering and smaller lot sizes in return for protection and rehabilitation of sensitive areas.</i>	Code adoptions or amendments Development requirements	Code adoption for small lot development, residential clustering, or cottage housing.	Unknown number of building permits for clustered or small lot developments	It is recommended that code is considered to implement this comprehensive plan policy and policies in the 2024 HAP which recommend reducing minimum lot sizes and density bonus programs. Additionally, it is recommended to keep track of clustering or smaller lot size housing development.

HU = Housing policy

APPENDIX E

Tables and Figures

62 Table 1 Implementation Evaluation Table

74 Table 2 Monitoring Table

11 Figure 1 Planning Process

18 Figure 2 Legislative Context

22 Figure 3 HNA Summary

48 Figure 4 Missing Middle Housing

[Page is intentionally left blank]

APPENDIX F

References

Auburn Area Chamber of Commerce. (2022). The City of Algona. <https://www.auburnareawa.org/algonawa#:~:text=Algona%20was%20officially%20incorporated%20on,in%20the%201870s%20and%201880s.>

The City of Algona. (2022) Housing Needs Assessment. The City of Algona.

The City of Algona. (2021). Chapter 22.20 R-L Low-Density Residential District. Algona Municipal Code. The City of Algona. <https://algona.municipal.codes/Code/22.20>

The City of Algona. (2020). Algona History. <https://cityofalgona.com/about/algona-history/>

Enterprise. (2019). Home and Hope Site Mapper. Enterprise. <https://www.enterprisecommunity.org/about/where-we-work/pacific-northwest/home-and-hope-mapping-tool>

Housing Development Consortium. (2023). Membership. Housing Development Consortium. <https://www.housingconsortium.org/become-a-member/membership/>

King County. (2021). 2021 King County Countywide Planning Policies. King County. https://kingcounty.gov/~media/depts/executive/performance-strategy-budget/regional-planning/CPPs/2021_CPPs-Adopted_and_Ratified.ashx?la=en

King County. (2021). 2021 King County Urban Growth Capacity Report. King County. <https://kingcounty.gov/~media/depts/executive/performance-strategy-budget/regional-planning/UGC/KC-UGC-Final-Report-2021-Ratified.ashx?la=en>

King County. (2023). Welcome to the TDR Exchange! King County.

<https://green2.kingcounty.gov/TDR-Exchange/>

Native Land Digital. (2022). <https://native-land.ca/>

Office of Financial Management. (2022). Population Estimates. Office of Financial Management. <https://ofm.wa.gov/washington-data-research/population-demographics/population-estimates>

Puget Sound Regional Council. (2019) Displacement Risk Mapping. Puget Sound Regional Council. <https://psregcncl.maps.arcgis.com/apps/webappviewer/index.html?id=4e1f07c343534e499d70f1686171d843>

South King Housing and Homelessness Partners. (2023). About SKHHP. South King Housing and Homelessness Partners. <https://skhhp.org/about-skhhp/>

United States Department of Housing and Urban Development Comprehensive Housing Affordability Strategy. (2018). CHAS: Background. HUD User. https://www.huduser.gov/portal/datasets/cp/CHAS/bg_chas.html

Washington State Department of Commerce. (2023). Guidance for Developing a Housing Action Plan- Public Review Draft. Planning for Housing. Washington State Department of Commerce. [file:///C:/Users/mblankas/Downloads/Guidance%20for%20Developing%20a%20Housing%20Action%20Plan_Public%20Review%20Draft_062420%20\(2\).pdf](file:///C:/Users/mblankas/Downloads/Guidance%20for%20Developing%20a%20Housing%20Action%20Plan_Public%20Review%20Draft_062420%20(2).pdf)

Washington State Department of Commerce. (2023). Emergency Solutions Grant (ESG). Washington State Department of Commerce. <https://www.commerce.wa.gov/serving-communities/homelessness/emergency-solutions-grant/>

APPENDIX F

References

Washington State Department of Revenue. (2022). SHB 1406 – Local state-shared tax for affordable and supportive housing. Washington State Department of Revenue. <https://dor.wa.gov/laws-rules/shb-1406-local-state-shared-tax-affordable-and-supportive-housing>

Washington State Legislature. (2019) E2SHB 1923.
Washington State Legislature. <https://app.leg.wa.gov/billsummary?Year=2019&BillNumber=1923#documentSection>

Washington State Legislature. (2021) HB 1220.
Washington State Legislature. <https://app.leg.wa.gov/billsummary?Year=2021&BillNumber=1220>

Washington State Legislature. (2019) HB 2343.
Washington State Legislature. <https://app.leg.wa.gov/billsummary?billnumber=2343&year=2019>

[billsummary?Year=2019&BillNumber=1923#documentSection](https://app.leg.wa.gov/billsummary?Year=2019&BillNumber=1923#documentSection)

Washington State Legislature. (2021) HB 1220.
Washington State Legislature. <https://app.leg.wa.gov/billsummary?Year=2021&BillNumber=1220>

Washington State Legislature. (2019) HB 2343.
Washington State Legislature. <https://app.leg.wa.gov/billsummary?billnumber=2343&year=2019>

To build people. To build relationships. To build communities.

BLUELINE MISSION STATEMENT



BLUELINE
AN ATWELL COMPANY

25 Central Way
Suite 400
Kirkland, WA 98033

425.216.4051

THEBLUELINEGROUP.COM

f Facebook.com/thebluelinegroup

@ __Blueline

in <https://www.linkedin.com/company/the-blueline-group/>



City of Algona

200 Washington Blvd

Algona, WA 98001

(253) 833-2897

<https://www.algonawa.gov/>

CITY OF ALGONA
NOTICE OF MITIGATED DETERMINATION OF NONSIGNIFICANCE

Notice is hereby given that the City of Algona has issued a Mitigated Determination of Nonsignificance (MONS) on the following proposal: The City of Algona is proposing the adoption of the Housing Action Plan, a non-project action describing a menu of potential regulatory or operational techniques to reduce housing pressures at every income band as required by the Growth Management Act (RCW 36.70A). The Housing Action Plan does not propose changes to the Comprehensive Plan, Municipal Code, or any of the city's programs, incentives, or fees. The document makes general recommendations of appropriate actions the City can elect to further look into and develop. Regulatory actions recommended in the Housing Action Plan that impact future development and the built environment will require further environmental evaluation. The Housing Action Plan is not related to a specific parcel of land and is applicable to the City overall. This decision was made after the review of a completed environmental checklist and other information on file. This information is available to the public upon request. Comments and Appeals: This MONS is issued under Washington Administrative Code (WAC) 197-11-340(2). The lead agency will not act on this proposal for 14 days. Please email comments to: russa@algonwa.gov, or mail to: City of Algona, 200 Washington Blvd, Algona, WA, 98001, Attn: Russ Avery. The comment period will end at 4:00PM on June 15, 2023. The Responsible Official will then modify, finalize, or withdraw this DNS by June 25, 2023. The MONS is administratively appealable pursuant to Algona Municipal Code (AMC) 16.04.170(A)(1)(a). Any appeal must be filed in writing with the City's Hearing Examiner within 14 days of the date the MONS becomes final. A fee of \$1,000 shall be paid at the time of filing. Applicant shall be responsible for any direct costs over and above the filing fee, pursuant to AMC 2.50.020(1).

**CITY OF ALGONA
RESOLUTION NO. 1257-23**

A RESOLUTION OF THE CITY COUNCIL OF THE CITY OF
ALGONA, WASHINGTON, ADOPTING THE CITY OF
ALGONA HOUSING ACTION PLAN.

WHEREAS, the City of Algona regulates the development and use of land within its jurisdiction and plans pursuant to the Growth Management Act (GMA) codified at Chapter 36.70A RCW; and

WHEREAS, the City of Algona has adopted policies and regulations to increase housing supply and support a diversity of housing choices; and

WHEREAS, since 2010 the median income has increased 2% and the median housing price has increased 100% when adjusted for inflation; and

WHEREAS, as of 2019 a median priced home in Algona is only affordable to 57 percent of the population; and

WHEREAS, the City of Algona finds that adequate, safe, diverse, and affordable housing is key to ensuring a desirable quality of life; and

WHEREAS, the City of Algona recognizes the need and Growth Management Act (GMA) requirements to plan for a variety of housing units that are safe and affordable across all income levels; and

WHEREAS, in 2019 and 2020, the Washington Legislature passed, and the Governor signed, Engrossed Second Substitute House Bill (E2SHB) 1923 and Substitute House Bill (SHB) 2343, respectively, now codified at RCW 36.70A.600, which statute provides grant funding to municipalities, encourages various local regulatory changes to increase residential density and affordable housing opportunities, and authorizes cities planning under the GMA to adopt a local housing plan; and

WEHREAS, the City of Algona applied for and received grant funding from the Department of Commerce in the amount of \$65,000 to develop a Housing Action Plan; and

WHEREAS, in 2021 the City entered into an Interagency Agreement with the Washington State Department of Commerce, Growth Management Services for "Housing Action Plan Implementation (HAPI) Grant to Adopt a Housing Action Plan" for the purpose of obtaining grant funding to facilitate the City's promulgation and adoption of a local Housing Action Plan in accordance with RCW 36.70A.600(2); and

WHEREAS, the City of Algona contracted with Blueline to assist with the development of and public engagement for the Housing Action Plan to identify current

and projected housing needs summarized in a Housing Needs Assessment, evaluate current plans, regulations, programs, and policies as described in the Housing Policy Framework Review; coordinate and conduct public engagement as summarized in the Public Engagement Summary, develop goals and strategies to increase housing supply and diversity, and create an implementation and monitoring plan; and

WHEREAS, the City and Blueline had an involved engagement process with two community surveys and two stakeholder advisory group meetings, and community interviews; and

WHEREAS, the City of Algona Planning Commission held public meetings on March 2nd, 2023, March 23rd, 2023, and April 6th, 2023; and

WHEREAS, the City of Algona City Council held a workshop on April 24th, 2023, and held public meetings on May 8th, 2023, May 22nd, 2023, and June 12th, 2023; and

WHEREAS, the City has utilized the funds from the above-referenced HAPI grant to develop the Housing Action Plan attached hereto as Exhibit A, which the City Council now wishes to formally adopt; and

WHEREAS, the attached Housing Action Plan is consistent with and will facilitate implementation of the City of Algona Comprehensive Plan, specifically including without limitation the Housing Element thereof; and

WHEREAS, in accordance with RCW 36.70A.600(2), the attached Housing Action Plan will encourage construction of additional affordable and market rate housing in a greater variety and of housing types and at prices that are accessible to a greater variety of incomes;

NOW, THEREFORE, THE CITY COUNCIL OF THE CITY OF ALGONA, WASHINGTON, HEREBY RESOLVES AS FOLLOWS:

Section 1. Housing Action Plan Adopted. The City Council hereby adopts the City of Algona Housing Action Plan 2023 contained in Exhibit A, attached hereto and incorporated herein by this reference as if set forth in full.

Section 2. Purpose: The City Council supports the use of the Housing Action Plan to find innovative ways to address Algona’s housing needs, following public participation requirements.

Section 3. Relationship to Comprehensive Plan: The Housing Action Plan is a foundation to update policies related to housing for the 2024 Comprehensive Plan.

Section 4. Effective Date. This resolution shall take effect immediately upon passage.

PASSED by the City Council of the City of Algona, at its regular meeting thereof this ____ day of _____, 2023.

CITY OF ALGONA, WASHINGTON

Troy Linnell, Mayor

(SEAL)

ATTEST:

Jessica Griess, City Clerk

EXHIBIT A